# **PROJECT COMMITMENTS**

T.I.P Project No. R-2633AA/AB and B Wilmington Bypass, from US 17 in Brunswick County, north of the NC 87 Intersection, to US 421 Brunswick and New Hanover Counties Federal Aid Project No. NHF-0017 (96) and STM-0017 (97) WBS Project Nos. 34491.1.3.GV2, 34491.3.ST1, 34491.1.2

# COMMITMENTS FROM PROJECT DEVELOPMENT AND DESIGN

#### **Project Development and Environmental Analysis Unit**

**Study proposed noise barrier at the southwest quadrant of the interchange at SR 1430** (**Cedar Hill Road**). This issue shall be presented for review and comment at the Design Public Hearing to receive input from the residents affected. A decision on whether or not to construct a noise barrier or to implement other noise abatement measures, if any, will be made after the public comment period expires.

A majority of property owners voted to not have a noise barrier or other noise abatement measures.

#### <u>Roadway Design Unit/ Structure Design Unit / Geotechnical Engineering Unit/ Roadside</u> <u>Environmental Unit</u>

#### Wetlands on the periphery of the Cape Fear River will be bridged to minimize impacts.

USCOE gave concurrence that Alternative 9 represented the Preferred Alternative in March of 1998 on the condition that the Cape Fear River floodplain wetlands be bridged. NCDOT intends to bridge the wetland zones on both banks of the river. Fill slopes will not encroach into the jurisdictional wetland boundaries. The bridge(s) will be constructed such that wetland impacts are minimized and construction practices that minimize impacts to populations of shortnose sturgeon known to utilize the river during spawning season (February to June) will be implemented. In order to protect shortnose sturgeon and other anadromous fish, there shall be no in-water work in the Cape Fear River and Toomers Creek between February 1 and June 15 of any year. For the purposes of this moratorium, in-water is defined as the main channel where the vegetation line meets open water and extending 35 meters (115 feet) into adjacent wetlands on both sides of the channel.

This condition was developed specifically for this project in coordination with the National Marine Fisheries Service (NMFS), the North Carolina Division of Marine Fishes (NCDMF), and the North Carolina Wildlife Resources Commission (NCWRC). The 35-meter (115-foot) buffer from where the vegetation line meets the open water includes wetlands only and not upland areas. Construction equipment will be allowed to traverse the temporary work bridges during the moratorium period.

This environmental commitment will be implemented during construction of the project.

R-2633B Permit Greensheet February 27, 2015 Page 1 of 13

#### Roadway Design Unit/ Division 3/PDEA/ Roadside Environmental Unit

Fill slopes within the Natural Heritage Program (NHP) US 421 Sand Ridge Significant Natural Heritage Area (SNHA) located east of the Cape Fear River will be minimized to the greatest extent possible so that impacts to populations of Pickering's dawnflower (*Stylisma pickeringii* var. *pickeringii*) will be avoided and minimized. Construction easements within the US 421 Sand Ridge SNHA will be limited to the greatest extent practicable. Several populations of this floral species, which is listed as a Federal Species of Concern and is state-listed as endangered, are present within and along the right of way. Minimizing slope and construction easement footprints and temporary protective fencing will be installed during construction on the south side of the project construction limits from station 208+40 to station 211+00 and from station 212+00 to station 213+00 to ensure that no inadvertent impacts occur outside the limits of the construction easement. Coordination with NHP shall continue well in advance of project construction regarding protection of this species, as NHP may want to relocate populations of this species that would be impacted by the project.

Roadway Design will put the required fencing locations on their plans, and the Roadside Environmental Unit will write the required special provisions and put the quantities of fencing required in their plans.

**Provide temporary protective fencing between project construction area and archaeological site 31NH39\*\*.** As currently designed, the proposed highway plans do not directly impact sites 31NH39\*\* and 31BW604. However, because the sites are close to the edge of the proposed highway corridor, temporary protective fencing will be installed during construction on the south side of the project construction limits from station 208+40 to station 211+00 and on the west side of the project construction limits from station 13+75 to station 15+50 to ensure that no inadvertent impacts occur. If the final highway design changes such that avoidance is not possible and if the effect of this alternative on these sites is adverse, pursuant to 36CFR800.5, then appropriate measures to address these adverse effects will be developed.

This environmental commitment will be implemented during construction of the project. Roadway Design will put the required fencing locations on their plans, and the Roadside Environmental Unit will write the required special provisions and put the quantities of fencing required in their plans.

Wildlife passages will be provided at locations agreed to by federal and state resource agencies and the dimensions of each passage shall be constructed as specified on the preliminary design plans. Wildlife passages will be provided at three locations on the mainline: one (a box culvert designed for small animal passage) will be located within a wetland between US 74/76 and SR 1426 and two bridge structures will located between SR 1414 and US 74/76. Additional wildlife passage will be accommodated by lengthening bridge structures over stream and wetland areas as indicated on the preliminary design plans. Bridge structures and fill slopes will be placed outside jurisdictional wetland boundaries such that sufficient ground-to-structure clearance and dry passage is provided for large-bodied wildlife. The crossing areas under the bridge structures will provide a minimum of eight feet of vertical clearance. The horizontal width is specific to each crossing and is identified on the preliminary design plans. The box culvert crossing will have a vertical clearance of 6 feet and a horizontal clearance of 12 feet. Fencing will be installed for a distance of approximately 2,500 feet on either side of any of the proposed crossings and will be of sufficient height to guide wildlife into the passageways. The final distance and height of the fence shall be determined during final design

R-2633B Permit Greensheet February 27, 2015 Page 2 of 13 through coordination between NCDOT, US Fish and Wildlife Service, and the NC Division of Wildlife Resource Conservation. Locations of wildlife crossings and bridge lengths (toe of slope limits at abutments) were determined using a global positioning system (GPS) and through agency coordination.

At a meeting with NCDOT, US Fish and Wildlife Service and NC Division of Wildlife Resource Conservation, it was determined that the wildlife fences should be the lengths shown on the plans, and should be ten (10) feet high standard galvanized chain link fencing. It was also determined that wildlife crossing culverts should be buried one (1) foot, and that bollards should be placed in front of them to prevent four wheelers from entering the crossing. It was also stated that no holes should allowed under the fencing as many animals will go through them instead of following the fence as intended. Due to construction of a housing development near the wildlife crossing between US 74/76 and SR 1426 on plan sheet 10, the North Carolina Division of Wildlife Resource Commission and the US Fish and Wildlife Service requested that the crossing on plan sheet 10 and the fencing associated with it be deleted from the plans.

#### **Geotechnical Engineering Unit**

**Revise Phase I Environmental Site Assessment.** For all sites identified within the corridor ranked low for severity of potential impact, the data accumulated for the initial Phase I Assessment will be revisited prior to project right-of-way acquisition and construction and an updated review of agency files and public records will be conducted to determine if there has been any substantial change in the status since the report was prepared. For those sites ranked with a moderate to high expected severity of impact, a further review of records will be conducted to determine the status of any contamination assessments or remedial actions taking place at those sites. Phase II Site Assessments, including, at a minimum, soil and water sampling, will be conducted as necessary. *All the sites of concern have been tested for contaminated soil by the GeoEnvironmental Section. Parcel 59A, D&G Properties, has low levels of arsenic in the soil which is believed to be naturally occurring and not a concern for construction. Two underground home heating oil tanks and an oil and water separator tank were removed from the project limits without incident. Parcel 910, Tidewater Transit Company, Inc., has low levels of petroleum contaminated soil on their property that are not anticipated to be encountered during construction. The GeoEnvironmental Section is not aware of any outstanding geoenvironmental issues on this project.* 

**Provide evergreen vegetation along National Register-eligible boundary of the Goodman House and Doctor's Office.** Native evergreen vegetation will be planted at the edge of the project right-of-way from station 34 + 50 to station 36 + 00 on the preliminary design plans between the roadway and the Goodman House and Doctor's Office. Best planning practices will be used for tree removal to reduce impacts to the woods adjacent to the Goodman House and Doctor's Office. *This environmental commitment will be implemented during construction of the project.* 

R-2633B Permit Greensheet February 27, 2015 Page 3 of 13

#### **Division 3**

**Implement moratorium on construction of the Bridge over the Cape Fear and Toomers Creek from February 1 to June 15.** A construction moratorium shall be imposed as follows:

In order to protect shortnose sturgeon and other anadromous fish, there shall be no in- water work in the Cape Fear River and Toomer's Creek between February 1 and June 15 of any year. For the purposes of this moratorium, inwater is defined as the main channel where the vegetation line meets open water and extending 35 meters (115 feet) into adjacent wetlands on both sides of the channel. This condition was developed specifically for this project in coordination with the National Marine Fisheries Service, NC Division of Marine Fisheries and the NC Wildlife Resources Commission and applies to either vibratory or impact pile driving and activities associated with the construction of any temporary work bridge.

The 35-meter (115-foot) buffer from where the vegetation line meets the open water includes wetlands only and not upland areas.

**Procedures for construction of bridges over wetlands will utilize temporary work bridges to minimize impacts to wetlands.** Temporary work bridges will be required to construct the project's bridges over wetland areas at tributaries to Morgan's Branch, Cartwheel Branch, and Cape Fear River/ Toomers Creek. It is anticipated that both single and dual work bridges will be constructed. Finger bridges will be constructed at bent locations. Preliminary work bridge plans, including pile construction information, will be prepared before Concurrence Points 4B and 4C can be achieved. Construction within the main channel of the Cape Fear River may be accomplished using a barge. NCDOT has identified a wetland fill area on the west bank of the Cape Fear River adjacent to the proposed bridge location. This area appears to be an old roadbed leading to the remains of a pier on the river, south of the proposed alignment. NCDOT will consider using this as a temporary work bridge/construction easement for construction of the proposed bridge and the post construction removal of this fill area as a potential mitigation measure.

This environmental commitment will be implemented during construction of the project.

**The Project Engineer or contractor will inform all personnel associated with the project construction that manatees may be present in the project area during the months of June through October.** The Project Engineer will ensure that the Contractor has a copy of the US Fish and Wildlife Service *Guidelines for Avoiding Impacts to the West Indian Manatee - Precautionary Measures for Construction Activities in North Carolina Waters* on-site during construction. A copy of the Guidelines can be found in the Appendix of the Final EIS or at the following website address (http://nc- es.fws.gov/es/publications.html). The contractor is responsible for complying with the *Guidelines* and reviewing them with all personnel associated with the project construction.

# COMMITMENTS DEVELOPED DURING PERMITTING

#### **Division 3**

Bridge piles and bents shall be constructed using driven piles (hammer or vibratory) or drilled shaft construction methods. More specifically, jetting or other methods of pile driving are prohibited without prior written approval from the NCDWQ first.

All pile driving or drilling activities shall be enclosed in turbidity curtains unless otherwise approved by the NCDWQ.

All bridge construction shall be performed from the existing bridge, temporary work bridges, temporary causeways, or floating or sunken barges. If work conditions require barges, they shall be floated into position and then sunk. The barges shall not be sunk and then dragged into position. Under no circumstances should barges be dragged along the bottom of the surface water.

The permittee shall conform to the NCDOT policy entitled "Stream Crossing Guidelines for Anadromous Fish Passage (May 12, 1997) at all times.

#### **Division 3/Roadside Environmental Unit**

The post-construction removal of any temporary bridge structures must return the project site to its preconstruction contours and elevations. The impacted areas shall be revegetated with appropriate native species.

With exception of Creeping Red Fescue (*Festuca rubra*), tall fescue shall not be used in the establishment of temporary or permanent groundcover within riparian areas. For the establishment of permanent herbaceous cover, erosion control matting shall be used in conjunction with appropriate seeding on disturbed soils within the riparian area and on disturbed steep slopes with the following exception. Erosion control matting is not necessary if the area is contained by perimeter erosion control devices such as silt fence, temporary sediment ditches, basins, etc. Matting should be secured in place with staples, stakes, or wherever possible, live stakes of native trees. Erosion control matting placed in riparian areas shall not contain a nylon mesh grid, which can impinge and entrap small animals. For the establishment of temporary groundcover within riparian areas, hydroseeding along with wood or cellulose based hydro mulch applied from a fertilizer- and limestone-free tank is allowable at the appropriate rate in conjunction with the erosion control measures. Discharging hydroseed mixtures and wood or cellulose mulch into surface waters in prohibited. Riparian areas are defined as a distance 25 feet landward from top of stream bank.

All portions of the proposed project draining to 303(d) listed watersheds that are impaired due to turbidity shall be designed, constructed, and operated with sediment and erosion control measures that meet Design Standards in Sensitive Watersheds [15A NCAC 4B .0124]. However, due to the size of the project, NCDOT shall not be required to meet 15A NCAC 4B .OI24(a) regarding the maximum amount of uncovered acres.

This environmental commitment applies to Section B only.

R-2633B Permit Greensheet February 27, 2015 Page 5 of 13 NCDOT shall use best practices for tree removal to reduce impacts to the woods adjacent to the Goodman House and Doctor's Office and plant the edge of the right of way between stations 34+50 and 36+00 with native evergreens to further screen the new facility from the Goodman House and Doctor's Office, in accordance with the Concurrence Form for Assessment of Effects, agreed to and signed on January 1, 2006.

This environmental commitment applies to Section A only.

In accordance with project commitments, archaeological sites 31NH39\*\* (*Section B*) and 31BW604\*\* (*Section A*) shall be avoided by the installation of temporary protective fencing prior to construction to ensure no inadvertent impacts occur. *This environmental commitment applies to Sections AA & AB only.* 

# **Hydraulics Unit/Division 3**

If multiple pipes or barrels are required, they shall be designed to mimic natural stream cross section as closely as possible including pipes or barrels at flood plain elevation and/or sills where appropriate. Widening the stream channel should be avoided. Stream channel widening at the inlet or outlet end of structures typically decreases water velocity causing sediment deposition that requires increased maintenance and disrupts aquatic life passage.

Equalizer pipes in wetlands shall be installed at grade and shall not be installed below the wetland ground level for purposes of aquatic organism passage.

#### **Natural Environment Section**

The Department must implement the "Stream and Wetland Restoration Plan, Bishop Branch at NC87/Maco Road Brunswick County" dated September 9, 2010 submitted with the application package received October 19, 2010 for R-2633AA. The elevation of the restoration site should be field confirmed by the USACE Wilmington Field Office prior to release of construction equipment so that any field level changes can be completed. The on-site mitigation consists of 2.95 acres of wetland preservation, 570 linear feet of stream preservation, 0.63 acres of wetland restoration, and 66 linear feet of stream restoration. In total this is the equivalent of 0.925 acres of riparian wetland mitigation credits and 123 linear feet of stream restoration credits.

The applicant shall continue to pursue on-site mitigation opportunities as the plans are finalized for R-2633 B. *Addressed through final design and permit process for Section B.* 

As requested by the US Fish and Wildlife Service, the Department should conduct golden sedge (*Carex lutea*) surveys within suitable habitat for the New Hanover County portion of the project during the appropriate survey window (mid-April to mid-June) in 2011. These findings must be provided to the Corps of Engineers and the Service for their review. In the event that golden sedge is found within the project corridor, the permittee will immediately contact a representative of the Corps of Engineers and the US Fish and Wildlife Service in order to determine if consultation under the ESA will be required. *Habitat for golden sedge was assessed in January 2013. No habitat was found. USFWS concurred* 

R-2633B Permit Greensheet February 27, 2015 Page 6 of 13

#### Section 404 Permit

Compensatory mitigation for the unavoidable impacts (Section AA/AB and B) to 8.09 acres of riparian wetlands, 80.14 acres of non-riparian wetlands and 780 linear feet of stream associated with the proposed project shall be provided by the Ecosystem Enhancement Program (EEP), as outlined in the letter dated January 21, 2011 from William D. Gilmore, EEP Director. Pursuant to the In-Lieu-Fee Instrument signed July 28, 2010 between the State of North Carolina, Ecosystem Enhancement Program and the US Army Corps of Engineers the EEP will provide 16.19 acres of restoration equivalent riparian wetlands, 160.28 acres of restoration equivalent non-riparian wetlands and 1,560 linear feet of restoration equivalent warm water stream channel in the Cape Fear River Basin (Hydrologic Cataloging Unit 03030005 in accordance with Section F of the instrument. For wetlands, a minimum of 1:1 (impact to mitigation) must be in the form of wetland restoration.

Updated mitigation totals can be found in the latest 404, 401, and CAMA permits.

#### **Division 3/Roadside Environmental/Natural Environment Section**

#### Section 401 Permit

Mitigation for permanent impacts to 849 linear feet of stream is required. Mitigation will be provided through a combination of both on-site and offsite mitigation. It is understood that impacts and mitigation requirements for Section B are preliminary and may change once final design is completed.

Updated mitigation totals can be found in the latest 404, 401, and CAMA permits.

All on-site mitigation sites shall be protected in perpetuity by a conservation easement or through NCDOT fee simple acquisition and recorded in the NCDOT Natural Environment Unit mitigation geodatabase. Please be reminded that as-builts for the completed streams shall be submitted to the North Carolina Division of Water Quality 401 Wetlands Unit with the as-builts for the rest of the project. If the parameters of this condition are not met, then the permittee shall supply additional stream mitigation for the 66 linear feet of restoration.

Updated mitigation totals can be found in the latest 404, 401, and CAMA permits.

We understand that you have chosen to perform compensatory mitigation for permanent impacts to 669 linear feet of jurisdictional streams through the North Carolina Ecosystem Enhancement Program (EEP). EEP has indicated in a letter dated October 12, 2010 that they will assume responsibility for satisfying the federal Clean Water Act compensatory mitigation requirements for the above-referenced project, in accordance with the Tri- Party MOA signed on July 22, 2003 and the Dual-Party MOA signed on April 12, 2004. *Updated mitigation totals can be found in the latest 404, 401, and CAMA permits*.

Mitigation for permanent impacts to 89.17 acres of wetland is required. Mitigation will be provided through a combination of both onsite and offsite mitigation. It is understood that impacts and mitigation requirements for Section B are preliminary and may change once final design is completed *This has been resolved through the permit modification process*.

We understand that you have chosen to perform compensatory mitigation for the remaining 87.94 acres of impact (7.80 acres riparian and 80.14 acres non-riparian) wetlands through the North

R-2633B Permit Greensheet February 27, 2015 Page 7 of 13 Carolina Ecosystem Enhancement Program (EEP), and that the EEP has agreed to implement the mitigation for the project. EEP has indicated in a letter dated October 12, 2010 that they will assume responsibility for satisfying the federal Clean Water Act compensatory mitigation requirements for the above-referenced project, in accordance with the Tri-Party MOA signed on July 22, 2003 and the Dual- Party MOA signed on April 12, 2004. *Updated mitigation totals can be found in the latest 404, 401, and CAMA permits* 

# Natural Environment Section/Division 3

Impacts to Sections AA and AB of the project authorized when final design plans are completed for R-2633 Section B, a modification to the 401 Water Quality Certification shall be submitted with five copies and fees to the NC Division of Water Quality. Final designs shall reflect all appropriate avoidance, minimization, and mitigation for impacts to wetlands, streams, and other surface waters, and buffers. No construction activities that impact any wetlands, streams, or surface waters R-2633 Section B shall begin until after the permittee applies for, and receives, a written modification. *This has been resolved through the permit modification process.* 

The permit plans for R-2633 B dated 10/5/2010, received on 10/19/2010; permit drawings 1-61 or 61 are currently in the preliminary state and, accordingly R-2633B is not authorized for construction at this time. Construction may commence on Section B only after all appropriate and practicable avoidance and minimization measures have been employed, final design has been completed and plans have been approved by the District Commander. Prior to construction a modification request must be submitted to the District Commander. Also prior to authorization of the final project phase, a final JD on the LEDPA corridor must be complete. *This has been resolved through the permit modification process.* 

Upon completion of the final design plans for R-2633B, the NCDOT shall submit a CAMA Major Permit Application to DCM. No construction may begin on R-2633B until a CAMA permit is issued in accordance with the rules of the NC Coastal Resources Commission and permit modifications to the existing Section 404 and 401 permits. *This has been resolved through the permit modification process.* 

# Permit Modification conditions for Section B

All original conditions in the February 28, 2011 Section 404 Permit remain valid.

All of the authorized activities and conditions of the original Section 401 Water Quality Certification dated January 7, 2011 (reissuance on January 11, 2011) and modifications dated May 9, 2011 and April 5, 2012 still apply except where superseded by the Section 401 Certification.

#### **Division 3/Roadside Environmental Unit**

Turbidity curtains shall be used to isolate all in-water work areas from adjacent waterbody, including but not limited to pile driving/drilling or removal activities and excavation and filling activities. The turbidity curtains shall encircle the immediate work area but, shall not impede R-2633B Permit Greensheet February 27, 2015 Page 8 of 13 navigation. The turbidity curtains shall be properly maintained and retained in the water until construction is complete and shall only be removed when turbidity within the curtains reaches ambient levels.

### **Division 3**

Excavated material from the drill-shaft construction shall be removed from encasements directly into containment vessels and sufficient efforts shall be utilized to minimize spillage of spoil material into waters of the State.

The temporary work bridges shall be removed in their entirety within 90 days after they are no longer needed. However, if this timeframe occurs while the moratorium referenced in Condition No. 2 of the CAMA permit is in effect, then the temporary work bridge shall be removed in its entirety within 90 days of the moratorium end date.

During bridge construction, the permittee shall make every attempt to allow the same navigation that is currently possible in the Cape Fear River. If this is not possible, then adequate notice shall be provided to the public that navigation will be limited during construction. The notice shall include an estimate of the amount of time that the limited navigation will occur.

Barges shall be removed promptly when they are no longer needed.

Barges shall be utilized only in areas of sufficient depth such that the barges do not rest on the bottom during periods of low tide.

Caution shall be exercised with placement and removal of any barges to ensure that impacts to shallow water habitat are avoided and minimized to the maximum extent practicable.

The authorized project is located within a Primary Nursery Area (PNA). Therefore, in accordance with T15A:07H.0208 of the rules of the Coastal Resources Commission, no new dredging or excavation within PNA shall be permitted. Dredging in any manner, including "kicking" with boat propellers is not authorized. This prohibition shall be applied and enforced throughout the construction and any following maintenance activities

#### US Coast Guard Permit

The Contractor shall submit the plans and schedules of operation for approval at least 45 days prior to commencement of work in the waterways. One copy of such information shall be submitted concurrently to your Resident Engineer, the United States Coast Guard Commander (dpb); Federal Building, 4th Floor, 431 Crawford Street; Portsmouth, VA 23704-5004, and the U.S. Coast Guard Sector North Carolina at 2301 East Fort Macon Road, Atlantic Beach, NC 28512-5633. The information shall include a sketch of the waterways; the bridges; the location of any restrictions that will be placed in the waterways such as barges, anchors, and anchor lines; the location and height above mean high water and detailed description of any scaffolding, or netting; detailed description indicating the placement, type and dimension of any cofferdams if used. The schedules should also include the hours of operation and whether or not the equipment will be removed at night. The contractor shall

R-2633B Permit Greensheet February 27, 2015 Page 9 of 13 comply with all provisions of the Navigation Rules International - Inland, available from the Superintendent of Documents, U.S. Government Printing Office, Washington, D.C. The Contractor shall submit to the Resident Engineer a copy of all correspondence between the Coast Guard. No deviation from the approved plans and schedules of operation may be made unless the modification has previously been submitted and approved by the Coast Guard.

At no time during the work will the waterways be closed to navigation without prior approval from the Coast Guard. You are required to maintain close and regular contact with Coast Guard Sector North Carolina to keep them informed to activities in waterways at (252) 247-4570.

Barges that are used in the waterways during the project must be marked. *LIGHTING REQUIREMENTS FOR BARGES AND STRUCTURES NOT PART OF A BRIDGE OR APPROACH STRUCTURE* outlines temporary marking and lighting requirements for barges and structures not part of the bridge that will be used during construction. If barge or float anchor lines are used, they must be marked by buoys, which should be lighted. If you should have any questions, regarding lights on the barges or work floats, please contact Mr. John Walters, Chief, Waterways Management Section, at (757) 398-6230. Floating equipment shall have a radiotelephone capable of operation from its main control station in accordance with Part 26 of Title 33, Code of Federal Regulations and shall be monitored during all periods the floating equipment is on station.

During the progress of work, while the channels are in operation, should any material, machinery or equipment be lost, dumped, thrown overboard, sunk or misplaced which may be dangerous to or obstruct navigation, immediate notice shall be given to the Coast Guard and the object removed with the utmost dispatch. Until removal can be effected, the objects shall be properly marked in order to protect navigation. Notice to the Coast Guard shall give a description and location of any such object and the action taken or being taken to protect navigation.

Upon completion of the proposed project, an inspection of the waterways bottom shall be performed to insure that all construction waste materials have been completely removed. Certification will be required in writing by a licensed engineer or licensed surveyor that the waterway has not been impaired and all construction related debris has been cleared from it. The certification shall include the actual method used to conduct the inspection. The Contractor shall remove any bridge related debris, resulting from the current or prior work or occurrences, discovered during this survey

Upon completion of the bridgework, a responsible official of the North Carolina Department of Transportation shall verify as-built clearances and a statement attesting to the correctness of the clearances shall be forwarded to this office for record purpose. In lieu of verification by the above listed official, certification by a licensed surveyor or registered professional engineer registered in the State of North Carolina will be accepted.

Except as shown on the plans, no dredging, excavation, filling, rip-rap, or other work affecting the bottom, shall be done in conjunction with this work.

R-2633B Permit Greensheet February 27, 2015 Page 10 of 13 If during the periods of construction, permanent lighting cannot be maintained operable, the fenders of each pier shall be marked with a battery or power operated white light of not less than 60 flashes per minute and visible for a range of 2,000 yards on 90% of the nights of the year. Generally, a lamp of 20-candle power will meet these requirements. If necessary to obtain coverage required, a light or lights on the upstream and downstream sides shall be installed. The piers shall be so marked until the construction has been completed and permanent navigational lighting has been reinstalled and determined to be operating satisfactorily. Written approval from the Coast Guard of temporary lighting during periods of construction is required. No existing bridge navigation lights shall be impaired or blocked during darkness or periods of reduced visibility .

Compliance with the requirements stated herein does not relieve the contractor of the obligation or responsibility for compliance with the provisions of any other law or regulation as may be under the jurisdiction of the State of North Carolina, or any other federal, state or local authority having cognizance of any aspect of the location, construction or maintenance of said bridge. It is advised that the Coast Guard can levy monetary civil penalties for violations of bridge regulations and statutes.

No deviation from the approved plans may be made either before or after completion of the structures unless the modification of said plans has previously been submitted to and received the approval of the Commandant.

The construction of falsework, pilings, cofferdams or other obstructions, if required, shall be in accordance with plans submitted to and approved by the

Commander, Fifth Coast Guard District, prior to construction of the bridges. All work shall be so conducted that the free navigation of the waterway is not unreasonably interfered with and the present navigable depths are not impaired. Timely notice of any and all events that may affect navigation shall be given to the District Commander during construction of the bridges. The channel or channels through the structures shall be promptly cleared of all obstructions placed therein or caused by the construction of the bridges to the satisfaction of the District Commander, when in the judgment of the District Commander the construction work has reached a point where such action should be taken, but in no case later than 90 days after the bridges have been opened to traffic.

A bridge fendering system shall be installed and maintained in good condition by and at the expense of the owner of the bridges when so required by the District Commander. Said installation and maintenance shall be for the safety of navigation and be in accordance with plans submitted to and approved by the District Commander prior to its construction.

The bridge design accounts for vessel collision in accordance with Load and Resistance Factor Design Specifications and list the design vessel, therefore a fendering system is not required.

Clearance gauges shall be installed and maintained in a good and legible condition by and at the expense of the owner of the bridges when so required by the District Commander. The type of gauges and the locations in which they are to be installed will be submitted to the District Commander for approval.

R-2633B Permit Greensheet February 27, 2015 Page 11 of 13

### **Division 3/Natural Environment Section**

In accordance with project commitments made within the Record of Decision, dated October 2007, protective fencing shall be installed to ensure that no inadvertent impacts occur to populations of Pickering's Dawnflower, a listed Federal species of Concern and state-listed endangered species, outside the limits of the construction easement.

# Natural Environment Section

Due to the possibility that compaction, mechanized clearing and/or other site alterations might prevent any temporary coastal Wetland impact area from re-attaining pre-project coastal wetland functions, the permittee shall monitor temporary coastal wetland impacts for 3 years after project completion. The permittee shall schedule a meeting with DCM to verify the extent and location of temporary impacts upon project completion. The permittee shall then provide an annual update on any coastal wetland areas temporarily impacted by this project. This annual update shall consist of photographs and written report on the progress of these temporarily impacted areas in re-attaining coastal wetland jurisdictional status. Three years after project completion, the permittee shall schedule an agency field meeting with DCM to determine of the coastal wetland areas temporarily impacted by this project have re-attained pre-project coastal wetland functions. If, at the end of 3 years, the coastal wetland areas temporarily impacted by this project have not re- attained pre-project coastal wetland functions, DCM shall determine whether compensatory coastal wetland mitigation shall be required.

# Conditions from Section 404 and 401Mod dated February 12, 2015 and February 9, 2015

#### **Division 3/Roadside Environmental Unit**

Once the fill and fabric are removed from Site# 7 (temporary fill area), the site should be evaluated as to whether or not disking or ripping is necessary to eliminate long term compaction. The site should be planted with native species and monitored for at least two growing seasons to confirm complete wetland restoration. This monitoring should come in the form of visual observation of the species planted and a report concluding the jurisdictional status. Once monitoring has concluded an in-field meeting with the regulatory agencies should be arranged to determine if jurisdictional status has been restored.

#### Roadside Environmental Unit/Natural Environment Unit

REMEDIAL MITIGATION PLAN: If the restoration fails to meet the performance standards 2 years after completion of the restoration objectives, the restoration will be deemed unsuccessful. Within 60 days of notification by the Corps that the restoration is unsuccessful, the Permittee shall submit to the Corps an alternate compensatory mitigation proposal to fully offset the functional loss that occurred as a result o fthe project. The alternate compensatory mitigation proposal may be required to include additional mitigation to compensate for the temporal loss of wetland function associated with the unsuccessful compensatory mitigation activities. The Corps reserves the right to fully evaluate, amend, and approve or reject the alternate compensatory mitigation proposal. Within 120 days of Corps approval, the Permittee will complete the alternate compensatory mitigation proposal.

R-2633B Permit Greensheet February 27, 2015 Page 12 of 13 Due to the possibility that compaction and/or other site alterations might prevent portions of the temporary wetland impact area from re-attaining jurisdictional wetland status; the permittee shall provide an update on the wetland areas temporarily impacted at Site 7. This update shall be conducted two growing seasons after completion of the work at Site 7 and shall consist of photographs and a brief report on the progress of the areas in re-attaining pre-existing status. Upon submission of this update to the NCDWR, the permittee shall schedule an agency field meeting with the NCDWR to determine if the wetland areas temporarily impacted by this project have re-attained jurisdictional wetland status. If the wetland areas temporarily impacted by this project have not re-attained jurisdictional wetland status, the NCDWR shall determine if compensatory wetland mitigation is be required. [15A NCAC 02H.OS06(b)(2) and (b)(3)]

# Conditions from Section 404 and 401Mod dated February 18, 2015 and February 10, 2015

# **Division 3**

Measures must be included in the construction/installation of the culverts that will promote the safe passage of fish and other aquatic organisms. The dimension, pattern, and profile of the stream above and below the culverts should not be modified by widening the stream channel or by reducing the depth of the stream in connection with the construction activity. The width, height, and gradient of the proposed culverts should be such as to pass the average historical low flow and spring flow without adversely altering flow velocity. Spring flow should be determined from gage data, if available. In the absence of such data, bankfull flow can be used as a comparable level. Therefore, it is recommended that the current design consider dropping the center pipe to maintain flow and velocity during low flow conditions or install sills on the inlet ends of the floodplain pipes concentrating flow to one barrel.

See revised permit drawing 70A of 73

Riprap shall not be placed in the active thalweg channel or placed in the streambed in a manner that precludes aquatic life passage. Bioengineering boulders or structures should be properly designed, sized and installed.

See revised permit drawing 70A of 73

#### **Roadside Environmental**

For the 59 linear feet of streams being impacted due to site dewatering activities, the site shall be graded to its preconstruction contours and revegetated with appropriate native species.



#### DEPARTMENT OF THE ARMY WILMINGTON DISTRICT, CORPS OF ENGINEERS 69 DARLINGTON AVENUE WILMINGTON, NORTH CAROLINA 28403-1343

February 18, 2015

Regulatory Division

Action ID. SAW-1994-03552

Mr. Richard Hancock, P.E., Manager Project Development and Environmental Analysis Unit North Carolina Department of Transportation 1598 Mail Service Center Raleigh, North Carolina 27699-1598

Dear Mr. Hancock:

Reference the Department of the Army permit issued on January 13, 2011 and subsequent phased modification issued on July 9, 2013, to construct a fully controlled access freeway on new alignment from north of US 74/76 in Brunswick County to US 421 in New Hanover County (a distance of approximately 7.6 miles). There have also been modifications processed on August 23, 2013, August 28, 2014, and February 12, 2015. Reference is also made to your permit modification request dated January 7, 2015, clarification email dated January 23, 2015, and the associated plan sheets. The modification requests stream channel impacts associated with a new service road at an existing access location. The replacement and upgrade at the service road location would result in the additional impact to 27 linear feet of stream channel. The permit drawing sheets covered by this modification are R 2633-B permit drawing sheets 68, 69, 70A and 73 of 73 dated revised 9/3/2014.

We have determined that the proposed change is minor, and that a supplemental public notice is not necessary. Your permit is hereby modified to include the aforementioned changes as described in the modification request with additional special conditions identified below. It is understood that all other conditions of the original permit and previous modifications remain applicable, including the permit expiration date of December 31, 2016.

#### **Additional Special Conditions:**

1. In order to compensate for impacts associated with this permit, mitigation shall be provided in accordance with the provisions outlined on the most recent version of the attached Compensatory Mitigation Responsibility Transfer Form. The requirements of this form, including any special conditions listed on this form, are hereby incorporated as special conditions of this permit modification authorization.

2. Measures must be included in the construction/installation of the culverts that will promote the safe passage of fish and other aquatic organisms. The dimension, pattern, and profile of the stream above and below the culverts should not be modified by widening the stream channel or by reducing the depth of the stream in connection with the construction activity. The width, height, and gradient of the proposed culverts should be such as to pass the average historical low flow and spring flow without adversely altering flow velocity. Spring flow should be determined from gage data, if available. In the absence of such data, bankfull flow can be used as a comparable level. *Therefore, it is recommended that the current design consider dropping the center pipe to maintain flow and velocity during low flow conditions or install sills on the inlet ends of the floodplain pipes concentrating flow to one barrel.* 

This modification approval and referenced plans will be utilized for future compliance of the project. If you have questions, please contact Brad Shaver of the Wilmington Regulatory Field Office, at telephone (910) 251-4611.

Sincerely,

Henry Wicken



Kevin P. Landers Sr. Colonel, U. S. Army District Commander

Copies Furnished (electronic):

Mr. Stoney Mathis, NCDOT Ms. Rachelle Beauregard, NCDOT Mr. Mason Herndon, NCDENR-DWR Mr. Stephen Lane, NCDENR-DCM Mr. Steve Sollod, NCDENR-DCM Ms. Beth Harmon, NCEEP Mr. Todd Tugwell, USACE Ms. Cindy Corbett, USACE

# U.S. ARMY CORPS OF ENGINEERS Wilmington District **Compensatory Mitigation Responsibility Transfer Form**

Permittee: North Carolina Department of Transportation Project Name: R-2633 A and B Wilmington Bypass

Action ID: SAW-1994-03552 **County:** Brunswick

Instructions to Permittee: The Permittee must provide a copy of this form to the Mitigation Sponsor, either an approved Mitigation Bank or the North Carolina Ecosystem Enhancement Program (NCEEP), who will then sign the form to verify the transfer of the mitigation responsibility. Once the Sponsor has signed this form, it is the Permittee's responsibility to ensure that to the U.S. Army Corps of Engineers (USACE) Project Manager identified on page two is in receipt of a signed copy of this form before conducting authorized impacts, unless otherwise specified below. If more than one mitigation Sponsor will be used to provide the mitigation associated with the permit, or if the impacts and/or the mitigation will occur in more than one 8-digit Hydrologic Unit Code (HUC), multiple forms will be attached to the permit, and the separate forms for each Sponsor and/or HUC must be provided to the appropriate mitigation Sponsors.

Instructions to Sponsor: The Sponsor must verify that the mitigation requirements shown below are available at the identified site. By signing below, the Sponsor is accepting full responsibility for the identified mitigation, regardless of whether or not they have received payment from the Permittee. Once the form is signed, the Sponsor must update the appropriate ledger and provide a copy of the signed form to the Permittee and to the USACE Bank/In-Lieu Fee Program Manager. The Sponsor must also comply with all reporting requirements established in their authorizing instrument.

#### ADDITIONAL Permitted Impacts and Compensatory Mitigation Requirements:

Permitted Impa	cts Requiring Mit	tigation*	8-digit HUC and Basin: 03030005, Cape Fear River Basin							
Strea	m Impacts (linea	r feet)	Wetland Impacts (acres)							
Warm	Cool	Cold	Riparian Riverine	Riparian Non-riverine	Non-Riparian	Coastal				
27										

\*If more than one mitigation sponsor will be used for the permit, only include impacts to be mitigated by this sponsor.

#### ADDITIONAL **Compensatory** Mitigation 8-digit HUC and Basin: 03030005, Cape Fear River Basin **Requirements:**

Strea	am Mitigation (cr	edits)	Wetland Mitigation (credits)						
Warm	Cool	Cold	Riparian Riverine	Riparian Non-riverine	Non-Riparian	Coastal			
54									

Mitigation Site Debited: NCEEP

(List the name of the bank to be debited. For umbrella banks, also list the specific site. For NCEEP, list NCEEP. If the NCEEP acceptance letter identifies a specific site, also list the specific site to be debited).

#### Section to be completed by the Mitigation Sponsor

Statement of Mitigation Liability Acceptance: I, the undersigned, verify that I am authorized to approve mitigation transactions for the Mitigation Sponsor shown below, and I certify that the Sponsor agrees to accept full responsibility for providing the mitigation identified in this document (see the table above), associated with the USACE Permittee and Action ID number shown. I also verify that released credits (and/or advance credits for NCEEP), as approved by the USACE, are currently available at the mitigation site identified above. Further, I understand that if the Sponsor fails to provide the required compensatory mitigation, the USACE Wilmington District Engineer may pursue measures against the Sponsor to ensure compliance associated with the mitigation requirements.

Mitigation Sponsor Name:\_

Name of Sponsor's Authorized Representative:

Signature of Sponsor's Authorized Representative

**Date of Signature** 

#### USACE Wilmington District Compensatory Mitigation Responsibility Transfer Form, Page 2

#### **Conditions for Transfer of Compensatory Mitigation Credit:**

- Once this document has been signed by the Mitigation Sponsor and the USACE is in receipt of the signed form, the Permittee is no longer responsible for providing the mitigation identified in this form, though the Permittee remains responsible for any other mitigation requirements stated in the permit conditions.
- Construction within jurisdictional areas authorized by the permit identified on page one of this form can begin only
  after the USACE is in receipt of a copy of this document signed by the Sponsor, confirming that the Sponsor has
  accepted responsibility for providing the mitigation requirements listed herein. For authorized impacts conducted by
  the North Carolina Department of Transportation (NCDOT), construction within jurisdictional areas may proceed upon
  permit issuance; however, a copy of this form signed by the Sponsor must be provided to the USACE within 30 days of
  permit issuance. NCDOT remains fully responsible for the mitigation until the USACE has received this form, confirming
  that the Sponsor has accepted responsibility for providing the mitigation requirements listed herein.
- Signed copies of this document must be retained by the Permittee, Mitigation Sponsor, and in the USACE administrative records for both the permit and the Bank/ILF Instrument. It is the Permittee's responsibility to ensure that the USACE Project Manager (address below) is provided with a signed copy of this form.
- If changes are proposed to the type, amount, or location of mitigation after this form has been signed and returned to the USACE, the Sponsor must obtain case-by-case approval from the USACE Project Manager and/or North Carolina Interagency Review Team (NCIRT). If approved, higher mitigation ratios may be applied, as per current District guidance and a new version of this form must be completed and included in the USACE administrative records for both the permit and the Bank/ILF Instrument.

#### **Comments/Additional Conditions:**

These additional impacts are needed for the modification request dated January 7, 2015.

This form is not valid unless signed by the mitigation Sponsor and USACE Project Manager. For questions regarding this form or any of the conditions of the permit authorization, contact the Project Manager at the address below.

USACE Project Manager: USACE Field Office:

Brad Shaver Wilmington Regulatory Field Office US Army Corps of Engineers 69 Darlington Avenue Wilmington, NC 28403 brad.e.shaver@usace.army.mil

Email:

**USACE Project Manager Signature** 

February 13, 2015 Date of Signature

Current Wilmington District mitigation guidance, including information on mitigation ratios, functional assessments, and mitigation bank location and availability, and credit classifications (including stream temperature and wetland groupings) is available at <a href="http://ribits.usace.army.mil">http://ribits.usace.army.mil</a>.



Pat McCrory Governor Donald van der Vaart Secretary

February 10, 2015

Mr. Richard W. Hancock, P.E., Manager Project Development and Environmental Analysis North Carolina Department of Transportation 1598 Mail Service Center Raleigh, North Carolina, 27699-1598

Subject: Modification to the 401 Water Quality Certification Pursuant to Section 401 of the Federal Clean Water Act and ISOLATED WETLANDS PERMIT Pursuant to IWGP100000 with ADDITIONAL CONDITIONS for proposed construction of the Wilmington Bypass from US 17 in Brunswick County, north of the NC 87 intersection, to US 421 in New Hanover County. Federal Aid Project Nos. NHF-0017(96) and STM-0017(97), State Project Nos. 34491.1.3.GV2 and 34497.3.ST1, Brunswick and New Hanover Counties, TIP R-2633AA/AB and R-2633B.

NCDWR Project No. 20100867 v. 8

Dear Mr. Hancock:

Attached hereto is a modification of Certification No. 3842 issued to The North Carolina Department of Transportation (NCDOT) dated January 13, 2011 and modifications dated May 9, 2011; April 5, 2012; May 31, 2013; August 19, 2013; March 26, 2014, August 15, 2014 and February 9, 2015.

If we can be of further assistance, do not hesitate to contact us.

S. Jay Zimmerman, Acting Director

Division of Water Resources

Attachments

Electronic copy only distribution:

Brad Shaver, US Army Corps of Engineers, Wilmington Field Office Stoney Mathis, Division 3 Environmental Officer Colin Mellor, NC Department of Transportation Chris Rivenbark, NC Department of Transportation Dr. Cynthia Van Der Wiele, US Environmental Protection Agency Gary Jordan, US Fish and Wildlife Service Travis Wilson, NC Wildlife Resources Commission Steve Sollod, NC Division of Coastal Management Jason Elliott, NCDOT, Natural Environment Section Beth Harmon, Ecosystem Enhancement Program NC Division of Water Resources Raleigh Central Office File Copy

> 1617 Mail Service Center, Raleigh, North Carolina 27699-1617 Phone: 919-807-6300 \ Internet: www.ncdenr.gov

> > An Equal Opportunity \ Affirmative Action Employer

#### Modification to the 401 Water Quality Certification Pursuant to Section 401 of the Federal Clean Water Act and ISOLATED WETLANDS PERMIT Pursuant to IWGP100000 with ADDITIONAL CONDITIONS

THIS CERTIFICATION is issued in conformity with the requirements of Section 401 Public Laws 92-500 and 95-217 of the United States and subject to the North Carolina Division of Water Resources (NCDWR) Regulations in 15 NCAC 2H .0500 and ISOLATED WETLANDS PERMIT Pursuant to IWGP100000. This certification authorizes the NCDOT to impact an additional 86 linear feet of jurisdictional streams in Brunswick County. The project shall be constructed pursuant to the modification dated received January 7, 2015. The authorized impacts are as described below:

Site	Permanent Fill in Intermittent Stream (linear ft)	Temporary Fill in Intermittent Stream (linear ft)	Permanent Fill in Perennial Stream (linear ft)	Temporary Fill in Perennial Stream (linear ft)	Total Stream Impact (linear ft)	Stream Impacts Requiring Mitigation (linear ft)
Original approved impacts at Site 21 on -Y8E-	0	0	0	0	0	0
New additional impacts with this approval at Site 21 on -Y8E-	27	59	0	0	86	0
Total	27	59	0	0	86	0

Total Stream Impact for (Site 21): 86 linear feet

The application provides adequate assurance that the discharge of fill material into the waters of the Cape Fear River basin in conjunction with the proposed development will not result in a violation of applicable Water Quality Standards and discharge guidelines. Therefore, the State of North Carolina certifies that this activity will not violate the applicable portions of Sections 301, 302, 303, 306, 307 of PL 92-500 and PL 95-217 if conducted in accordance with the application and conditions hereinafter set forth.

This approval is only valid for the purpose and design that you submitted in your modified application dated received January 7, 2015 and additional information provided on January 23, 2015. All the authorized activities and conditions of certification associated with the original Water Quality Certification dated January 13, 2011 and modifications dated May 9, 2011; April 5, 2012; May 31, 2013; August 19, 2013; March 26, 2014; August 15, 2014 and February 9, 2015 still apply except where superceded by this certification. Should your project change, you are required to notify the NCDWR and submit a new application. If the property is sold, the new owner must be given a copy of this Certification and approval letter, and is thereby responsible for complying with all the conditions. If any additional wetland impacts, or stream impacts, for this project (now or in the future) exceed one acre or 150 linear feet, respectively, additional compensatory mitigation may be required as described in 15A NCAC 2H.0506 (h) (6) and (7). For this approval to remain valid, you are required to comply with all the conditions listed below. In addition, you should obtain all other federal, state or local permits before proceeding with your project including (but not limited to) Sediment and Erosion control, Coastal Stormwater, Non-discharge and Water Supply watershed regulations. This Certification shall expire on the same day as the expiration date of the corresponding Corps of Engineers Permit.

#### Condition(s) of Certification:

1. This modification is applicable only to the additional proposed activities. All of the authorized activities and conditions of certification associated with the original Water Quality Certification dated January 13, 2011 and subsequent modifications dated May 9, 2011; April 5, 2012; May 31, 2013; August 19, 2013; March 26, 2014; August 15, 2014 and February 9, 2015 still apply except where superseded by this certification.

- For the 59 linear feet of streams being impacted due to site dewatering activities, the site shall be graded to its preconstruction contours and revegetated with appropriate native species. [15A NCAC 02H.0506(b)(2)]
- 3. If multiple pipes or barrels are required, they shall be designed to mimic natural stream cross section as closely as possible including pipes or barrels at flood plain elevation and/or sills where appropriate. Widening the stream channel should be avoided. Stream channel widening at the inlet or outlet end of structures typically decreases water velocity causing sediment deposition that requires increased maintenance and disrupts aquatic life passage. [15A NCAC 02H.0506(b)(2)]
- 4. Riprap shall not be placed in the active thalweg channel or placed in the streambed in a manner that precludes aquatic life passage. Bioengineering boulders or structures should be properly designed, sized and installed. [15A NCAC 02H.0506(b)(2)]

Violations of any condition herein set forth may result in revocation of this Certification and may result in criminal and/or civil penalties. This Certification shall become null and void unless the above conditions are made conditions of the Federal 404 and/or Coastal Area Management Act Permit. This Certification shall expire upon the expiration of the 404 or CAMA permit.

If you wish to contest any statement in the attached Certification you must file a petition for an administrative hearing. You may obtain the petition form from the office of Administrative hearings. You must file the petition with the office of Administrative Hearings within sixty (60) days of receipt of this notice. A petition is considered filed when it is received in the office of Administrative Hearings during normal office hours. The Office of Administrative Hearings accepts filings Monday through Friday between the hours of 8:00am and 5:00pm, except for official state holidays. The original and one (1) copy of the petition must be filed with the Office of Administrative Hearings.

The petition may be faxed-provided the original and one copy of the document is received by the Office of Administrative Hearings within five (5) business days following the faxed transmission. The mailing address for the Office of Administrative Hearings is:

Office of Administrative Hearings 6714 Mail Service Center Raleigh, NC 27699-6714 Telephone: (919)-431-3000, Facsimile: (919)-431-3100

A copy of the petition must also be served on DENR as follows:

Mr. John Evans, General Counsel Department of Environment and Natural Resources 1601 Mail Service Center

This the 10th day of February 2015

DIVISION OF WATER RESOURCES

approntar:

S. Jay Zimmerman, Acting Director Division of Water Resources

WQC No. 3842



# North Carolina Department of Environment and Natural Resources

Pat McCrory Governor	Donald van Secre	
NCDWR Project No.:	County:	
Applicant:		
Project Name:		
Date of Issuance of 401 Water Quality Certification:		
<b>Certificate of Completion</b> Upon completion of all work approved within the 401 Wate any subsequent modifications, the applicant is required to re Unit, North Carolina Division of Water Resources, 1650 M may be returned to NCDWR by the applicant, the applicant necessary to send certificates from all of these.	turn this certificate to the 401 Transportation Per ail Service Center, Raleigh, NC, 27699-1650. Th	rmitting nis form
Applicant's Certification		
I,, hereby sta was used in the observation of the construction such that the compliance and intent of the 401 Water Quality Certification specifications, and other supporting materials.	te that, to the best of my abilities, due care and di construction was observed to be built within sub n and Buffer Rules, the approved plans and	iligence ostantial
Signature:	Date:	
Agent's Certification		
I,, hereby sta was used in the observation of the construction such that the compliance and intent of the 401 Water Quality Certification specifications, and other supporting materials.	construction was observed to be built within sub	ligence ostantial
Signature:	Date:	
Engineer's Certification		
Partial Final		
I,, as a duly Carolina, having been authorized to observe (periodically, w Permittee hereby state that, to the best of my abilities, due ca construction such that the construction was observed to be b Water Quality Certification and Buffer Rules, the approved	are and diligence was used in the observation of the uilt within substantial compliance and intent of the uilt within substantial compliance and intent of the uilt within substantial compliance and intent of the unit of th	he ne 401
Signature R	egistration No Date	
1617 Mail Service Center, Raleigh		

Phone: 919-807-6300 \ Internet: www.ncdenr.gov

An Equal Opportunity \ Affirmative Action Employer



North Carolina Department of Environment and Natural Resources

Pat McCrory Governor Donald R. van der Vaart Secretary

February 16, 2015

and the second

Mr. Richard W. Hancock, P.E. Manager, PDEA NC Department of Transportation 1548 Mail Service Center Raleigh, NC 27699-1548

RE: Refinement of CAMA Major Development Permit No. 76-13 (TIP No. R-2633B). Wilmington Bypass (B-Section), Brunswick and New Hanover Counties.

Dear Mr. Hancock:

This letter is in response to your requests, dated January 7, 2015, January 23, 2015, and February 6, 2015 for authorization to revise the construction plans for the project.

The first request is to allow the addition of a service road at Site 21, including the replacement and extension of the three existing 36" diameter pipes with three 42" diameter pipes. This service road is proposed to maintain access of adjoining parcels to the state road system and is shown on revised Permit Drawings 68, 69, and 70A of 73.

The second request is to revise multiple permit drawings to reflect five feet of mechanized clearing beyond toe of fill. The mechanized clearing would occur from US 74/76 east of Malmo to SR 1430 (Cedar Hill Road) and is needed to accommodate ongoing construction requirements. The request also indicates that temporary fill and mechanized clearing is needed at Site 7 to allow the installation of the bridge over the railroad tracks. Additionally, the second and third requests indicate that the detour drawing for Site 19 (Sheet 2L) has been revised to specify that the temporary pipes would be buried one foot below the existing streambed. Permit Drawings 62 to 67 of 73 have also been revised to accommodate the changes noted above.

Through this Letter of Refinement, the NC Division of Coastal Management (DCM) conveys its determination that the above referenced requests are consistent with existing State rules and regulations and is keeping with the original purpose and intent of CAMA Permit No. 76-13. DCM authorizes the proposed revisions to the plans as described in your requests, dated January 7, 2015, January 23, 2015, and February 6, 2015, including; three (3) revised drawings dated September 3, 2014, fifty-four (54) revised drawings dated January 20, 2015 and four (4) revised drawings dated February 4, 2015.

This letter shall be attached to the original of amended CAMA Permit No. 76-13 and all documents must be readily available on site when a DCM representative inspects the project for compliance. All conditions and stipulations of the active permit remain in force unless altered herein.

Please contact Stephen Lane at (252) 808-2808 ext. 208 or Steve Sollod at (919) 707-9152 if you have any questions or concerns.

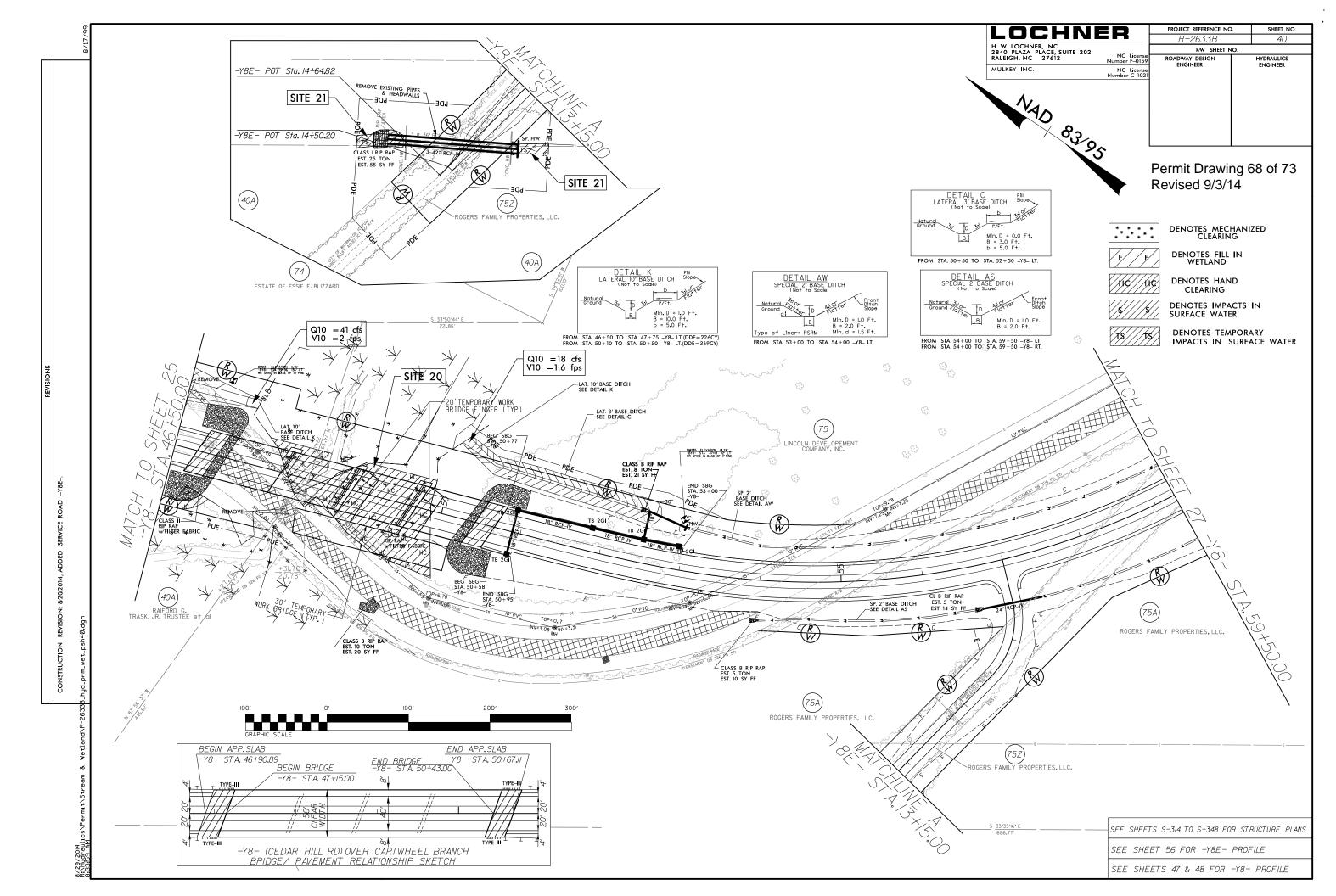
Sincerely,

. Dougle V Hoggett-

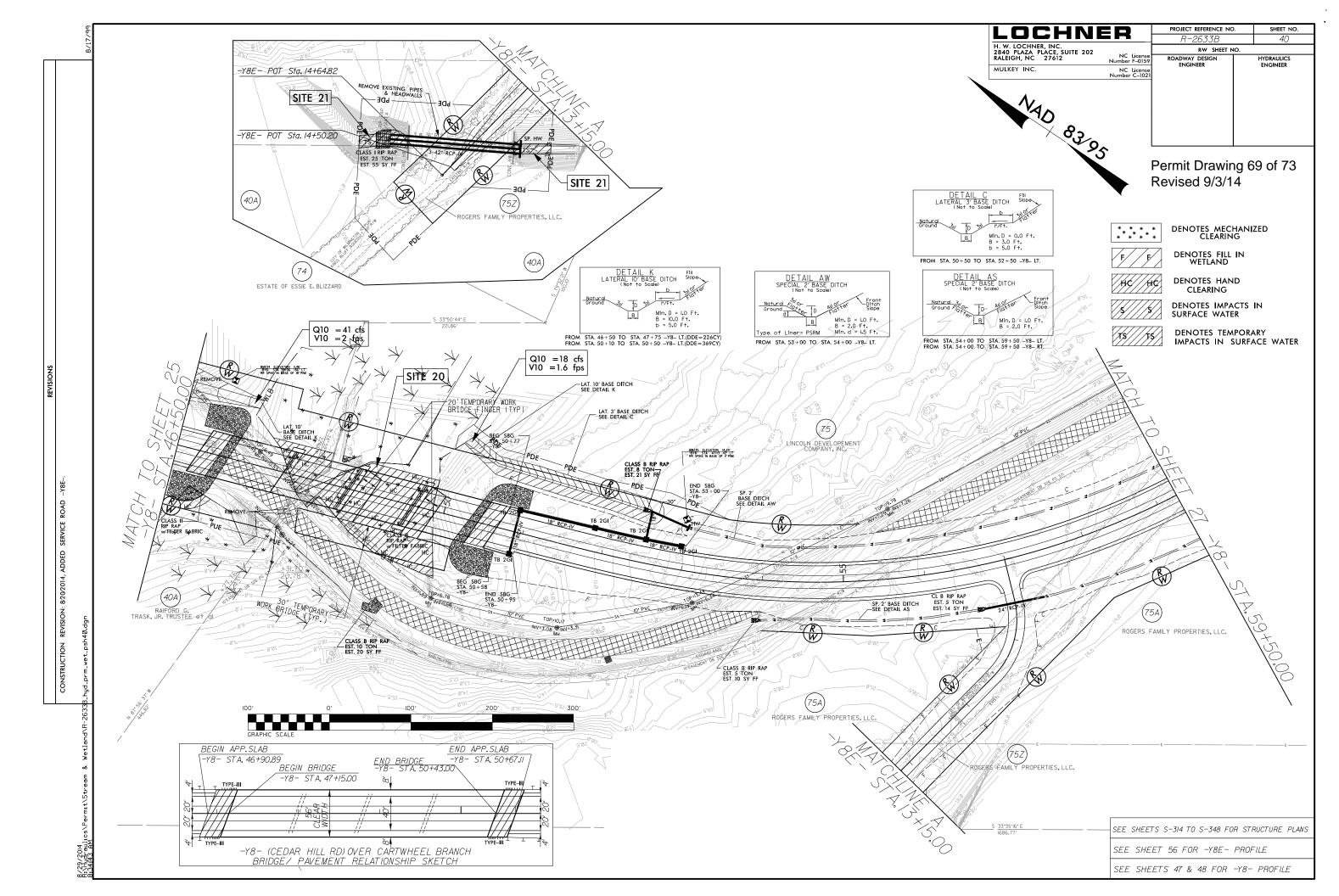
Doug Huggett Manager, Major Permits and Federal Consistency NC Division of Coastal Management

cc: Stephen Lane, NCDCM Steve Sollod, NCDCM Brad Shaver, USACE Mason Herndon, DWR Rachelle Beauregard, NCDOT Stonewall Mathis, NCDOT

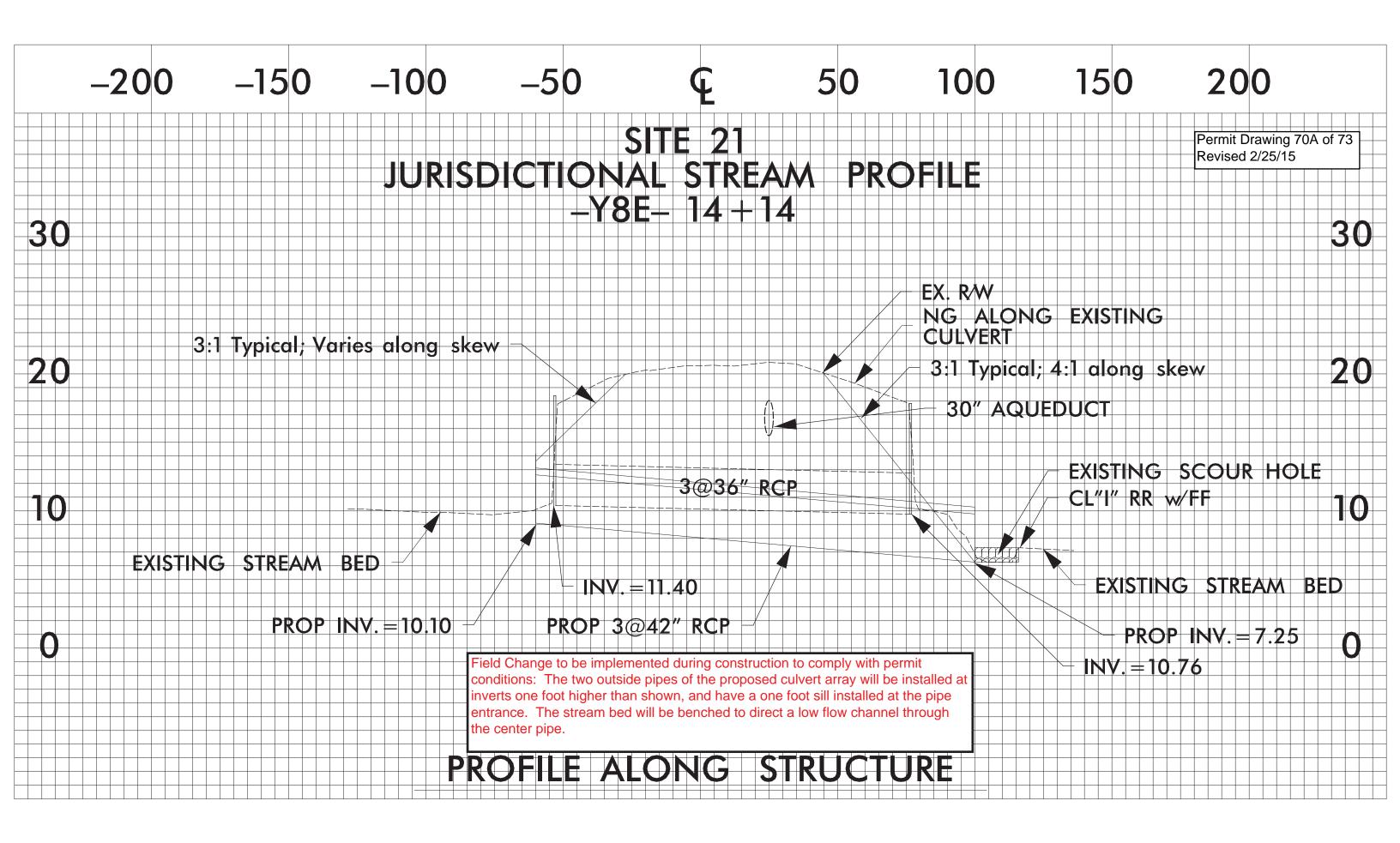
.



:



:



					14/1			PACT SUMM	IARY			CE WATER IN		
			404	CAMA	VVE	ETLAND IMP	ACTS	404	CAMA		SURFA	Existing	Existing	
			Permanent	Permanent	Temp.	Excavation	Mechanized	Hand	Hand	Permanent	Temp.	Channel	Channel	Natural
Site	Station	Structure	Fill In	Fill In	Fill In	in	Clearing	Clearing	Clearing	SW	SW	Impacts	Impacts	Stream
No.	(From/To)	Size / Type	Wetlands	Wetlands	Wetlands	Wetlands	in Wetlands	in Wetlands	in Wetlands	-	impacts	Permanent	Temp.	Design
	(11011,110)	0.207 1900	(ac)	(ac)	(ac)	(ac)	(ac)	(ac)	(ac)	(ac)	(ac)	(ft)	(ft)	(ft)
1***	-L- 24+75 Lt.	Roadway Fill	()	()	()	()	()	()	()	()	()	( )	X-7	( )
2***	-L- 37+96 Rt.	Bridge												
3****	-LREV- 339+73 to 358+92	Roadway Fill	7.51			0.03		0.58						
4	-RP_D1- 22+60	Deleted due to new JS delineation												
5*	-LREV- 372+74 to -L-85+08	Roadway Fill	1.04					0.12						
6*	-L- 109+28 to 134+54	Roadway Fill	9.72					1.13						
6A**	-L- 138+11 to 140+70	Roadway Fill	0.68											
6B**	-L- 141+20 to 144+29	Roadway Fill	0.41					0.02						
7*	-L- 146+78 to 165+66	Roadway Fill	10.57					0.84						
8	-L 166+60	Deleted due to new JS delineation												
9*	-L- 186+97 to 191+88	Roadway Fill	1.04					0.09						
10	-RP_D2- 19+20 Lt.	Deleted due to new JS delineation												
11*	-L- 194+75 to 216+13	Roadway Fill; 3@42"	8.72					0.93		0.07	<0.01	205	20	
12	-L- 230+39 to 242+11	Deleted due to new JS delineation												
13	-L- 256+36 to 265+87	Deleted due to new JS delineation												
14*	-L- 264+32 to 266+94	Bridge					0.03	0.20		<0.01				
	2 201102 10 200101	Temp. Work Bridge						0.10						
15*	319+46 to 387+92	Bridge	0.05			*****0.93		10.48	7.79	0.13	0.03			
-		Temp. Work Bridge						6.43	4.70					
16*	-L- 399+43 to 400+51	Roadway Fill	0.22											
17***	-Y5-16+25 Rt	48" RCP												
18***	- <del>Y5-16+25 Lt</del>	18" RCP												
19*	-Y7- 52+09	Culvert								<0.01	<0.01	5	39	
	-Y7 DET- 16+45	Detour Culvert			0.06			0.03			0.61		90	
20*	-Y8- 47+74 to 49+88	Bridge	<0.01				0.04	0.17						
-	-Y8- 48+78 to 49+95	Temp. Work Bridge						0.14						
21	-Y8E-	3@42" RCP-IV	39.96		0.06	0.96			12.49	0.02	0.02	27 237	59 208	
TOTAL	S:						0.07	21.25			0.65			0.00