

# STATE OF NORTH CAROLINA DEPARTMENT OF TRANSPORTATION

ROY COOPER GOVERNOR JAMES H. TROGDON, III Secretary

November 6, 2019

U.S. Army Corps of Engineers Asheville Regulatory Field Office 151 Patton Avenue, Room 208 Asheville, NC 28801-5006

ATTN: Ms. Nicholle Braspennickx, NCDOT Regulatory Coordinator

Subject: Request for Individual Section 404 Permit and Section 401 Water Quality Certification for the upgrade of existing Mallard Creek Road (SR 2467) from W.T. Harris Boulevard (SR 2665) to the intersection of Hubbard Road (SR 2494) and continuing southeast on new location to Sugar Creek Road (SR 2480) with an additional extension from Rumple Road (SR 2501) to Neal Road (SR 2498) in Mecklenburg County. Federal Aid Project No. STPDA-5238 (4) & (5), Division 10, TIP U-2507 A, WBS 34811.2.3.

### Reference: Section 404 Permit dated November 20, 2012, Action ID: SAW-2008-02424 Section 401 Water Quality Certification dated May 24, 2012, Certification No. 3921

Dear Madam:

The North Carolina Department of Transportation is in the process of completing construction to widen the existing Mallard Creek Road from H.T. Harris Boulevard (SR 2665) to the intersection of Hubbard Road (SR 2494) and continuing southeast on new location to Sugar Creek Road (SR 2480) with an additional extension from Rumple Road (SR 2501) to Neal Road (SR 2498) in Mecklenburg County.

The previously issued Individual Permit has expired, and construction at Impact Site 6 is incomplete.

Please see the enclosed ENG form, permit drawings for Site 6, and adjacent landowner address. The previous Permit Package (including permits, certifications, mitigation acceptance and drawings) can be found on the NCDOT Permits webpage at: <u>https://xfer.services.ncdot.gov/pdea/PermIssued/</u> in the Archived Permits section.

NCDOT is only requesting permitting for Site 6, as all other sites have been completed. Impacts and site descriptions for Site 6 remain as previously permitted:

Widening of W.T. Harris Blvd results in the impact to 0.01 acre of wetland by way of mechanized clearing, as well as the need to lengthen a 24" concrete pipe, resulting in 12 feet of permanent loss of water impact and 16 feet of bank stabilization.

NCDOT herby requests authorization for the above-described activities at Site 6

### **Natural Environment Updates**

Since the December 2011 application, the northern long-eared bat, and rusty-patched bumble bee have been added to the list of Federally protected species for Mecklenburg County.

Northern long-eared bat:

Please find attached 4(d) memo, dated October 2, 2019 indicating that the proposed action does not require separate consultation on the grounds that the proposed action is consistent with the final Section 4(d) rule. This memo was sent to the USFWS on November 6, 2019.

Rusty-patched bumble bee:

The USFWS does not require surveys for the rusty-patched bumble bee as it assumes the state is unoccupied by the rusty-patched bumble bee.

Scientific Name	Common Name	Federal Status	Habitat Present	Biological Conclusion	Last Survey	
Helianthus schweinitzii Schweinitz's sunflower		Endangered	Yes	No Effect	10/21/2019	
Rhus michauxii	Michaux's sumac	Endangered	Yes	No Effect	10/21/2019	
<i>Echinacea laevigata</i> Smooth coneflower		Endangered	Yes	No Effect	10/21/2019	
Lasmigona decorata	Carolina heelsplitter	Endangered	No	No Effect	8/9/2008	
Myotis septentrionalis	Northern long-eared bat	Threatened	Yes	4(d)		
Bombus affinis	Rusty-patched bumble bee	Endangered	*	*	*	

**Table 1: Federally Protected Species in Mecklenburg County** 

\* = The [FWS] Service does not require surveys for RPBB in North Carolina because FWS assumes the state is unoccupied by RPBB.

### **Human Environment Updates**

NCDOT Historic Architecture staff confirmed the information in the December 2011 application from the FHWA and SHPO remains accurate. In addition, the resources identified in the December 2011 application are not located in the area of the remaining site to be constructed.

Thank you for your assistance with this project. If you have any questions or need additional information, please contact Michael Turchy at maturchy@ncdot.gov or (919) 707-6157. A copy of this permit application and its distribution list will be posted on the NCDOT website at: <a href="https://xfer.services.ncdot.gov/pdea/PermApps/">https://xfer.services.ncdot.gov/pdea/PermApps/</a>

Sincerely,

Michael Ly

Philip S. Harris III, P.E., C.P.M. Environmental Analysis Unit Head

ec: Standard Permit Application Distribution List

#### U.S. ARMY CORPS OF ENGINEERS **APPLICATION FOR DEPARTMENT OF THE ARMY PERMIT** 33 CFR 325. The proponent agency is CECW-CO-R.

Public reporting for this collection of information is estimated to average 11 hours per response, including the time for reviewing instructions, searching existing data sources, gathering and maintaining the data needed, and completing and reviewing the collection of information. Send comments regarding this burden estimate or any other aspect of the collection of information, including suggestions for reducing this burden, to Department of Defense, Washington Headquarters, Executive Services and Communications Directorate, Information Management Division and to the Office of Management and Budget, Paperwork Reduction Project (0710-0003). Respondents should be aware that notwithstanding any other provision of law, no person shall be subject to any penalty for failing to comply with a collection of information if it does not display a currently valid OMB control number. Please DO NOT RETURN your form to either of those addresses. Completed applications must be submitted to the District Engineer having jurisdiction over the location of the proposed activity.

#### PRIVACY ACT STATEMENT

Authorities: Rivers and Harbors Act, Section 10, 33 USC 403; Clean Water Act, Section 404, 33 USC 1344; Marine Protection, Research, and Sanctuaries Act, Section 103, 33 USC 1413; Regulatory Programs of the Corps of Engineers; Final Rule 33 CFR 320-332. Principal Purpose: Information provided on this form will be used in evaluating the application for a permit. Routine Uses: This information may be shared with the Department of Justice and other federal, state, and local government agencies, and the public and may be made available as part of a public notice as required by Federal law. Submission of requested information is voluntary, however, if information is not provided the permit application cannot be evaluated nor can a permit be issued. One set of original drawings or good reproducible copies which show the location and character of the proposed activity must be attached to this application (see sample drawings and/or instructions) and be submitted to the District Engineer having jurisdiction over the location of the proposed activity. An application that is not completed in full will be returned.

	(ITEMS 1 THRU 4 TO BE	FILLED BY THE CORPS)						
1. APPLICATION NO.	2. FIELD OFFICE CODE	3. DATE RECEIVED	4. DATE APPLICATION COMPLETE					
(ITEMS BELOW TO BE FILLED BY APPLICANT)								
5. APPLICANT'S NAME		8. AUTHORIZED AGENT'S NAME AND TITLE (agent is not required)						
First - Philip Middle - S	Last - Harris	First - Middle	e - Last -					
Company - NCDOT		Company -						
E-mail Address - pharris@ncdot.gov	7	E-mail Address -						
6. APPLICANT'S ADDRESS:		9. AGENT'S ADDRESS:						
Address- 1598 Mail Service Cente	er	Address-						
City - Raleigh State - N	C Zip - 27699 Country - USA	City - Sta	te - Zip - Country -					
7. APPLICANT'S PHONE NOs. w/AR	EA CODE	10. AGENTS PHONE NOs. w/AREA CODE						
a. Residence b. Business		a. Residence b. Bu	isiness c. Fax					
919-707-6001								
	STATEMENT OF	AUTHORIZATION						
11. I hereby authorize, supplemental information in support of		my agent in the processing of this	s application and to furnish, upon request,					
	SIGNATURE OF APPLIC	CANT DATE	_					
	NAME, LOCATION, AND DESCRI		TY					
12. PROJECT NAME OR TITLE (see								
U-2507 A Upgrade of Mallard Cro	eek Road	1						
13. NAME OF WATERBODY, IF KNO	WN (if applicable)	14. PROJECT STREET ADDRE	SS (if applicable)					
UT to Doby Creek		Address						
15. LOCATION OF PROJECT Latitude: ∘N 35.29586	Longitude: ∘W -80.79329	City -	State- Zip-					
16. OTHER LOCATION DESCRIPTIO	NS, IF KNOWN (see instructions)	J						
State Tax Parcel ID	Municipality							
Section - Tov	Section - Township - Range -							

#### 17. DIRECTIONS TO THE SITE From I-85, Exit onto W.T. Harris Blvd, travel west to intersection of Mallard Creek Road. Site on W.T. Harris Blvd 0.1 mile past intersection of Mallard Creek Road on right.

18. Nature of Activity (Description of project, include all features)

The North Carolina Department of Transportation is in the process of completing construction to widen the existing Mallard Creek Road from H.T. Harris Boulevard (SR 2665) to the intersection of Hubbard Road (SR 2494) and continuing southeast on new location to Sugar Creek Road (SR 2480) with an additional extension from Rumple Road (SR 2501) to Neal Road (SR 2498) in Mecklenburg County.

The previously issued Individual Permit has expired, and construction at Impact Site 6 is incomplete. NCDOT is only requesting permitting for Site 6, as all other sites have been completed. Impacts and site descriptions for Site 6 remain as previously permitted:

19. Project Purpose (Describe the reason or purpose of the project, see instructions)

The purpose of this project is to improve local access to development along the route, improve the levels of services for current and future traffic demands, reduce both travel time and accident potential and provide a savings of operating cost.

### USE BLOCKS 20-23 IF DREDGED AND/OR FILL MATERIAL IS TO BE DISCHARGED

20. Reason(s) for Discharge

Widening of W.T. Harris Blvd results in the impact to 0.01 acre of wetland by way of mechanized clearing, as well as the need to lengthen a 24" concrete pipe, resulting in 12' of permanent loss of water impact and 16 feet of bank stabilization.

21. Type(s) of Material Being Discharged and the Amount of Each Type in Cubic Yards:

Туре

Amount in Cubic Yards

Type Amount in Cubic Yards

Type Amount in Cubic Yards

see attached Cover Letter.

22. Surface Area in Acres of Wetlands or Other Waters Filled (see instructions)

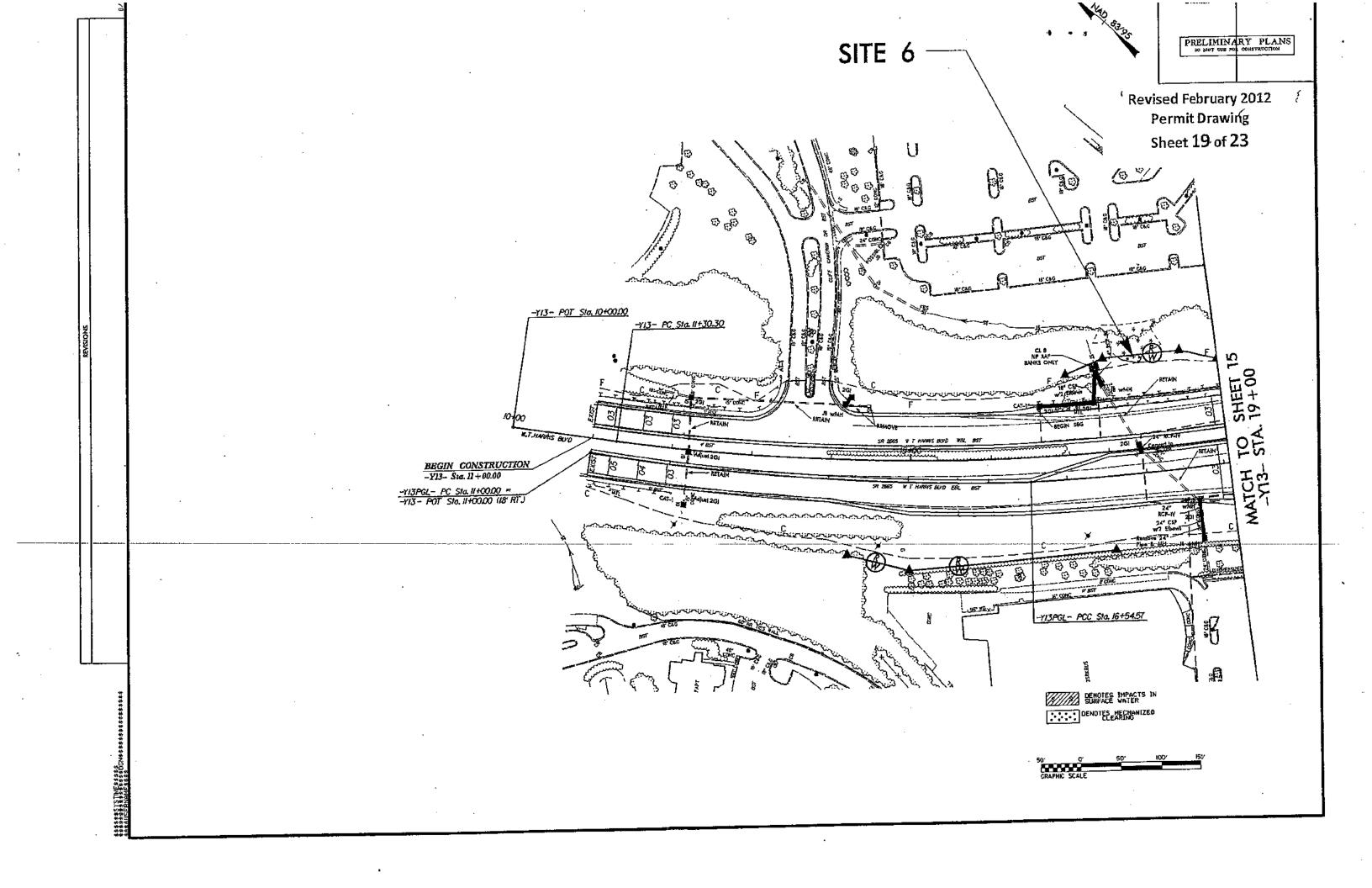
Acres or

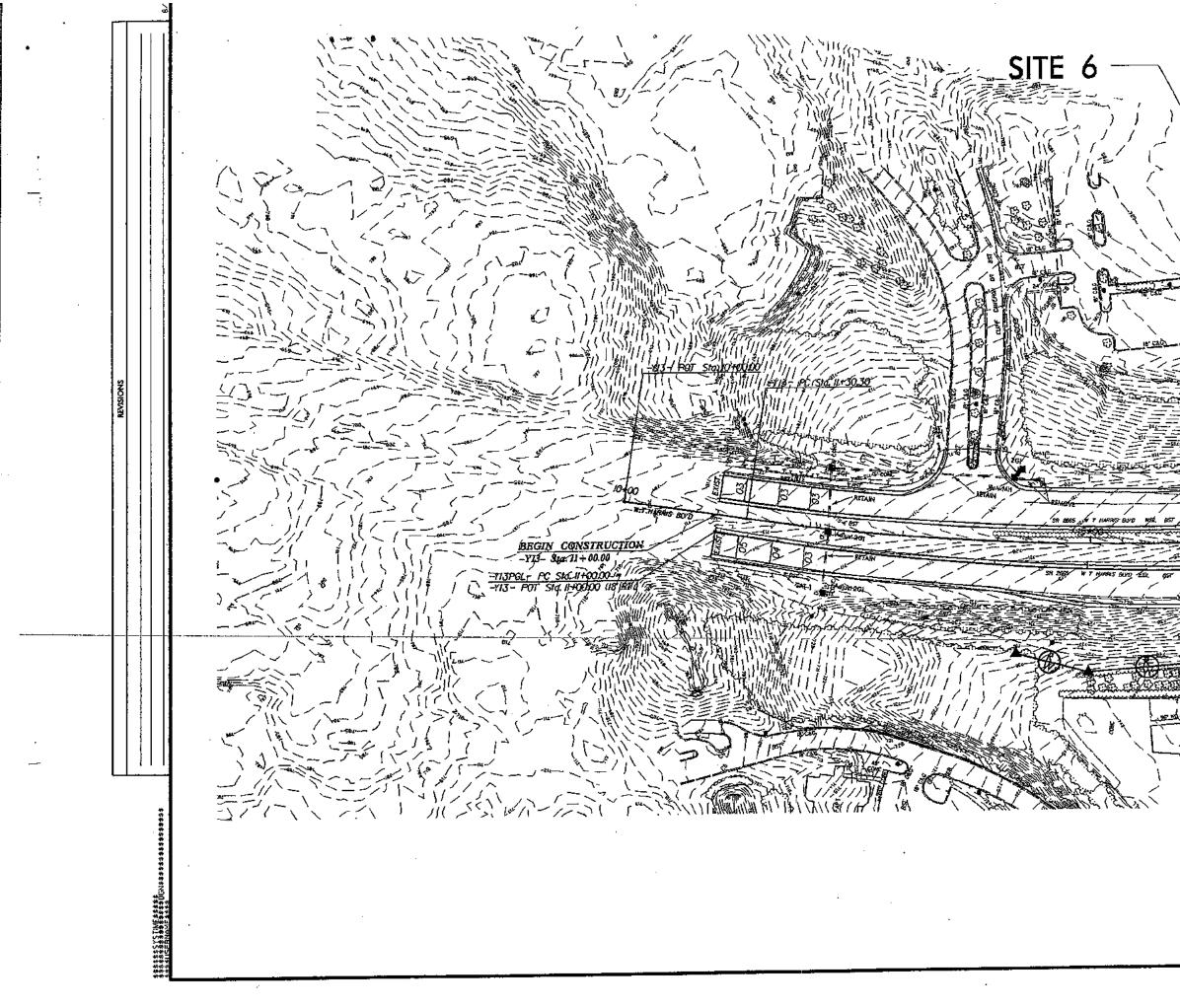
Linear Feet see attached Cover Letter.

23. Description of Avoidance, Minimization, and Compensation (see instructions)

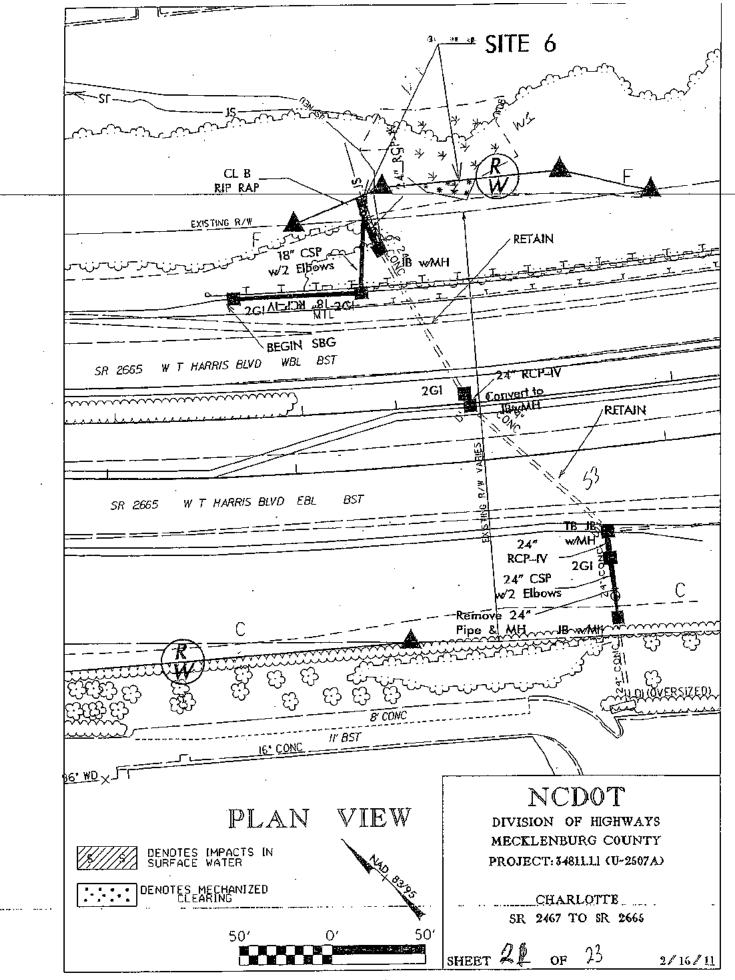
Impacts at Site 6 have been minimized to widening at this location. Wetland impacts have been minimized to mechanized clearing. All impacts for the project have been accepted by the Division of Mitigation Services on 12/6/2012.

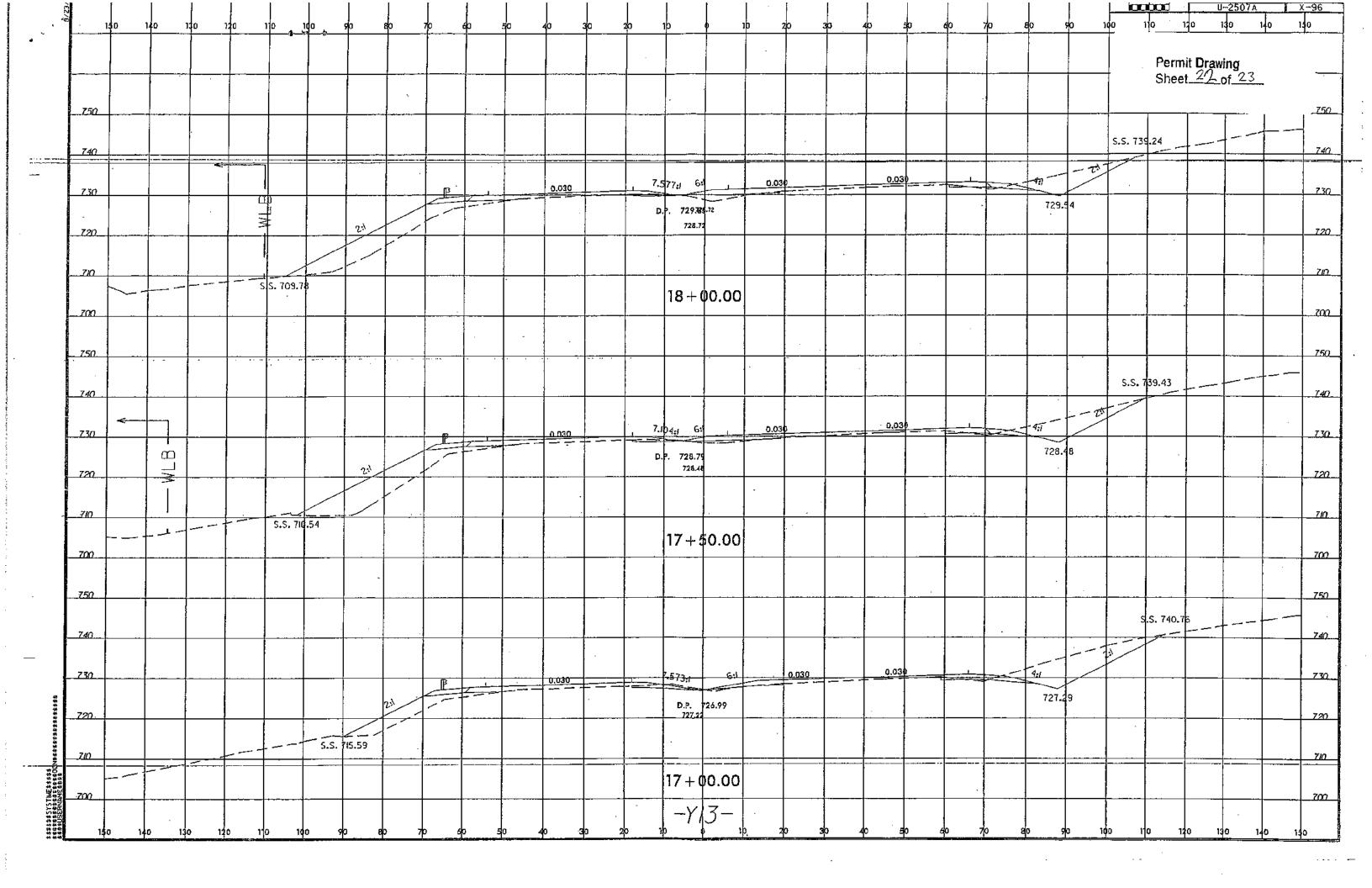
24. Is Any Portion of	f the Work Already Complete	? XYes No IF YE	S, DESCRIBE THE COMP	LETED WORK	
NCDOT is only req	ed Individual Permit has uesting permitting for Sit d under SAW-2008-0242	e 6, as all other sites ha	-	complete. pacts and site descriptions	for Site 6 remain as
25. Addresses of Adj	oining Property Owners, Les	sees, Etc., Whose Property	Adjoins the Waterbody (if r	more than can be entered here, please	attach a supplemental list).
a. Address- see atta	ched Permit Drawings.				
City -		State -	Zip -		
b. Address-					
City -		State -	Zip -		
c. Address-					
City -		State -	Zip -		
d. Address-					
City -		State -	Zip -		
e. Address-					
City -		State -	Zip -		
26. List of Other Certi	ficates or Approvals/Denials		al, State, or Local Agencies	for Work Described in This A	Application.
AGENCY	TYPE APPROVAL*	IDENTIFICATION NUMBER	DATE APPLIED	DATE APPROVED	DATE DENIED
USACE	Individual Permit	SAW-2008-02424	12/6/2011	11/16/2012	
NCDWR	Individual Permit	3921	12/6/2011	05/24/2012	
* Would include but is	not restricted to zoning, build	 ding, and flood plain permit	s		
				I certify that this information ein or am acting as the duly a	
	1 april	44/6/2040			
SIGNATU	RE OF APPLICANT	_ 11/6/2019 DATE	SIGNA	ATURE OF AGENT	DATE
	st be signed by the person the statement in block 11			y (applicant) or it may be s	signed by a duly
18USC Section 1	001 provides that Whoe	ver in any manner within	the jurisdiction of any o	department or agency of tl	he United States
knowingly and willfu	Illy falsifies, conceals, or o	covers up any trick, sche	eme, or disguises a mate	erial fact or makes any falsowing same to contain any	se, fictitious or
	nts or entry, shall be fined				





140 e3-95 PRELIMINARY PLANS Revised February 2012 Permit Drawing Sheet 20 of 23 [1] 1] 1] 1] 1] HS 191 STA MATCH -Y13-Y13PGL- PCC Sta. 16+54.57 R A A DENOTES IMPACTS IN SUBFACE VATER DENOTES MECHANIZED 





				WETLAND PERMIT IMPACT SUMMARY WETLAND IMPACTS SURFACE WATER IMPACTS								
				VVL			Hand		SUN ACL	Existing	Existing	
Site	Station	Structure	Permanent Fill In	Temp. Fill In	in	Mechanized Clearing	Clearing in	Permanent SW	Temp. SW	Channel Impacts	Channel Impacts	Stream
No.	(From/To)	Size / Type	Wetlands (ac)	Wetlands (ac)	Wetlands (ac)	in Wetlands (ac)	Wetlands (ac)	impacts (ac)	impacts (ac)	Permanent (ft)	Temp. (ft)	Desigr (ft)
1	50+59 to 52+15-L- RT	Fill	0.07			0.04						
	51+50 to 53+23-L-LT	Fill						<0.01	<0.01	152	10	
	53+75 to 58+49 -L-	Fill						0.04	<0.01	552	10	
	53+75 to 53+90-L-LT	Bank Stablization						<0.01		22		_
2	57+19 to 57+58-L-	Bank Stablization						0.01	0.01	72	76	
	57+44 to 58+30-L-	7' x 8" RCBC						0.03		214		
3 *	63+89 to 67+58-L- LT	Fill						0.26	0.82			
	63+88 to 64+23-L- RT	Fill	0.01									
	63+20 to 63+21-L-RT	Bank Stablization						<0.01	<0.01	19		-
4	27+14 to 27+83-Y6-RT	Pipe Extension	0.01			0.01		<0.01		44		
		Bank Stabilization						<0.01	<0.01	34	10	
5 *	84+64-L- RT	Fill						0.01	0.02			
6	17+66 to	Fill				0.01						
	17+98-Y13- LT	Pipe Extension						<0.01		12		
		Bank Stabilization								16		
OTAL:	<u> </u>		0.09			0.06		0.35	0.85	1137	106	

\* Pond/Basin

NC DEPARTMENT OF TRANSPORTATION DIVISION OF HIGHWAYS

> COUNTY WBS - 34811.1.1 (U-2507A)

SHEET

9/6/2019

ATN Revised 3/31/05

## Adjacent Property Owner to Site 6:

HS Mallard Creek Center, LLC 101 S Tryon St Ste 2410 Charlotte NC 28280