

STATE OF NORTH CAROLINA DEPARTMENT OF TRANSPORTATION

ROY COOPER GOVERNOR JAMES H. TROGDON, III Secretary

May 19, 2017

U.S. Army Corps of Engineers Asheville Regulatory Field Office 151 Patton Avenue, Room 208 Asheville, NC 28801-5006

ATTN: Ms. Crystal C. Amschler, NCDOT Regulatory Coordinator

- Subject: Request for Modification Individual Section 404 Permit and Section 401 Water Quality Certification for the Central and South sections of the I-77 HOT Lanes Project, I-5405 and I-3311C.
- Reference: Individual 404 Permit SAW-2012-00156 issued January 28, 2016 for the Central Section and subsequent modifications issued for the North Section on May 20, 2016, and South Section on November 24, 2016.
 Individual 401 Water Quality Certification No. WQC004036 issued November 13, 2015 for the Central Section, and subsequent modifications issued for the North Section on February 15, 2016 and South Section on May 16, and June 28, 2016.

Dear Madam:

As the I-77 HOT Lane project construction is underway, a review of the drawings and revisions to project access have resulted in modifications in three areas, two permanent impact changes in the Central Section and one temporary impact change in the South Section.

These changes result in a surplus of 6 linear feet of permanent stream impact and request for 40 additional feet of temporary stream impact.

The changes for the Central Section of I-77 are as follows:

Site 6-C: 8' x 7' culvert extension to the median

The original/ permitted impact from culvert extensions was 26 linear feet of permanent stream impact, 21 linear feet of stream embankment, and

42 feet of temporary stream impacts for de-watering and construction access.

When looking closely at the drawings (magnified below), it is noted that the measurement of the extension was based on the "JS line" instead of the existing culvert.

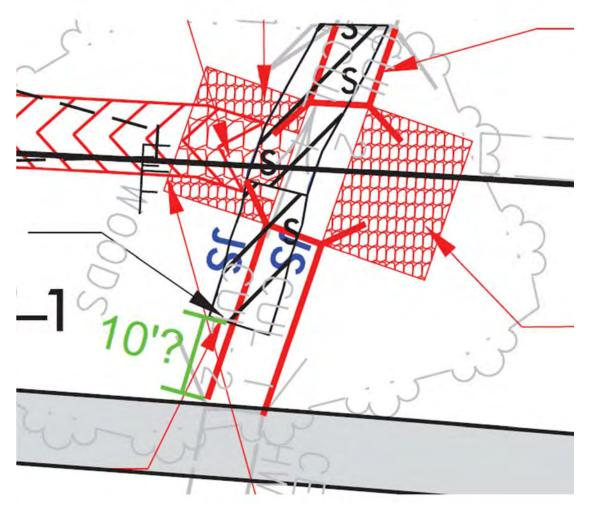
This discrepancy results in a 10 linear foot deficit of permanent stream impact (noted in green below). The impact summary table has been revised to reflect the increase from 26 to 36 linear feet of culvert extension.

Mailing Address: NC DEPARTMENT OF TRANSPORTATION NATURAL ENVIRONMENT SECTION 1598 MAIL SERVICE CENTER RALEIGH NC 27699-1598

Telephone: (919) 707-6000 Fax: (919) 212-5785 Customer Service: 1-877-368-4968 Location: 1020 Birch Ridge Drive Raleigh NC 27610

Website: www.ncdot.gov

Site 6-C:



Site 7-C: (2) 10' x 8' culvert extension to the median

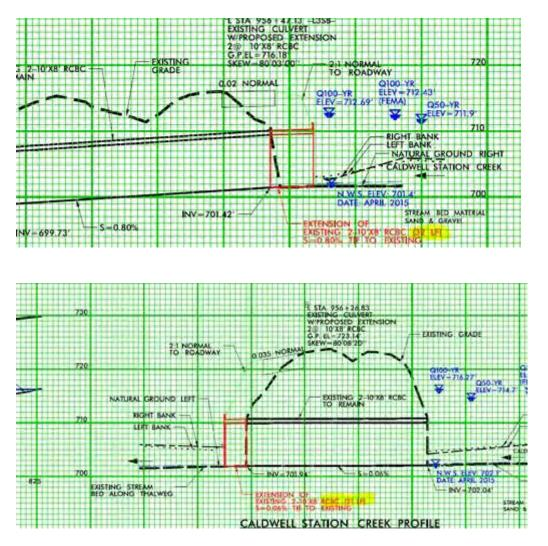
The original/ permitted impact from culvert extensions was 69 linear feet of permanent stream impact, 22 linear feet of channel protection,

99 linear feet of stream bank stabilization, and

40 linear feet of temporary stream impacts for de-watering and construction access.

Plans (below) now indicate that only 53 linear feet of culvert extension is required.

This change results in a surplus of permanent stream impact of 16 feet. The impact summary table has been revised to reflect the decrease from 91 to 75.



The change for the South Section of I-77 is as follows:

Site 3C-S: UT to Irwin Creek that outlets into the Irwin Creek culvert extension

The original/ permitted temporary impact for construction access, managing water flows, and reworking the riprapped banks was 45 linear feet of temporary stream impact, and 45 linear feet of permanent stream impact for the installation of a 72" pipe.

The team requests an additional 40 linear feet of temporary access/dewatering impact for a total of 85 linear feet, which will allow them to construct the Irwin Creek culvert at a more productive and safer location and sequence. This will also facilitate faster construction of the culvert, and reduced temporary fills in Irwin Creek, resulting in less time/exposure to high flow events while under construction. Please find attached revised Sheet 12 of 35 displaying this modification.

This change results in the addition of 40 linear feet of temporary access/ dewatering. The impact summary table has been revised to reflect the increase from 45 to 85 linear feet.

Impact Summary

Permanent Stream Impact

The deficit of 10 linear feet of permanent stream impact at Site 6-C, and surplus of 16 linear feet at Site 7-C result in a total of 6 feet of surplus of permanent stream impact for the project. This decreases:

The total permanent stream impact for the Central Section from: 410 to 404 linear feet, The total mitigable stream impact for the Central Section from: 185 to 179 linear feet, The total mitigable stream impact in HUC 03050101 from: 212 to 206 linear feet, and The total project from 1,860 to 1,854 linear feet.

Temporary Stream Impact

Forty additional linear feet of temporary dewatering/ impact is needed at site 3C-S. This increases:

The total temporary stream impact for the South Section of the project: from 2,328 to 2,368 lf., The total temporary stream impact in HUC 03050103 from 2,328 to 2,368 linear feet, and The total temporary stream impact for the entire project from 3,117 to 3,157 linear feet, and

Please reference attached revised Impact Summary Tables.

Due to the amount of project construction remaining, NCDOT requests to retain the surplus 6 linear feet of stream mitigation. If no other modifications are required, NCDOT will reconcile this difference during the final inspection by the USACE and NCDWR.

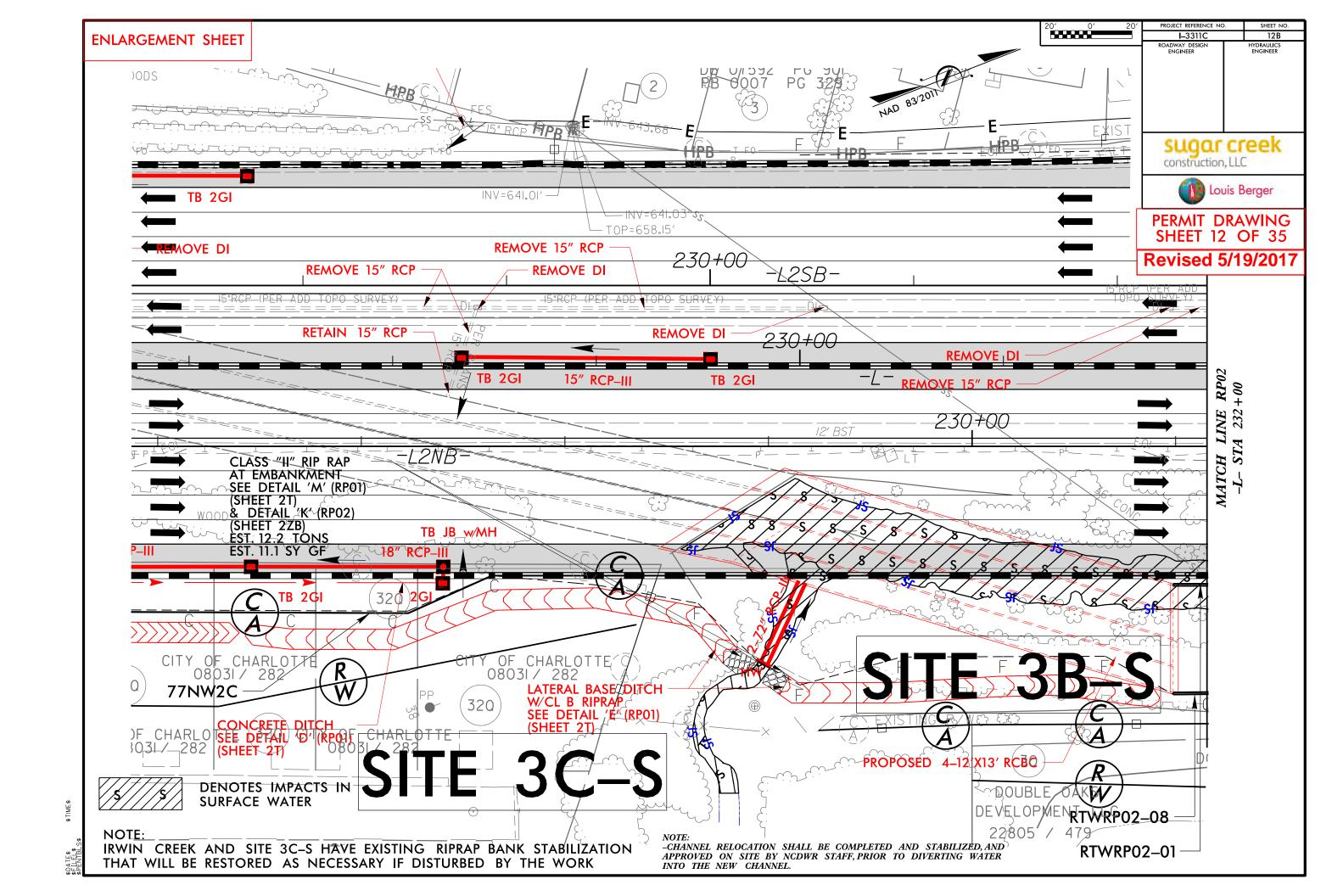
If you have any questions or need additional information, please contact Michael Turchy at either maturchy@ncdot.gov or (919) 707-6157. A copy of this permit application and its distribution list will also be posted on the NCDOT website at: https://connect.ncdot.gov/resources/Environmental/Pages.

Sincerely, U

Philip S. Harris III, P.E., C.P.M. Natural Environment Section Head

cc: NCDOT Permit Application Standard Distribution List

i



Central Section Revised Impact Summary Table Highlighted values = revised values

			WETLAND IMPACTS SURFACE WATER IMPA									
						-	Hand		-	Existing	Existing	1
			Permanent	Temp.	Excavation	Mechanized	Clearing	Permanent	Temp.	Channel	Channel	Natura
Site	Station	Structure	Fill In	, Fill In	in	Clearing	in	SW	sw	Impacts	Impacts	Stream
No.	(From/To)	Size / Type	Wetlands	Wetlands	Wetlands	in Wetlands	Wetlands	impacts	impacts	Permanent	Temp.	Desigi
	, , , , , , , , , , , , , , , , , , ,		(ac)	(ac)	(ac)	(ac)	(ac)	(ac)	(ac)	(ft)	(ft)	(ft)
1-C	371+40 - 372+80 RT	TEMP. FILL / ACCESS	< 0.01	0.06								
2-C	388+12 - 388+58 RT	TEMP. FILL / ACCESS							0.01		60	
		BANK STABILIZATION								40		
3-C	407+60 - 411+90 RT	TEMP. FILL							0.03		150	
4-C	709+50 MID	FILL						< 0.01		33		
5-C	721+97 - 722+03 MED	30" RCP						< 0.01	< 0.01	35	17	
		BANK STABILIZATION								65		
6-C	776+15 - 776+25 MED	8' x 7' RCBC						< 0.01		<mark>36</mark>		
		BANK STABILIZATION								21		
	776+15 - 776+25 LT/RT	8' x 7' RCBC / DEWATERING							< 0.01		42	-
7-C	955+50-956+05 MED	2@10'x8' RCBC/CHAN. PROT.						0.04		<mark>75</mark>		-
		BANK STABILIZATION								99		
	955+50-956+05 LT/RT	2@10'x8' RCBC / DEWATERING							0.02		40	
OTALS'	*.		< 0.01	0.06				0.07	0.08	404	309	0

*Rounded totals are sum of actual impacts

NC DEPARTMENT OF TRANSPORTATION DIVISION OF HIGHWAYS 18-05-2017 MECKLENBURG I-5405 / I-4750AA Central Section SHEET 27 OF 27

Revised 2013 10 24

NOTES:

South Section Revised Impact Summary Table Highlighted values = revised values

				FLAND IMPA	CIS	SURFACE WATER IMPACTS						
Site No.	Station (From/To)	Structure Size / Type	Permanent Fill In Wetlands (ac)	Temp. Fill In Wetlands (ac)	Excavation in Wetlands (ac)	Mechanized Clearing in Wetlands (ac)	Hand Clearing in Wetlands (ac)	Permanent SW impacts (ac)	Temp. SW impacts (ac)	Existing Channel Impacts Permanent (ft)	Existing Channel Impacts Temp. (ft)	Natural Stream Desigr (ft)
1-S	155+10 - 157+30 LT	FILL / CHANNEL RELOCATION						0.05		225		
		TEMP. FILL / ACCESS							0.01		50	
1A-S	171+00 RT	TEMP. FILL / ACCESS							< 0.01		19	
2-S	207+50 - 210+60 LT	TEMP. FILL / ACCESS							0.15		270	
3A-S	219+00 - 221+00 LT	TEMP. FILL / ACCESS							0.15		217	
3B-S	228+50 - 231+00 RT	4-12'x13' RCBC						0.15		234		
	231+00 - 238+20 RT	CHANNEL REALIGN. / STABILIZ						0.35		720		
	238+20 - 250+00 RT	CHANNEL STABILIZATION							0.60		1180	
3C-S	229+10 - 229+50 RT	2-72" RCP						0.01	0.01	45	<mark>85</mark>	
4A-S	271+20 - 276+70 LT	TEMP. FILL / ACCESS		0.17								
4B-S	275+50 - 276+10 RT	TEMP. FILL / ACCESS							0.02		57	
5-S	290+00 - 293+80 RT	TEMP. FILL / ACCESS							0.08		350	
6-S	320+40 - 321+30 RT	7' X 8' RCBC						0.01	< 0.01	166	40	
		BANK STABILIZATION								10		
7-S	320+20 - 321+15 LT	TEMP. FILL / ACCESS							< 0.01		100	

*Rounded totals are sum of actual impacts

NC DEPARTMENT OF TRANSPORTATION DIVISION OF HIGHWAYS 05-17-2017 MECKLENBURG I-3311C South Section SHEET 35 OF 35

Revised 2013 10 24

NOTES:

				WETLAND IMPACTS						SURFACE WATER IMPACTS				
Site No.	Station (From/To)	Structure Size / Type	Permanent Fill In Wetlands (ac)	Temp. Fill In Wetlands (ac)	in	Mechanized Clearing in Wetlands (ac)	Hand Clearing in Wetlands (ac)	Permanent SW impacts (ac)	Temp. SW impacts (ac)	Existing Channel Impacts Permanent (ft)	Existing Channel Impacts Temp. (ft)	Natura Strear Desigi (ft)		
			(ac)	(ac)	(ac)	(ac)	(ac)	(ac)	(ac)	(11)	(11)	(11)		
SUBTOTAL CENTRAL SECTION		< 0.01	0.06	0.00	0.00	0.00	0.07	0.09	404	491				
SUBTOTAL NORTH SECTION SUBTOTAL SOUTH SECTION		0.00	0.00	0.00	0.00	0.00	< <u>0.01</u> 0.57	0.13	50 1400	298 2368				
	SUBTOTAL SOUT	IT SECTION	0.00	0.17	0.00	0.00	0.00	0.57	1.02	1400	2300			
												1		
OJECT T	OTAL*:		< 0.01	0.23	0.00	0.00	0.00	0.65	1.24	1854	3157	0		
										· · · ·				
ounded to	otals are sum of actual im	pacts												
TES:									NOD	EPARTMENT (
									NC D		OF HIGHWAYS			
											16/16			
										MECKLENB		L		
013 10 24									SHEET	1	OF	1		