





Eastern Rockingham Corridor Study From US 74 Business to SR 1426 (Aberdeen Rd)

STIP U-5706

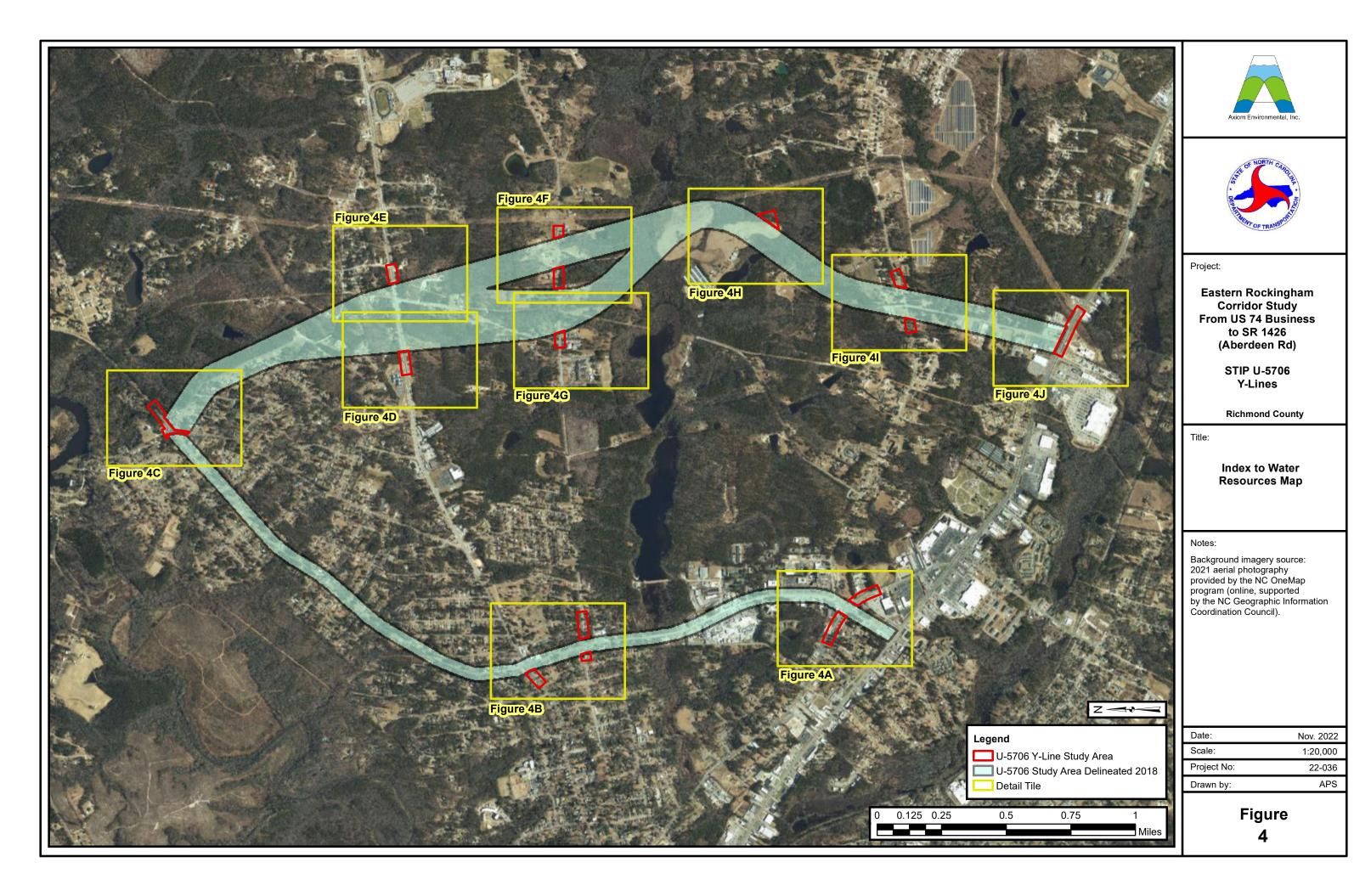
**Richmond County** 

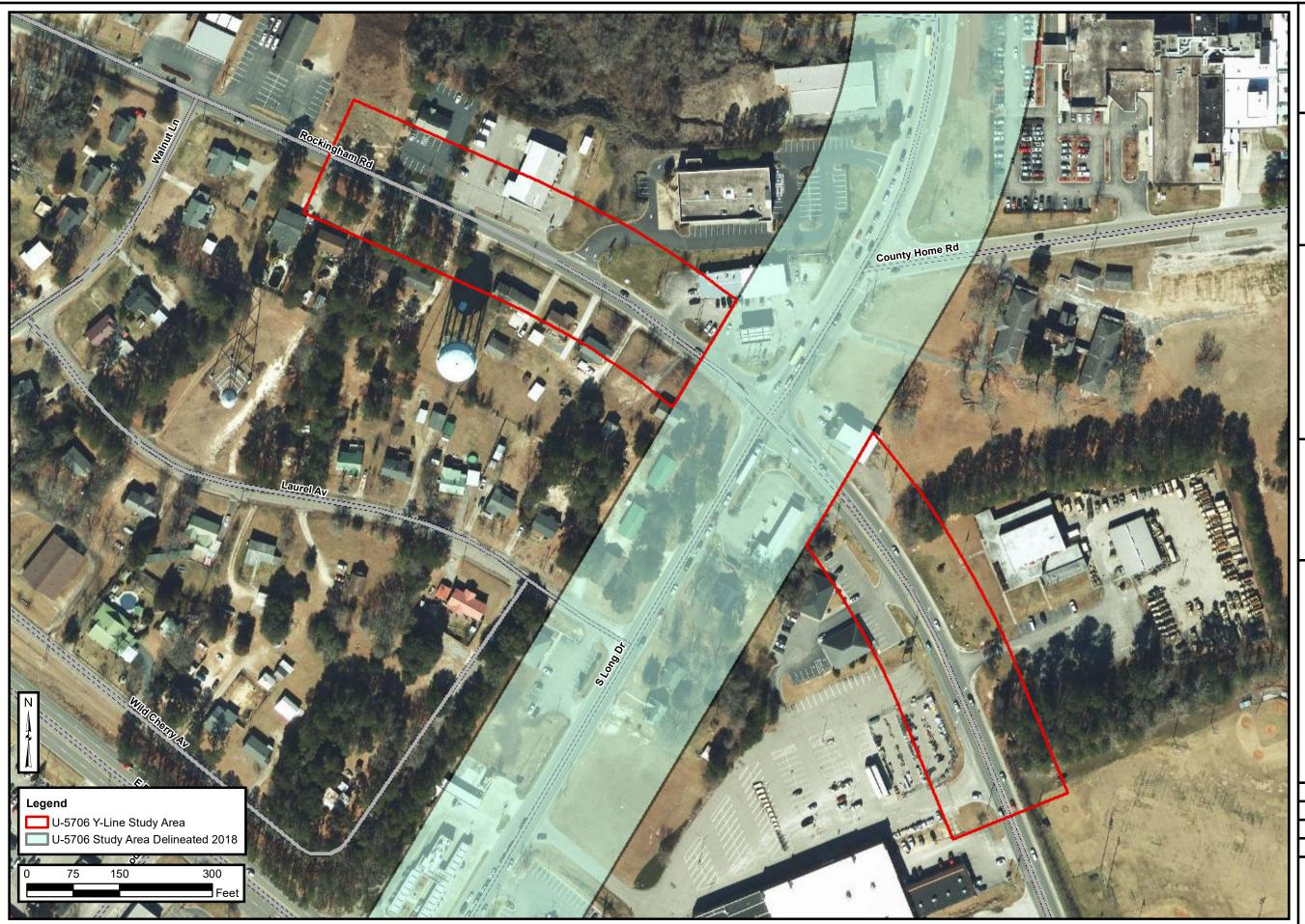
NRCS Soil Survey Мар

Background imagery source: Soil Survey of Richmond County (1999), map 07 and 08, provided by the Natural Resources Conservation Service (NRCS).

Date:	Nov. 2022
Scale:	1:20000
Project No:	22-036
Drawn hy:	APS

**Figure** 3









Eastern Rockingham Corridor Study From US 74 Business to SR 1426 (Aberdeen Rd)

STIP U-5706

**Richmond County** 

Title:

Water Resources Map

# Notes:

Background imagery source: 2021 aerial photography provided by the NC OneMap program (online, supported by the NC Geographic Information Coordination Council).

Features located within the shaded U-5706 Study Area were verified by USACE and NCDWR representatives in January 2019.

Date:	Oct 2022
Scale:	1:1800
Project No:	22-036
Drawn by:	APS

Figure 4A







Eastern Rockingham Corridor Study From US 74 Business to SR 1426 (Aberdeen Rd)

> STIP U-5706 Y-Lines

Richmond County

Title:

Water Resources Map

#### Notes:

Background imagery source: 2021 aerial photography provided by the NC OneMap program (online, supported by the NC Geographic Information Coordination Council).

Features located within the shaded U-5706 Study Area were verified by USACE and NCDWR representatives in January 2019.

Ĭ	Date:	Nov. 2022
	Scale:	1:1800
	Project No:	22-036
	Drawn by:	APS

Figure 4B







Eastern Rockingham Corridor Study From US 74 Business to SR 1426 (Aberdeen Rd)

> STIP U-5706 Y-Lines

Richmond County

Title:

Water Resources Map

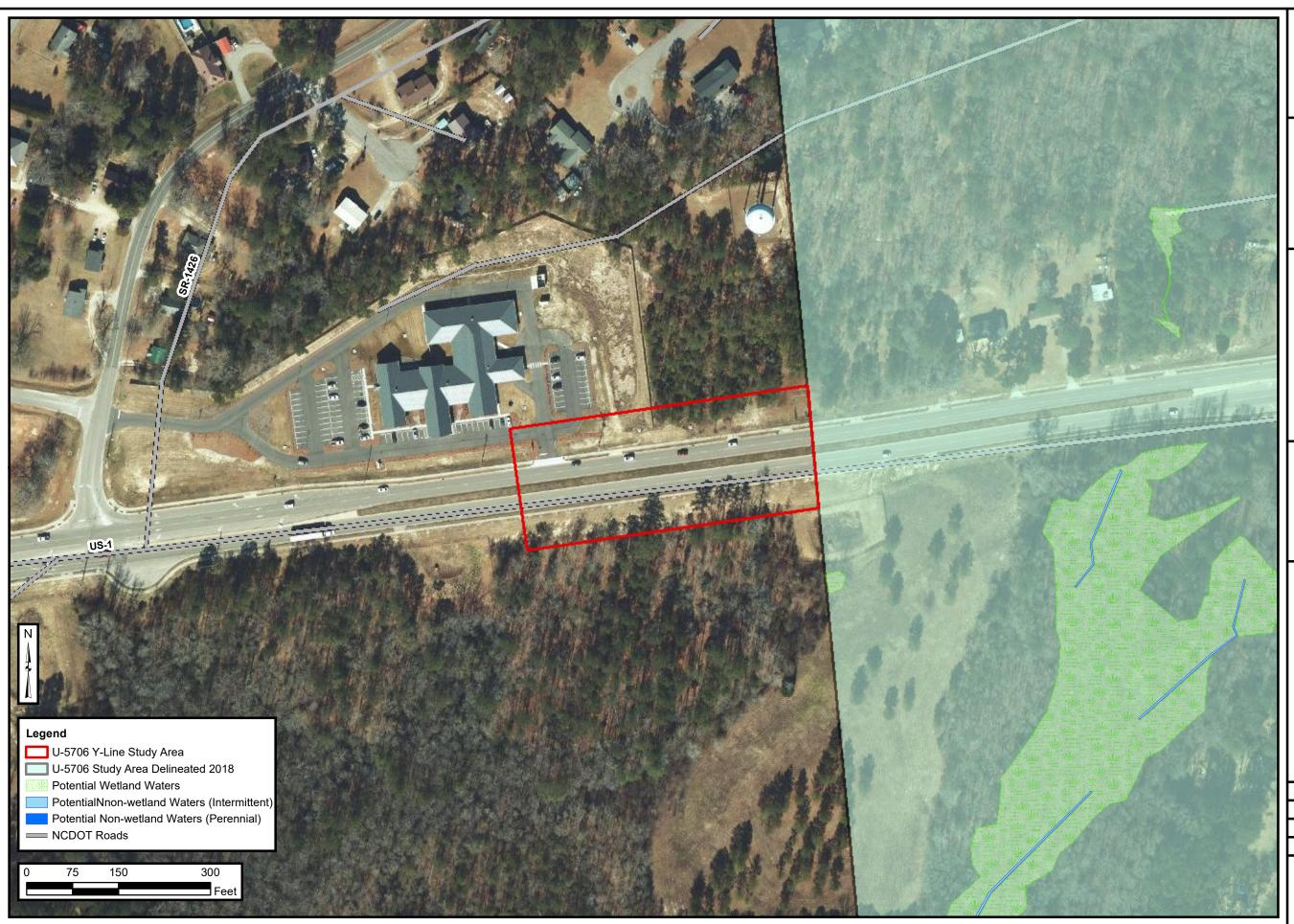
### Notes:

Background imagery source: 2021 aerial photography provided by the NC OneMap program (online, supported by the NC Geographic Information Coordination Council).

Features located within the shaded U-5706 Study Area were verified by USACE and NCDWR representatives in January 2019.

Date:	Nov. 2022
Scale:	1:1800
Project No:	22-036
Drawn by:	APS

Figure 4C







Eastern Rockingham Corridor Study From US 74 Business to SR 1426 (Aberdeen Rd)

> STIP U-5706 Y-Lines

Richmond County

Title:

Water Resources Map

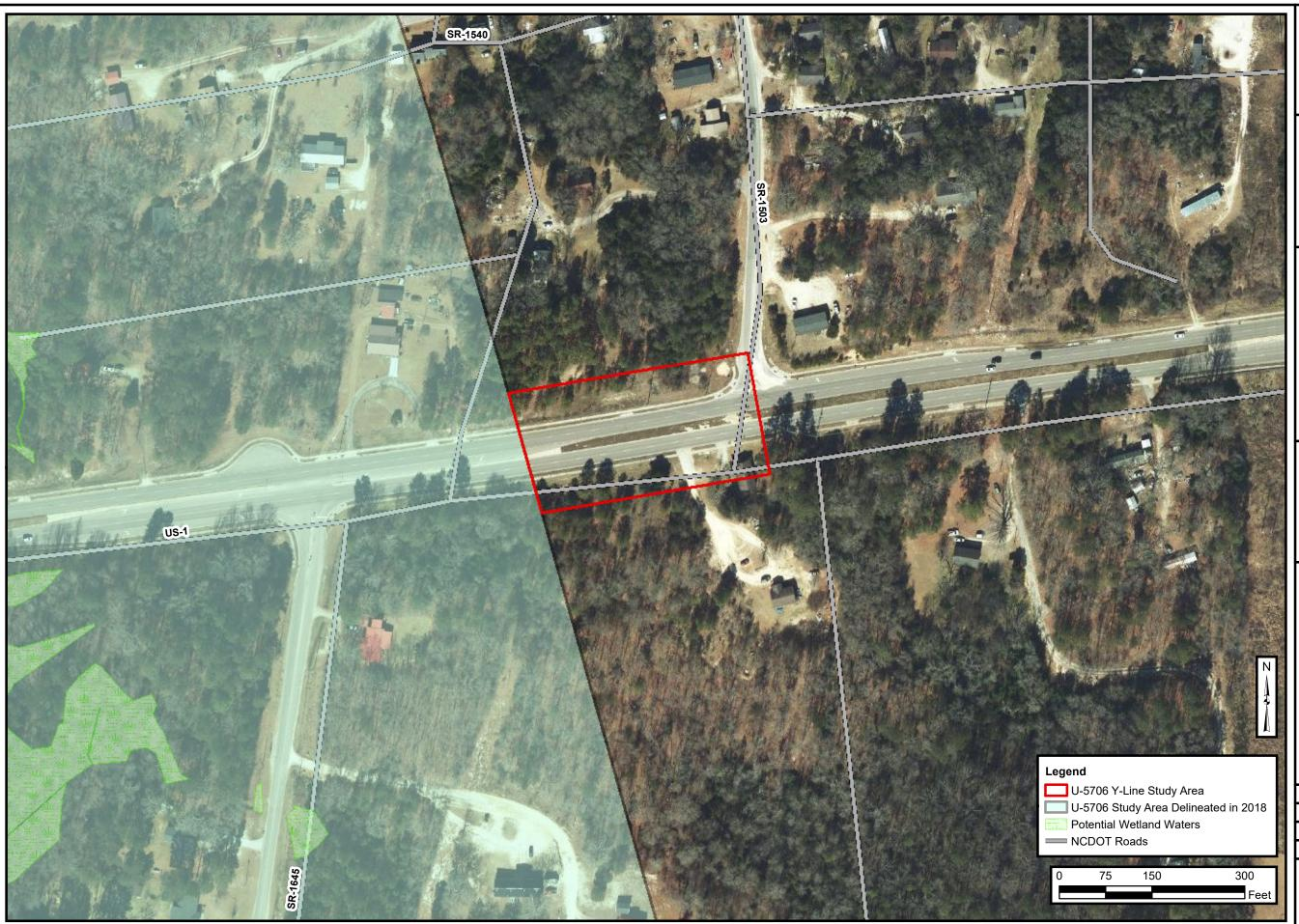
# Notes:

Background imagery source: 2021 aerial photography provided by the NC OneMap program (online, supported by the NC Geographic Information Coordination Council).

Features located within the shaded U-5706 Study Area were verified by USACE and NCDWR representatives in January 2019.

Date:	Nov. 2022
Scale:	1:1800
Project No:	22-036
Drawn by:	APS

Figure 4D







Eastern Rockingham Corridor Study From US 74 Business to SR 1426 (Aberdeen Rd)

> STIP U-5706 Y-Lines

**Richmond County** 

Title:

Water Resources Map

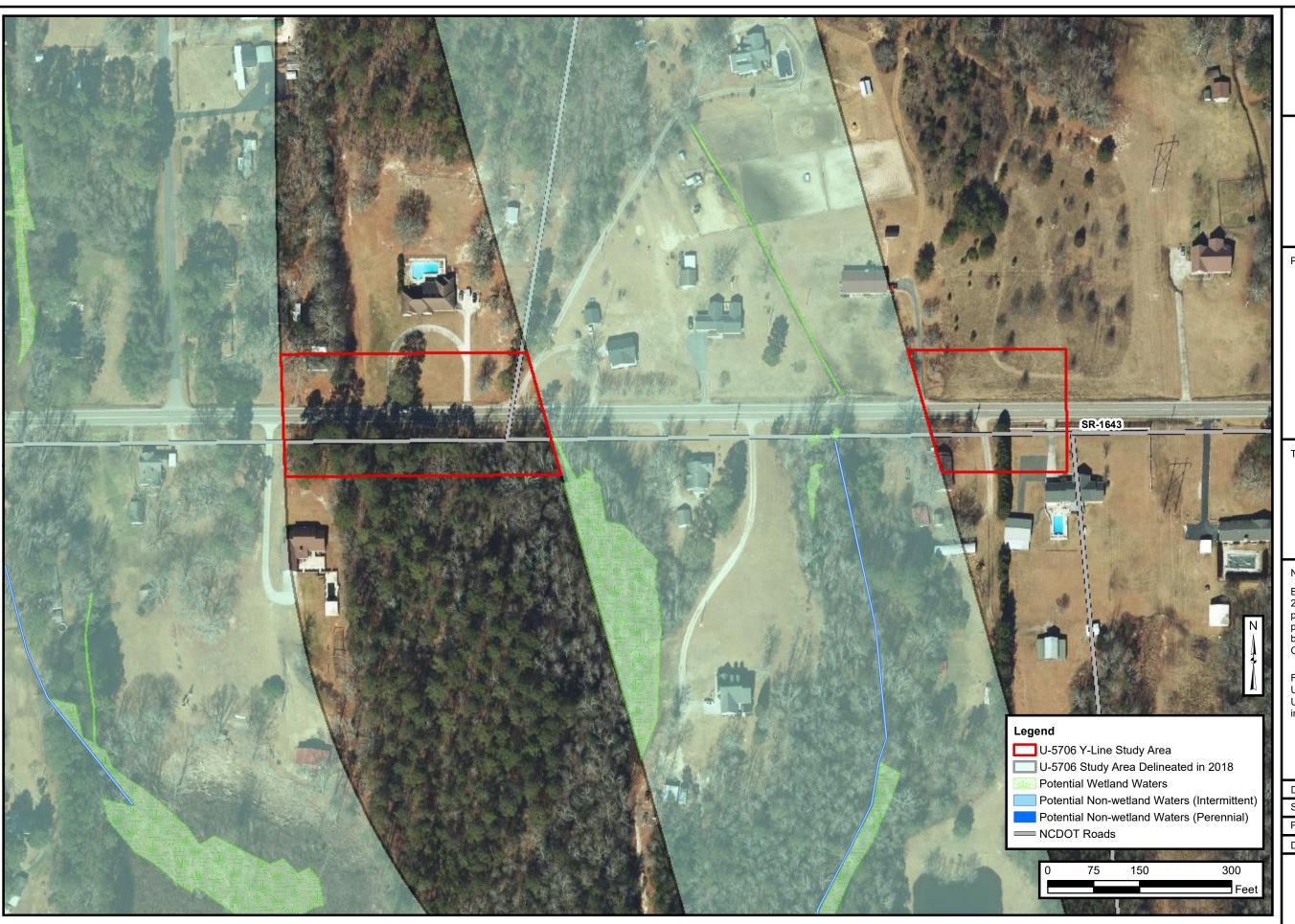
# Notes:

Background imagery source: 2021 aerial photography provided by the NC OneMap program (online, supported by the NC Geographic Information Coordination Council).

Features located within the shaded U-5706 Study Area were verified by USACE and NCDWR representatives in January 2019.

Date:	Nov. 2022
Scale:	1:1800
Project No:	22-036
Drawn by:	APS

Figure 4E







Eastern Rockingham Corridor Study From US 74 Business to SR 1426 (Aberdeen Rd)

> STIP U-5706 Y-Lines

Richmond County

Title:

Water Resources Map

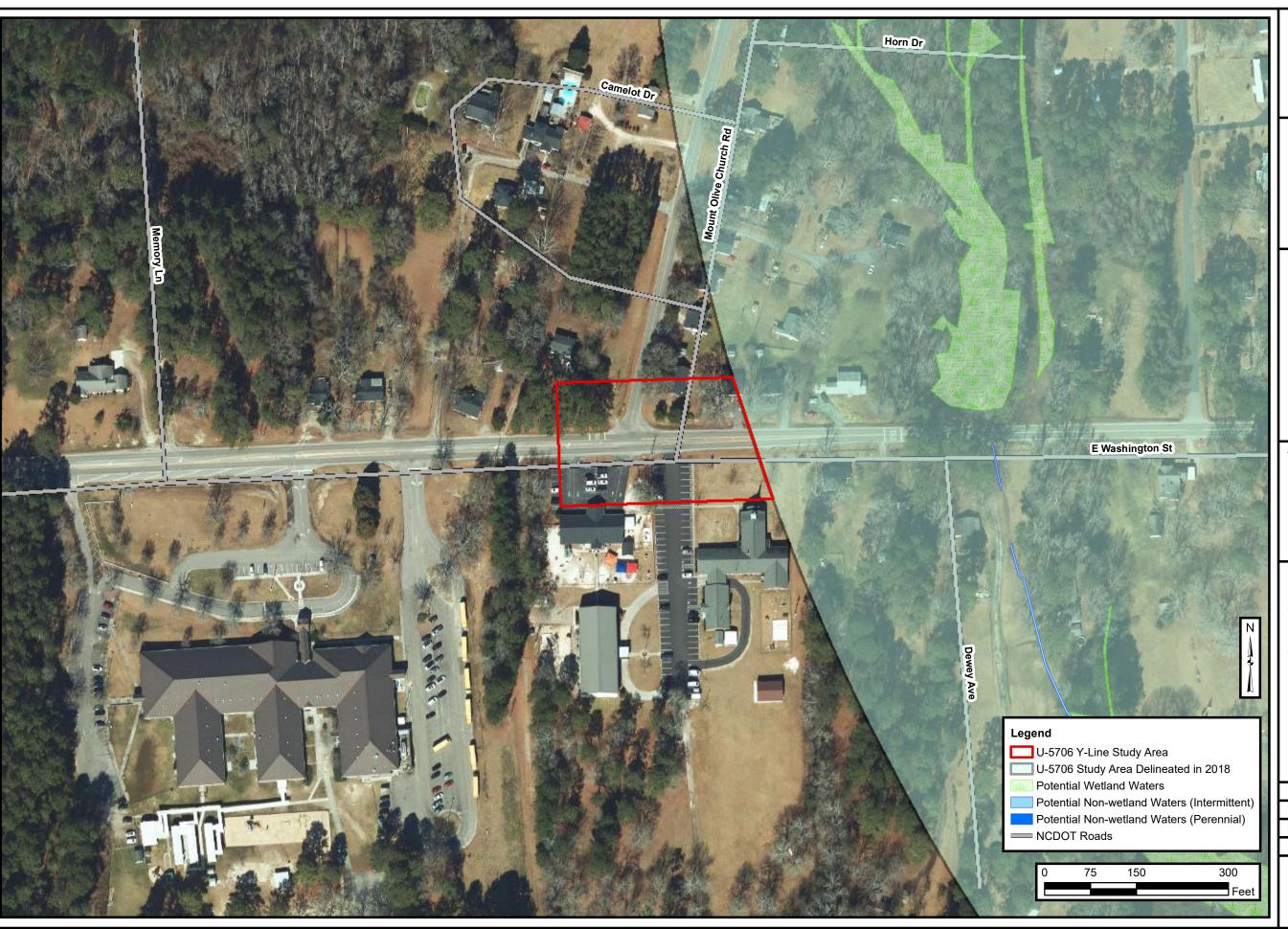
## Notes:

Background imagery source: 2021 aerial photography provided by the NC OneMap program (online, supported by the NC Geographic Information Coordination Council).

Features located within the shaded U-5706 Study Area were verified by USACE and NCDWR representatives in January 2019.

Date:	Nov. 2022
Scale:	1:1800
Project No:	22-036
Drawn by:	APS

Figure 4F







Eastern Rockingham Corridor Study From US 74 Business to SR 1426 (Aberdeen Rd)

> STIP U-5706 Y-Lines

Richmond County

Title:

Water Resources Map

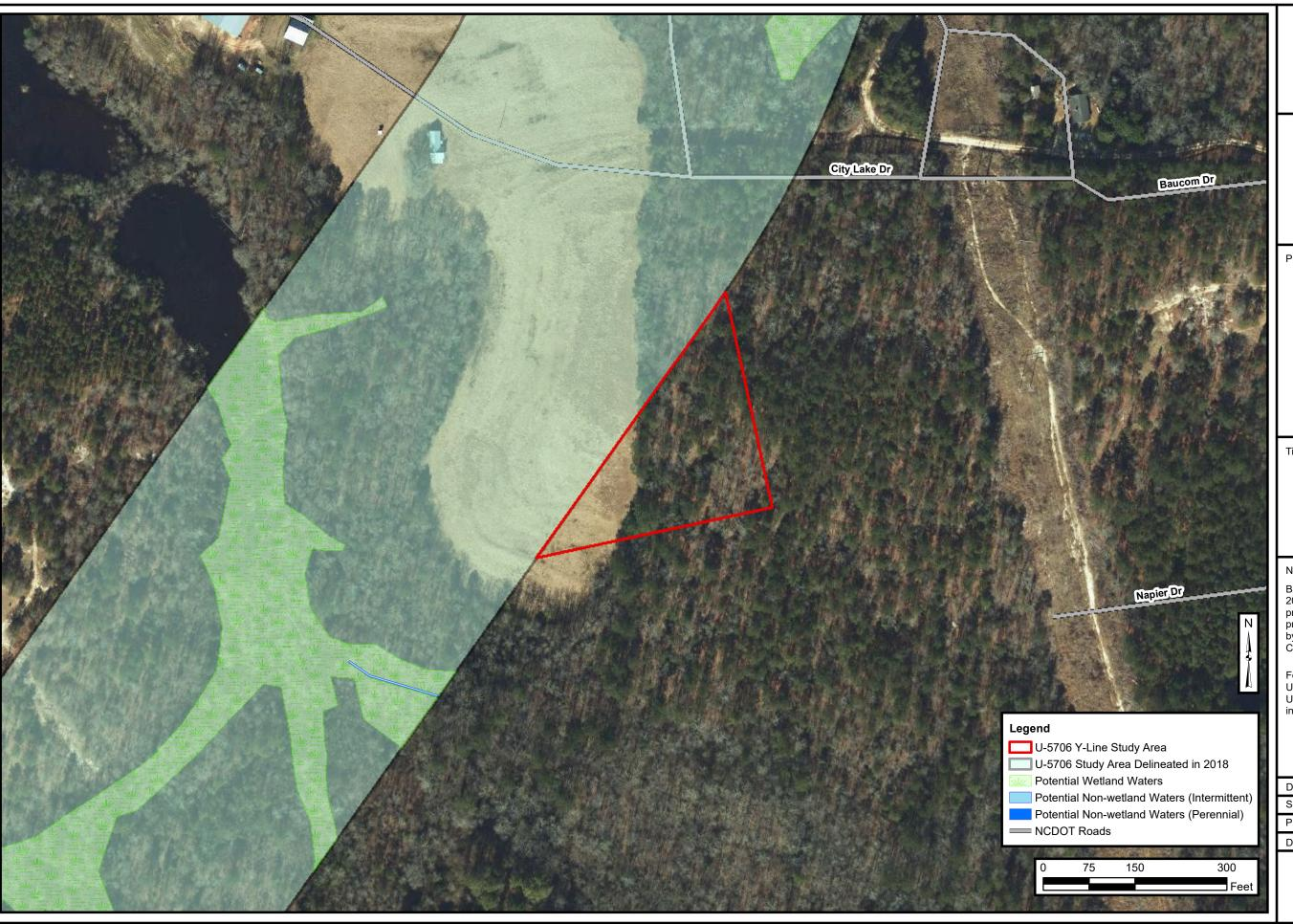
#### Notes:

Background imagery source: 2021 aerial photography provided by the NC OneMap program (online, supported by the NC Geographic Information Coordination Council).

Features located within the shaded U-5706 Study Area were verified by USACE and NCDWR representatives in January 2019.

Date:	Nov. 2022
Scale:	1:1800
Project No:	22-036
Drawn by:	APS

Figure 4G







Eastern Rockingham Corridor Study From US 74 Business to SR 1426 (Aberdeen Rd)

> STIP U-5706 Y-Lines

Richmond County

Title:

Water Resources Map

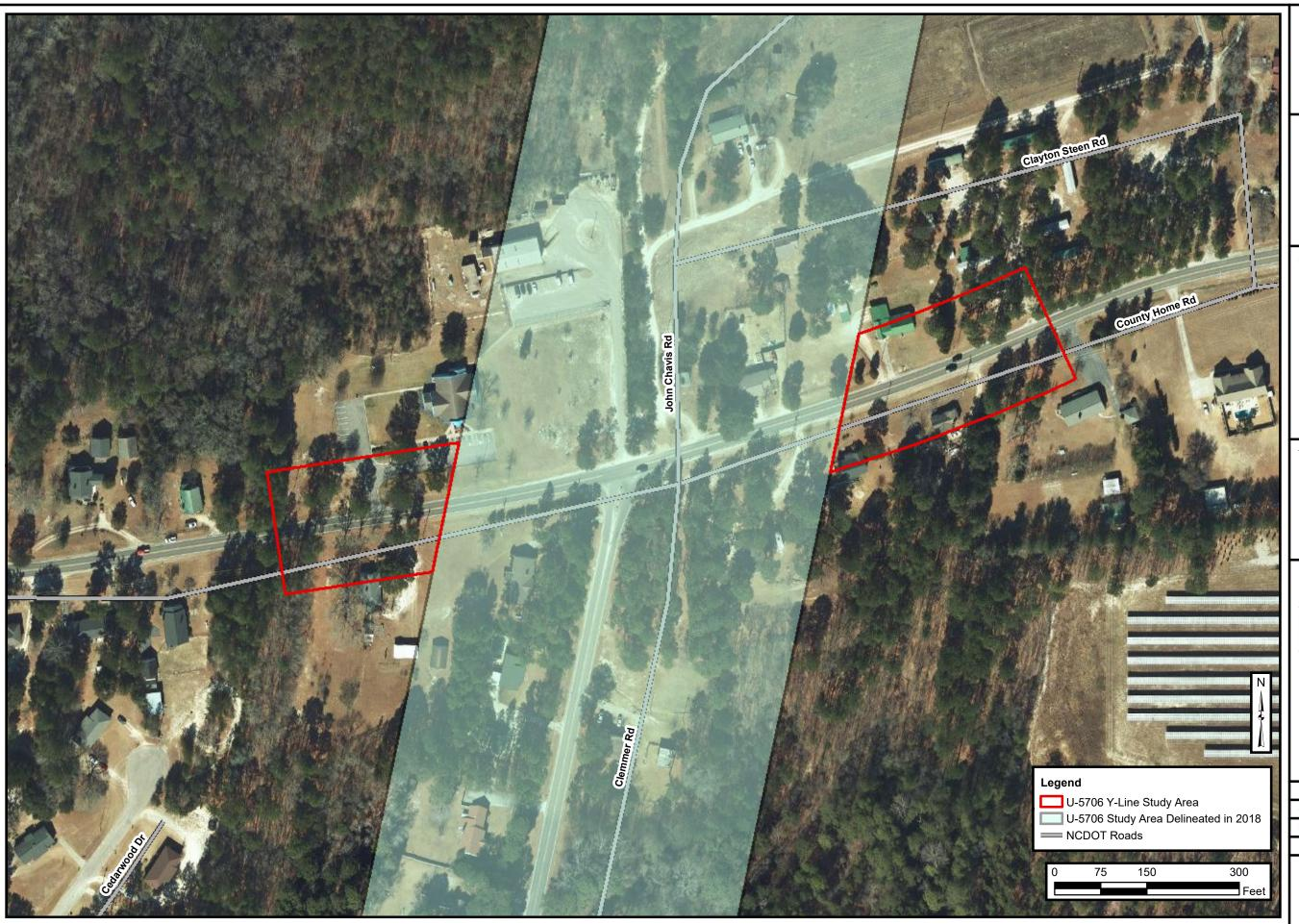
## Notes:

Background imagery source: 2021 aerial photography provided by the NC OneMap program (online, supported by the NC Geographic Information Coordination Council).

Features located within the shaded U-5706 Study Area were verified by USACE and NCDWR representatives in January 2019.

Date:	Nov. 2022
Scale:	1:1800
Project No:	22-036
Drawn by:	APS

Figure 4H







Eastern Rockingham Corridor Study From US 74 Business to SR 1426 (Aberdeen Rd)

> STIP U-5706 Y-Lines

**Richmond County** 

Title:

Water Resources Map

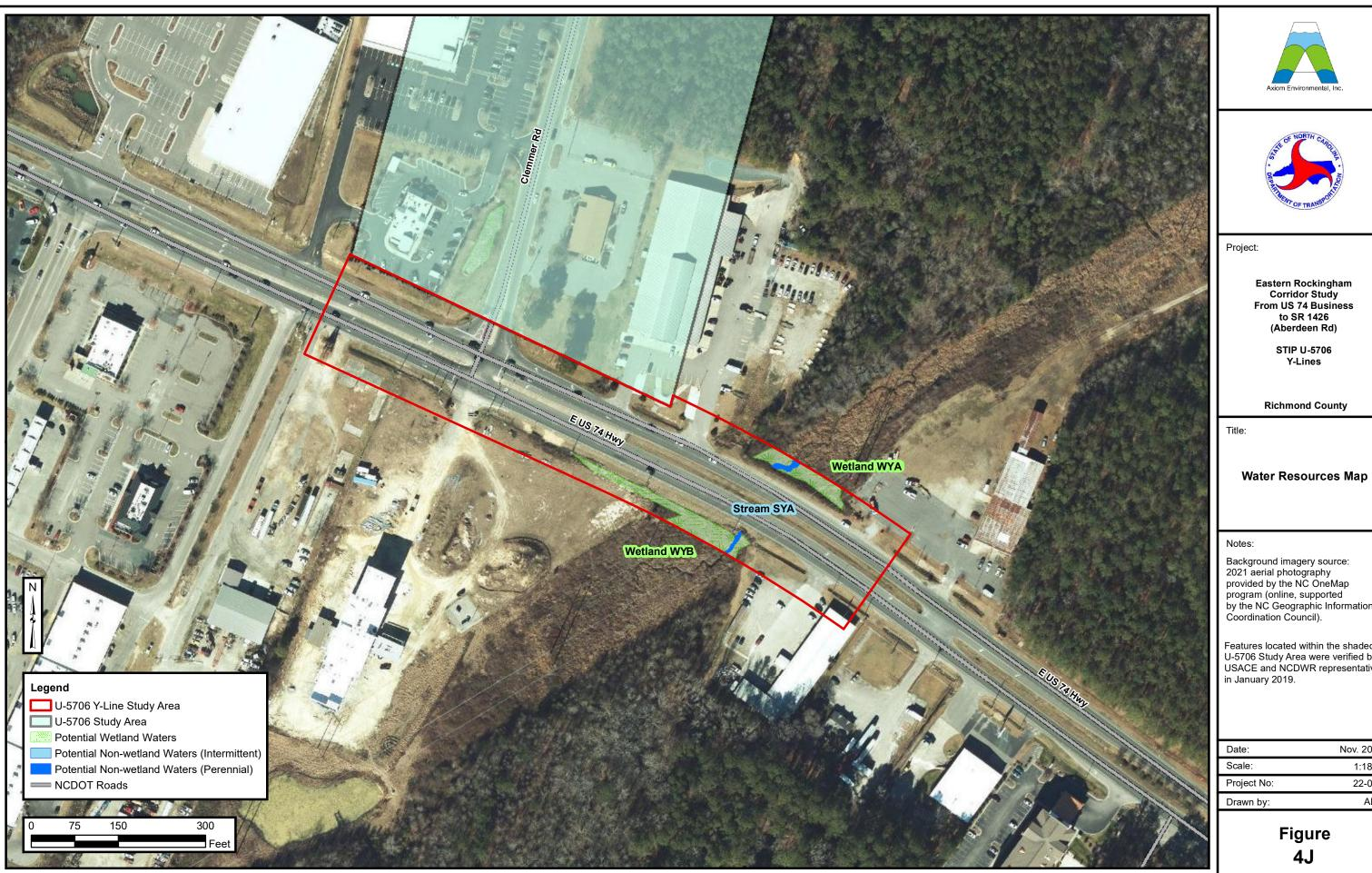
#### Notes:

Background imagery source: 2021 aerial photography provided by the NC OneMap program (online, supported by the NC Geographic Information Coordination Council).

Features located within the shaded U-5706 Study Area were verified by USACE and NCDWR representatives in January 2019.

Date:	Nov. 2022
Scale:	1:1800
Project No:	22-036
Drawn by:	APS

Figure 4I







Background imagery source: 2021 aerial photography provided by the NC OneMap program (online, supported by the NC Geographic Information Coordination Council).

Features located within the shaded U-5706 Study Area were verified by USACE and NCDWR representatives in January 2019.

Date:	Nov. 2022
Scale:	1:1800
Project No:	22-036
Drawn by:	APS