





STIP U-5706

Richmond County

Index to
Jurisdictional Features
Map

Background imagery source: 2017 aerial photography provided by the NC OneMap program (online, supported by the NC Geographic Information Coordination Council).

| Date: | Sept 2018 |
|-------------|-----------|
| Scale: | 1:18,000 |
| Project No: | 17-023.01 |
| Drawn by: | AFK |

Figure 3







Eastern Rockingham Corridor Study From US 74 Business to SR 1426 (Aberdeen Rd)

STIP U-5706

Richmond County

Title:

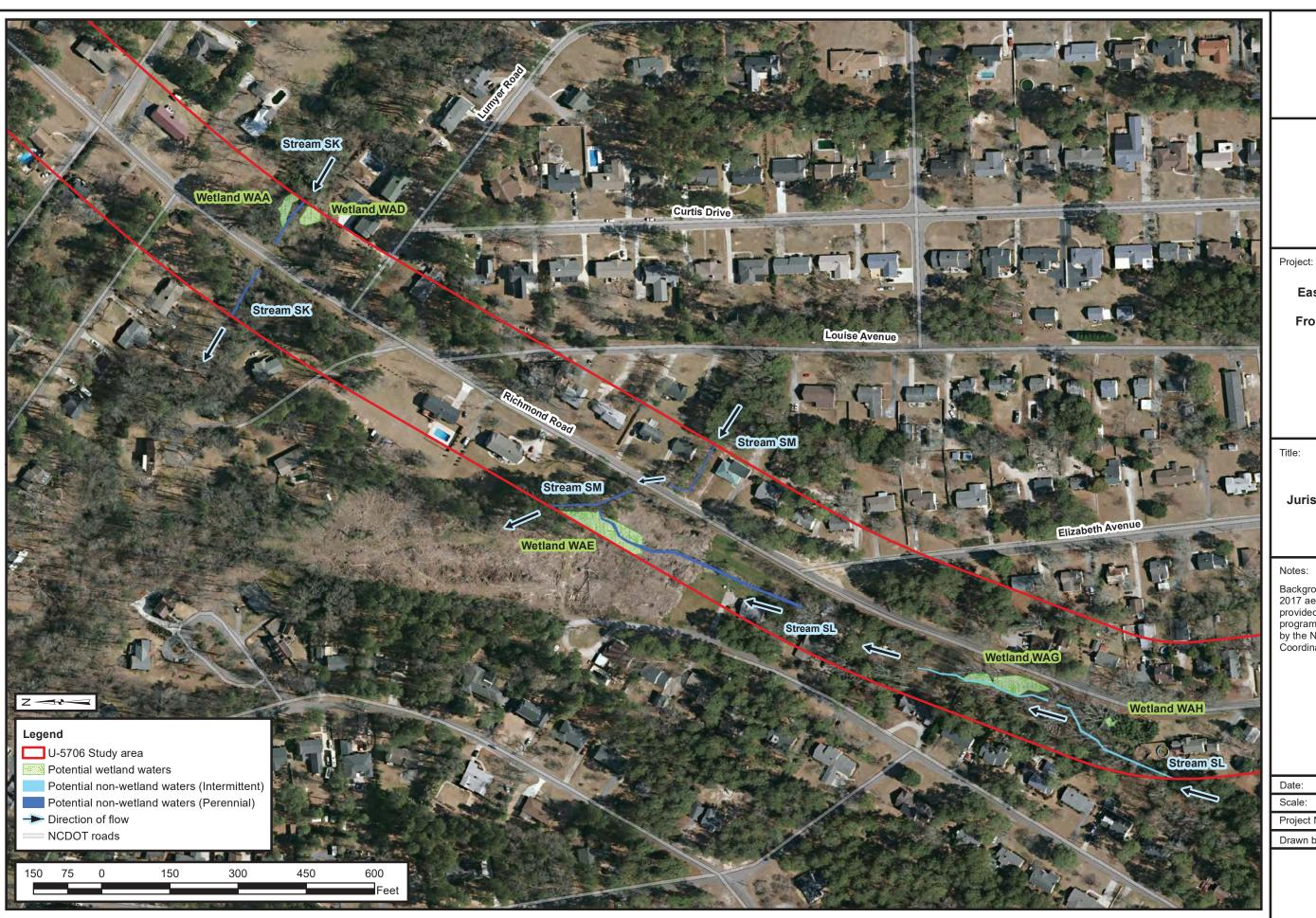
Jurisdictional Features
Map

Notes:

Background imagery source: 2017 aerial photography provided by the NC OneMap program (online, supported by the NC Geographic Information Coordination Council).

| Date: | Jan 2019 |
|-------------|-----------|
| Scale: | 1:2400 |
| Project No: | 17-023.01 |
| Drawn by: | AEK |

Figure 4A







STIP U-5706

Richmond County

Jurisdictional Features Map

Background imagery source: 2017 aerial photography provided by the NC OneMap program (online, supported by the NC Geographic Information Coordination Council).

| Date: | Jan 2019 |
|-------------|-----------|
| Scale: | 1:2400 |
| Project No: | 17-023.01 |
| Drawn by: | AEK |

Figure 4B







STIP U-5706

Richmond County

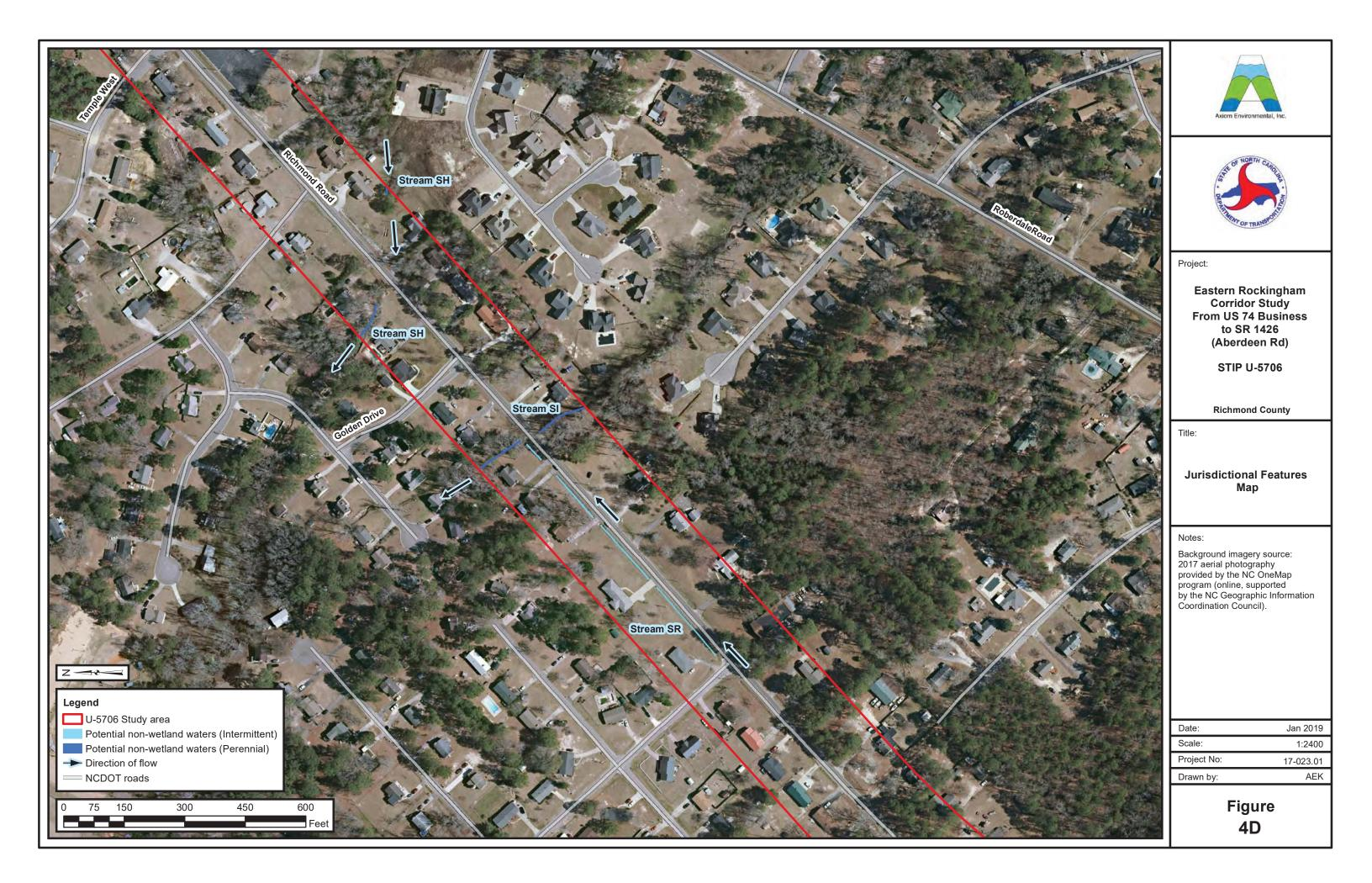
Jurisdictional Features Map

Notes:

Background imagery source: 2017 aerial photography provided by the NC OneMap program (online, supported by the NC Geographic Information Coordination Council).

| Date: | Jan 2019 |
|-------------|-----------|
| Scale: | 1:2400 |
| Project No: | 17-023.01 |
| Drawn by: | ΔEK |

Figure 4C









Eastern Rockingham Corridor Study From US 74 Business to SR 1426 (Aberdeen Rd)

STIP U-5706

Richmond County

Title:

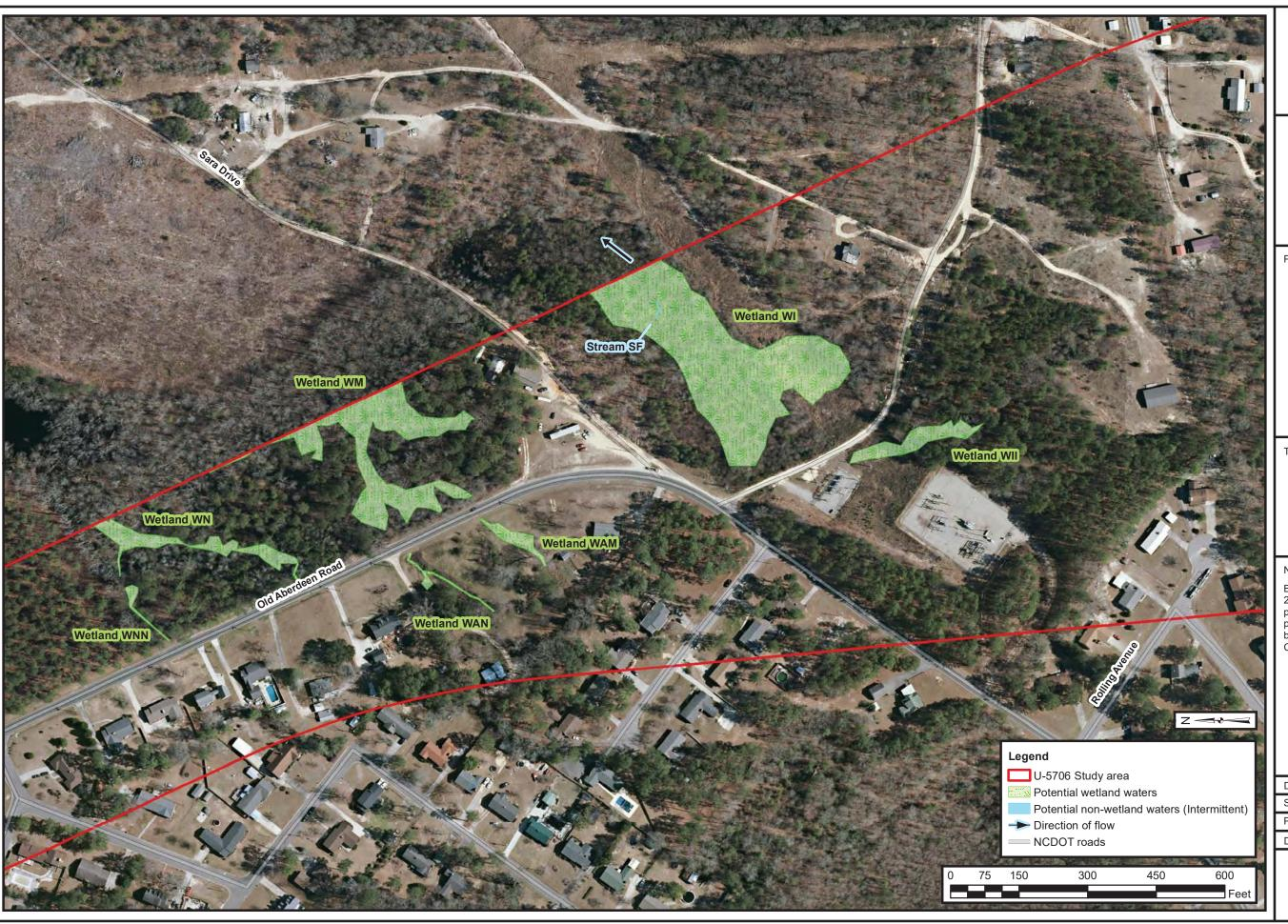
Jurisdictional Features Map

Notes:

Background imagery source: 2017 aerial photography provided by the NC OneMap program (online, supported by the NC Geographic Information Coordination Council).

| Date: | Jan 2019 |
|-------------|-----------|
| Scale: | 1:2400 |
| Project No: | 17-023.01 |
| Drawn by: | AEK |

Figure 4E







Eastern Rockingham Corridor Study From US 74 Business to SR 1426 (Aberdeen Rd)

STIP U-5706

Richmond County

Title:

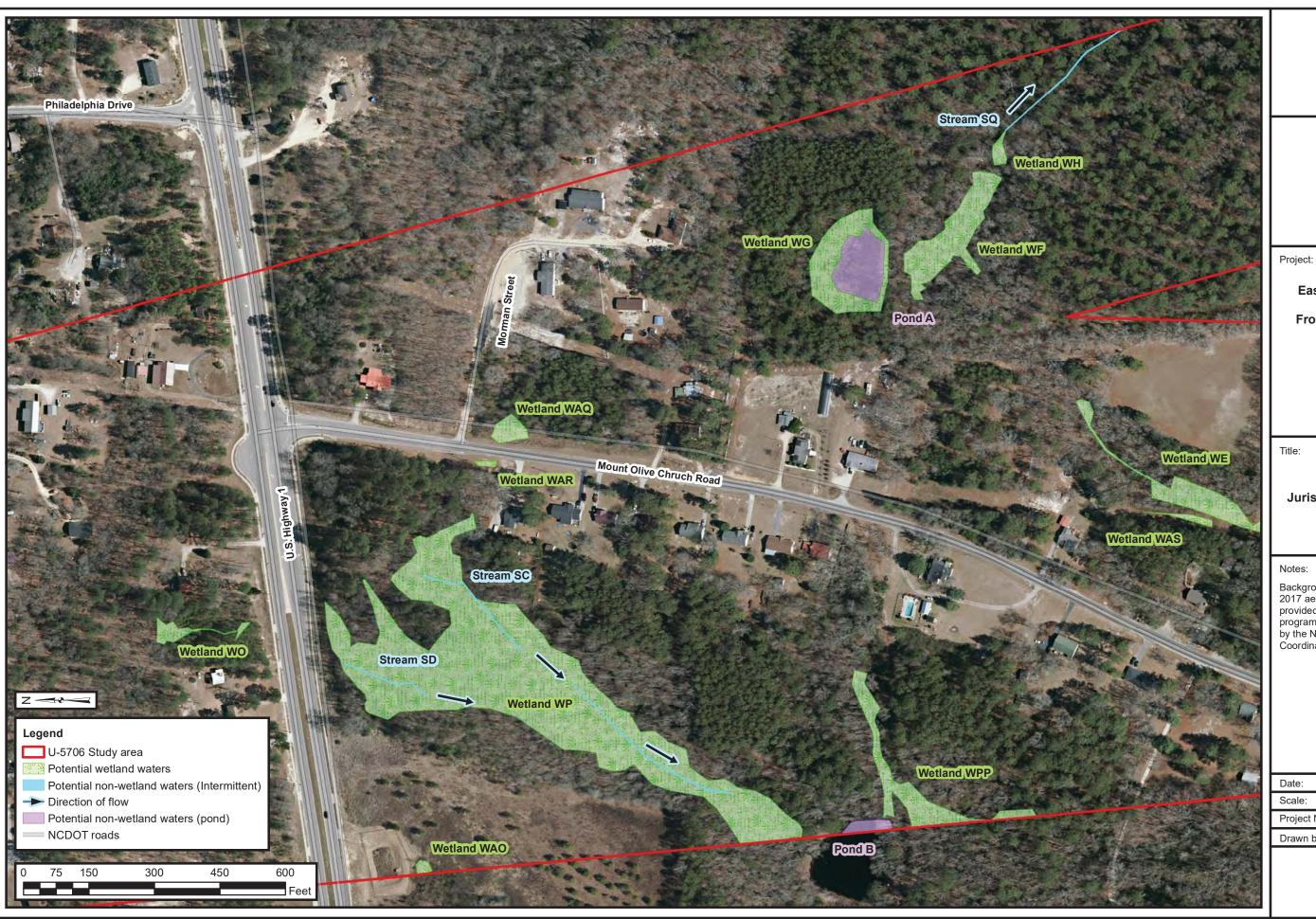
Jurisdictional Features
Map

Notes:

Background imagery source: 2017 aerial photography provided by the NC OneMap program (online, supported by the NC Geographic Information Coordination Council).

| Date: | Jan 2019 |
|-------------|-----------|
| Scale: | 1:2400 |
| Project No: | 17-023.01 |
| Drawn by: | AEK |

Figure 4F







STIP U-5706

Richmond County

Jurisdictional Features Map

Notes:

Background imagery source: 2017 aerial photography provided by the NC OneMap program (online, supported by the NC Geographic Information Coordination Council).

| Date: | Jan 2019 |
|-------------|-----------|
| Scale: | 1:2400 |
| Project No: | 17-023.01 |
| Drawn by: | AEK |

Figure 4G







Eastern Rockingham Corridor Study From US 74 Business to SR 1426 (Aberdeen Rd)

STIP U-5706

Richmond County

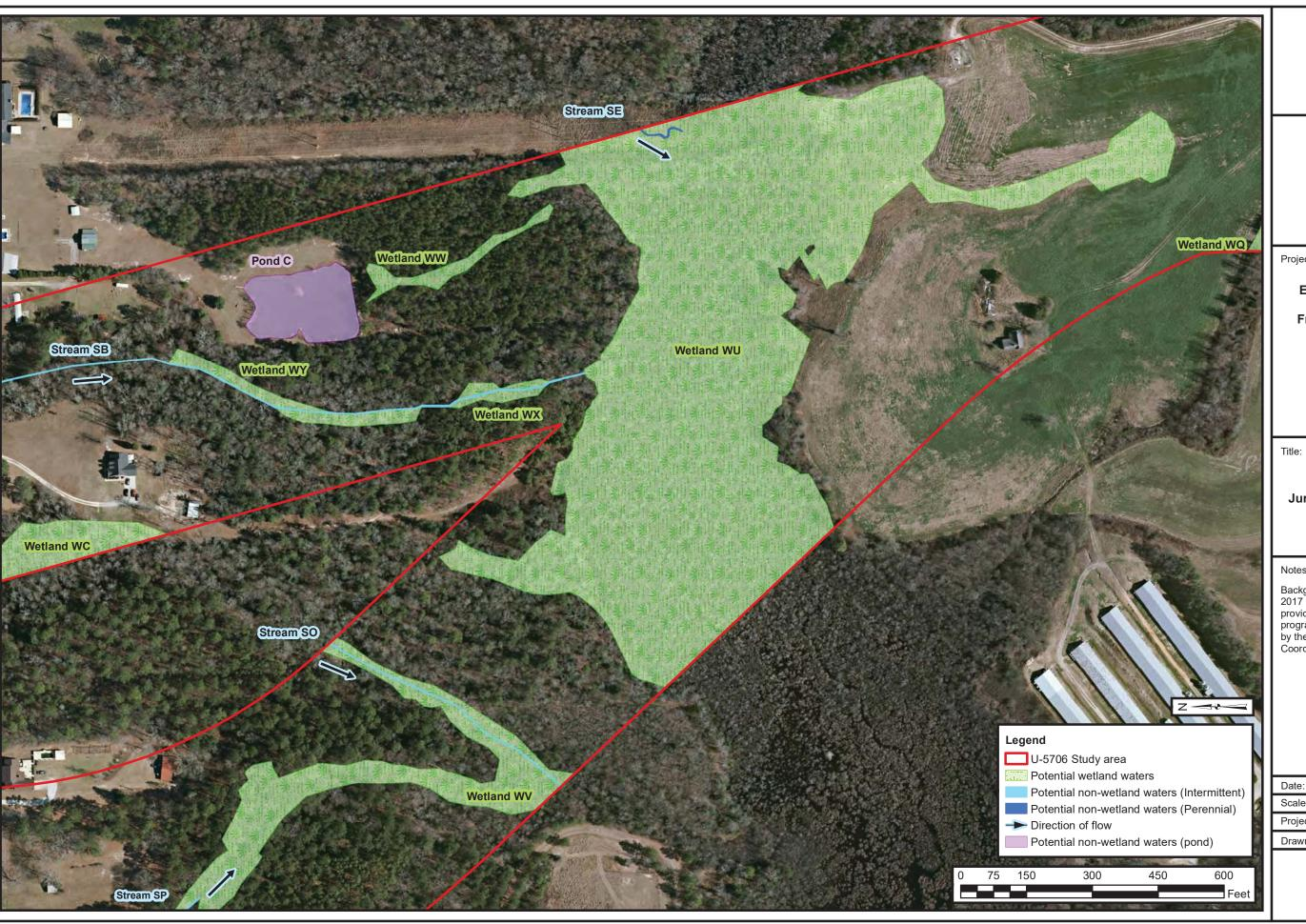
Jurisdictional Features Map

Notes:

Background imagery source: 2017 aerial photography provided by the NC OneMap program (online, supported by the NC Geographic Information Coordination Council).

| Date: | Jan 2019 |
|-------------|-----------|
| Scale: | 1:2400 |
| Project No: | 17-023.01 |
| Drawn by: | AEK |

Figure 4H







Eastern Rockingham Corridor Study From US 74 Business to SR 1426 (Aberdeen Rd)

STIP U-5706

Richmond County

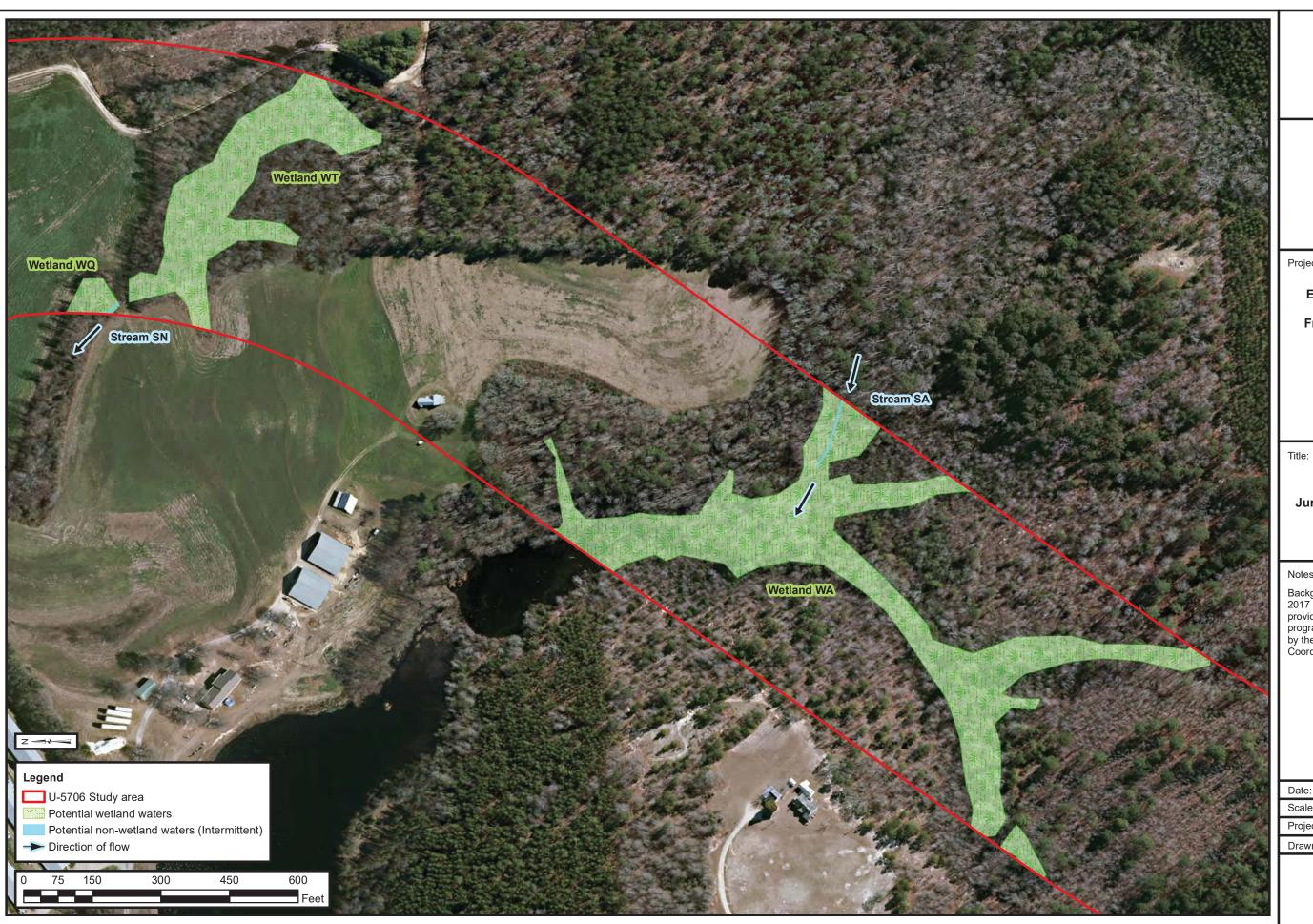
Jurisdictional Features Мар

Notes:

Background imagery source: 2017 aerial photography provided by the NC OneMap program (online, supported by the NC Geographic Information Coordination Council).

| Date: | Jan 2019 |
|-------------|-----------|
| Scale: | 1:2400 |
| Project No: | 17-023.01 |
| Drawn by: | AEK |

Figure 41







Eastern Rockingham Corridor Study From US 74 Business to SR 1426 (Aberdeen Rd)

STIP U-5706

Richmond County

Jurisdictional Features Map

Notes:

Background imagery source: 2017 aerial photography provided by the NC OneMap program (online, supported by the NC Geographic Information Coordination Council).

| Date: | Jan 2019 |
|-------------|-----------|
| Scale: | 1:2400 |
| Project No: | 17-023.01 |
| Drawn by: | AEK |

Figure **4J**







Eastern Rockingham Corridor Study From US 74 Business to SR 1426 (Aberdeen Rd)

STIP U-5706

Richmond County

Title:

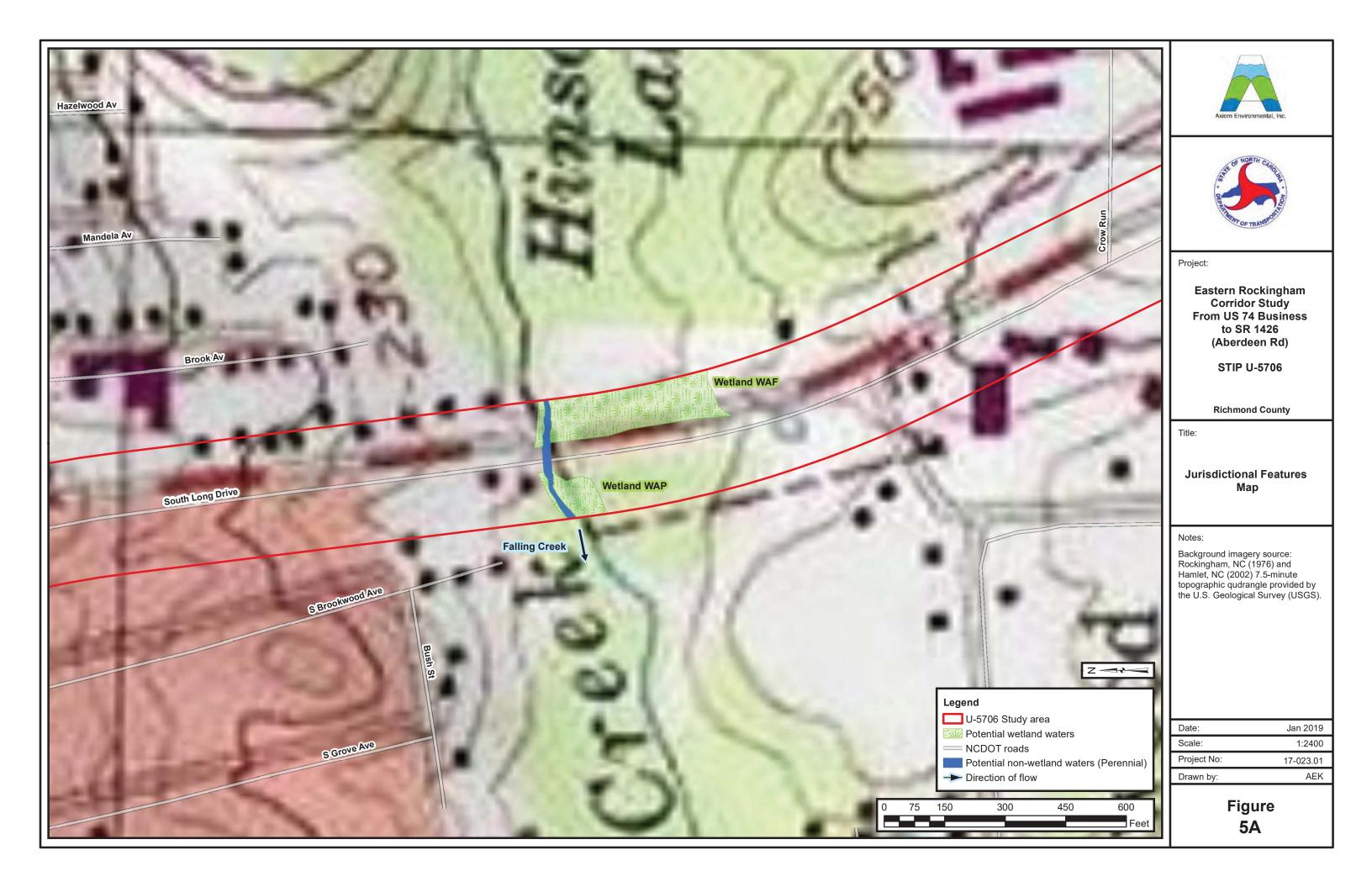
Jurisdictional Features
Map

Notes:

Background imagery source: 2017 aerial photography provided by the NC OneMap program (online, supported by the NC Geographic Information Coordination Council).

| Date: | Jan 2019 |
|-------------|-----------|
| Scale: | 1:2400 |
| Project No: | 17-023.01 |
| Drawn by: | AEK |

Figure 4K











STIP U-5706

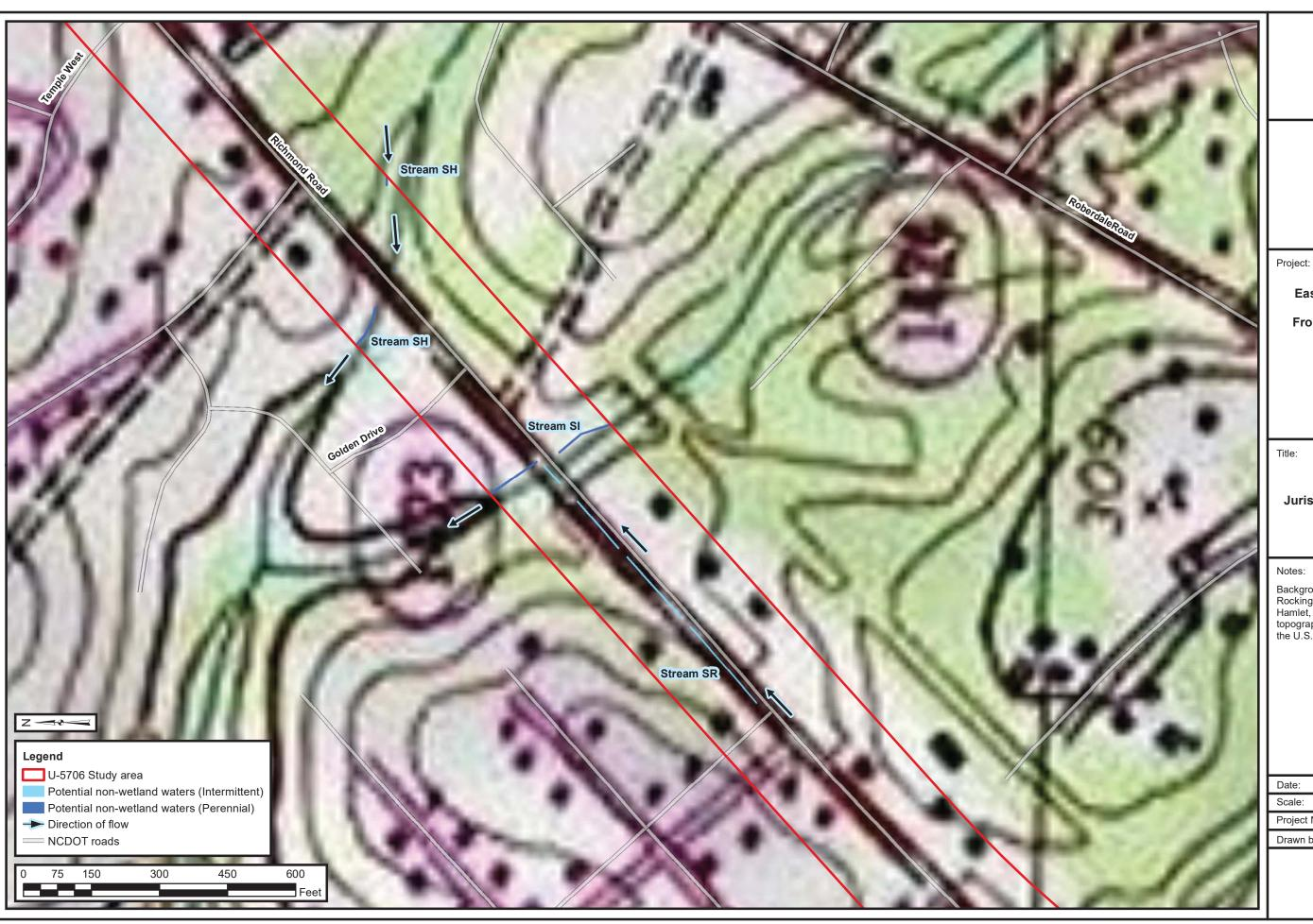
Richmond County

Jurisdictional Features Map

Background imagery source: Rockingham, NC (1976) and Hamlet, NC (2002) 7.5-minute topographic qudrangle provided by the U.S. Geological Survey (USGS).

| Date: | Jan 2019 |
|-------------|-----------|
| Scale: | 1:2400 |
| Project No: | 17-023.01 |
| Drawn hy: | ΔFK |

Figure 5C







STIP U-5706

Richmond County

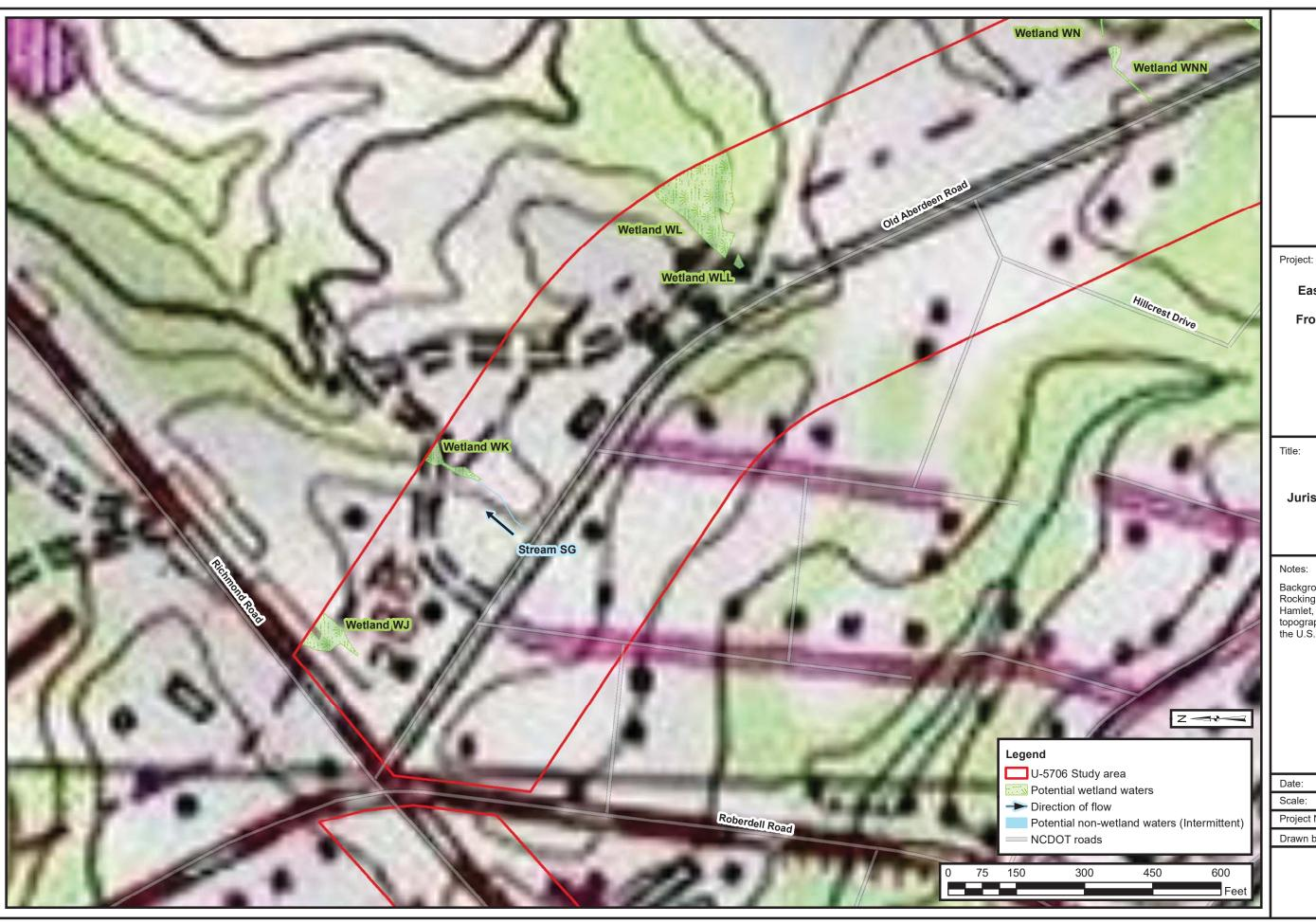
Jurisdictional Features Map

Notes:

Background imagery source: Rockingham, NC (1976) and Hamlet, NC (2002) 7.5-minute topographic qudrangle provided by the U.S. Geological Survey (USGS).

| П | Date: | Jan 2019 |
|---|-------------|-----------|
| | Scale: | 1:2400 |
| П | Project No: | 17-023.01 |
| П | Drawn by: | ΛΕΚ |

Figure 5D







STIP U-5706

Richmond County

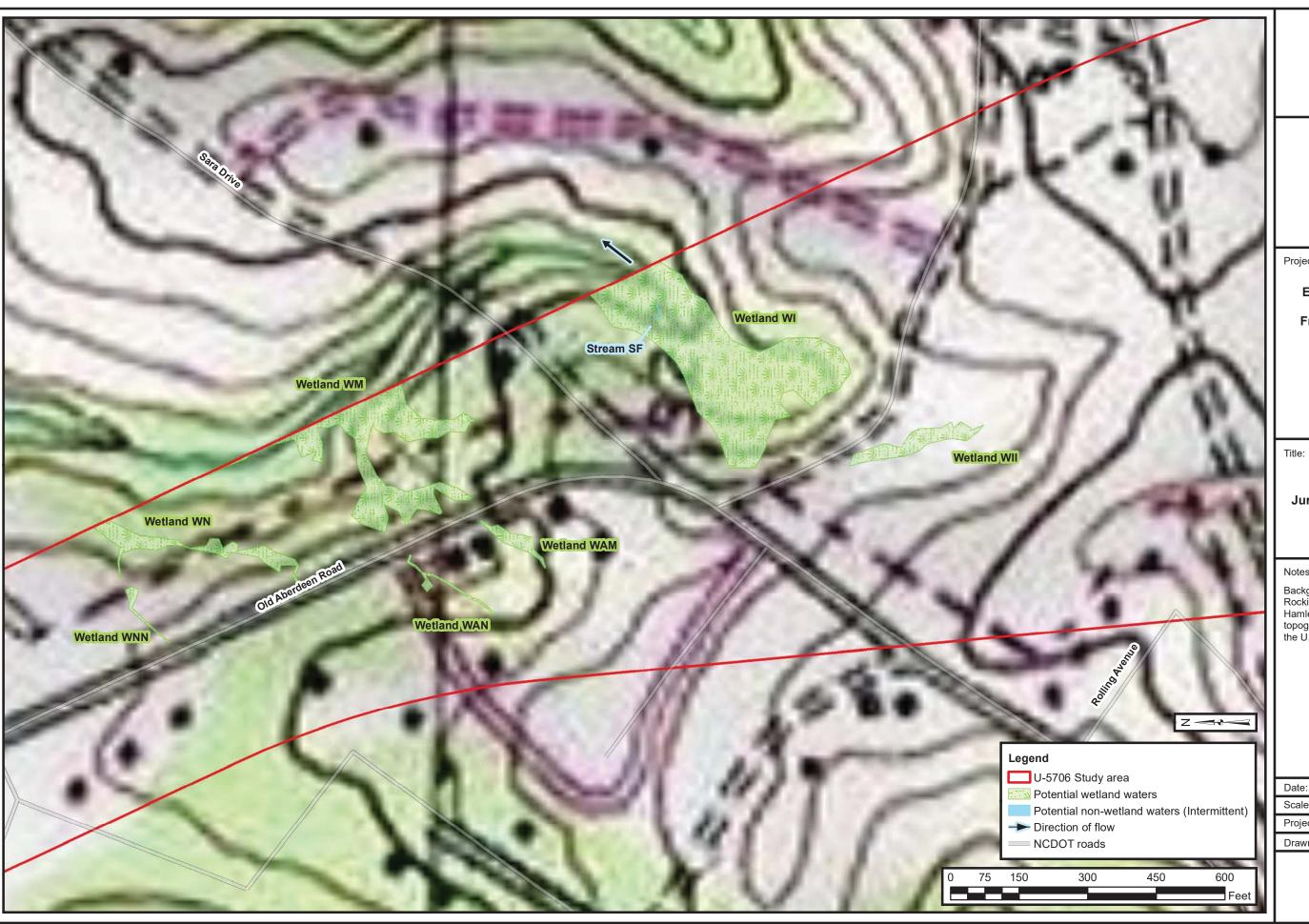
Jurisdictional Features Map

Notes:

Background imagery source: Rockingham, NC (1976) and Hamlet, NC (2002) 7.5-minute topographic qudrangle provided by the U.S. Geological Survey (USGS).

| Date: | Jan 2019 |
|-------------|-----------|
| Scale: | 1:2400 |
| Project No: | 17-023.01 |
| Drawn by: | AEK |

Figure 5E







Eastern Rockingham Corridor Study From US 74 Business to SR 1426 (Aberdeen Rd)

STIP U-5706

Richmond County

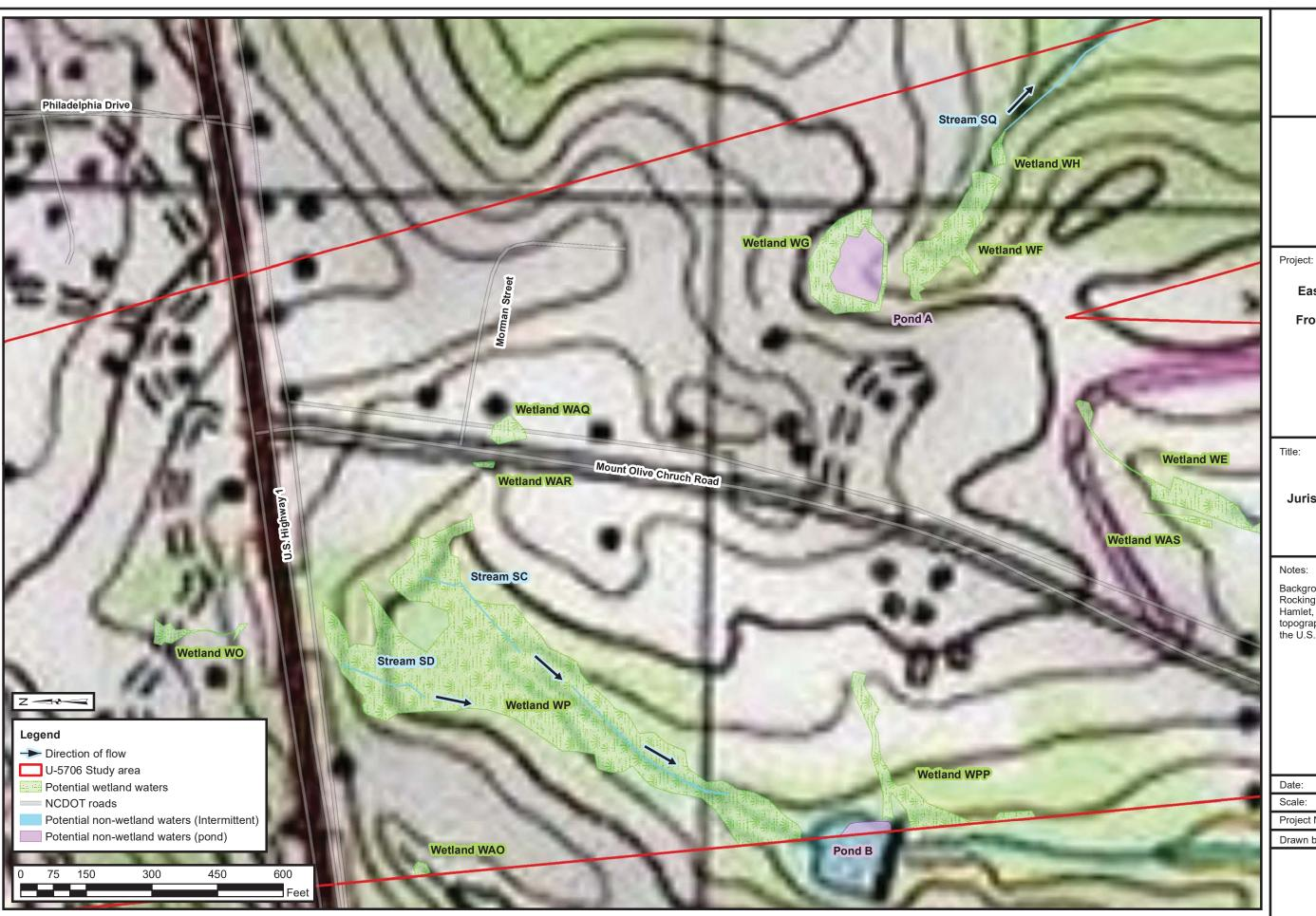
Jurisdictional Features Map

Notes:

Background imagery source: Rockingham, NC (1976) and Hamlet, NC (2002) 7.5-minute topographic qudrangle provided by the U.S. Geological Survey (USGS).

| Date: | Jan 2019 |
|-------------|-----------|
| Scale: | 1:2400 |
| Project No: | 17-023.01 |
| Drawn by: | AEK |

Figure 5F







STIP U-5706

Richmond County

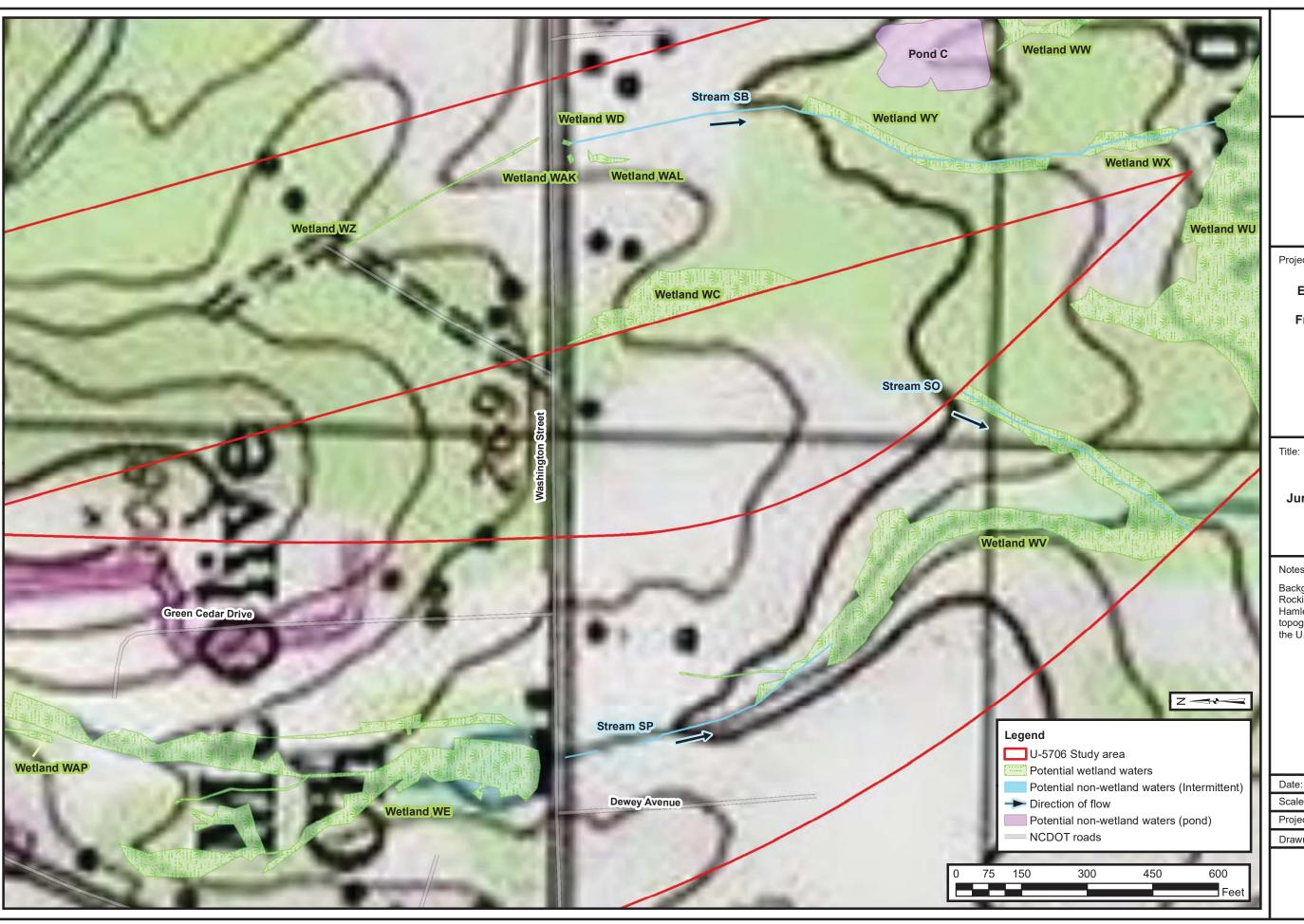
Jurisdictional Features Map

Notes:

Background imagery source: Rockingham, NC (1976) and Hamlet, NC (2002) 7.5-minute topographic qudrangle provided by the U.S. Geological Survey (USGS).

| Date: | Jan 2019 |
|-------------|-----------|
| Scale: | 1:2400 |
| Project No: | 17-023.01 |
| Drawn by: | AEK |

Figure 5G







Eastern Rockingham Corridor Study From US 74 Business to SR 1426 (Aberdeen Rd)

STIP U-5706

Richmond County

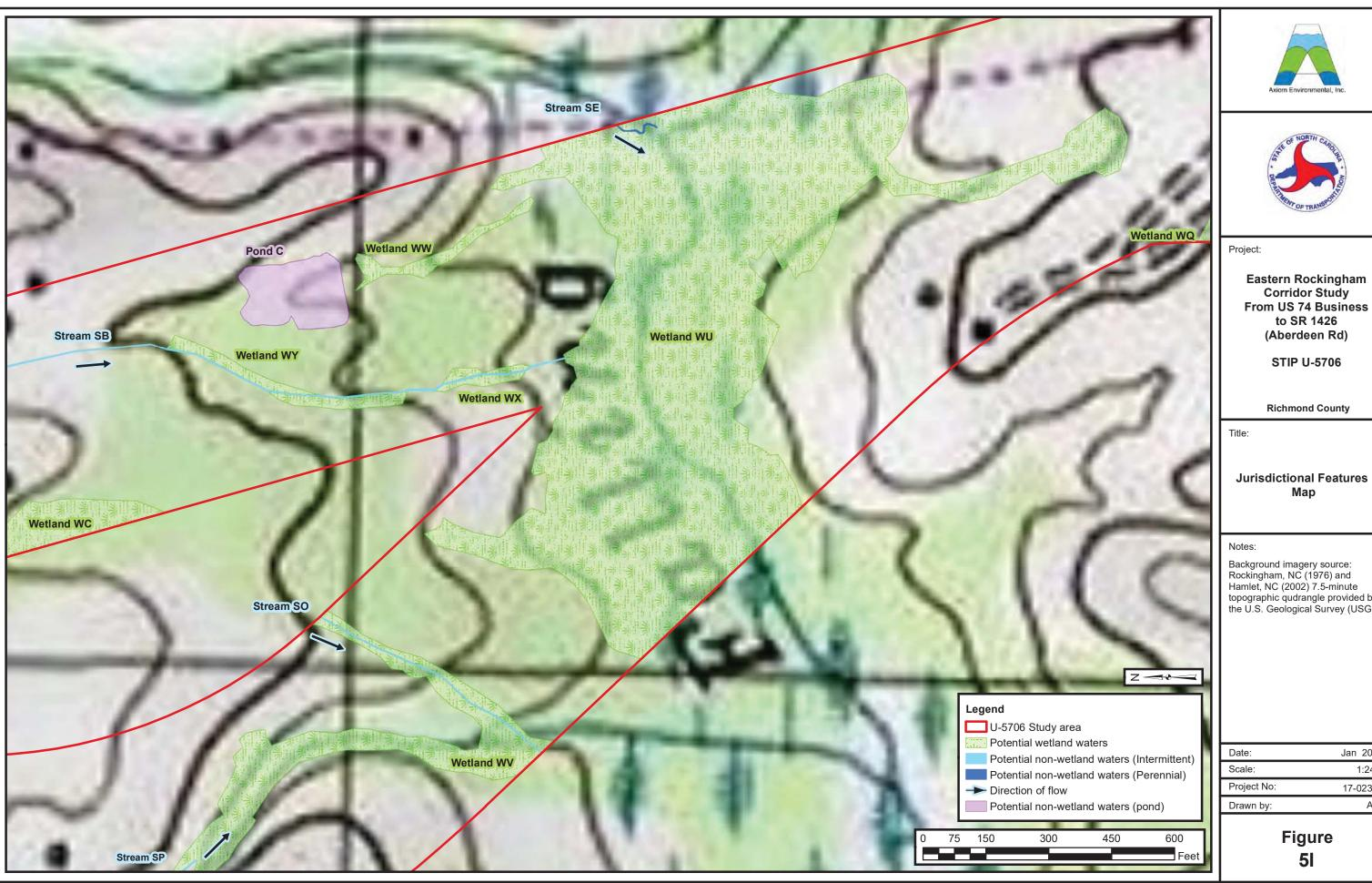
Jurisdictional Features Map

Notes:

Background imagery source: Rockingham, NC (1976) and Hamlet, NC (2002) 7.5-minute topographic qudrangle provided by the U.S. Geological Survey (USGS).

| Date: | Jan 2019 |
|-------------|-----------|
| Scale: | 1:2400 |
| Project No: | 17-023.01 |
| Drawn by: | AEK |

Figure 5H

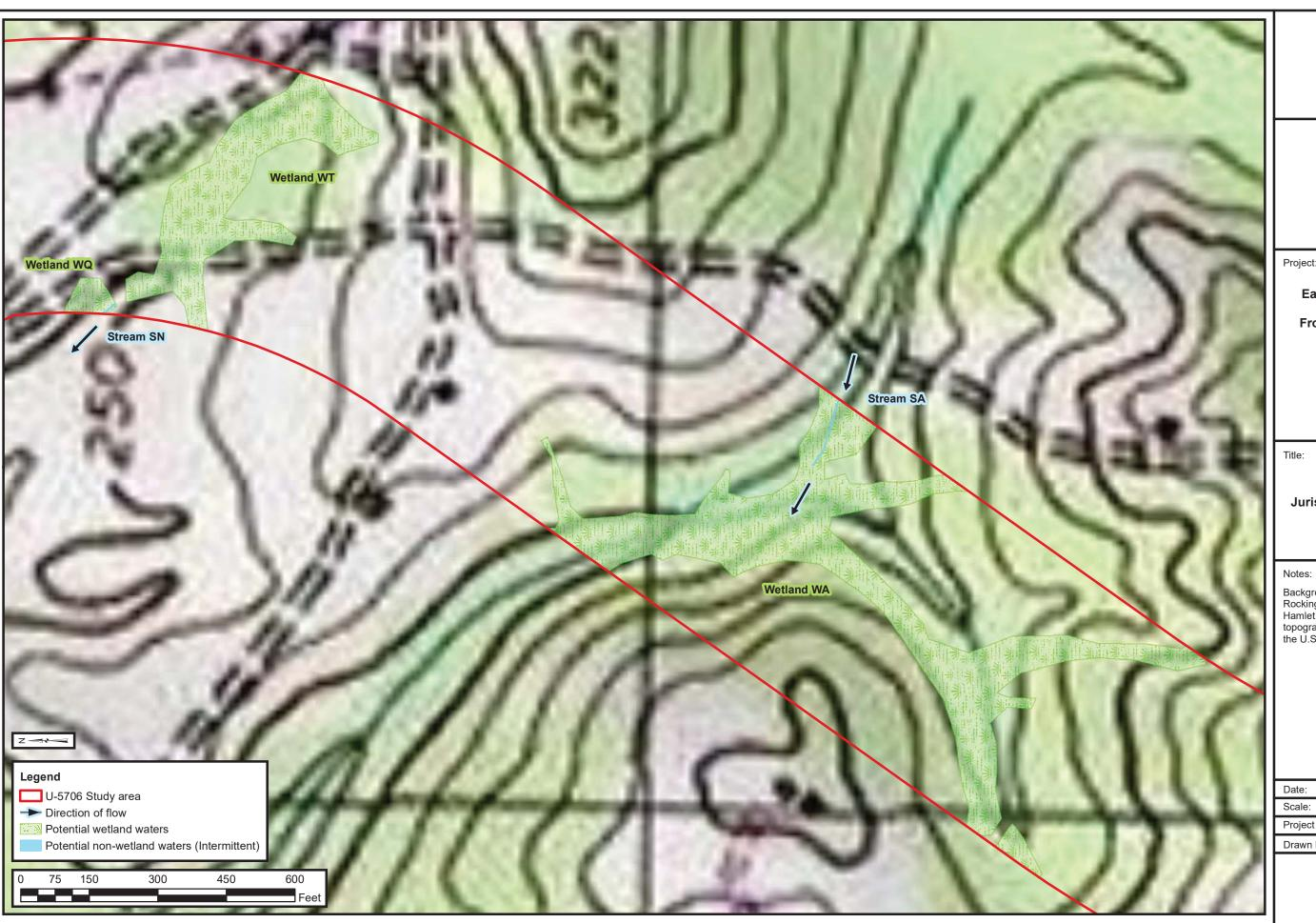






Background imagery source: Rockingham, NC (1976) and Hamlet, NC (2002) 7.5-minute topographic qudrangle provided by the U.S. Geological Survey (USGS).

| Date: | Jan 2019 |
|-------------|-----------|
| Scale: | 1:2400 |
| Project No: | 17-023.01 |
| Drawn by: | AEK |







Eastern Rockingham Corridor Study From US 74 Business to SR 1426 (Aberdeen Rd)

STIP U-5706

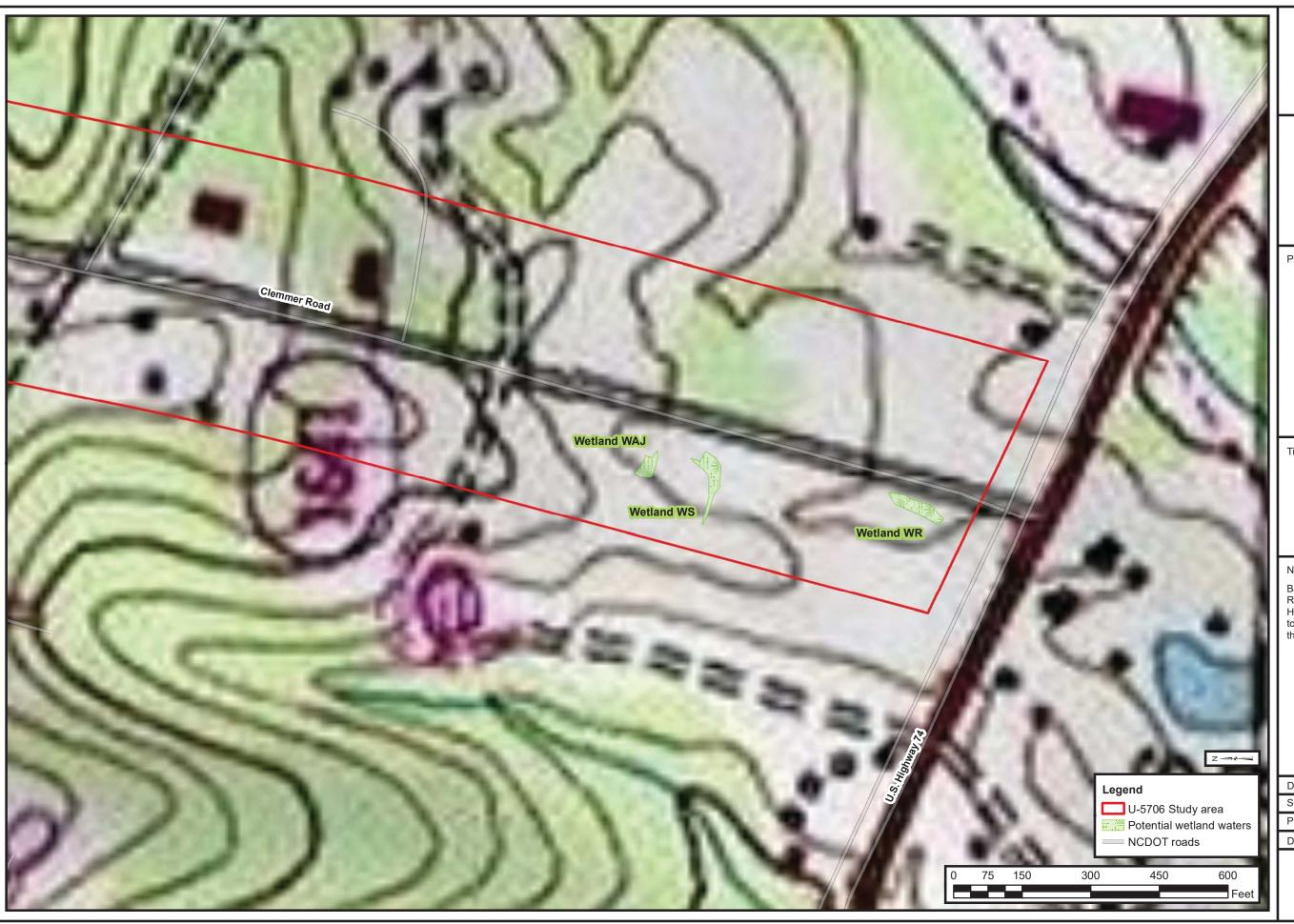
Richmond County

Jurisdictional Features Map

Background imagery source: Rockingham, NC (1976) and Hamlet, NC (2002) 7.5-minute topographic qudrangle provided by the U.S. Geological Survey (USGS).

| Date: | Jan 2019 |
|-------------|-----------|
| Scale: | 1:2400 |
| Project No: | 17-023.01 |
| Drawn by: | ΔEK |

Figure 5J







Eastern Rockingham Corridor Study From US 74 Business to SR 1426 (Aberdeen Rd)

STIP U-5706

Richmond County

Title:

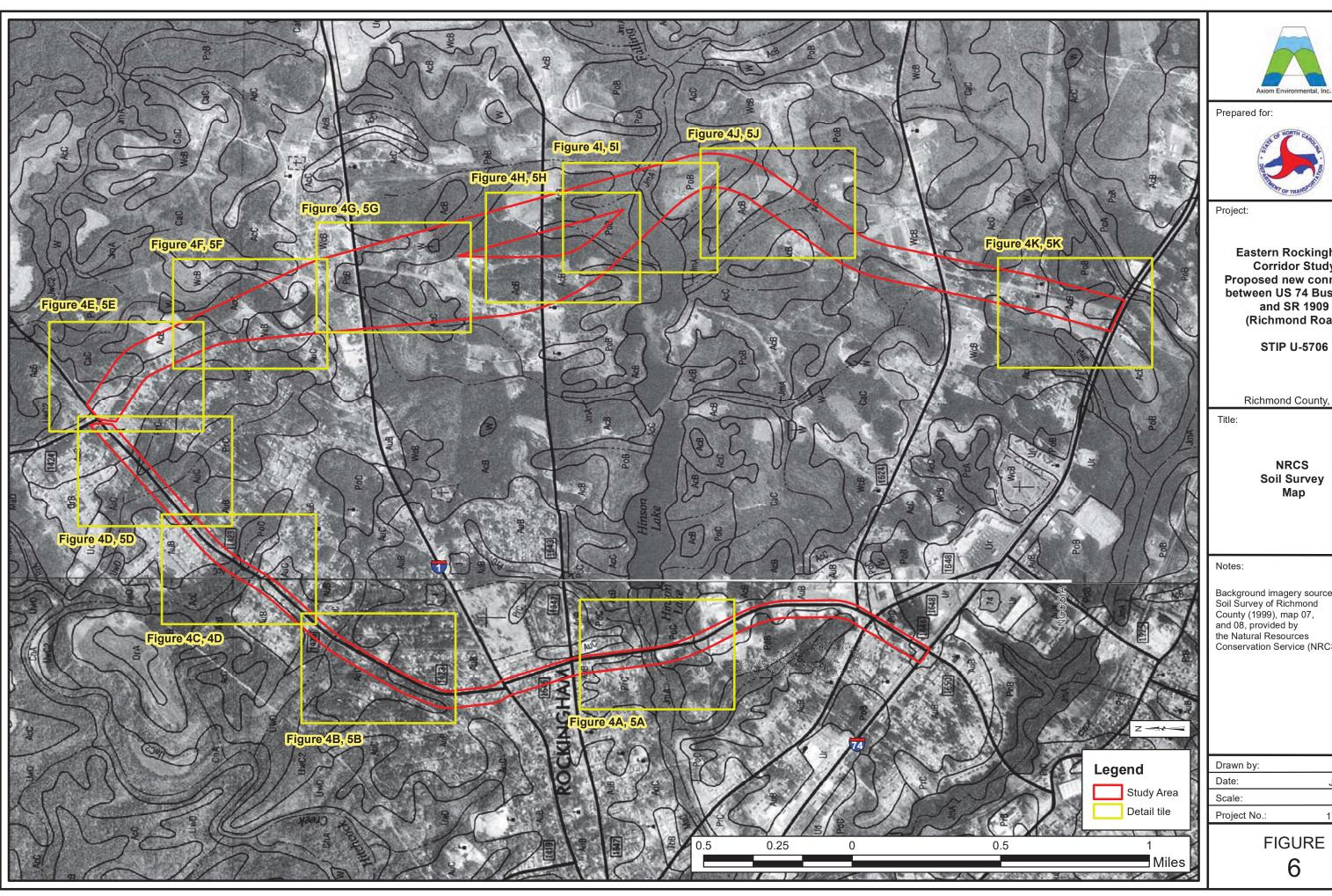
Jurisdictional Features Map

Notes:

Background imagery source: Rockingham, NC (1976) and Hamlet, NC (2002) 7.5-minute topographic qudrangle provided by the U.S. Geological Survey (USGS).

| Date: | Jan 2019 |
|-------------|-----------|
| Scale: | 1:2400 |
| Project No: | 17-023.01 |
| Drawn bv: | AEK |

Figure **5K**







Eastern Rockingham Corridor Study
Proposed new connector
between US 74 Business
and SR 1909 (Richmond Road)

Richmond County, NC

Soil Survey Мар

Background imagery source: Soil Survey of Richmond County (1999), map 07, and 08, provided by the Natural Resources Conservation Service (NRCS).

| Drawn by: | AEK |
|--------------|-----------|
| Date: | Jan 2019 |
| Scale: | 1:18,000 |
| Project No.: | 17-023.01 |

FIGURE