Type I Ground Disturbing Categorical Exclusion Action Classification Form

STIP Project No.	BR-0039	
WBS Element	67039.1.1	

A. Project Description:

This project replaces Nash County Bridge No. 224 on SR 1510 (Watson Seed Farm Road) over I-95. The bridge will be replaced on the existing alignment while detouring traffic offsite, see Figure 1 - Vicinity Map. The proposed project is included in the Bridge Program as Project Number BR-0039.

The existing bridge is 247 feet long with a clear roadway width of 24.083 feet. The bridge has a reinforced concrete floor on I-beams. The substructure has end bents made of reinforced concrete caps and precast prestressed concrete piles with interior bents of reinforced concrete post and beam with pile footings.

The proposed replacement bridge will be approximately 277 feet long with a clear roadway width of 34 feet: two 11-foot lanes with 6-foot outside shoulders. The roadway grade will be approximately 3-foot above the existing grade. The roadway will be designed as a Rural Minor Collector using AASHTO Sub-Regional Tier Guidelines with a 55-mph design speed.

B. <u>Description of Need and Purpose</u>:

The purpose of the proposed project is to replace Bridge No. 224, which was constructed in 1966 and is considered structurally deficient. NCDOT Structures Management Unit records indicate that the bridge has a sufficiency rating of 59.78 out of a possible 100 and is considered Structurally Deficient due to a deck condition and substructure rating of 4 out of a possible 9, based on Federal Highway Administration (FHWA) standards. The bridge is also considered to be Functionally Obsolete due to an under-clearance rating of 3 out of a possible 9. Recent maintenance activities have provided for a high sufficiency rating; however, these maintenance activities are considered temporary. Therefore, the bridge is considered to be approaching the end of its useful life.

C. Categorical Exclusion Action Classification:

Type IA

D. <u>Proposed Improvements</u>

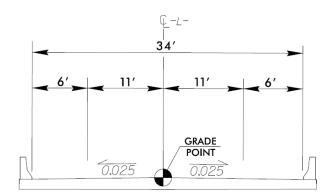
- 26. Modernization of a highway by resurfacing, restoration, rehabilitation, reconstruction, adding shoulders, or adding auxiliary lanes (including parking, weaving, turning, and climbing lanes), if the action meets the constraints listed in 23 CFR 771.117(e)(1-6).
- 28. Bridge rehabilitation, reconstruction, or replacement or the construction of grade separation to replace at-grade railroad crossings, if the actions meet the constraints in 23 CFR 771.117 (e) (1-6).

E. Special Project Information:

Offsite Detour – The proposed bridge will be replaced along the existing alignment and traffic will be detoured around the construction utilizing NC 48 / NC 4, Archibell Road and Straight Gate Road.

Alternative Analysis - Due to the availability of an acceptable offsite detour, replace-in-place was the only replacement alternative studied. The No-Build alternative was not considered since it would not address the need to replace the deficient bridge, and phased construction was not evaluated due to the presence of an acceptable offsite detour.

Typical Section for Bridge:



Public Involvement - A newsletter has been sent to all those living along the proposed project detour route providing information about the bridge replacement project. One comment, from the owner of the BP station, was received requesting additional information. No other comments have been received to date.

Design Exceptions – A Vertical Curve design exception is anticipated for this project.

F. Project Impact Criteria Checklists:

Type I - Ground Disturbing Actions			No
1	Does the project require formal consultation with U.S. Fish and Wildlife Service (USFWS) or National Marine Fisheries Service (NMFS)?		\boxtimes
2	Does the project result in impacts subject to the conditions of the Bald and Golden Eagle Protection Act (BGPA)?		\boxtimes
3	Does the project generate substantial controversy or public opposition, for any reason, following appropriate public involvement?		\boxtimes
4	Does the project cause disproportionately high and adverse impacts relative to low-income and/or minority populations?		\boxtimes
5	Does the project involve a residential or commercial displacement, or a substantial amount of right of way acquisition?		\boxtimes
6	Does the project require an Individual Section 4(f) approval?		\boxtimes
7	Does the project include adverse effects that cannot be resolved with a Memorandum of Agreement (MOA) under Section 106 of the National Historic Preservation Act (NHPA) or have an adverse effect on a National Historic Landmark (NHL)?		\boxtimes

	questions 8 through 31 are marked "yes" then additional information will be requir s in Section G.	ed for th	nose
Other Co	<u>nsiderations</u>	Yes	No
8	Does the project result in a finding of "may affect not likely to adversely affect" for listed species, or designated critical habitat under Section 7 of the Endangered Species Act (ESA)?		
9	Does the project impact anadromous fish?		\boxtimes
10	Does the project impact waters classified as Outstanding Resource Water (ORW), High Quality Water (HQW), Water Supply Watershed Critical Areas, 303(d) listed impaired water bodies, buffer rules, or Submerged Aquatic Vegetation (SAV)?	X	
11	Does the project impact waters of the United States in any of the designated mountain trout streams?		\boxtimes
12	Does the project require a U.S. Army Corps of Engineers (USACE) Individual Section 404 Permit?		\boxtimes
13	Will the project require an easement from a Federal Energy Regulatory Commission (FERC) licensed facility?		\boxtimes
14	Does the project include a Section 106 of the NHPA effects determination other than a no effect, including archaeological remains?		\boxtimes
Other Co	nsiderations (continued)	Yes	No
15	Does the project involve hazardous materials and landfills?		
16	Does the project require work encroaching and adversely affecting a regulatory floodway or work affecting the base floodplain (100-year flood) elevations of a water course or lake, pursuant to Executive Order 11988 and 23 CFR 650 subpart A?		\boxtimes
17	Is the project in a Coastal Area Management Act (CAMA) county and substantially affects the coastal zone and/or any Area of Environmental Concern (AEC)?		\boxtimes
18	Does the project require a U.S. Coast Guard (USCG) permit?		\boxtimes
19	Does the project involve construction activities in, across, or adjacent to a designated Wild and Scenic River present within the project area?		\boxtimes
20	Does the project involve Coastal Barrier Resources Act (CBRA) resources?		\boxtimes
21	Does the project impact federal lands (e.g. U.S. Forest Service (USFS), USFWS, etc.) or Tribal Lands?		\boxtimes
22	Does the project involve any changes in access control?		\boxtimes
23	Does the project have a permanent adverse effect on local traffic patterns or community cohesiveness?		\boxtimes
24	Will maintenance of traffic cause substantial disruption?		\boxtimes
25	Is the project inconsistent with the STIP or the Metropolitan Planning Organization's (MPO's) Transportation Improvement Program (TIP) (where applicable)?		\boxtimes

26	Does the project require the acquisition of lands under the protection of Section 6(f) of the Land and Water Conservation Act, the Federal Aid in Fish Restoration Act, the Federal Aid in Wildlife Restoration Act, Tennessee Valley Authority (TVA), or other unique areas or special lands that were acquired in fee or easement with public-use money and have deed restrictions or covenants on the property?	\boxtimes
27	Does the project involve Federal Emergency Management Agency (FEMA) buyout properties under the Hazard Mitigation Grant Program (HMGP)?	\boxtimes
28	Does the project include a <i>de minimis</i> or programmatic Section 4(f)?	\boxtimes
29	Is the project considered a Type I under the NCDOT's Noise Policy?	\boxtimes
30	Is there prime or important farmland soil impacted by this project as defined by the Farmland Protection Policy Act (FPPA)?	\boxtimes
31	Are there other issues that arose during the project development process that affected the project decision?	\boxtimes

G. Additional Documentation as Required from Section F

Question 8 - Northern Long-eared Bat (NLEB)

The US Fish and Wildlife Service has developed a Programmatic Biological Opinion (PBO) in conjunction with the Federal Highway Administration (FHWA), the US Army Corps of Engineers (USACE), and NCDOT for the NLEB in eastern North Carolina. The PBO covers the entire NCDOT program in Divisions 1-8, including all NCDOT projects and activities. The programmatic determination for NLEB for the NCDOT program in Divisions 1-8 is "May Affect, Likely to Adversely Affect." The PBO will provide incidental take coverage for NLEB and will ensure compliance with Section 7 of the Endangered Species Act for five years for all NCDOT projects with a federal nexus in Divisions 1-8, which includes Nash County, where the project is located. This level of incidental take is authorized from the effective date of final listing through April 30, 2020.

Question 10 – Riparian Buffers

Streamside riparian zones within the study area are protected under provisions of the Tar-Pamlico River Buffer Rules administered by NC Division of Water Resources. One stream channel is present within the study area and is subject to buffer rule protection.

H. Project Commitments

See Attached Project Commitments Green sheet

I. <u>Categorical Exclusion Approval</u>

STIP Project N	o. BR-0039
WBS Element	67039.1.1
Prepared By:	
05/10/2019	Translication
Date	Tracy A. Walter, PE <a>ℓ Senior Planning and Design Engineer Vaughn and Melton Consulting Engineers
Prepared For:	North Carolina Department of Transportation Structures Management Unit
Reviewed By:	
5/15/2019	Phil Harris
Date	Philip S. Harris ाहिं, किम्प्रिक्टि – Environmental Analysis Unit Head North Carolina Department of Transportation
⊠ Approv	If all of the threshold questions (1 through 7) of Section F are answered "no," NCDOT approves this Categorical Exclusion.
Certifie	If any of the threshold questions (1 through 7) of Section F are answered "yes," NCDOT certifies this Categorical Exclusion.
5/17/2019	Docusigned by: Kevin Fischer
Date	Kevin Fischer, PE-Assistant State Structures Engineer North Carolina Department of Transportation
FHWA Approved	For Projects Certified by NCDOT (above), FHWA signature required.
Date	N/A John F. Sullivan, III, PE, Division Administrator Federal Highway Administration

PROJECT COMMITMENTS Nash County Replace Bridge No. 224 on SR 1510 (Watson Seed Farm Road) over I-95 WBS Element: 67039.1.1

Division Four Construction, Resident Engineer's Office

In order to have time to adequately reroute school busses, Nash County Schools should be contacted at least one month prior to road closure.

Nash County Emergency Services should be contacted at least one month prior to construction to make the necessary temporary reassignments to primary response units.

Hydraulics Unit, Environmental Assessment Unit – Buffer Rules

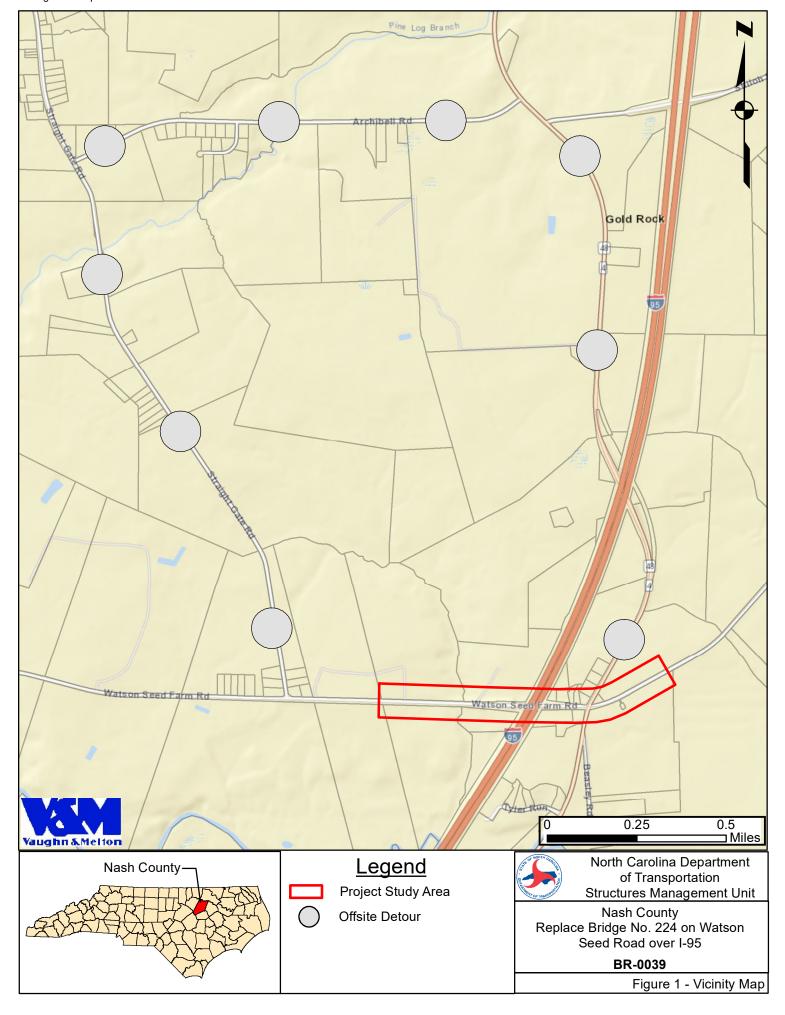
The Tar-Pamlico River Basin Rules apply to this project.

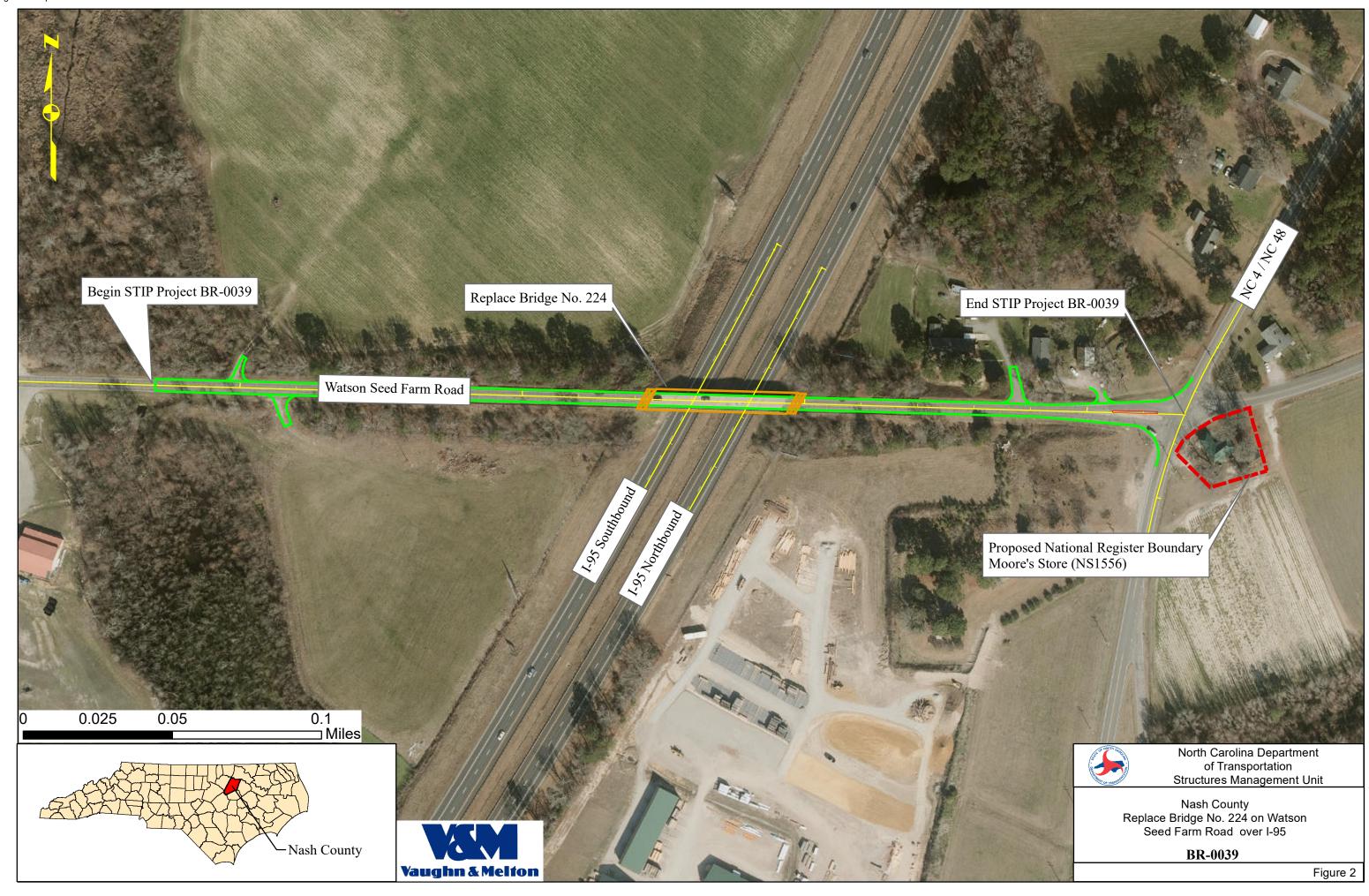
PROJECT COMMITMENTS
Nash County
Replace Bridge No. 224 on
SR 1510 (Watson Seed Farm
Road) over I-95
WBS Element: 67039.1.1

Division Four Construction, Resident Engineer's Office

In order to have time to adequately reroute school busses, Nash County Schools should be contacted at least one month prior to road closure.

Nash County Emergency Services should be contacted at least one month prior to construction to make the necessary temporary reassignments to primary response units.





17-12-0063



HISTORIC ARCHITECTURE AND LANDSCAPES ASSESSMENT OF EFFECTS FORM

This form only pertains to Historic Architecture and Landscapes for this project. It is not valid for Archaeological Resources. You must consult separately with the Archaeology Group.

PROJECT INFORMATION

TROJECT INFORMATION				
Project No:	BR-0039	County:	Nash	
WBS No.:	67039.1.1	Document Type:	S. F. J. P. S.	
Fed. Aid No:		Funding:	X State Federal	
Federal Permit(s):	X Yes No	Permit Type(s):	USACE	
<u>Project Description</u> : Replace Bridge No. 224 on SR 1510 (Watson Seed Farm Road) over I-95 (off-site detour planned, no improvements).				

SUMMARY OF HISTORIC ARCHITECTURE AND LANDSCAPES REVIEW

Description of review activities, results, and conclusions: HPOWeb reviewed on 22 January 2018 and yielded one SS, and no NR, DE, LD, or SL properties in the Area of Potential Effects (APE). Nash County current GIS mapping, aerial photography, and tax information indicated an APE of cultivated fields and some developed parcels with residential, agricultural, and commercial resources dating from the 1910s to the 1970s (viewed 22 January 2018). Most of the pre-1970 resources are unexceptional (some are also altered) examples of their types. Moore's Store (NS1556) located at the SE corner of the SR 1510 (Watson Seed Farm Road)/NC 4 intersection and the Mann Tenant House (NS1557) on the same parcel, as well as the nearby McTyeire Cemetery (NS 1558) and the Hilliard-Edwards Family Cemetery (NS 1559) warranted additional investigation. The previously recorded C. V. Purvis House (NS0806) (PIN: 385400083986U) no longer stands. Constructed in 1966, Bridge No. 224 is not eligible for the National Register as it is neither aesthetically nor technologically significant. The APE equates with the study area provided in the review request (see attached). The comprehensive county survey (1984) and related publication as well as later studies, record no properties in the APE besides those mentioned above (Richard L. Mattson, The History and Architecture of Nash County, North Carolina (Nashville, NC: Nash County Planning Department, 1987)). The relative placement of the resources and the proposed work, indicated the need for field investigation and NR eligibility evaluation.

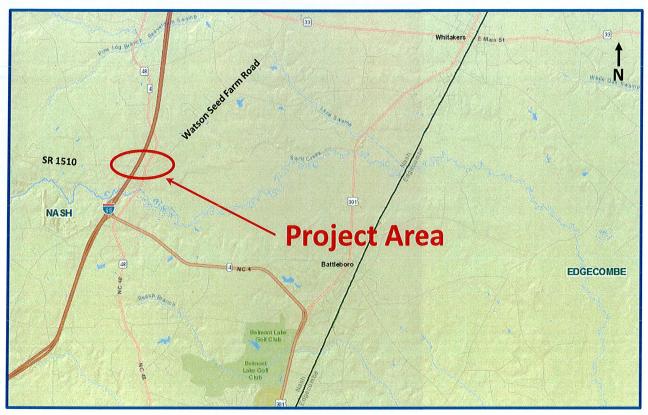
In a December 2018 report, prepared by Cardno, Inc. for NCDOT, Moore's Store is recommended as eligible for listing in the NR, and the Mann Tenant House, the McTyeire Cemetery, and the Hilliard-Edwards Family Cemetery as not eligible. In February 2019 HPO concurred with the eligibility findings (see attached memo).

Technical report and photographs on file NCDOT -- Historic Architecture and NCHPO.

17,50

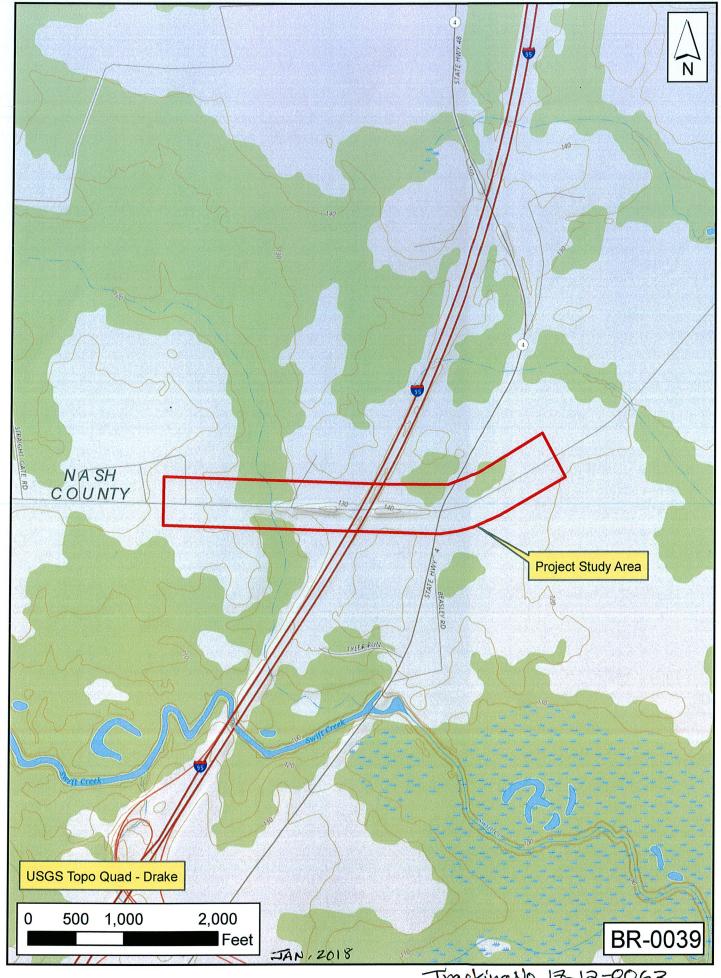
ASSESSMENT OF EFFECTS

Property Name:	Moore's Store	Status:	DE
Survey Site No.:	NS1556	PIN:	385400178783U
Effects No Effect	Sammarus .	rse Effect	Adverse Effect
	fects Determination: Roje (Watson Seed Farm Construction a (see attached aer Intal Commitments: Non		senter of NC4/NC48 ersection northwest impose no impacts
X Map(s)	-	CUMENTATIO otos X Corre	N spondence Design Plans
	BY NCDOT AND STATE re and Landscapes – ASSESS		
Vanessa C	Fatrick	26	March 2019
NCDOT Architectu	ral Historian		Date
Rever ISI	edlill-Earley		3.26.19
State Historic Prese	rvation Office Representative	2	Date
Eric C	Alemay		ERIC.C.1087624486 13:32:34 -04'00'
Federal Agency Rep	presentative		Date




BR-0039 Bridge No. 224 Replacement Nash County WBS No. 67039.1.1 Base map: HPOWeb, nts

NCDOT – Historic Architecture January 2018 Tracking No. 17-12-0063



Tracking No. 17-12-0063



Proposed National Register Boundary

Moore's Store (NS1556) #10299 Watson Seed Farm Road, Gold Rock PIN: 385400178783U

Base map: Current Nash County GIS, nts

NW and N boundary lines adjusted per NCHPO to edge of pavement BR-0039, WBS No. 67039.1.1

NCDOT – Historic Architecture February 2019 Tracking No. 17-12-0063



North Carolina Department of Natural and Cultural Resources

State Historic Preservation Office

Ramona M. Bartos, Administrator

Governor Roy Cooper Secretary Susi H. Hamilton Office of Archives and History Deputy Secretary Kevin Cherry

February 7, 2019

MEMORANDUM

TO:

Vanessa Patrick

Human Environment Unit

NC Department of Transportation

FROM:

Renee Gledhill-Earley Pare Bledhill-Earley

Environmental Review Coordinator

SUBJECT:

Historic Structures Survey Report, BR-0039, Replace Bridge 224 on SR 1510 over I-95,

PA 17-12-0063, Nash County, ER 19-0080

Thank you for your December 19, 2018, memorandum transmitting the above-referenced report. We have reviewed the report and concur that Moore's Store (NS1556) is eligible for listing in the National Register of Historic Places under Criteria A for Commerce and C for Architecture. However, we do not concur with the proposed boundary. Rather than the existing right-of-way along Watson Seed Farm Road and NC 48, we believe the edge of pavement to be a better boundary.

We also concur that the following properties are not eligible for listing for the reasons outlined in the report.

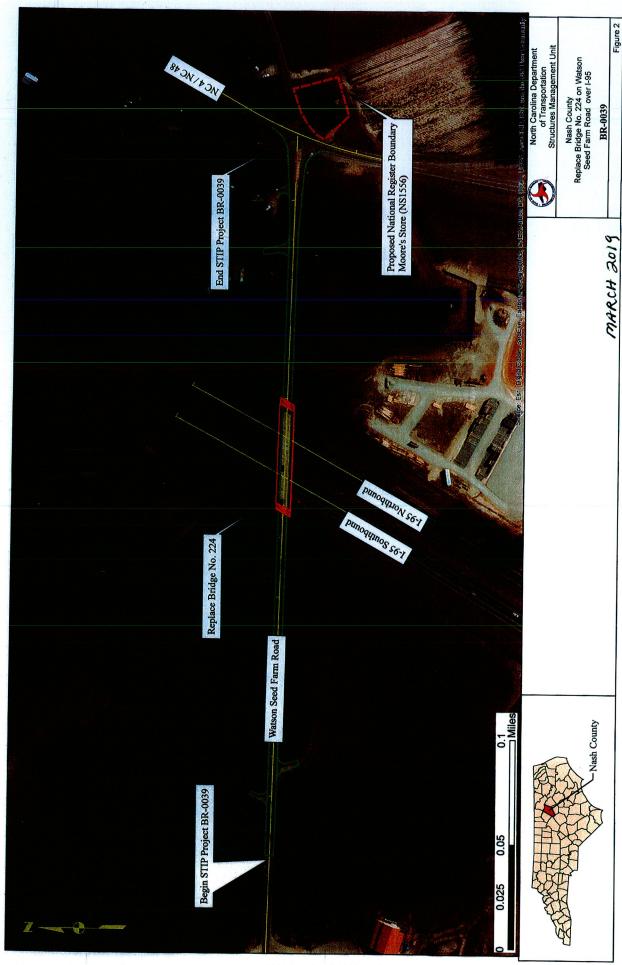
- Mann Tenant House (NS1557)
- McTyeire Cemetery (NS1558)
- Hilliard-Edwards Cemetery (NS1559)

The above comments are made pursuant to Section 106 of the National Historic Preservation Act and the Advisory Council on Historic Preservation's Regulations for Compliance with Section 106 codified at 36 CFR Part 800.

Thank you for your cooperation and consideration. If you have questions concerning the above comment, contact Renee Gledhill-Earley, environmental review coordinator, at 919-814-6579 or environmental.review@ncdcr.gov. In all future communication concerning this project, please cite the above referenced tracking number.

cc:

Mary Pope Furr, NCDOT, mfurr@ncdot.gov



Tracking No. 17-12-0063