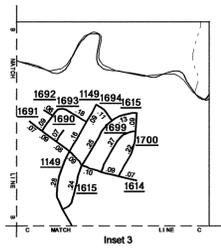
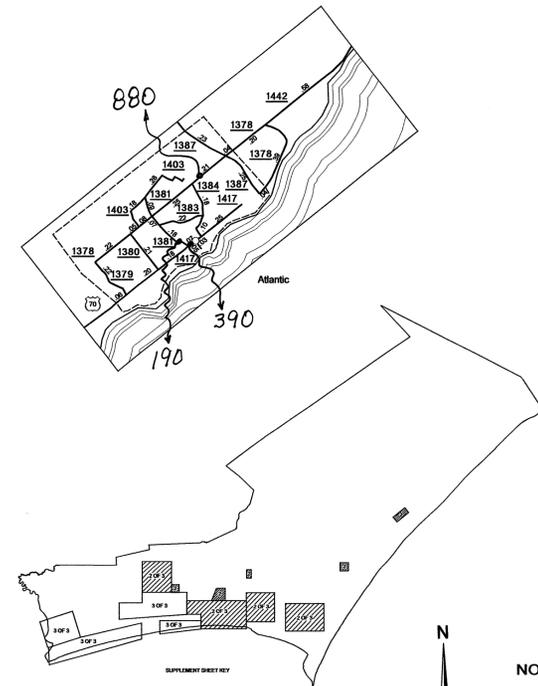
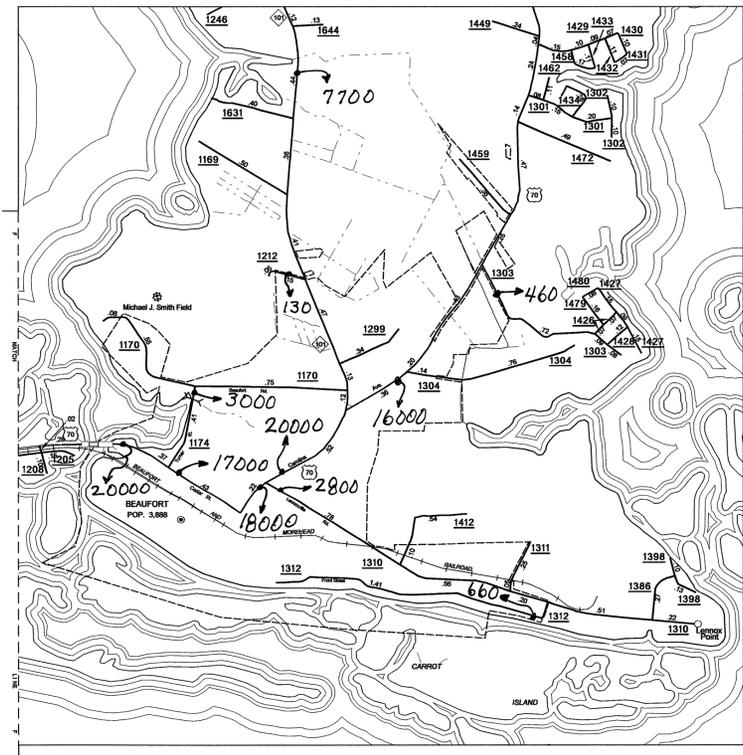
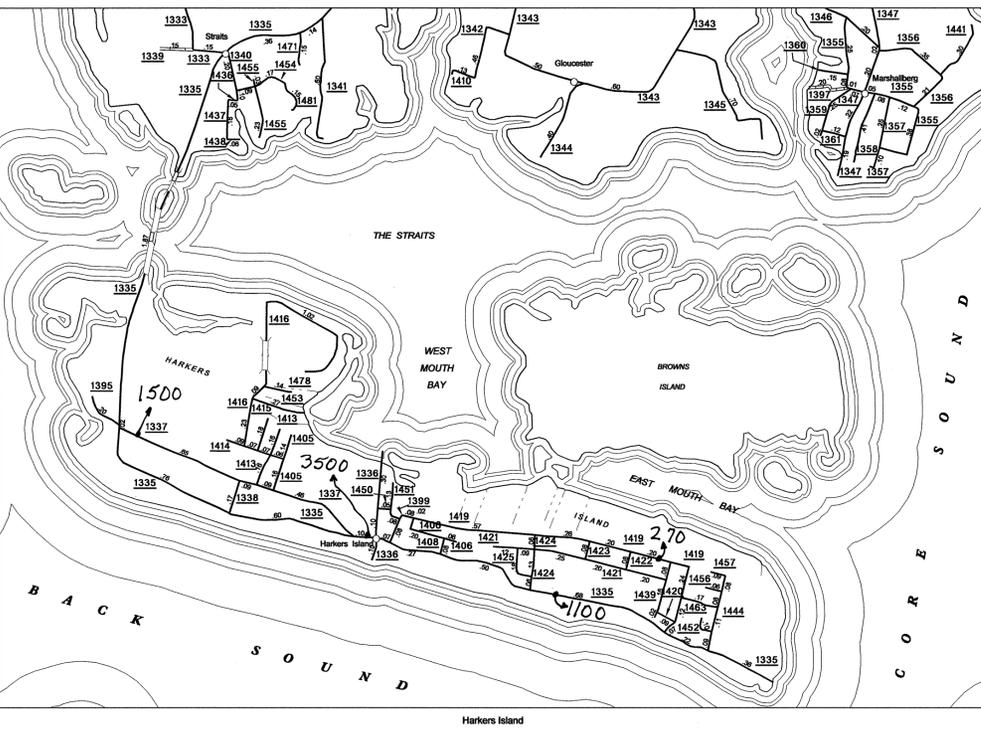
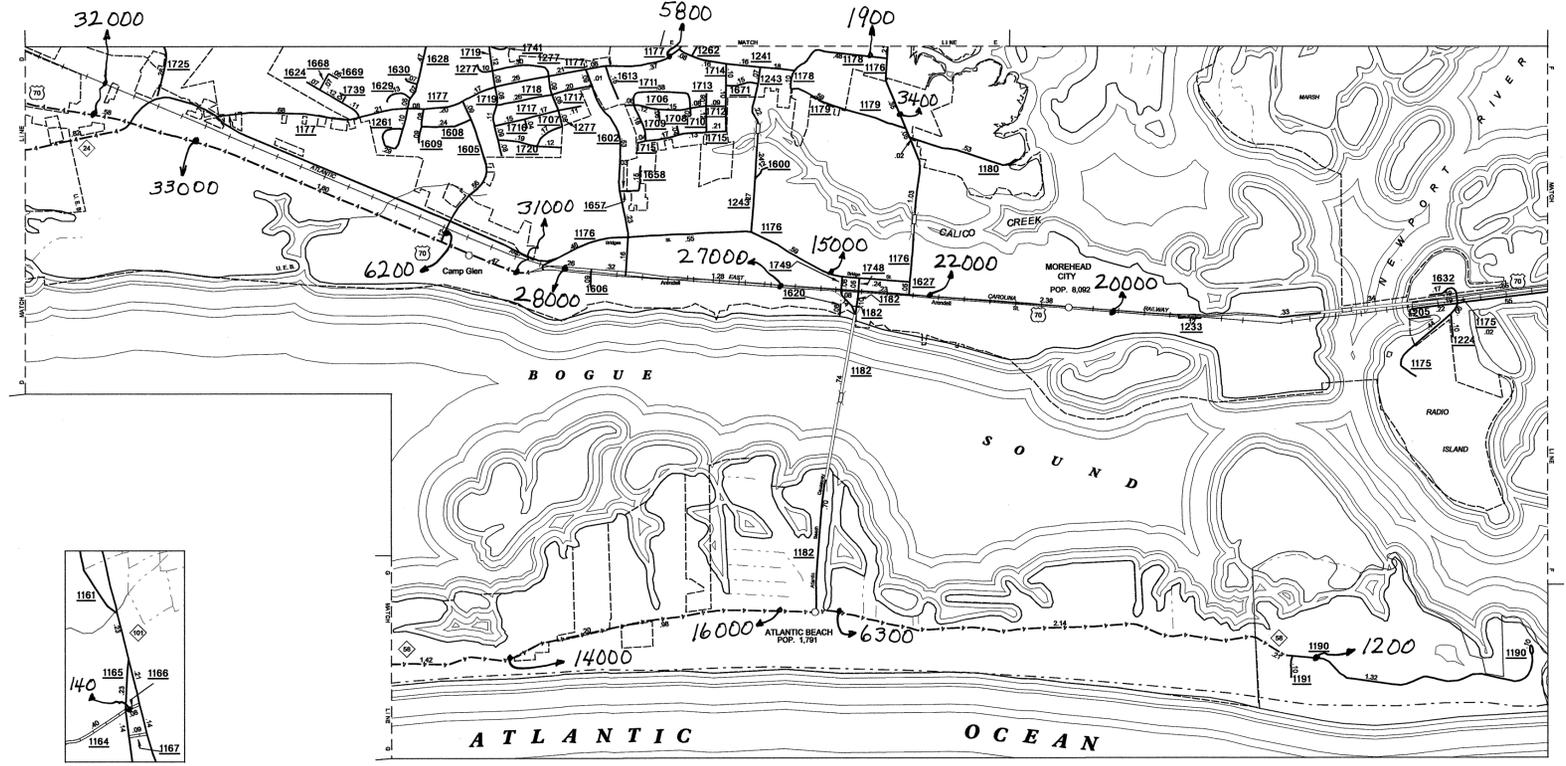
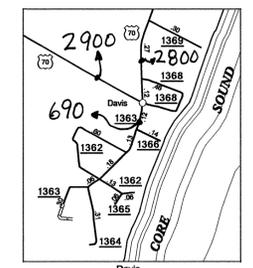
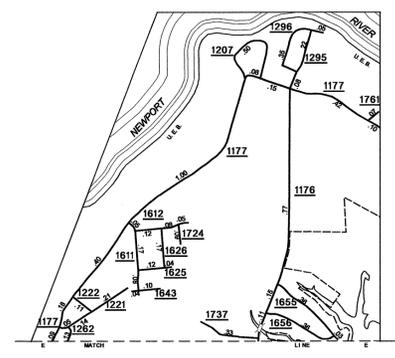
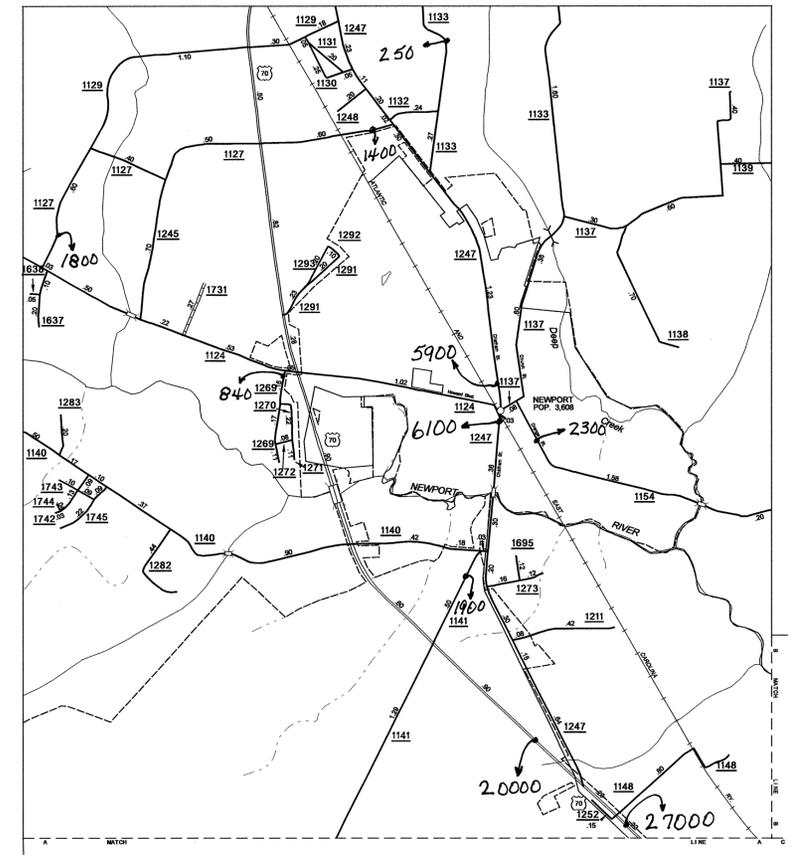
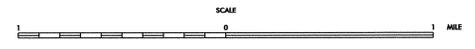


Disclaimer: The IMG Unit's goal is to provide the most accurate information as possible, the magnitude of the data prevents any guarantee of accuracy or completeness. If you find any information that is incorrect, please send your request to the IMG Unit.



2008 AADT
 ANNUAL AVERAGE DAILY TRAFFIC
CARTERET COUNTY
 NORTH CAROLINA
GENERATED BY THE
TRAFFIC SURVEY GROUP
 TRANSPORTATION PLANNING BRANCH
BASE MAPPING PREPARED BY
 NORTH CAROLINA DEPARTMENT OF TRANSPORTATION
 STATE ROAD MAINTENANCE UNIT
 MAPPING & INFORMATION SECTION
IN COOPERATION WITH THE
 U.S. DEPARTMENT OF TRANSPORTATION
 FEDERAL HIGHWAY ADMINISTRATION



REVISIONS
 3/4/02 MSRG
 11/15/03 MSRG
 9/18/04 MSRG
 12/1/04 MSRG
 2/22/05 MSRG
 6/13/05 MSRG
 11/20/06 MSRG
 7/25/07 MS
 11/15/07 MS
 2/12/08 MS
 4/1/08 MS
 4/22/08 MS
 12/8/08 MS
 2/23/09 MS