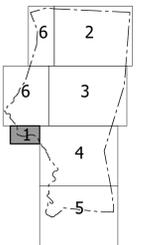
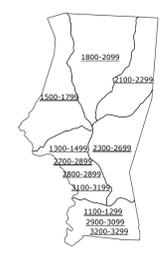
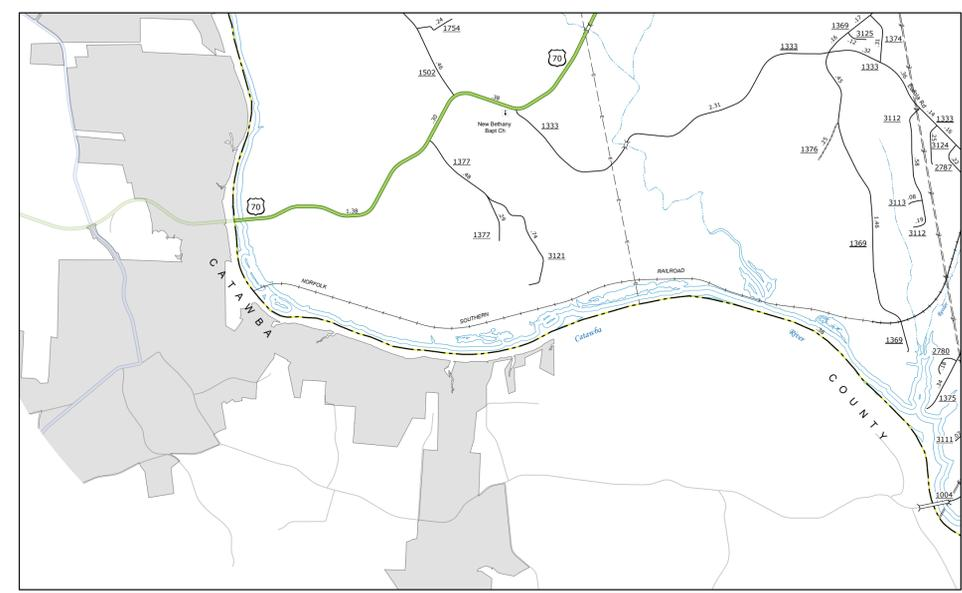


Sheet Key



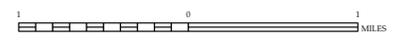
LEGEND

- INTERSTATE US NC
- Divided Hwy
- Undivided Hwy
- BRIDGE PARKWAY
- UNIMPROVED GRAVEL ROAD
- ROAD-TO-BE GRAVEL ROAD
- NON-SYSTEM ROAD
- PROFESSIONALLY DRAWN ROAD
- PROPOSED CIRCULAR DRIVE
- INTERSECTION
- STANDARD ROAD BRIDGE
- RAILROAD BRIDGE
- TRUSS BRIDGE
- PEDESTRIAN BRIDGE
- PEDESTRIAN UNDERPASS
- VEHICULAR UNDERPASS
- TUNNEL
- CULVERT
- PPV
- INTERSTATE HIGHWAY
- U.S. NUMBERED HIGHWAY
- U.S. NUMBERED BI-CYCLE ROUTE
- N.C. NUMBERED BI-CYCLE ROUTE
- INTERSTATE INTERCHANGE NUMBER
- SECONDARY ROAD NUMBER
- UTILITY LINES
- RAILROAD LINE
- RAILROAD STATION
- POST OFFICE
- STREET LIGHT
- CORNY LINE
- SMOOTHED URBAN BOUNDARIES
- CITY LIMITS
- FERRY ROUTE AND FERRY
- NARROW GULCH OR STREAM
- WITH BOYER OR CREEK
- BELOW BOYER OR CREEK
- DAM OR DAM WITH LOCK
- WATERFALL
- SWAMP
- COMMUNITY
- CITY OR TOWN
- SCHOOL
- COLLEGE OR UNIVERSITY
- HOSPITAL
- POST OFFICE STATION
- CHURCH
- CHURCH WITH CEMETERY
- CEMETERY
- PUBLIC STATION
- CORRECTIONAL INSTITUTION
- QUARRY
- MINE OR PIT
- HIGHWAY GARAGE OR MAINT. YARD
- HIGHWAY DEP. OR DEP. OFFICE
- MILITARY POST
- WEIGH STATION
- FARMINGTON
- HISTORICAL SITE
- POINTS OF INTEREST
- POST OFFICE
- STATE FOREST
- LIGHTHOUSE
- MOUNTAIN SUMMIT
- MOUNTAIN CAMP
- OVERLOOK
- REST AREA
- VISITOR CENTER REST AREA
- WELLS REST AREA
- AIRPORT
- MILITARY AIRPORT
- NATIONAL STATE FOREST BOUNDARY
- WILDLIFE REFUGE
- NATIONAL STATE PARK BOUNDARY
- GAME LANDS BOUNDARY
- MILITARY RESERVATION BOUNDARY
- INDIAN RESERVATION BOUNDARY



**IREDELL COUNTY
NORTH CAROLINA**

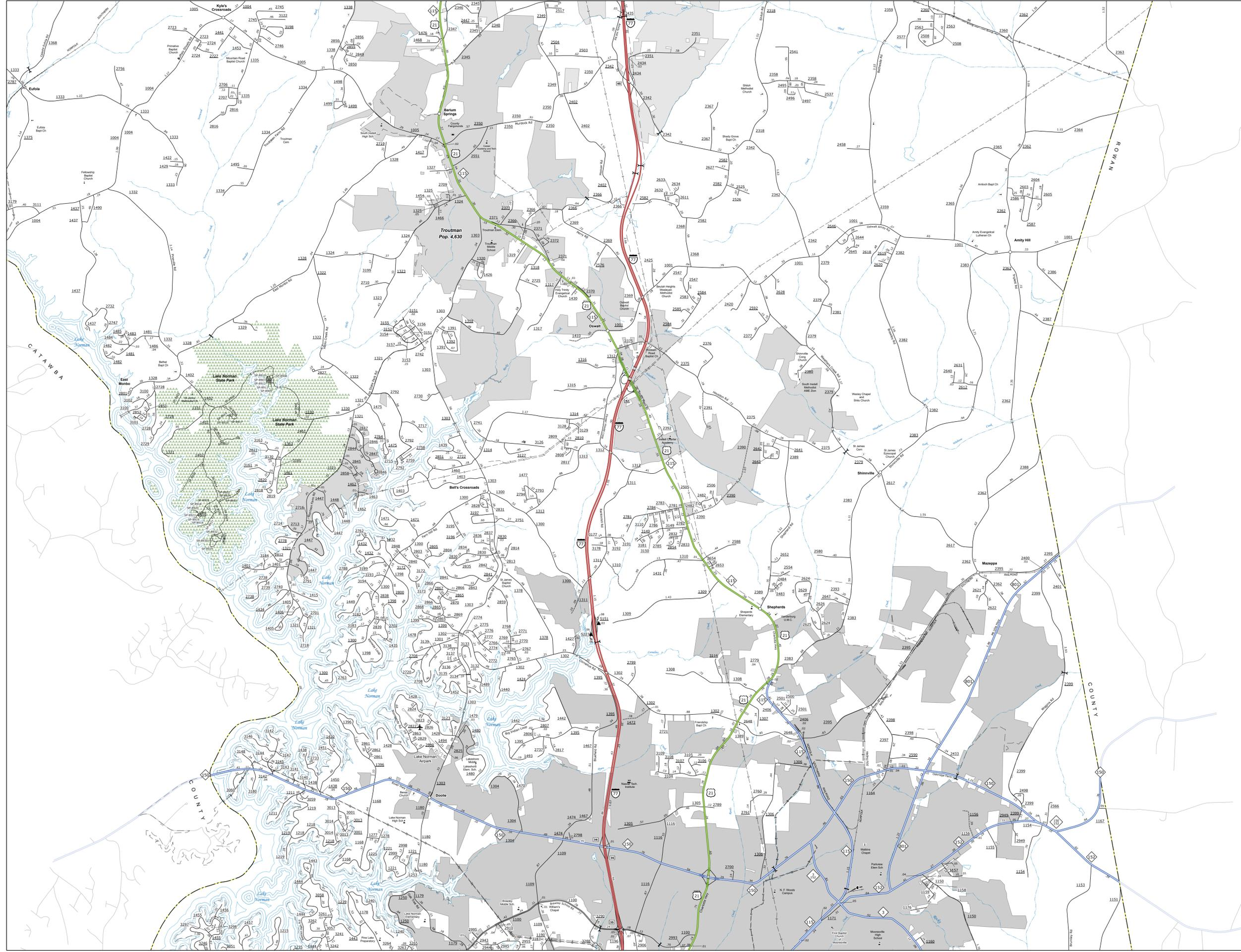
PREPARED BY THE
NORTH CAROLINA DEPARTMENT OF TRANSPORTATION
OPERATIONS PROGRAM MANAGEMENT UNIT - MAPPING SECTION
IN COOPERATION WITH THE
U.S. DEPARTMENT OF TRANSPORTATION
FEDERAL HIGHWAY ADMINISTRATION



NORTH CAROLINA PLANE COORDINATE SYSTEM
LAMBERT CONFORMAL CONIC PROJECTION

COPIES OF THIS MAP ARE AVAILABLE TO THE PUBLIC AT NOMINAL COST. CONTACT US TO ORDER:
mapsupport@ncdot.gov
<https://www.ncdot.gov/resources/State-Maps/Ordering-Maps.aspx>
 (919) 834-8480

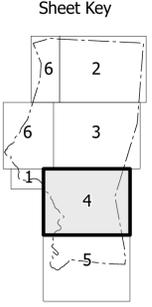
TERMS OF USE: The Mapping Section's goal is to provide the most accurate and current information possible. Map data is compiled from numerous sources with varying dates of publication and map accuracy standards. As a result, the accuracy, currency, and completeness of the data provided will vary. The North Carolina Department of Transportation shall not be held liable for any errors in the map data. This map cannot be considered to be a legal document. The information shown on this map was last updated in March 2024. For digital copies of this map or additional map products, visit <https://www.ncdot.gov/resources/State-Maps>.



TERMS OF USE: The Mapping Section's goal is to provide the most accurate and current information possible. Map data is compiled from various sources with varying dates of publication and accuracy. As a result, the accuracy, currency, and completeness of the information shown on this map cannot be guaranteed. This information shown on this map was last updated in March 2024.

COPIES OF THIS MAP ARE AVAILABLE TO THE PUBLIC AT NO CHARGE. CONTACT US TO ORDER.

10/17/2024



- LEGEND**
- INTERSTATE HIGHWAY
 - U.S. NUMBERED HIGHWAY
 - U.S. NUMBERED BI-CYCLE ROUTE
 - INTERSTATE EXCHANGE NUMBER
 - SECONDARY ROAD NUMBER
 - TRUCK ROUTE
 - RAILROAD LINE
 - RAILROAD STATION
 - POST OFFICE
 - STATE LINE
 - COUNTY LINE
 - UNINCORPORATED URBAN BOUNDARIES
 - CITY LIMITS
 - FERRY ROUTE AND RAMP
 - NARROW GAUGE OR STREAM
 - SHOULDER, POND OR LAKE W/ ISLAND
 - DAM OR DAM WITH LOCK
 - WATERFALL
 - WAMP
 - COBLENCEMENT
 - COUNTY SEAT
 - HIGH SCHOOL
 - COLLEGE/UNIVERSITY
 - HOSPITAL
 - COURT HOUSE
 - CHURCH
 - CHEMIST/PHARMACY
 - CEMETERY
 - PUBLIC STATION
 - CORRECTION OR JAIL INSTITUTION
 - QUARRY
 - GENE OR REL
 - HIGHWAY GARAGE OR MAINT. YARD
 - RAILROAD DEP. OR DIST. OFFICE
 - MILITARY POST
 - WEIGH STATION
 - CARBONADO
 - HISTORICAL SITE
 - POUNCE OF INTEREST
 - POST OFFICE
 - STATE FOREST
 - FORESTRY
 - SOONEST SUMMIT
 - SOONEST GAP
 - OVERLOOK
 - REST AREA
 - REST OR CTR REST AREA
 - WELCOME CTR REST AREA
 - SHRIMP
 - MILITARY AIRPORT
 - NATIONAL STATE FOREST BOUNDARY
 - WILDLIFE REFUGE
 - NATIONAL STATE PARK BOUNDARY
 - GAME LANDS BOUNDARY
 - MILITARY RESERVATION BOUNDARY
 - INDIAN RESERVATION BOUNDARY

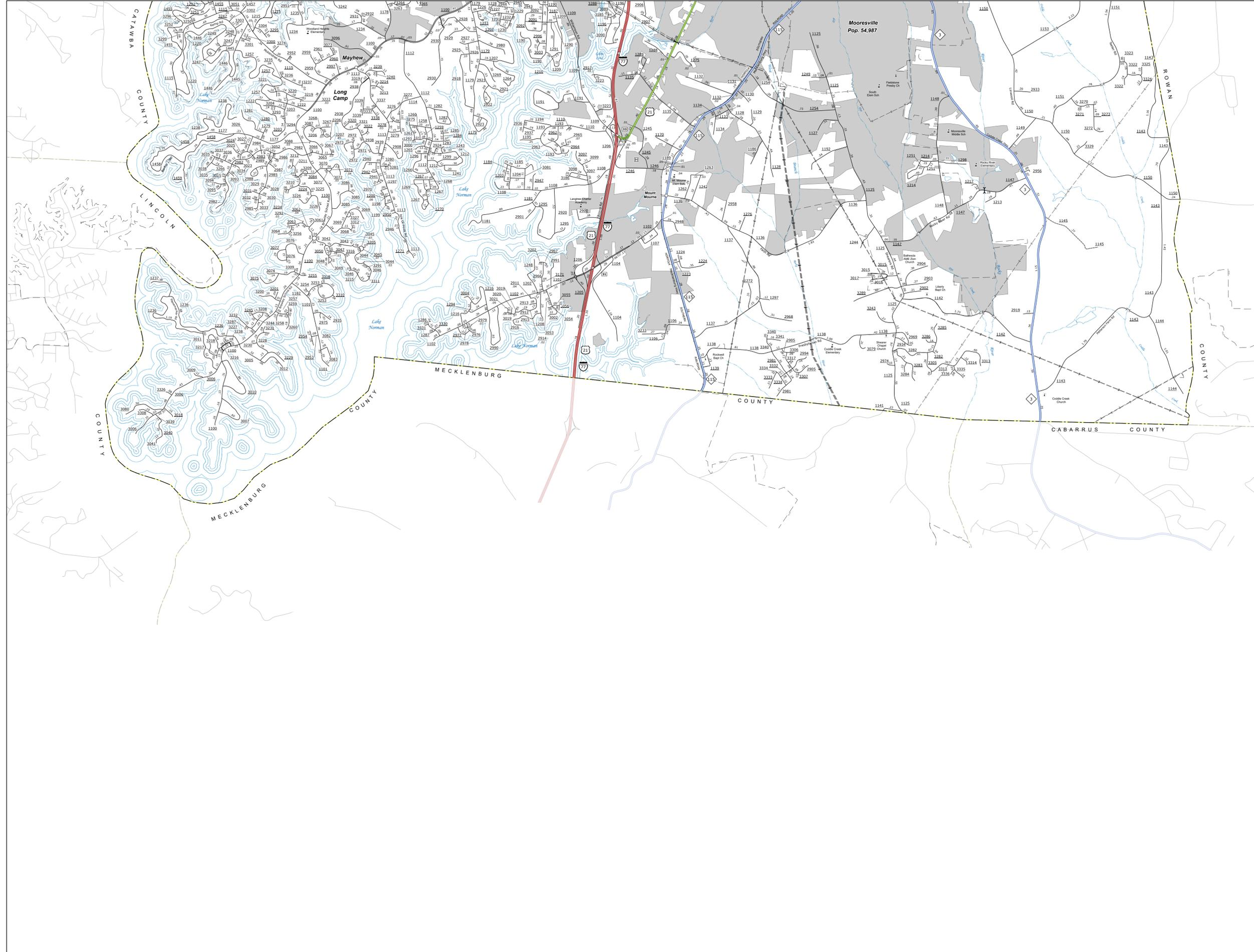


**IREDELL COUNTY
NORTH CAROLINA**

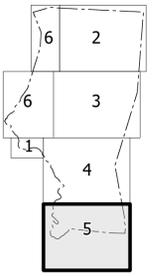
PREPARED BY THE
NORTH CAROLINA DEPARTMENT OF TRANSPORTATION
OPERATIONS PROGRAM MANAGEMENT UNIT - MAPPING SECTION
IN COOPERATION WITH THE
U.S. DEPARTMENT OF TRANSPORTATION
FEDERAL HIGHWAY ADMINISTRATION



NORTH CAROLINA PLANE COORDINATE SYSTEM
LAMBERT CONFORMAL CONIC PROJECTION



Sheet Key



LEGEND

- INTERSTATE US NC Divided Hwy Undivided Hwy
- BLVD BRIDGE PARKWAY
- UNPAVED SURFACE ROAD
- PAVED SURFACE ROAD
- TRANSITWAY
- PROVISIONAL TRANSITWAY
- PROTECTED DRIVEWAY
- INTERSECTION DISTANCE
- STANDARD ROAD BREAK
- RAILROAD BRIDGE
- IRON SIGN OVER BRIDGE
- PEDESTRIAN BRIDGE
- PEDESTRIAN WALKWAY
- PEDESTRIAN UNDERPASS
- VEHICLE UNDERPASS
- TUNNEL
- CLIMATE
- PIPE
- INTERSTATE HIGHWAY
- U.S. NUMBERED HIGHWAY
- U.S. NUMBERED BI-CYCLE ROUTE
- U.S. NUMBERED BI-CYCLE ROUTE
- INTERSTATE INTERCHANGE NUMBER
- SECONDARY ROAD NUMBER
- TRAIL LINE
- RAILROAD LINE
- RAILROAD STATION
- POST AREA
- STATE LINE
- COUNTY LINE
- UNINCORPORATED URBAN BOUNDARIES
- CITY LIMITS
- FERRO ROUCE AND RAMP
- NARROW GULCH OR STREAM
- NOISE BARRIER OR CRIB
- RESERVOIR, POND OR LAKE W/ ISLAND
- RAILROAD DAM WITH LOCK
- WATERFALL
- SWAMP
- COBLENCEMENT
- COUNTY SEAT
- SCHOOL
- COLLEGE OR UNIVERSITY
- HOSPITAL
- COUNTY GOV. STATION
- CHURCH
- CHEMIST
- CEMETERY
- PUBLIC STATION
- CORRECTION OR PENAL INSTITUTION
- QUARRY
- GENE OR PIT
- HIGHWAY GARAGE OR MAINT. YARD
- RAILROAD DEP. OR DIST. OFFICE
- MILITARY POST
- WEIGH STATION
- CARBONATION
- HISTORICAL SITE
- POINT OF INTEREST
- POST OFFICE
- STATE FOREST
- FORESTRY
- SOONSTAIN SUMMIT
- MOUNTAIN GAP
- OVERLOOK
- REST AREA
- TRUCK REST AREA
- WELLSIDE REST AREA
- AIRPORT
- MILITARY AIRPORT
- NATIONAL STATE FOREST BOUNDARY
- WILDLIFE REFUGE
- NATIONAL STATE PARK BOUNDARY
- GAME LANDS BOUNDARY
- MILITARY RESERVATION BOUNDARY
- INDIAN RESERVATION BOUNDARY

TERMS OF USE: The Mapbox data is provided to you under the Mapbox Terms of Use. Map data is compiled from various sources with varying degrees of accuracy and reliability. As a result, the accuracy, currency, and completeness of the information is not guaranteed. This information is provided for informational purposes only. The information shown on this map was last updated in March 2024. For more information, please visit https://www.mapbox.com/about/privacy/.

COPIES OF THIS MAP ARE AVAILABLE TO THE PUBLIC AT NO CHARGE. CONTACT US TO ORDER: 1-800-368-6868 or https://www.ncdot.gov/transportation/operations/program-management/unit-mapping/



**IREDELL COUNTY
NORTH CAROLINA**

PREPARED BY THE
NORTH CAROLINA DEPARTMENT OF TRANSPORTATION
OPERATIONS PROGRAM MANAGEMENT UNIT - MAPPING SECTION
IN COOPERATION WITH THE
U.S. DEPARTMENT OF TRANSPORTATION
FEDERAL HIGHWAY ADMINISTRATION

SCALE



NORTH CAROLINA PLANE COORDINATE SYSTEM
LAMBERT CONFORMAL CONIC PROJECTION

