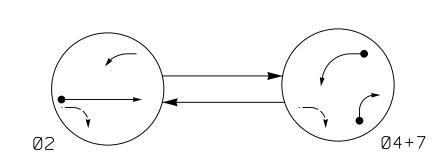


R-5709C

DEFAULT PHASING DIAGRAM



PHASING DIAGRAM DETECTION LEGEND

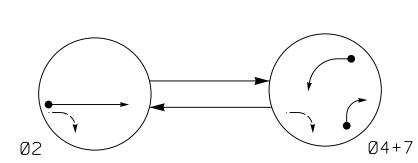
UNSIGNALIZED MOVEMENT

UNDETECTED MOVEMENT (OVERLAP)

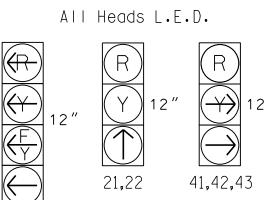
■ DETECTED MOVEMENT

←---> PEDESTRIAN MOVEMENT

ALTERNATE PHASING DIAGRAM



SIGNAL FACE I.D.



DEFAULT PHASING TABLE OF OPERATION

SIGNAL FACE	Ø 2	Ø 4 + 7	LUGOI
21,22	1	R	R
41,42,43	R	-	R
71	- F	-	

8601 Six Forks Road, Forum 1,Suite 700 Raleigh, North Carolina 27615-3960 NC License No. F-0112

Responsive People | Creative Solutions

www.rkk.com

Engineers | Construction Managers | Planners | Scientists

ALTERNATE PHASING TABLE OF OPERATION

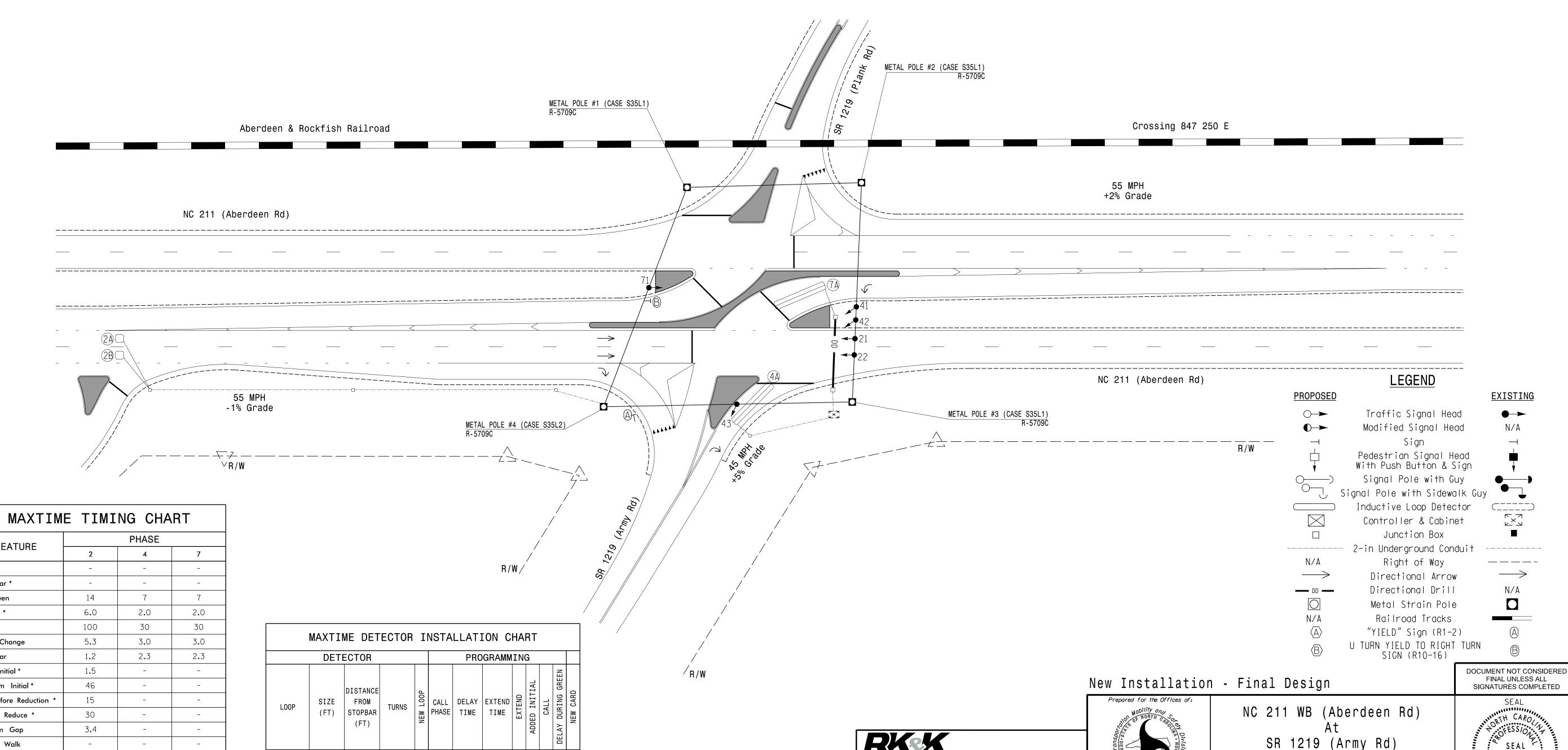
SIGNAL	Ø	Ø		
FACE	Ø 2	Ø 4 + 7	LANI	
21,22	†	R	R	
41,42,43	R		R	
71		-	 	

2 Phase

Fully Actuated (Isolated)

- 1. Refer to "Roadway Standard Drawings NCDOT" dated January 2024 and "Standard
- Specifications" dated January 2024.

 2. Reposition existing signal heads numbered 21 and 22.
- 3. Set all detector units to presence mode. sight distance of vehicles turning red on right.
- 4. The Division Traffic Engineer will determine the hours of use for each phasing plan.



FEATURE Ped Clear * Min Green Passage * Max 1 * Yellow Change Red Clear Added Initial * Maximum Initial * Time Before Reduction Time To Reduce Minimum Gap Advance Walk Non Lock Detector MIN RECALL Vehicle Recall

phase 2 lower than what is shown. Min Green for all other phases should not be

* These values may be field adjusted. Do not adjust Min Green and Extension times for

Disable Delay Time to During Alternate Phasing Operation.

Χ

6X6 | 420 | 6 | X | 2 | -

6X40 | 0 | 2-4-2 | X | 4 | 15.0 | - | X | - | X | - | X

7A | 6X40 | 0 | 2-4-2 | X | 7 | 15.0# | - | X | - | X | - | X

lower than 4 seconds.

Dual Entry

750 N.Greenfield Pkwy, Garner, NC 27529 PREPARED BY: VS Kondapally REVIEWED BY:

Division 8 Hoke County Ashley Heights

August 2024 REVIEWED BY: WP Erickson-Jones

INIT. DATE

8/28/2024

SIG. INVENTORY NO.

056142