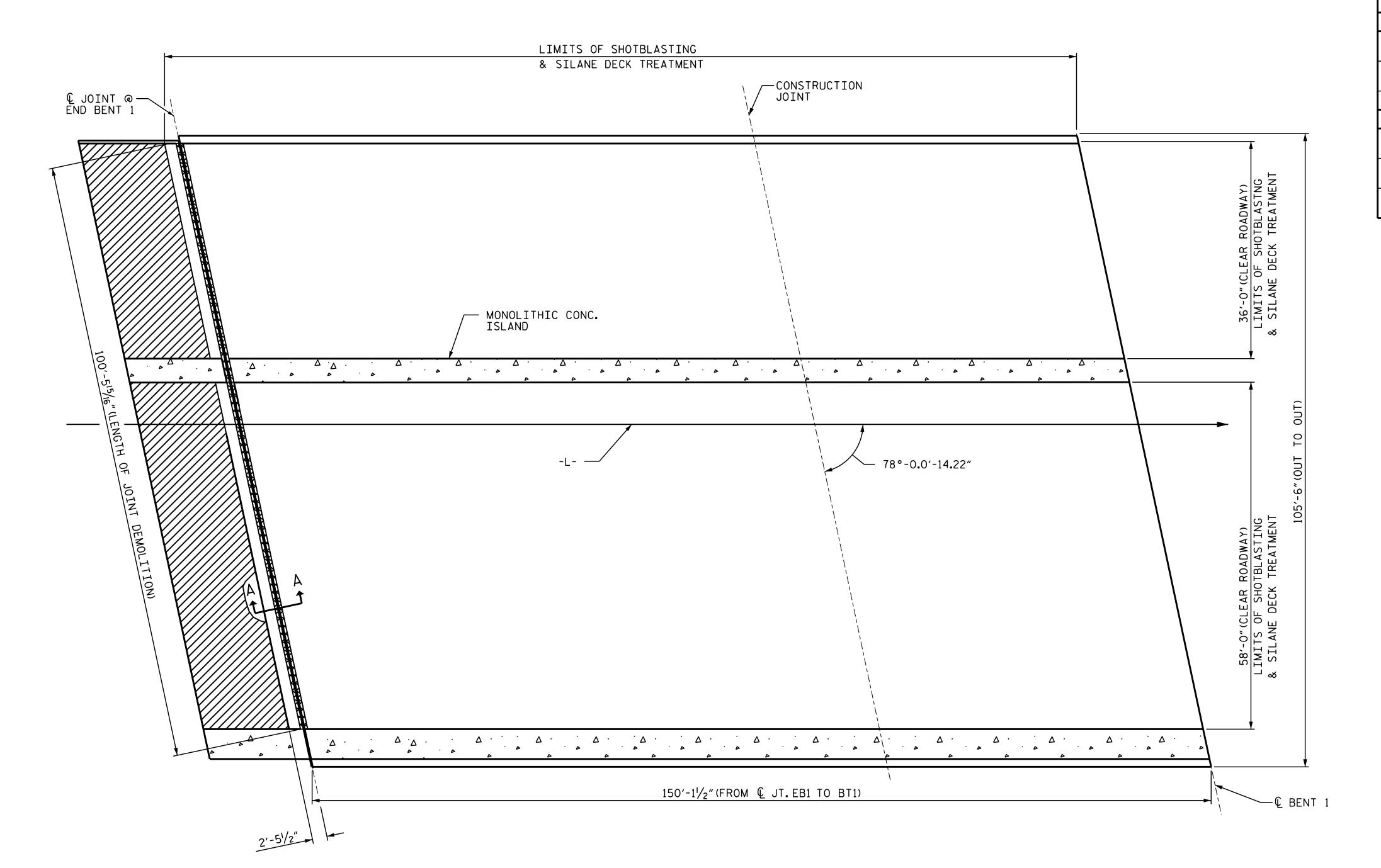
NOTES:

REPAIR LOCATIONS AND ESTIMATE OF QUANTITIES ARE GIVEN WITH THE BEST INFORMATION AVAILABLE. IF ADDITIONAL REPAIRS NOT SHOWN ON THE DRAWINGS ARE DEEMED NECESSARY BY THE ENGINEER, THE ENGINEER WILL NOTE ON THE DRAWINGS THE APPROXIMATE LOCATION AND DESCRIPTION OF THE REPAIRS AND ADJUST THE ACTUAL QUANTITIES ENTERED INTO THE TOTAL BILL OF MATERIALS.



PLAN - SPAN A


FOR SECTION A-A, SEE "JOINT DETAIL" SHEET.

APPROACH SLAB QUANTITIES

	ESTIMATE	ACTUAL
	SQ. YDS.	SQ. YDS.
SHOTBLASTING AT APPROACH SLAB	20.4	
SILANE DECK TREATMENT	20.4	

BRIDGE QUANTITIES


	ESTIMATE	ACTUAL
	AREA SQ.FT.	AREA SQ.FT.
BRIDGE JOINT DEMOLITION	100.5	
	ESTIMATE	ACTUAL
	SQ. YDS.	SQ. YDS.
SHOTBLASTING OF BRIDGE DECK	1562.7	
SILANE DECK TREATMENT	1562.7	



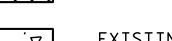
SHOTBLAST BRIDGE DECK
& SILANE DECK TREATMENT



BRIDGE JOINT DEMOLITION




EXISTING ASPHALT WEARING SURFACE TO REMAIN



EXISTING MONOLITHIC CONC.
ISLAND AND SIDEWALK TO REMAIN

PROJECT NO. U-5826

WAKE COUNTY
BRIDGE NO. 910775



DEPARTMENT OF TRANSPORTATION
RALEIGH

SURFACE PREPARATION & SILANE DECK TREATMENT

(SPAN A)

TOTAL SIGNATURES COMPLETED

11/4/2019

REVISIONS

REVISIONS

SHEET NO.

BY:

DATE:

SHEET NO.

SHEET NO.

A

TOTAL
SHEETS
6

04-N0V-2019 10:29

_ DATE : <u>09/2019</u>

_ DATE : <u>09/2019</u>

M. WELDON

W.D.REAMS

DRAWN BY :

CHECKED BY :