

# STATE OF NORTH CAROLINA DEPARTMENT OF TRANSPORTATION

PAT MCCRORY GOVERNOR

ANTHONY J. TATA Secretary

December 3, 2013

MEMORANDUM TO:	James F. Bridges
	Rail Project Development Engineer
	Rail Division
FROM:	Craig Haden
	GeoEnvironmental Project Manager
	GeoEnvironmental Section
	Geotechnical Engineering Unit
TIP NO:	Y-4810K
WBS:	40325
COUNTY:	Cabarrus
DIVISION	10
DESCRIPTION:	Proposed Grade Separation crossing on Universal Street/Rogers Lake

# SUBJECT: GeoEnvironmental Report for Planning

Road in Kannapolis.

The GeoEnvironmental Section has completed the GeoEnvironmental Report for Planning. This report has the following components and is transmitted as:

<u>X</u> Hazardous Materials Report (20) pages

Please contact me if you have any questions concerning this project.

LOCATION: CENTURY CENTER COMPLEX BUILDING B 1020 BIRCH RIDGE DRIVE RALEIGH NC 27610

# **Hazardous Materials Report**

The GeoEnvironmental Section of the Geotechnical Engineering Unit has investigated the above referenced project to identify hazardous material sites for inclusion in the environmental document.

#### HAZARDOUS MATERIALS EVALUATION

#### **Purpose**

This section presents the results of a hazardous material evaluation conducted along the above referenced project. The main purpose of this investigation is to identify properties within the project study area that are or may be contaminated and therefore result in increased project costs and future liability if acquired by the Department. Hazardous material impacts may include, but are not limited to, active and abandoned underground storage tank (UST) sites, hazardous waste sites, regulated landfills and unregulated dumpsites.

#### **Techniques/Methodologies**

The Geographical Information System (GIS) was consulted to identify known sites of concern in relation to the above mentioned project. GeoEnvironmental Section personnel conducted a field reconnaissance along the above mentioned project on November 25, 2013. A search of appropriate environmental agencies' databases and Sanborn Maps was performed to assist in evaluating sites identified during this study.

#### **Findings**

#### **UST Facilities**

Based on our study, fourteen (14) sites may contain petroleum USTs within the project limits.

#### **Hazardous Waste Sites**

No Hazardous Waste Site was identified within the project limits.

#### Landfills

No apparent landfills were identified within the project limits.

#### **Other GeoEnvironmental Concerns**


Three other geoenvironmental concerns were identified within the project limits. Two auto repair shops and one equipment storage lot.

# **Anticipated Impacts**

Fourteen (14) possible UST facilities, two auto repair shops, and one facility used to store tree trimming equipment were identified within the proposed project limits. We anticipate low monetary and scheduling impacts resulting from these sites. (See the following table and appendices for details)

WBS #40325.1.GV2 T.I.P.#: Y-4810K Page 3 of 20

#### **Known and Potential Hazardous Material Sites**



This facility operates as an auto repair shop. It is located on the west side of Todd Avenue approximately 125 feet south of Rogers Lake Road. This facility sits behind the residents at 405 Rogers Lake Road. This facility does not appear on the UST Section Registry. There is no evidence of any UST system and there are no ground water incident's associated with this facility. **This site is anticipated to present low geoenvironmental impacts to the project.** 

Alternative # 1



This facility appears to be an out of business used auto part store/repair shop. It is the former location of Kannapolis Engine Service. It is located in the southwest quadrant of Triece Street and Sexton Street. The age and design of the building suggest it may have operated as a service station at one time. The facility does not appear on the UST Section Registry. There is no evidence of any UST system and there are no ground water incident's associated with this facility. This site is anticipated to present low geoenvironmental impacts to the project.

WBS #40325.1.GV2 T.I.P.#: Y-4810K Page 5 of 20



This facility currently operates as auto tire and repair shop. It is the former location of Reds Oil Company. It is located in the northwest quadrant of S. Main Street and Triece Street. There is one AST located on the south side of the building. According to the UST Section Registry two tanks were removed in 1993. This facility does appear in the ground water incident database by the UST # but there is no ground water incident # associated with this facility. No monitoring wells were noted on site. The ASTs for the former Oil Company were located in the northwestern corner of the property. This site is anticipated to present low geoenvironmental impacts to the project.

4) **Property Name** Gio's Tire & Wheel Warehouse 1402 S. Main Street Kannapolis, NC 28081

> **Facility ID #:** 0-001913 **Incident #:** N/A

**Property Owner:** Harry L. Smith 810 Rogers Lake Road Kannapolis, NC 28081

**UST Owner**: Harry L. Smith 1402 S. Main Street Kannapolis, NC 28081



This facility currently operates as the warehouse for Gio's Tire & Wheel Service. It is the former location of Reds Service Station. It is located on the west side of S. Main Street approximately 170 feet north of Triece Street. The pump island is located approximately 20 feet from the edge of pavement on S. Main St. Two ASTs are located in the northwestern corner of the building. According to the UST Section Registry three tanks were removed in 1989. There is no ground water incident associated with this facility and no monitoring wells were noted on site. This site is anticipated to present low geoenvironmental impacts to the project

# Alternative #1

WBS #40325.1.GV2 T.I.P.#: Y-4810K Page 7 of 20

5) **Property Name** Sales Office (Former Atomic Oil Co) 129 Rogers Lake Road Kannapolis, NC 28081

> Facility ID #: 0-007143 Incident # - UST #: MO-0157

**Property Owner:** Lance & Frances Middleton 1132 Windsor Drive Kannapolis, NC 28081 Alternative #1

**UST Owner:** Atomic Oil Co 103 W. Universal Street (129 Rogers Lake Rd) Kannapolis, NC 28081



The building on this property is currently used as a sales office. The type of business is unknown. It is the former location of Atomic Oil Company. It is located on the south side of Rogers Lake Road approximately 260 feet west of S. Main Street. According to the UST Section Registry two tanks were removed in 1989. The facility does appear in the ground water incident database by the UST # but there is no ground water incident # associated with this facility. No monitoring wells were noted on site. The ASTs for the former Oil Company were located on the southern portion of the property. This site is anticipated to present low geoenvironmental impacts to the project

6) Property Name Hobbs Mixed Martial Arts 1400 S. Main Street.
101 Rogers Lake Rd Kannapolis, NC 28081 Facility ID #: N/A Incident #: N/A Property Owner: Adam Cantero Juan Preciada 6506 S. Kimball Street Hodgkins, Il, 60525 UST Owner: N/A

## Alternative #1



There are two address associated with this parcel. The parcel is located in the south west quadrant of S. Main Street and Rogers Lake Road. The main building operates as Hobbs Martial Arts, the second building appears to be a vacant shop/garage. Neither facility appears on the UST Section Registry. There is no evidence of any UST system and there is no ground water incident associated with this facility. No Monitoring wells were noted on site. This site is anticipated to present low geoenvironmental impacts to the project

WBS #40325.1.GV2 T.I.P.#: Y-4810K Page 9 of 20

Alternative # 1

7) **Property Name** CJ Moss Real Estate 1401 S. Main Street Kannapolis, NC 28081

> **Facility ID #:** 0-007932 **Incident #:** N/A

Property Owner:

Claude J. Moss Trustee Montine M. Moss Trustee 1281 Madison Avenue Kannapolis, NC 28081 **UST Owner:** C.J. Moss Real Estate. Inc. 1401 S. Main Street Kannapolis, NC 28081



This facility currently operates as a Real Estate office. It is located in the south east quadrant of S. Main Street and Rogers Lake Road. According to the UST Section Registry one tank was removed in 1991. There appears to be a UST located near the south east corner of the building. No monitoring wells were noted on site and there is no ground water incident associated with this facility. **This site is anticipated to present low geoenvironmental impacts to the project** 

WBS #40325.1.GV2 T.I.P.#: Y-4810K Page 10 of 20



This facility currently operates as pet grooming salon. It once operated as Childress Used Car .It is located on the east side of S. Main Street approximately 250 feet south of Rogers Lake Road. The facility does not appear on the UST Section Registry. There is no evidence of any UST system and there is no ground water incident associated with this facility. No monitoring wells were noted on site. **This site is anticipated to present low geoenvironmental impacts to the project** 

Alternative #1

**Property Name** Full Detail Car Wash 1416-1414 S. Ridge Avenue Kannapolis, NC 28083

9)

Facility ID #: 0-004162, 0-027579 Incident # - UST #: MO-1427 **Property Owner:** Mrs. W.D. Middleton 1132 Windsor Drive Kannapolis, NC 28081

**UST Owner:** Wilhelimenia J. Middleton 1000 Pols Avenue Kannapolis, NC 28081



This facility currently operates as a full service car wash. It previously operated as a service station and an automatic coin operated car wash. It is located on the west side of S. Ridge Avenue approximately 480 feet south of Rogers Lake Road. There are three pump islands located in front of the former service station and one in ground hydraulic car lift located on the south side of the former service station. According to the UST Section Registry three tanks were closed in 1983, one in 1984 and four in 1989. The facility does appear in the ground water incident database by the UST # but there is no ground water incident # associated with this facility. No Monitoring wells were noted on site. **This site is anticipated to present low geoenvironmental impacts to the project** 

Alternative #1

10) **Property Name** Le Bleu's Towing 1412 S. Ridge Avenue Kannapolis, NC 28083

> Facility ID #: 0-007666 Incident #-UST #: 20355, MO-5762

Property Owner: Troy & Pauline Day PO Box 6 1912 S. Ridge Avenue Kannapolis, NC 28082 UST Owner: Troy Day 1620 Eastwood Drive Kannapolis, NC 28081



This facility currently operates as a storage lot for Le Bleu's Towing. The facility previously operated as Patriot Auto Service and as European Import Classics. It is located on the west side of S. Ridge Avenue approximately 200 feet south of Rogers Lake Road. According to the UST Section Registry three tanks were registered to European Import Classics and were closed in 1991. Ground water incident # 20355 is assigned to this facility. No monitoring wells were noted on site. This site is anticipated to present low geoenvironmental impacts to the project

WBS #40325.1.GV2 T.I.P.#: Y-4810K Page 13 of 20

# 11) **Property Name** A-Team Wireless 1400 S. Ridge Avenue Kannapolis, NC 28083

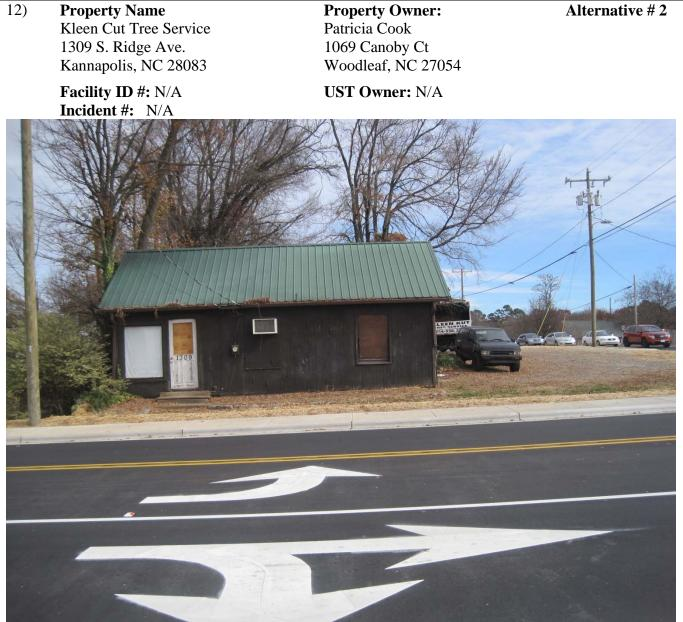
Facility ID #: N/A Incident #: N/A **Property Owner:** John R. Triece Trustee Phillip T. Triece Trustee 827 Evergreen Avenue Kannapolis, NC 28081 **UST Owner:** N/A

## Alternative #1



This facility currently operates as cell phone retail store. It is the former location of Plain or Fancy Catering. It is located in the south west quadrant of S. Ridge Ave. and Rogers Lake Rd. There is no evidence of any UST system but the age and the design of portion of the building that has not been remodeled suggest it could have operated as an old service station. The facility does not appear on the UST Section Registry. There is no ground water incident associated with this facility. No Monitoring wells were noted on site. This site is anticipated to present low geoenvironmental impacts to the project

Alternative # 2



12)

This facility is used by Kleen Cut tree service for equipment storage. It is located in the north east quadrant of S. Ridge Avenue and Rogers Lake Road. The facility does not appear on the UST Section Registry. There is no ground water incident associated with this facility. No Monitoring wells were noted on site. This site is anticipated to present low geoenvironmental impacts to the project

WBS #40325.1.GV2 T.I.P.#: Y-4810K Page 15 of 20

Alternative # 2,3

# 13) **Property Name** Mutt Hut 1311 S. Ridge Avenue Kannapolis, NC 28083

Facility ID #: N/A Incident #: N/A **Property Owner:** Teresa Hamilton 112 Dunsmere Lane Mooresville, NC 28115

UST Owner: N/A



This facility currently operates as a pet grooming salon. It is located on the east side of S. Ridge Avenue approximately 180 north of Rogers Lake Rd. There was one UST identified in the front lawn approximately 15 feet from the edge of pavement. The facility does not appear on the UST Section Registry. There is no ground water incident associated with this facility. No Monitoring wells were noted on site. **This site is anticipated to present low geoenvironmental impacts to the project** 

WBS #40325.1.GV2 T.I.P.#: Y-4810K Page 16 of 20

Alternative # 2,3

14) **Property Name** Former Triece Block Company 1310-1306 S. Ridge Avenue Kannapolis, NC 28083

> Facility ID #: N/A Incident #: N/A

Property Owner: John R. Triece Trustee Phillip T. Triece Trustee 827 Evergreen Avenue Kannapolis, NC 28081 UST Owner: N/A



This vacant lot is the former location of Triece Block Company. It is located in the north west quadrant of S. Ridge Avenue and Rogers Lake Road. The vacant lot was recently used as a construction staging area for the recent upgrade to S. Ridge Avenue and Rogers Lake Road Intersection and rail crossing. The facility does not appear on the UST Section Registry. There is no ground water incident associated with this facility. No monitoring wells were noted on site. **This site is anticipated to present low geoenvironmental impacts to the project** 

Alternative # 2,3

15) **Property Name** Moss & Moore Inc. 1307 S. Main Street Kannapolis, NC 28081

> Facility ID #: 0-019485 Incident# - UST #: MO-1608

**Property Owner:** Carl & Betty Moore 1307 S. Main Street Kannapolis, NC 28081

**UST Owner**: Widenhouse Services Inc. PO Box 10 Concord, NC 28025



This facility currently operates as a Heating & Air conditioning business. It is located on the east side of S. Main Street approximately 350 feet north of Rogers Lake Road. According to the UST Section Registry one tank was closed in 1992. The facility does appear in the ground water incident database by the UST # but there is no ground water incident # associated with this facility. No Monitoring wells were noted on site. This site is anticipated to present low geoenvironmental impacts to the project

WBS #40325.1.GV2 T.I.P.#: Y-4810K Page 18 of 20

Alternative # 3

**Property Name** 16) Vacant Lot S. Main Street (No Address) Kannapolis, NC 28081

> Facility ID #: N/A **Incident #:** N/A

**Property Owner: GFS** Properties LLC C/O James H. Slaughter PO Box 41027 Greensboro, NC 27404 **UST Owner:** N/A



This vacant lot is the former location of a car wash. It is located in the south west quadrant of S. Main Street and Lowrance Avenue. The facility does not appear on the UST Section Registry. There is no evidence of any UST system and there is no ground water incident associated with this facility. No monitoring wells were noted on site. This site is anticipated to present low geoenvironmental impacts to the project

WBS #40325.1.GV2 T.I.P.#: Y-4810K Page 19 of 20

Alternative 3

17) **Property Name** The Shooters Edge 1227 S. Main Street Kannapolis, NC 28081

> Facility ID #: N/A Incident #: N/A

**Property Owner:** Eddie & Connie Durham 1311 Lowrance Avenue Kannapolis, NC 28081

UST Owner: N/A



This facility currently operates as a gun shop. It is located on the east side of S. Main Street approximately 130 feet north of Lowrance Avenue. The facility does not appear on the UST Section Registry. There is no evidence of any UST system and there is no ground water incident associated with this facility. No monitoring wells were noted on site. This site is anticipated to present low geoenvironmental impacts to the project

Please note that discovery of additional sites not recorded by regulatory agencies and not reasonably discernible during the project reconnaissance may occur. The GeoEnvironmental Section should be notified immediately after discovery of such sites so their potential impact(s) may be assessed.

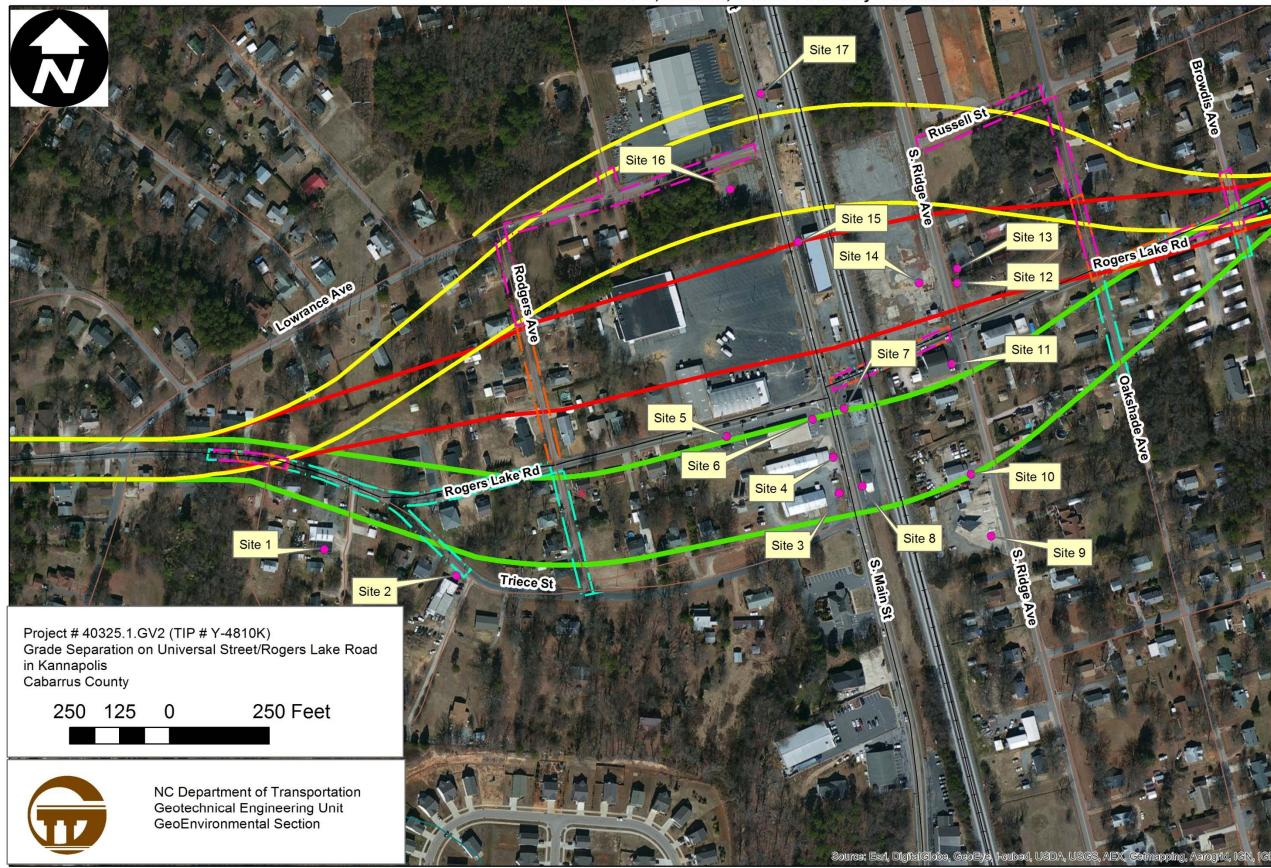
If there are questions regarding the geoenvironmental issues, please contact me, at 919-707-6871.

Craig Haden GeoEnvironmental Project Manager GeoEnvironmental Section Geotechnical Engineering Unit

cc:

John Pilipchuk, LG, PE, State Geotechnical Engineer David Chang, Ph.D, PE, State Hydraulics Engineer Charles Brown, PE, PLS, State Locations and Surveys Engineer Tom Koch, PE, Assistant State Structures Engineer Jay Bennett, PE, State Roadway Design Engineer Brian Skeens, PE, Area Roadway Construction Engineer Larry Carpenter, Jr, PE, Area Bridge Construction Engineer Kenneth Hill, Division Right of Way Agent Eric Williams, PE, Geotechnical Regional Manager Clint Little, LG, Regional Geological Engineer Dennis Li, Ph. D, LG, Production Support Supervisor File

Appendix A Location of USTs, Landfills, & Other Potentially Contaminated Site



# Legend

• Environmental Sites

# Alternative 3

### Name

Prop ROW

- - Road Closure

# Alternative 2 Name

- Proposed ROW
- - Road Closure

# Alternative 1

# Name

Proposed ROW

- Road Closure