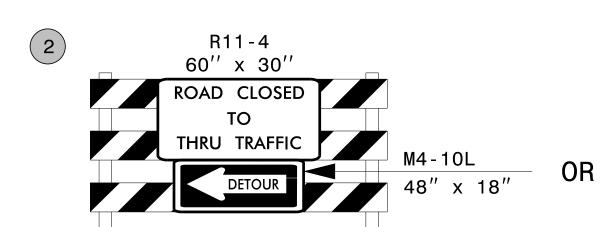
PROJ. REFERENCE NO. SHEET NO. TMP-2D4A I-5987B

PLANS PREPARED FOR THE NCDOT BY

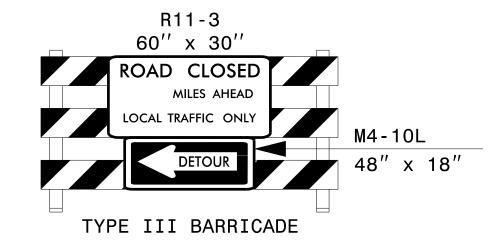
MOTT MACDONALD I & E, LLC 1101 HAYNES STREET, SUITE 101 RALEIGH, NC 27604 NC LICENSE NO. F-0669

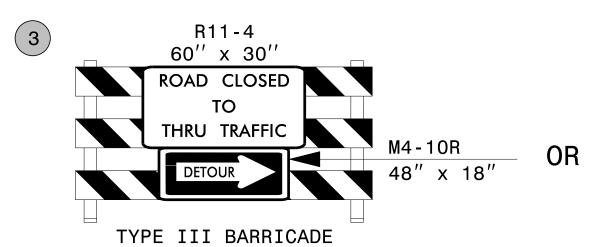
R11-2 48" x 30" ROAD

TYPE III BARRICADE(S)

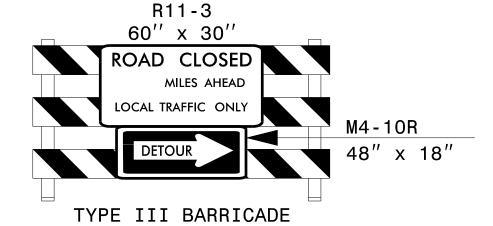


TYPE III BARRICADE NOTE: USE "ROAD CLOSED TO THRU TRAFFIC" WHERE DISTANCE TO CLOSURE IS 1 MILE OR LESS





NOTE: USE "ROAD CLOSED TO THRU TRAFFIC" WHERE DISTANCE TO CLOSURE IS 1 MILE OR LESS



SUMMARY OF DRAINAGE SITES ON -SR4-



**CLOSED** 

500 FT

ROAD

**CLOSED** 

**CLOSED** 

**AHEAD** 

ROAD

**CLOSED** 

**AHEAD** 

NEXT RIGHT

B

C

D

W20-3

48" X 48"

W20-3

48'' X 48''

W20-3

48'' X 48''

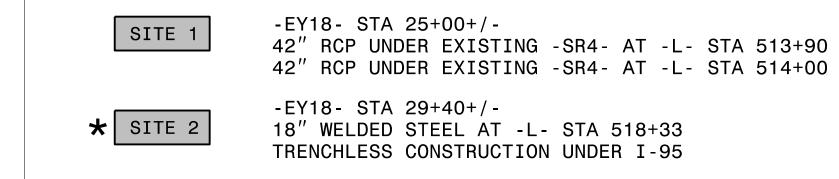
W20-3

48'' X 48''

SP-4R

42" X 12"





-EY18- STA 47+80+/-SITE 6 30" RCP UNDER EXISTING -SR4- AT -L- STA 536+75 -EY18- STA 47+80+/-★ SITE 7 24" WELDED STEEL AT -L- STA 536+75 TRENCHLESS CONSTRUCTION UNDER I-95 -EY18- STA 54+75+/-SITE 8 30" RCP UNDER EXISTING -SR4- AT -L- STA 543+55


★ SITE 3 -EY18- STA 33+10+/-24" WELDED STEEL AT -L- STA 522+00 TRENCHLESS CONSTRUCTION UNDER I-95 -EY18- STA 40+75+/-SITE 4 48" RCP UNDER EXISTING -SR4- AT -L- STA 529+40

-EY18- STA 54+75+/-★ SITE 9 36" WELDED STEEL AT -L- STA 543+55 TRENCHLESS CONSTRUCTION UNDER I-95

-EY18- STA 40+85+/-★ SITE 5 54" WELDED STEEL AT -L- STA 529+93 TRENCHLESS CONSTRUCTION 54" WELDED STEEL AT -L- STA 530+00 TRENCHLESS CONSTRUCTION UNDER I-95

★ NOTE: COORDINATE WITH ENGINEER TRENCHLESS CONSTRUCTION SITE REQUIREMENTS AND CLOSE SITE AS DIRECTED BY ENGINEER

SEE SHEET TMP-2D4 FOR DETOUR



**DETOUR** - SR4 -DRAINAGE INSTALLATION TEMPORARY TRAFFIC CONTROL DEVICES

SECTION 1

**NEXT LEFT** 

42" X 12"

21" X 15" SP-001 48" X 24"

SP-001

24" X 12"

48" X 24"

24" X 12"

GREAT MARSH

DETOUR

**GREAT MARSH** 

CHURCH RD

GREAT MARSH SP-001 48" X 24" CHURCH RD 24" X 12"

21" X 15"

M4-8 A

48" RCP UNDER EXISTING -SR4- AT -L- STA 529+49