

STATE OF NORTH CAROLINA DEPARTMENT OF TRANSPORTATION

ROY COOPER GOVERNOR J. ERIC BOYETTE Secretary

July 12, 2022

Addendum No. 1

RE: Contract # C204728 WBS # 47533.3.3 STATE FUNDED Robeson County (I-5987B) I-95 FROM SOUTH OF NC-20 TO SOUTH OF PROPOSED I-295.

July 19, 2022 Letting

To Whom It May Concern:

Reference is made to the plans and proposal form furnished to you on this project.

The following revisions have been made to the Traffic Management plans.

Sheet No.	Revision
TMP-3P	Step 1.A.5 revised to Step 1.A.4.

Please void the above listed Sheet in your plans and staple the revised Sheet thereto.

The following revisions have been made to the Signing plans.

Sheet No.	Revision
SIGN-29 thru SIGN-44	Added Trailblazer Signs.
(New)	

Please add the above listed Sheets in your plans. Staple New Sheets SIGN-29 thru SIGN-44 after SIGN-28 in your plans.

The following revisions have been made to the Structures plans.

Sheet No.	Revision
S4-29	Bridge Approach Slabs Detail sheet added.
(New)	

Please add the above listed Sheet in your plans.

Telephone: (919) 707-6900 Fax: (919) 250-4127 Customer Service: 1-877-368-4968 *Location:* 1020 BIRCH RIDGE DR. RALEIGH, NC 27610

Website: www.ncdot.gov

Staple New Sheet S4-29 after Sheet S4-28 in your plans.

Page No.	Revisions
Proposal Cover	Note added that reads "Includes Addendum No. 1 Dated 7-12-2022"
Table of Contents	Page numbers updated.
G-1	Project Special Provision entitled INTERESTED PARTIES LIST was revised. 102-3 PROPOSALS AND INTERESTED PARTIES LIST section revised.
G-9	Project Special Provision entitled SPECIALTY ITEMS was revised to show new items.
G-51	New Project Special Provision entitled AWARD OF CONTRACT was added.
LT-11	Unit Project Special Provision entitled LIGHTING revised. "ELECTRICAL SERVICE" provision was added.
EC-35	Unit Project Special Provision entitled EROSION CONTROL revised. "LITTER REMOVAL (MOWING AREAS ONLY)" provision was added.
EC-36 thru EC-37 (New)	Unit Project Special Provision entitled EROSION CONTROL revised. "LITTER REMOVAL (MOWING AREAS ONLY)" provision was added. "TACK FOR MULCH FOR EROSION CONTROL" provision was added.

The following revisions have been made to the proposal:

Please void the above listed existing Pages in your proposal and staple the revised Pages thereto.

Staple New Pages EC-36 thru EC-37 after new EC-35 in your proposal.

On the item sheets the following pay item revisions have been made:

<u>Item</u>	Description	<u>Old Quantity</u>	New Quantity
0034-0345000000-Е- 310	24" SIDE DRAIN PIPE	328 LF	380 LF
0037-0348000000-Е- 310	24" SIDE DRAIN PIPE ELBOWS	52 EA	DELETED
0087-1121000000-Е - 520	AGGREGATE BASE COURSE	10,600 TONS	1,200 TONS
0161-4048000000-Е- 902	REINFORCED CONCRETE SIGN FOUNDATIONS	12 CY	13 CY
0164-406000000-Е- 903	SUPPORTS, BREAKAWAY STEEL BEAM	14,328 LB	14,779 LB

0165-4072000000-Е- 903	SUPPORTS, 3-LB STEEL U-CHANNEL	2,130 LF	2,354 LF
0187-4110000000-N- 904	SIGN ERECTION, TYPE A (GROUND MOUNTED)	10 EA	11 EA
0369-7980000000-N- SP	PCMS (IM)	3 EA	15 EA
0370-7980000000-N- SP	PORTABLE CCTV CAMERA ASSEMBLY	2 EA	7 EA
0453-4025000000-Е- 901	CONTRACTOR FURNISHED, TYPE A SIGN	NEW ITEM	67.5 SF
0454-4025000000-Е- 901	CONTRACTOR FURNISHED, TYPE D SIGN	NEW ITEM	19 SF
0455-4025000000-Е- 901	CONTRACTOR FURNISHED, TYPE F SIGN	NEW ITEM	87.5 SF
0456-4110000000-N- 904	SIGN ERECTION, TYPE F (GROUND MOUNTED)	NEW ITEM	10 EA
0457-4116100000-N- 904	SIGN ERECTION, RELOCATE TYPE F (GROUND MOUNTED)	NEW ITEM	6 EA
0458-4192000000-N- 907	DISPOSAL OF SUPPORT, U-CHANNEL	NEW ITEM	6 EA
0459-6114800000-N- SP	MANUAL LITTER REMOVAL	NEW ITEM	165 MHR
0460-6114900000-Е- SP	LITTER DISPOSAL	NEW ITEM	15 TONS

The Contractor's bid must include these pay item revisions.

The electronic bidding file has been updated to reflect these revisions. Please download the Addendum File and follow the instructions for applying the addendum. Bid Express will not accept your bid unless the addendum has been applied.

The contract will be prepared accordingly.

Sincerely,

DocuSigned by: Konald Elton Davenport, Jr. —F81B6038A47A442...

Ronald E. Davenport, Jr., PE State Contract Officer

RED/cms Attachments cc: Mr. Lamar Sylvester, PE Mr. H. L. "Drew" Cox, PE Ms. Lori Strickland Mr. Boyd Tharrington, PE Mr. Jon Weathersbee, PE Mr. Ken Kennedy, PE Project File (2)

Mr. Forrest Dungan, PE Ms. Jaci Kincaid Mr. Kyle Kempf Mr. Mike Gwyn Ms. Penny Higgins

STATE OF NORTH CAROLINA DEPARTMENT OF TRANSPORTATION RALEIGH, N.C.

PROPOSAL

INCLUDES ADDENDUM No. 1 DATED 07-12-2022

DATE AND TIME OF BID OPENING: Jul 19, 2022 AT 02:00 PM

CONTRACT ID C204728

WBS 47533.3.3

FEDERAL-AID NO.	STATE FUNDED
COUNTY	ROBESON
T.I.P NO.	I-5987B
MILES	7.956
ROUTE NO.	I-95
LOCATION	I-95 FROM SOUTH OF NC-20 TO SOUTH OF PROPOSED I-295.

TYPE OF WORK GRADING, DRAINAGE, PAVING, RETAINING WALLS, AND STRUCTURES.

NOTICE:

ALL BIDDERS SHALL COMPLY WITH ALL APPLICABLE LAWS REGULATING THE PRACTICE OF GENERAL CONTRACTING AS CONTAINED IN CHAPTER 87 OF THE GENERAL STATUTES OF NORTH CAROLINA WHICH REQUIRES THE BIDDER TO BE LICENSED BY THE N.C. LICENSING BOARD FOR CONTRACTORS WHEN BIDDING ON ANY NON-FEDERAL AID PROJECT WHERE THE BID IS \$30,000 OR MORE, EXCEPT FOR CERTAIN SPECIALTY WORK AS DETERMINED BY THE LICENSING BOARD. BIDDERS SHALL ALSO COMPLY WITH ALL OTHER APPLICABLE LAWS REGULATING THE PRACTICES OF ELECTRICAL, PLUMBING, HEATING AND AIR CONDITIONING AND REFRIGERATION CONTRACTING AS CONTAINED IN CHAPTER 87 OF THE GENERAL STATUTES OF NORTH CAROLINA. NOTWITHSTANDING THESE LIMITATIONS ON BIDDING, THE BIDDER WHO IS AWARDED ANY FEDERAL - AID FUNDED PROJECT SHALL COMPLY WITH CHAPTER 87 OF THE GENERAL STATUTES OF NORTH CAROLINA FOR LICENSING REQUIREMENTS WITHIN 60 CALENDAR DAYS OF BID OPENING.

BIDS WILL BE RECEIVED AS SHOWN BELOW:

THIS IS A ROADWAY & STRUCTURE PROPOSAL

5% BID BOND OR BID DEPOSIT REQUIRED

TABLE OF CONTENTS

COVER SHEET PROPOSAL SHEET

PROJECT SPECIAL PROVISIONS

INTERESTED PARTIES LIST:
CONTRACT TIME AND LIQUIDATED DAMAGES:
CUNTRACT TIME AND LIQUIDATED DAMAGES:
INTERMEDIATE CONTRACT TIME NUMBER 1, BONUS CLAUSE AND LIQUIDATED
DAMAGES:
INTERMEDIATE CONTRACT TIME NUMBER 2 AND LIQUIDATED DAMAGES:
INTERMEDIATE CONTRACT TIME NUMBER 3 AND LIQUIDATED DAMAGES:
INTERMEDIATE CONTRACT TIME NUMBER 4 AND LIQUIDATED DAMAGES:
INTERMEDIATE CONTRACT TIME NUMBER 5 AND LIQUIDATED DAMAGES:
INTERMEDIATE CONTRACT TIME NUMBER 6 AND LIQUIDATED DAMAGES: G-5
INTERMEDIATE CONTRACT TIME NUMBER 7 AND LIQUIDATED DAMAGES: G-5
INTERMEDIATE CONTRACT TIME NUMBER 8 AND LIQUIDATED DAMAGES: G-5
INTERMEDIATE CONTRACT TIME NUMBER 9 AND LIQUIDATED DAMAGES: G-6
INTERMEDIATE CONTRACT TIME NUMBER 10 AND LIQUIDATED DAMAGES: G-6
INTERMEDIATE CONTRACT TIME NUMBER 11 AND LIQUIDATED DAMAGES: G-6
PERMANENT VEGETATION ESTABLISHMENT:
CONSTRUCTION MORATORIUM:
DELAY IN RIGHT OF ENTRY:
MAJOR CONTRACT ITEMS:
SPECIALTY ITEMS:
FUEL PRICE ADJUSTMENT:
STEEL PRICE ADJUSTMENT:
PAYOUT SCHEDULE:
SCHEDULE OF ESTIMATED COMPLETION PROGRESS:
MINORITY BUSINESS ENTERPRISE AND WOMEN BUSINESS ENTERPRISE:
CONTRACTOR'S LICENSE REQUIREMENTS:
RESTRICTIONS ON ITS EQUIPMENT AND SERVICES:
USE OF UNMANNED AIRCRAFT SYSTEM (UAS):
EQUIPMENT IDLING GUIDELINES:
SUBSURFACE INFORMATION:
PORTABLE CONCRETE BARRIER - (Partial Payments for Materials):
REMOVABLE PAVEMENT MARKINGS - (Partial Payments for Materials):
MAINTENANCE OF THE PROJECT:
COOPERATION BETWEEN CONTRACTORS:
ELECTRONIC BIDDING:
AWARD LIMITS:
BID DOCUMENTATION:
TWELVE MONTH GUARANTEE:
OUTSOURCING OUTSIDE THE USA:
EROSION AND SEDIMENT CONTROL/STORMWATER CERTIFICATION:
PROCEDURE FOR MONITORING BORROW PIT DISCHARGE:
AWARD OF CONTRACT:

OADWAYR-1

STANDARD SPECIAL PROVISIONS

AVAILABILITY FUNDS - TERMINATION OF CONTRACTS	SSP-1
NCDOT GENERAL SEED SPECIFICATION FOR SEED QUALITY	SSP-2
ERRATA	SSP-5
PLANT AND PEST QUARANTINES	SSP-7
MINIMUM WAGES	SSP-8
TITLE VI AND NONDISCRIMINATION	SSP-9
ON-THE-JOB TRAINING	SSP-17

UNIT PROJECT SPECIAL PROVISIONS

GEOTECHNICAL	GT-0.1
GEOENVIRONMENTAL	
PAVEMENT MARKINGS	
TRAFFIC CONTROL	
LIGHTING	
UTILITY CONSTRUCTION	UC-1
UTILITY BY OTHERS	UBO-1
EROSION CONTROL	EC-1
TRAFFIC SIGNALS	
ITS	ITS-1
STRUCTURE / CULVERTS	ST-1
PERMITS	P-1

PROPOSAL ITEM SHEET

ITEM SHEET(S) (TAN SHEETS)

PROJECT SPECIAL PROVISIONS

GENERAL

INTERESTED PARTIES LIST:

(6-21-22)(Rev. 7-19-22)

102

SP1 G02

Revise the 2018 Standard Specifications as follows:

Page 1-12, Article 102-3 PROPOSALS AND PLAN HOLDER LISTS, lines 45-49, delete and replace with the following:

102-3 PROPOSALS AND INTERESTED PARTIES LIST

On Department projects advertised, the prospective bidder shall sign up on the *Interested Parties List* no later than one business day prior to the Letting day of that project, for which he intends to submit a bid. There is no cost for signing up on the *Interested Parties List* that can be found on the Department's website at connect.ncdot.gov/letting.

Page 1-12, Article 102-3 PROPOSALS AND PLAN HOLDER LISTS, lines 1-3, delete and replace the first sentence of the second paragraph with the following:

The proposal will state the location of the contemplated construction and show a schedule of contract items with the approximate quantity of each of these items for which bid prices are invited.

Page 1-14, Article 102-8 PREPARATION AND SUBMISSION OF BIDS, lines 30-31, delete and replace the first paragraph with the following:

Prior to submitting a bid on a project, the bidder shall sign up on the *Interested Parties List* in conformance with Article 102-3. The bidder shall submit a unit or lump sum price for every item in the proposal other than items that are authorized alternates to those items for which a bid price has been submitted.

CONTRACT TIME AND LIQUIDATED DAMAGES:

(8-15-00) (Rev. 12-18-07)

The date of availability for this contract is **August 29, 2022**, except that work in jurisdictional waters and wetlands shall not begin until a meeting between the DOT, Regulatory Agencies, and the Contractor is held as stipulated in the permits contained elsewhere in this proposal. This delay in availability has been considered in determining the contract time for this project.

The completion date for this contract is May 14, 2027.

Except where otherwise provided by the contract, observation periods required by the contract will not be a part of the work to be completed by the completion date and/or intermediate contract times stated in the contract. The acceptable completion of the observation periods that extend beyond the final completion date shall be a part of the work covered by the performance and payment bonds.

108

SP1 G07 A

SPECIALTY ITEMS:

(7-1-95)(Rev. 7-20-21)

108-6

SP1 G37

Items listed below will be the specialty items for this contract (see Article 108-6 of the 2018 Standard Specifications).

Line #	Description
145-153	Guardrail
154-156	Fencing
161-192, 453-458	Signing
221-228, 236-237, 244-245	Long-Life Pavement Markings
229	Removable Tape
246-247	Permanent Pavement Markers
248-272, 274	Lighting
275-298	Utility Construction
299-339, 459-460	Erosion Control
340-373	Signals/ITS System
411, 413-415	Drilled Piers

<u>FUEL PRICE ADJUSTMENT:</u> (11-15-05) (Rev. 7-20-21)

109-8

SP1 G43

Revise the 2018 Standard Specifications as follows:

Page 1-87, Article 109-8, Fuel Price Adjustments, add the following:

The base index price for DIESEL #2 FUEL is \$ 4.1485 per gallon. Where any of the following are included as pay items in the contract, they will be eligible for fuel price adjustment.

The pay items and the fuel factor used in calculating adjustments to be made will be as follows:

Description	Units	Fuel Usage Factor Diesel
Unclassified Excavation	Gal/CY	0.29
Borrow Excavation	Gal/CY	0.29
Class IV Subgrade Stabilization	Gal/Ton	0.55
Aggregate Base Course	Gal/Ton	0.55
Sub-Ballast	Gal/Ton	0.55
Asphalt Concrete Base Course, Type	Gal/Ton	0.90 or 2.90
Asphalt Concrete Intermediate Course, Type	Gal/Ton	0.90 or 2.90
Asphalt Concrete Surface Course, Type	Gal/Ton	0.90 or 2.90
Open-Graded Asphalt Friction Course	Gal/Ton	0.90 or 2.90
Permeable Asphalt Drainage Course, Type	Gal/Ton	0.90 or 2.90
Sand Asphalt Surface Course, Type	Gal/Ton	0.90 or 2.90
Aggregate for Cement Treated Base Course	Gal/Ton	0.55
Portland Cement for Cement Treated Base Course	Gal/Ton	0.55
Portland Cement Concrete Pavement	Gal/SY	0.245
Concrete Shoulders Adjacent to Pavement	Gal/SY	0.245

wetland surfaces from suspended clay particles, occurring after evaporation or infiltration, does not constitute sedimentation. No activities shall occur in wetlands that adversely affect the functioning of a wetland. Visible sedimentation will be considered an indication of possible adverse impacts on wetland use.

The Engineer will perform independent turbidity tests on a random basis. These results will be maintained in a log within the project records. Records will include, at a minimum, turbidity test results, time, date and name of sampler. Should the Department's test results exceed those of the Contractor's test results, an immediate test shall be performed jointly with the results superseding the previous test results of both the Department and the Contractor.

The Contractor shall use the NCDOT Turbidity Reduction Options for Borrow Pits Matrix, available at <u>https://connect.ncdot.gov/resources/roadside/FieldOperationsDocuments/</u><u>TurbidityReductionOptionSheet.pdf</u> to plan, design, construct, and maintain BMPs to address water quality standards. Tier I Methods include stilling basins which are standard compensatory BMPs. Other Tier I methods are noncompensatory and shall be used when needed to meet the stream turbidity standards. Tier II Methods are also noncompensatory and are options that may be needed for protection of rare or unique resources or where special environmental conditions exist at the site which have led to additional requirements being placed in the DWQ's 401 Certifications and approval letters, Isolated Wetland Permits, Riparian Buffer Authorization or a DOT Reclamation Plan's Environmental Assessment for the specific site. Should the Contractor exhaust all Tier I Methods on a site exclusive of rare or unique resources or special environmental conditions, Tier II Methods may be required by regulators on a case by case basis per supplemental agreement.

The Contractor may use cation exchange capacity (CEC) values from proposed site borings to plan and develop the bid for the project. CEC values exceeding 15 milliequivalents per 100 grams of soil may indicate a high potential for turbidity and should be avoided when dewatering into surface water is proposed.

No additional compensation for monitoring borrow pit discharge will be paid.

AWARD OF CONTRACT:

Revise the 2018 Standard Specifications as follows:

Page 1-23, Subarticle 103-4 (A) General, first paragraph, replace the 3rd and 4th sentences with the following:

Where award is to be made, the notice of award will be issued within 60 days after the opening of bids or upon issuance of any necessary debt instrument, whichever is later, but not to exceed 120 days; except with the consent of the lowest responsible bidder the decision to award the contract to such bidder may be delayed for as long a time as may be agreed upon by the Department and such bidder. In the absence of such agreement, the lowest responsible bidder may withdraw his bid at the expiration of 120 days without penalty if no notice of award has been issued.

Payment will be made under:

Remove Single Arm Fiberglass Light Pole - DisposeEach

5.00 ELECTRICAL SERVICE

Replace the first paragraph of Article 1400-9 of the 2018 Standard Specifications with the following:

Coordinate electrical power requirements shown on the plans with the local utility. Affirmation from the local utility that the utility will provide electrical power of the proper voltage, phase, frequency and ampacity required to complete the project as shown in plans must be presented in writing to the Engineer prior to the Contractor procuring and making payment for any lighting equipment affected by electrical power.

Upon affirmation from the local utility that the operating voltage and phase shown on the plans will be provided, the Contractor shall make application and pay all deposits and other costs to provide the required electrical service. The Contractor will be reimbursed for the actual verified cost of any utility company charges.

In the event that the local utility cannot provide electrical power of the voltage and phase shown on the plans, the Department will redesign the lighting system(s) using the available voltage and phase, and issue revised lighting plans. Where affirmation from the local utility is not provided to the Engineer prior to the Contractor procuring and paying for lighting equipment, no reimbursement or compensation will be provided for modifications or any additional lighting equipment required to complete the work shown in the revised lighting plans.



DocuSigned by: Roger C. Eluceman A47FB0E0B26E420.

05/31/2022

DOCUMENT NOT CONSIDERED FINAL UNLESS ALL SIGNATURES COMPLETED

Maintenance of the device, cleanout and disposal of accumulated sediments shall be paid for by *Fabric Insert Inlet Protection Device Cleanout*.

Payment will be made under:

Pay Item	Pay Unit
Fabric Insert Inlet Protection Device	Each
Fabric Insert Inlet Protection Device Cleanout	Each

LITTER REMOVAL (MOWING AREAS ONLY):

(07-19-22)

Description

This work consists of the pickup, removal, and disposal of litter from roadsides within the construction project prior to mowing operations.

Construction Methods

Provide labor, equipment and materials necessary for the pickup and removal of litter from nonconstruction sources and the disposal of same into state approved landfills. The Contractor shall abide by all ordinances, laws and regulations regarding disposal of litter and recycling of eligible materials. Wastes generated from construction activities shall be managed as provided elsewhere in the contract. Litter items may consist of any item not considered normal to the right-of-way, including but not limited to, varied sizes of bottles, cans, paper, tires, tire pieces, lumber, vehicle parts, building supplies, metals, household furnishings, cardboard, plastics, ladders, brush and other items not considered normal to the right of way. Litter removal shall be performed in designated areas within five days prior to any mowing operations and as directed. Designated areas shall include vegetated medians and shoulders within the project limits including all interchange ramps and other areas to be mown. Designated areas may be omitted for litter removal by the Engineer due to safety concerns.

The Contractor shall provide adequate personnel and materials to collect and remove litter. The Contractor shall be responsible for locating and utilizing approved local landfills and recycling facilities. Refer to Section 105-27 of the *Standard Specifications* for potential hazardous materials. All collected litter shall be containerized immediately and kept off the traveled portions of the roadway, shoulders, and rights-of-way (including paved shoulders). All collected litter that is small enough to be placed in a bag shall be bagged immediately. All collected litter that is too large for a bag shall be placed into a vehicle. Extended storage or stockpiling of collected litter and recyclables will not be permitted.

The Contractor's personnel shall dispose of any litter in a landfill approved by North Carolina Division of Waste Management. The Contractor will not be allowed to use NCDOT accounts at the landfills/recycling centers nor be allowed to dispose of the litter in NCDOT trash containers on any NCDOT property.

The Contractor shall report online the number of bags of litter and any recycling on the NCDOT Litter Management Website on the date of the pickup at the following website:

https://apps.ncdot.gov/LM

An access code ('Pickup Key') for the online reporting portal may be obtained via emailing the Roadside Environmental Unit Litter Management Section at <u>ncdot.clr@ncdot.gov</u>. The Contractor shall request access to the litter removal reporting website prior to starting initial litter collection operations.

Measurement and Payment

The quantity of litter removal to be performed will be affected by the actual conditions that occur during construction of the project. The quantity of litter removal may be increased, decreased, or eliminated entirely as directed. Such variations in quantity will not be considered as alterations in the details of construction or a change in the character of the work.

Manual Litter Removal will be measured and paid as the actual number of man hours each worker spends picking up litter. Such price and payment will be full compensation for all litter removal work covered by *Litter Removal*, including, but not limited to, furnishing all materials, labor, equipment, transport, reporting, and incidentals necessary to accomplish the work.

Litter Disposal will be measured and paid for by the actual number of tons of litter collected and properly disposed of at a state approved landfill. Such price and payment will be full compensation for all fees, labor, transport, and incidentals necessary to dispose of collected litter associated with *Litter Removal*.

All traffic control necessary to provide a safe work area for *Litter Removal* shall be paid for as specified elsewhere in the contract.

Payment will be made under:

Pay Item	
Manual Litter Removal	
Litter Disposal	

Pay Unit MHR TON

TACK FOR MULCH FOR EROSION CONTOL: (07-19-22)

Description

This work consists of supplying and installing of an approved material for binding mulch for erosion control in accordance with Section 1060-5, Section 1615 and Section 1660 of the *Standard Specifications*. This provision defines acceptable materials and rates for tacking material for holding mulch in place.

Materials

(a) Emulsified Asphalt

Asphalt emulsion tack shall conform to the requirements of AASHTO M 140, Specification for Emulsified Asphalt. The emulsified asphalt may be rapid setting, medium setting, or slow setting. Apply emulsified asphalt tackifier at a rate of 0.10 gallons per square yard (approximately 484 gallons per acre).

(b) Cellulose Hydromulch

Cellulose hydromulch products shall be non-toxic, weed-free, prepackaged cellulose fiber (pulp) material containing no more than 3% ash or other inert materials. Cellulose hydromulches may contain dyes or binders specifically formulated to enhance the adhesive qualities of the hydromulch. Apply cellulose hydromulches at a rate of 1000 pounds (dry weight) per acre.

Wood fiber or wood fiber blend hydromulches may be substituted for cellulose hydromulch at the same application rate.

(c) Other tackifiers

Other approved materials, specifically designed and manufactured for application as a straw mulch tacking agent, may be used at the manufacturer's recommended rate.

Construction Methods

Apply the Tack for Mulch for Erosion Control uniformly across straw mulch per Section 1615 and Section 1660 of the *Standard Specifications*.

Payment

Tack for Mulch for Erosion Control is incidental to the application of *Temporary Mulching*, Section 1615-4, and *Seeding and Mulching*, Section 1660-8, and no additional payment will be made.

		SECTION 1L- STA 465+00 TO STA
	4.	USING RSD 1101.02, SHEET 4 OF 14 AS NEEDED ON THE INSID THE FOLLOWING: * TEMPORARY PCB FROM STA 495+00+/- TO STA 553+65+/- AS * TEMPORARY ANCHORED PCB WITH GLARE SCREENS: - FROM STA 595+00+/- TO STA 600+30+/- AS SHOWN ON TMP - FROM STA 633+00+/- TO STA 638+07+/- AS SHOWN ON TM * TEMPORARY PCB WITH GLARE SCREENS FROM STA 638+07+/- TO TMP-76
		USING RSD 1101.02, SHEET 4 OF 14 AS NEEDED, PLACE TEMPO -L- FROM STA 646+50+/- TO STA 650+00+/- AT APPROACH TO
Β.	1.	USING RSD 1101.02, SHEET 4 OF 14 AS NEEDED, RESET TEMPO INSIDE SHOULDER OF SB -L- THE PHASE II TRAFFIC PATTERN PATTERN FOR SB -L- FROM 628+17+/- TO STA 641+50+/- AS S REMOVE TEMPORARY PCB FROM STA 641+50+/- TO STA 650+00+/
	2.	USING RSD 1101.02, SHEET 4 AND 10 OF 14 AS NEEDED, PLAC SB -L- FROM 627+34+/- TO STA 650+00+/- AS SHOWN ON TMP- ON SB -L- TO NEW TRAFFIC PATTERN (IN COORDINATION WITH
	3.	USING RSD 1101.02, SHEET 4 AND 14 AS NEEDED, PLACE TEMP SB -L- AS SHOWN ON TMP-76 AND TMP-77
C.	1.	 BEHIND BARRIER PLACE THE FOLLOWING: * TEMPORARY BARRIER ON OUTSIDE SHOULDER OF SB -L- FROM ON TMP-65 * TEMPORARY ANCHORED PCB ON INSIDE SHOULDER OF SB -L- PLSTA 537+00+/- TO STA 567+50+/- AS SHOWN ON TMP-67 THRE * TEMPORARY PCB ON THE OUTSIDE SHOULDER OF SB -L- FROM SHOWN ON TMP-70 * TEMPORARY PAVEMENT MARKINGS ON SB -L- FROM STA 537+00-TMP-67 THRU TMP-70
	2.	USING RSD 1101.02, SHEET 4 OF 14 AS NEEDED, REMOVE TEMP OF SB -L- OF THE PHASE II PATTERN FROM STA 495+00+/- TO
	3.	USING RSD 1101.02, SHEET 4 OF 14 AS NEEDED, PERFORM THE
		a. REMOVE TEMPORARY PCB ON THE OUTSIDE SHOULDER OF SB - AND PLACE A CRASH CUSHION/TMA AT 569+00+/-
		<pre>b. SHIFT TEMPORARY PCB ON THE OUTSIDE SHOULDER OF THE P STA 577+00+/- TO STA 581+00+/- TO THE OUTSIDE SHOULD</pre>
		<pre>c. PLACE TEMPORARY PAVEMENT MARKINGS ON SB -L AT THE FO * FROM STA 495+00+/- TO STA 537+00+/- AS SHOWN ON TM * FROM STA 572+00+/- TO STA 585+42+/- AS SHOWN ON TM</pre>
		SHIFT SB -L- TO NEW TEMPORARY TRAFFIC PATTERN
		RESET TEMPORARY PCB ON THE INSIDE SHOULDER OF (PHASE 569+00+/- (TMP-70 & TMP-71)
	4.	USING RSD 1101.02, SHEET 4 OF 14 AS NEEDED, ON THE INSI * PLACE TEMPORARY ANCHORED PC FROM STA 537+00+/- TO STA
		* RESET TEMPORARY PCB FROM STA 569+00+/- TO 585+42+/- A

7/7/2022 G:\50||00|9|_NV5_|-5987B\|-5987B\TrafficContro|\Tcp\200_083_|-5987B_TMP-3P_Phase |||_2203|5.

PHASE	III
A 650+00, -Y4- AND -Y5	SECTION 2L- FROM STA 650+0
E SHOULDER OF NB -L-, PLACE SHOWN ON TMP-64 THRU TMP-69 -72 P-76 O STA 641+30+/- AS SHOWN ON RARY PCB ON OUTSIDE SHOULDER OF NB PCB IN SECTION 2 AS NEEDED (TMP-77) RARY PCB AND CRASH CUSHION ON THE TO THE PHASE III TEMPORARY TRAFFIC HOWN ON TMP-75 AND TMP-76 AND - (TMP-58 & TMP-59) E TEMPORARY PAVEMENT MARKINGS ON 75 THRU TMP-77 AND SHIFT TRAFFIC SB -L- OF SECTION 2)	 STEP 3: BEHIND PCB AND USING RSD 1101.02, SHEET 4 CONSTRUCT NBL OUTSIDE FROM 650+00± TO 785+00± AND INSIDE NBL 785+00± TO 905+00± INCLUDING A CONSTRUCT STAGE TWO OF CULVERT AT 677+00± (OU CONSTRUCT STAGE ONE OF CULVERT AT 708+50± (OU CONSTRUCT STAGE 2 OF I-95 BRIDGE OVER LITTLE INSTALL TEMPORARY SHORING AND CONSTRUCT STAGE STEP 4: USING RSD 1101.02, SHEET 4 OF 14, CONSTRUCT AS SHOWN. (SEE RDWY PLANS)
ORARY PCB ON THE OUTSIDE SHOULDER OF STA 513+57+/- TO STA 516+50+/- AS SHOWN HASE III PATTERN TRAFFIC PATTERN FROM U TMP-70 STA 572+80+/- TO STA 577+00+/- AS +/- TO STA 572+00+/- AS SHOWN ON ORARY PCB ON THE OUTSIDE SHOULDER STA 534+50+/- (TMP-36 THRU TMP-39) FOLLOWING: L- FROM STA 569+00+/- TO STA 577+00+/- HASE II PATTERN OF SB -L- FROM ER OF THE PHASE III PATTERN (TMP-71) LLOWING: P-64 THRU TMP-67 P-70 AND TMP-71 III) SB -L- FROM STA 567+50+/- TO STA DE SHOULDER OF SB -L-: 495+00+/- AS SHOWN ON TMP-64 THRU TMP-67 S SHOWN ON TMP-70 THRU TMP-71 INUED ON TMP-3Q	END PHASE I
DocuSigned by: APPROVED: Lovi D. Stouchko FF586C7598C645A DATE: DATE: MACDONALD 1 & E, LLC AYNES STREET, SUITE 101 H, NC 27604 JCENSE NO. F-0669 DOCUMENT NOT CONSIDERED FINAL UNLESS ALL SIGNATURES COMPLETED	APPROVED: D.W. Wooland B385BB7F6DD7428 DATE: CAROL DATE: SEAL 19862 MG INEL WOOLARD WOOLARD WOOLARD WOOLARD WOOLARD WOOLARD WOOLARD WOOLARD WWW.stantec.com License No. F-0672

			proj. reference no. I - 5987B	SHEET NO. TMP-3P
				·
	A 915+07, -Y	′1B-, -Y6-	AND - Y7 -	
4 OF 14 WH	ERE NECESSARY,			
	OUTSIDE FROM 650+0 ARY DRAINAGE	00± T0 774+50	<u>+</u>	
UTSIDE BOTH	H DIRECTIONS) (SEE	E TMP-239)		
UTSIDE BOTH	H DIRECTIONS) (SEE	E TMP-241)		
MARSH SWA	MP AND APPROACHES	AS SHOWN. (S	EE TMP-250)	
E 2 OF CUL	VERT AT 902+30± (N	MEDIAN NBL) (S	SEE TMP-258)	
UCT CROSS (OVER AT THE NORTH	END OF THE P	ROJECT	
III, SEC	TION 2			
,				
[. OF //			
ntec	A C C C C C C C C C C C C C C C C C C C			
ervices Inc.		TEMPORAF	Y TRAFFIC	CONTROL
	WORF WOLL W		PHASING PHASE III	

NE TRAFFIC

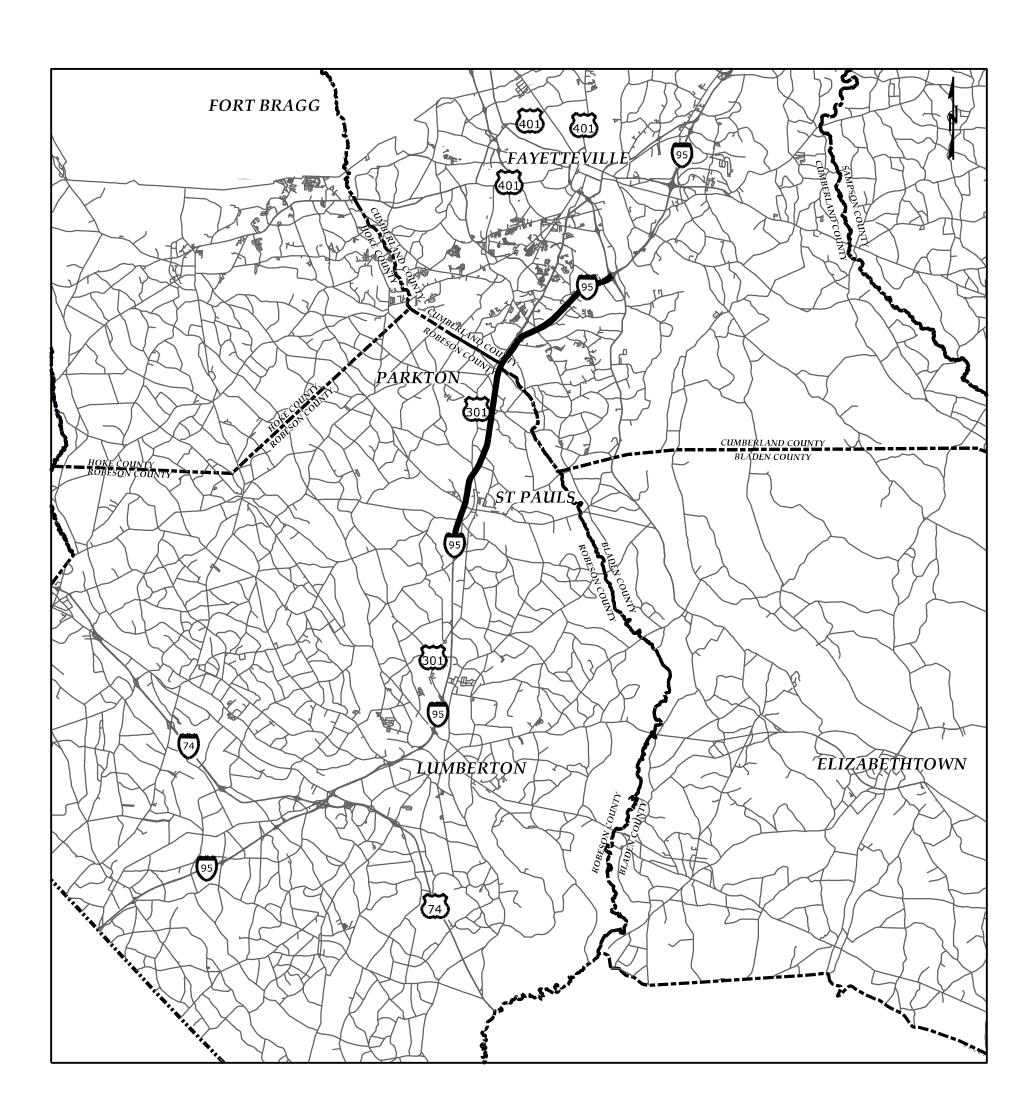
CM#10 CAD#Trailblazer Design#CAD# -5987B# CM_Trailblazer_psh_01_TitleSheet.dgn	TIP PROJECT: I-5987B	I=95 INTEC type of w
7/11/202 \$TIME\$ \$USER\$ **EgnyteDrive*exultengineering*Shared*0 Projects*00015005 1-6064 ICM*10 CAD*Trailblazer Design*C	CONTRACT:	2018 STANDARD SPECIFICATIONS LETTING DATE: PROJECT LENGTH = NA TRAN DOMINIC CLARAM


DocuSign Envelope ID: DAF13A15-B52B-4C40-A664-27C2D4331B11



PLANS FOR PROPOSED GRATED CORRIDOR MANAGEMENT SYSTEM

VORK: INSTALLATION OF STATIC AND CHANGEABLE TRAILBLAZER SIGNS





STATE	CITY PROJEC	CT REFERENCE NO.		SHEET NO.	TOTAL SHEETS		
N.C.	I -	5987B	S	ign-29	16		
STAT	E PROJ. NO.	F.A. PROJ. NO.		DESCRIPTION			

DocuSign Envelope ID: DAF13A15-B52B-4C40-A664-27	7C2D4331B11						
	(401) QUANTITY REQ'D 10	(402) QUANTITY REQ'D 2	(403) QUANTITY REQ'D 4	(404) QUANTITY REQ'D 2	(405) QUANTITY REQ'D 5	(406) QUANTITY REQ'D 8	PROJECT REFERENCE NO.SHEET NO.I - 5987BSign - 30407QUANTITY REQ'D 2
	10000000000000000000000000000000000000	M6-1 21'' X 15''	M6-1 L 21'' X 15''	M6–3 21″ X 15″	TO M4-5 24'' X 12''	SOUTH M3–3 24″ X 12″	
	BACKGROUND COLOR: BLUE COPY COLOR: WHITE ONE "U" POST PER SIGN	BACKGROUND COLOR: BLUE COPY COLOR: WHITE MOUNTED BELOW SIGN #401	BACKGROUND COLOR: BLUE COPY COLOR: WHITE MOUNTED BELOW SIGN #401	BACKGROUND COLOR: BLUE COPY COLOR: WHITE MOUNTED BELOW SIGN #401	BACKGROUND COLOR: BLUE COPY COLOR: WHITE MOUNTED ABOVE SIGN #406	BACKGROUND COLOR: BLUE COPY COLOR: WHITE MOUNTED ABOVE SIGN #401	BACKGROUND COLOR: BLUE COPY COLOR: WHITE MOUNTED ABOVE SIGN #401
ties.dgn							
_psh_02_SignQuanti							
187BNICM_Trailblazer							
zer Design\CAD\I-59							
ICMNIO CADNTrailblaz							
ts\00015005 I-6064							
IVSharedV0 Projec						TYPE 'F	CE AL
ve\exultengineering						INTEGRATE MANAGEME SIGN QUAN DIVISION 06 Plan date: JULY 2022	REVIEWED BY: E. LYNCH
7/II/2022 \\EgnyteDri					NC License #C-4445 304-F W. Millbrook Rd Raleigh, NC 27609 Tel: (984) 500-5426	750 N. Greenfield Pkwy., Garner, NC 27529 PREPARED BY: C. WONG/T. BLANG O	REVIEWED BY: C. DAGERHARDT Dage // Points INIT. DATE Units Date Signature Date CADD Filenome:


SIGN NUMBE Tyf	ER: 408 PE: [D COPY COLOR: Black PROJECT ID: I-5987B											CHECKED Locatio						
QUANTII	'Y: 5		SYMBO	L		X	Y	WID	HT										
SIGN WIDT HEIGH TAL AREA:	IT: 1'-	-6″																	
ORDER TYP Reces	E: FLU	ISH 5″																	
	H: 0.7 I: 1.3																	• ••	
IO. Z BAR Lengt			MAT'L:	0.063 0.080 0.125	″ (2.0	O mm)	ALUM	AINUM								1,-6,*	AL	2 –6 Lternat Dute t	► ==2.5 ==1" =2.5
		USE N	OTES:												_)rder			
Legend and border(except those that are colored black)						black						R=	=1.38"	2.5	25 2	2.5			
shall be Backgrou Shields;	direct nd sha A, B,	t appl: ll be (and C	led Grad Grade A, type ar	e C sh B, or rows s	neetin r C re shall	g. flect be on			ing.						TH	H=0.75" =0.5"			
shall be Backgrou Shields; O.O32" (and demo Bottom p Legend s sheeting black no Yellow p	direct nd sha A, B, 0.8mm) untable anel sl hall be . Arre n-refl anel is	t appl: ll be (and C alumin e hall be directive s:	led Grad Trade A, type ar tum with yellow t appli Ll be on	e C sh B, or rows s Grade Grade ed bla 0.032	neetin r C re shall e C re e C sh ack no 2″ alu	g. flect be on flect eetin n-ref minum	ive s g. lecti	sheet	ing.						TH	H=0.75"			
shall be Backgrou Shields; 0.032" (and demo Bottom p Legend s sheeting black no	direct nd sha A, B, 0.8mm) untable anel sl hall be . Arre n-refl anel is	t appl: ll be (and C alumin e hall be directive s:	led Grad Trade A, type ar tum with yellow t appli Ll be on	e C sh B, or rows s Grade Grade ed bla 0.032	neetin C re shall C re C sh ack no 2″ alu demoun	g. flect be on flect eetin n-ref minum table	ive s g. lecti	sheet	ing.	ns are pan	el edae ta	lower	left c	ornei	TH	H=0.75"			
shall be Backgrou Shields; O.O32" (and demo Bottom p Legend s sheeting black no Yellow p	direct nd sha A, B, 0.8mm) untable anel sl hall be . Arre n-refl anel is	t appl: ll be (and C alumin e hall be directive s:	led Grad Trade A, type ar tum with yellow t appli Ll be on	e C sh B, or rows s Grade Grade ed bla 0.032	neetin C re shall C re C sh ack no 2″ alu demoun	g. flect be on flect eetin n-ref minum table	ive s g. lecti	sheet	ing.	ns are pan	el edge to	o lower	left co	ornei	TH	H=0.75"			
shall be Backgrou Shields; O.032" (and demo Bottom p Legend s sheeting black no Yellow p	direct nd sha A, B, 0.8mm) untable anel sl hall be . Arre on-refl anel is	t appl: ll be (and C alumin e. hall be ow shat ective s: NS	ed Grad arade A, type ar num with yellow t appli Ll be on sheetin	e C sh B, or rows s Grade ed bla 0.032 g an c	neetin C re shall C re C sh ack no 2" alu demoun L	g. flect be on flect eetin n-ref minum table	ive s g. lecti ' er l	sheet ive Loca	ing.	ns are pan	el edge to	o lower	left co	ornei	TH	H=0.75"			
shall be Backgrou Shields; O.032" (and demo Bottom p Legend s sheeting black no Yellow p LETTER P	direct nd sha A, B, 0.8mm) untable anel sl hall be . Arre on-refl anel is	t appl: ll be (and C alumin e. hall be ow shat ective s: NS	ed Grad arade A, type ar num with yellow t appli ll be on sheetin	e C sh B, or rows s Grade ed bla 0.032 g an c	neetin C re shall C re C sh ack no 2" alu demoun L	g. flect be on flect eetin on-ref minum table ette	ive s g. lecti ' er l	sheet ive Loca	ing.	ns are pan	el edge to	o lower	left co	Drnei	TH	H=0.75"			
shall be Backgrou Shields; O.032" (and demo Bottom p Legend s sheeting black no Yellow p LETTER P A 2.5	direct nd sha A, B, O.8mm) untable anel sl hall be . Arre on-refle anel is OSITION	t appl: ll be (and C alumin e. hall be ow shat ective s: NS	ed Grad arade A, type ar num with yellow t appli ll be on sheetin	e C sh B, or rows s Grade ed bla 0.032 g an c 16.5	neetin C re shall C re C sh ack no 2" alu demoun demoun	g. flect be on flect eetin on-ref minum table ette	ive s g. lecti ' er l	sheet ive Loca	ing.		el edge to	o lower		Drnei	TH	H=0.75"			
shall be Backgrou Shields; O.032" (and demo Bottom p Legend s sheeting black no Yellow p LETTER P A 2.5 R	direct nd sha A, B, O.8mm) untable anel sl hall be . Arre on-refle anel is OSITION	t appl: ll be (and C alumin e. hall be ow shat ective s: NS	Led Grad Arade A, type ar num with e yellow t appli Ll be on sheetin E R 11 13.6 T E	e C sh B, or rows s Grade ed bla 0.032 g an c 16.5	neetin C re shall C re C sh ack no 2" alu demoun L A 19.3	g. flect be on flect eetin on-ref minum table ette	ive s g. lecti ' er l	sheet ive Loca	ing.		el edge to			Drnei	TH	H=0.75"			
shall be Backgrou Shields; O.032" (and demo Bottom p Legend s sheeting black no Yellow p LETTER P A 2.5 R	direct nd sha A, B, O.8mm) untable anel sl hall be . Arre on-refle anel is OSITION	t appl: ll be (and C alumin e. hall be ow shat ective s: NS	Led Grad Arade A, type ar num with e yellow t appli Ll be on sheetin E R 11 13.6 T E	e C sh B, or rows s Grade ed bla 0.032 g an c 16.5	neetin C re shall C re C sh ack no 2" alu demoun L A 19.3	g. flect be on flect eetin on-ref minum table ette	ive s g. lecti ' er l	sheet ive Loca	ing.		el edge to				TH	H=0.75"			
shall be Shall be Backgrou Shields; O.032" (and demo Bottom p Legend s sheeting black no Yellow p LETTER P LETTER P A 2.5 R	direct nd sha A, B, O.8mm) untable anel sl hall be . Arre on-refle anel is OSITION	t appl: ll be (and C alumin e. hall be ow shat ective s: NS	Led Grad Arade A, type ar num with e yellow t appli Ll be on sheetin E R 11 13.6 T E	e C sh B, or rows s Grade ed bla 0.032 g an c 16.5	neetin C re shall C re C sh ack no 2" alu demoun L A 19.3	g. flect be on flect eetin on-ref minum table ette	ive s g. lecti ' er l	sheet ive Loca	ing.		el edge to				TH	H=0.75"			
shall be Shall be Backgrou Shields; O.032" (and demo Bottom p Legend s sheeting black no Yellow p LETTER P LETTER P A 2.5 R	direct nd sha A, B, O.8mm) untable anel sl hall be . Arre on-refle anel is OSITION	t appl: ll be (and C alumin e. hall be ow shat ective s: NS	Led Grad Arade A, type ar num with e yellow t appli Ll be on sheetin E R 11 13.6 T E	e C sh B, or rows s Grade ed bla 0.032 g an c 16.5	neetin C re shall C re C sh ack no 2" alu demoun L A 19.3	g. flect be on flect eetin on-ref minum table ette	ive s g. lecti ' er l	sheet ive Loca	ing.						TH	H=0.75"			

FILENAME: I-5987B_ICM_Trailblazer_psh_05A_SignDetails

DocuSign Envelope ID: DAF13A15-B52B-4C40-A664-27C2D4331B11

DESIGN BY:	EWL	CHECKED BY:
PROJECT ID:	I-5987B	LOCATION:
		2'-6"
		$\begin{bmatrix} 1 \\ 1 \\ 1 \\ 1 \\ 1 \\ 1 \\ 1 \\ 1 \\ 1 \\ 1 $
		$\begin{bmatrix} 1 \\ - \\ - \\ - \\ - \\ - \\ - \\ - \\ - \\ - \\$
		BORDER 2.5" 25" 2.5" R=1.38"
		TH=0.75" IN=0.5"
		$ \mathbb{N} - \mathbb{O}. \mathcal{O}$

ons	are	panel	edge	e to	lo	wer	left	t co	rner	•			



						REFERENCE NO.	SHE
					I	-5987B	Sig
					JULY	6, 2022	
						IV: 6	
							_
~							
3							
)							
	Space	ing Facto	or is 1 i	unless s	pecified	otherwise	
	Spac	ing Facto	or is 1 (unless s	Seri	es/Size	
	Spac	ing Facto	or is 1 (unless s	Seri Text	es/Size Length	
		ing Facto	or is 1 (unless s	Seri Text	es/Size Length 2000	
		ing Facto	or is 1 (unless s	Seri Text	es/Size Length 2000 25	
		ing Facto	or is 1 (unless s	Seri Text	es/Size Length 2000 25 2000	
		ing Facto	or is 1 (unless s	Seri Text	es/Size Length 2000 25	
		ing Facto	or is 1 (unless s	Seri Text	es/Size Length 2000 25 2000	
		ing Facto	or is 1 (unless s	Seri Text	es/Size Length 2000 25 2000	
		ing Facto	or is 1 (unless s	Seri Text	es/Size Length 2000 25 2000	
		ing Facto		unless s	Seri Text	es/Size Length 2000 25 2000	
		ing Facto			Seri Text	es/Size Length 2000 25 2000	
					Seri Text	es/Size Length 2000 25 2000	
		ing Facto			Seri Text	es/Size Length 2000 25 2000	
						es/Size Length 2000 25 2000	
					Seri Text	es/Size Length 2000 25 2000	
						es/Size Length 2000 25 2000	
					Seri Text B B B C C C C C C C C C C C C C	es/Size Length 2000 25 2000	
					Seri Text B B B C C C C C C C C C C C C C	es/Size Length 2000 25 2000 25	
	d For:	NORT		ESIC 987B	Seri Text B B B C C C C C C C C C C C C C C C C	es/Size Length 2000 25 2000 25	
	4 For:	NORT	TH CAROL TH CAROL TH CAROL TH CAROL TH CAROL		Seri Text B B B C B C C C C C C C C C C C C C C	es/Size Length 2000 25 2000 25	
Nobilit and			TH CAROL	ESIC 987B D CORRIDO NT SYSTE AILS SHEE	Seri Text B B B B B B C C C C C C C C C C C C C	es/Size Length 2000 25 2000 25 DETAIL	
Mobilit and Mobilit and Intelligent of HORTH C			TH CAROL SN D I - 59 NTEGRATE MANAGEME SIGN DETA	ESIC 987B DCORRIDO NT SYSTE ALS SHEE ROBESON/CUM REVIEWED BY:	Seri Text B B B B S S S S S S S S S S S S S S S	es/Size Length 2000 25 2000 25 DETAIL	
Mobilit and Mobilit and Included Includ			TH CAROL SN D I - 59 NTEGRATE MANAGEME SIGN DETA	ESIC 987B DCORRIDO NT SYSTE ALS SHEE ROBESON/CUM REVIEWED BY:	Seri Text B B B S S S S S S S S S S S S S S S S	es/Size Length 2000 25 2000 25 DETAIL	AL NEGE BOOOD NEGE BOOOD NE

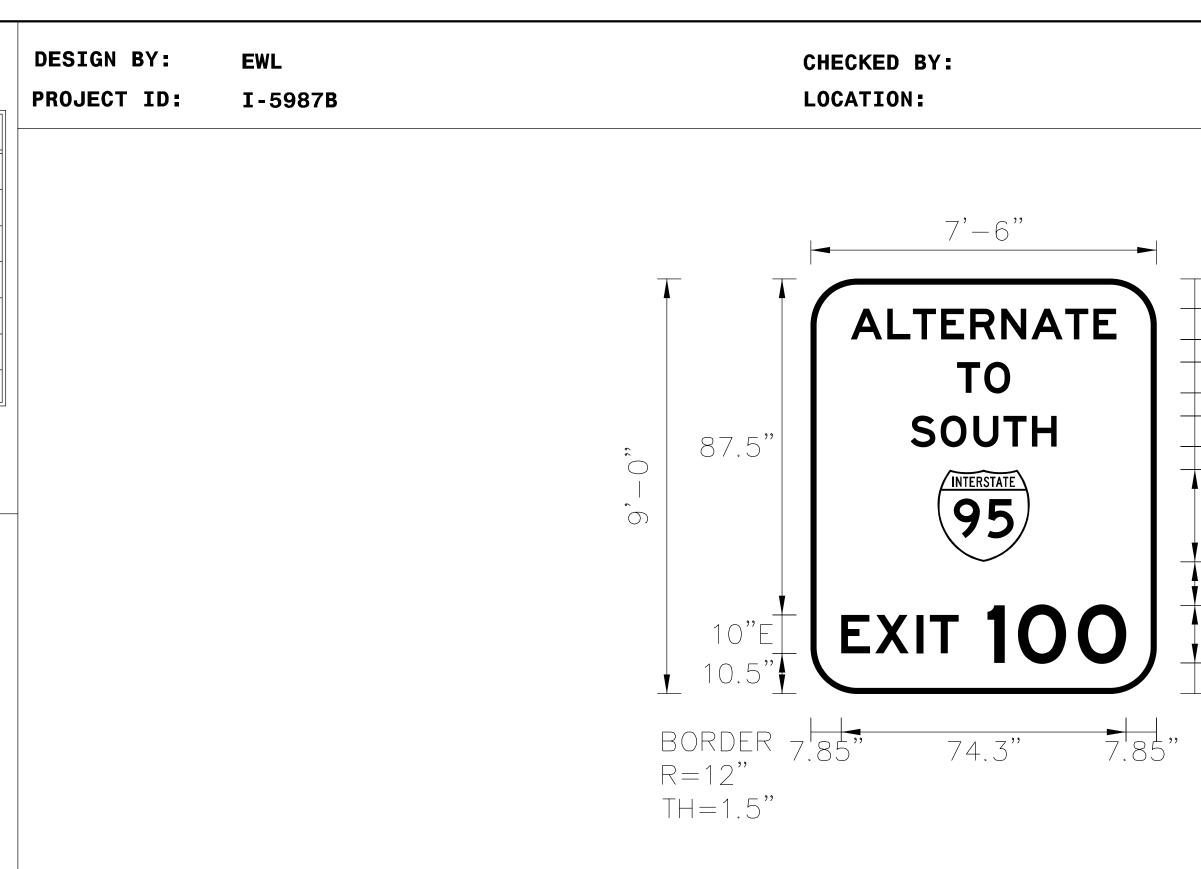
SIGN NUMBER: 409 Type: A		COLOR: Color:	0.1 0 0		
QUANTITY: 1	SYMBOL	X	Y	WID	HT
SIGN WIDTH: 7'-6" HEIGHT: 9'-0"	M1_1	33	34.3	24	24
OTAL AREA: 67.5 Sq.Ft.					
BORDER TYPE: FLUSH					
RECESS: 0"					
WIDTH: 1.5"					
RADII: 12 "					
NO. Z BARS: 3	MAT'L: 0.063"	(1.6 m (2.0 m			
LENGTH: 82.0		(3.2 m			


- 1.Legend and border(except those that are colored black) shall be direct applied Grade C sheeting.
- 2.Background shall be Grade A, B, or C reflective sheeting.
- 3.Shields; A, B, and C type arrows shall be on 0.032" (0.8mm) aluminum with Grade C reflective sheeting and demountable.
- 4. Bottom panel shall be yellow Grade C sheeting. Legend shall be direct applied black non-reflective sheeting. Arrow shall be on 0.032" aluminum, black non-reflective sheeting an demountable. Yellow panel is:

LETTER POSITIONS

							.ett	er l	cations are panel	edge to	o low	er le	ft co	orner	
A	L	T	E	R	N	A	T	E							
10.4	19.9	26.6	33.9	41.5	49.6	57.4	66.2	73.6							
Т	0														
38.1	45.2														
S	0	U	T	H											
26	33.8	42.4	50.2	57.6											
E	Х		T	1	0	0									
7.9	16.8	27.5	31	46	53.9	69.5									

DocuSign Envelope ID: DAF13A15-B52B-4C40-A664-27C2D4331B11



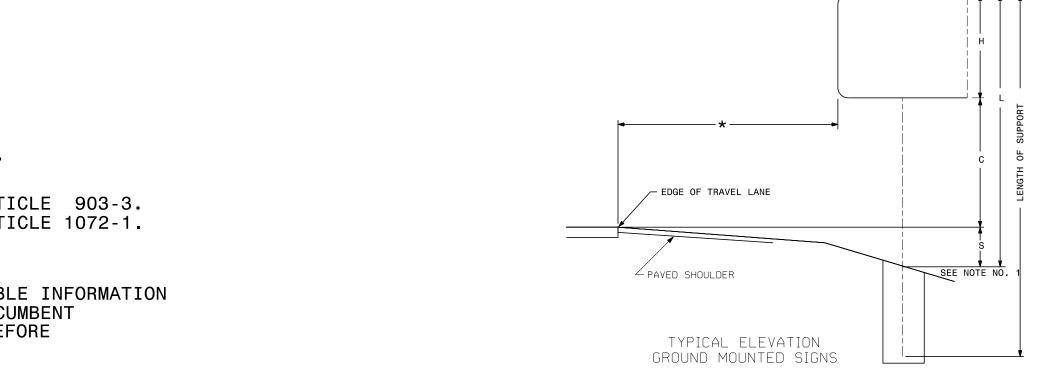


			I	
			PROJECT REFERENCE NO. I-5987B	SHEET NO. Sign-32
			1 000.2	<u> </u>
				_
			JULY 6, 2022	
			DIV: 6	
				-
·.72"				
), , , E				
" " E				
)				
",E				
4"				
·				
1.3"				
5"E 7.98"				
·.98"				
C n a	- -			
Spac	cing Factor	is 1 un⊥ess sp	ecified otherwise	_
			Series/Size	
· · ·		· 1	Text Length	
			E 2000	
			69.2	
			E 2000	
			13.8	
			E 2000	
			38.1	
			E 2000	
			74.3	
	NORTH	CAROLINA D.O.	T. SIGN DETAIL	
				-
			•••	
	SIGN	I DESIG	NS	
Plans Prepared For: M ^{obilit} and		I-5987B	SEA	AL
Mobilit and Generation Building		GRATED CORRIDO	R	ROLIA
Non-	SIG	N DETAILS SHEET	SEV	
Pronsportation S stern®	DIVISION 06 Plan date: JULY	ROBESON/CUMBI 2022 Reviewed by:	ERLAND COUNTY E. LYNCH	
nfield Pkwy., Garner, NC 27529		T. BLANG REVIEWED BY: C.		565, ⁶ 60° (X) + + + + + + + + + + + + + + + + + + +
	· _ · ·	<u>.</u>	Elizabeth (1 Signature	yndi 11/2022
			CADD Filename:	

		SIGN	N				NUMBER		SUPPORT				HORIZONTAL			LENGTH	(ft)								
NUMBE	BER	TYPE	SIZ w	E (in. x	.) h	ROADWAY STATION	OF SUPPORTS	BEAM SECTION	TYPE BA or S	OMNI COUPLER	ATTACHMENT METHOD	MOUNTING METHOD		SUPPORT SPACING	SNS HT "H"	MTG HT "C"	EMBED- MENT	LEF1 S	L SUPPOI	RT (ft)	CENTE S	ER SUPP	ORT (ft)	RIGH S	<u>нт s</u>
409		А	90	x	108	15+10.00	2	W6x9	BA	N/A	N/A	N/A	20.00	4.40	9.00	7.00	3.0	1.86	17.86	20.86	0.00	0.00	0.00	3.05	1

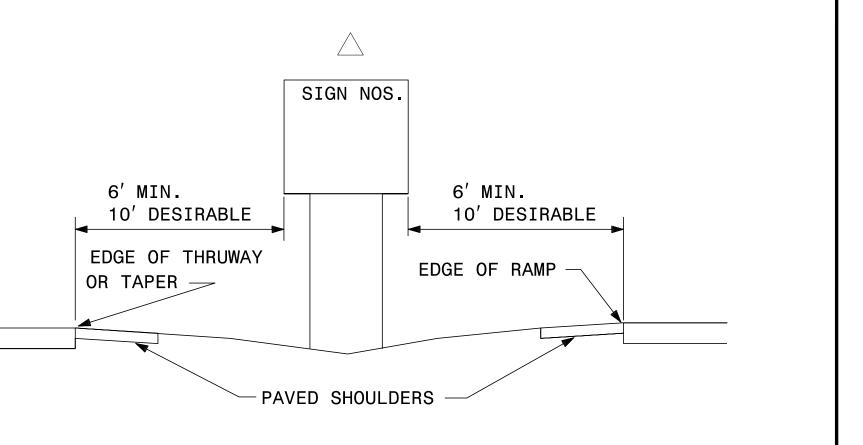
NOTES

- 1. DIMENSION "S" REPRESENTS AN INCREASE (+), OR A DECREASE (-) IN POLE LENGTH, RELATIVE TO THE ELEVATION OF THE EDGE OF TRAVEL LANE.
- 2. FIELD VERIFICATIONS SHALL BE REQUIRED FOR ALL SUPPORTS, SEE (*) ARTICLE 903-3. FABRICATORS SHALL BE AISC CERTIFIED IN CATEGORY 1, SEE (*) ARTICLE 1072-1. (*) = N.C.D.O.T. STANDARD SPECIFICATIONS FOR ROADS AND STRUCTURES
- 3. PLAN LOCATIONS FOR EXISTING UTILITIES ARE BASED ON THE BEST AVAILABLE INFORMATION AND, THEREFORE MAY NOT BE PRECISELY ACCURATE. THEREFORE, IT IS INCUMBENT UPON THE CONTRACTOR TO DETERMINE THE EXACT LOCATION OF UTILITIES BEFORE BEGINNING WORK IN A LOCATION.

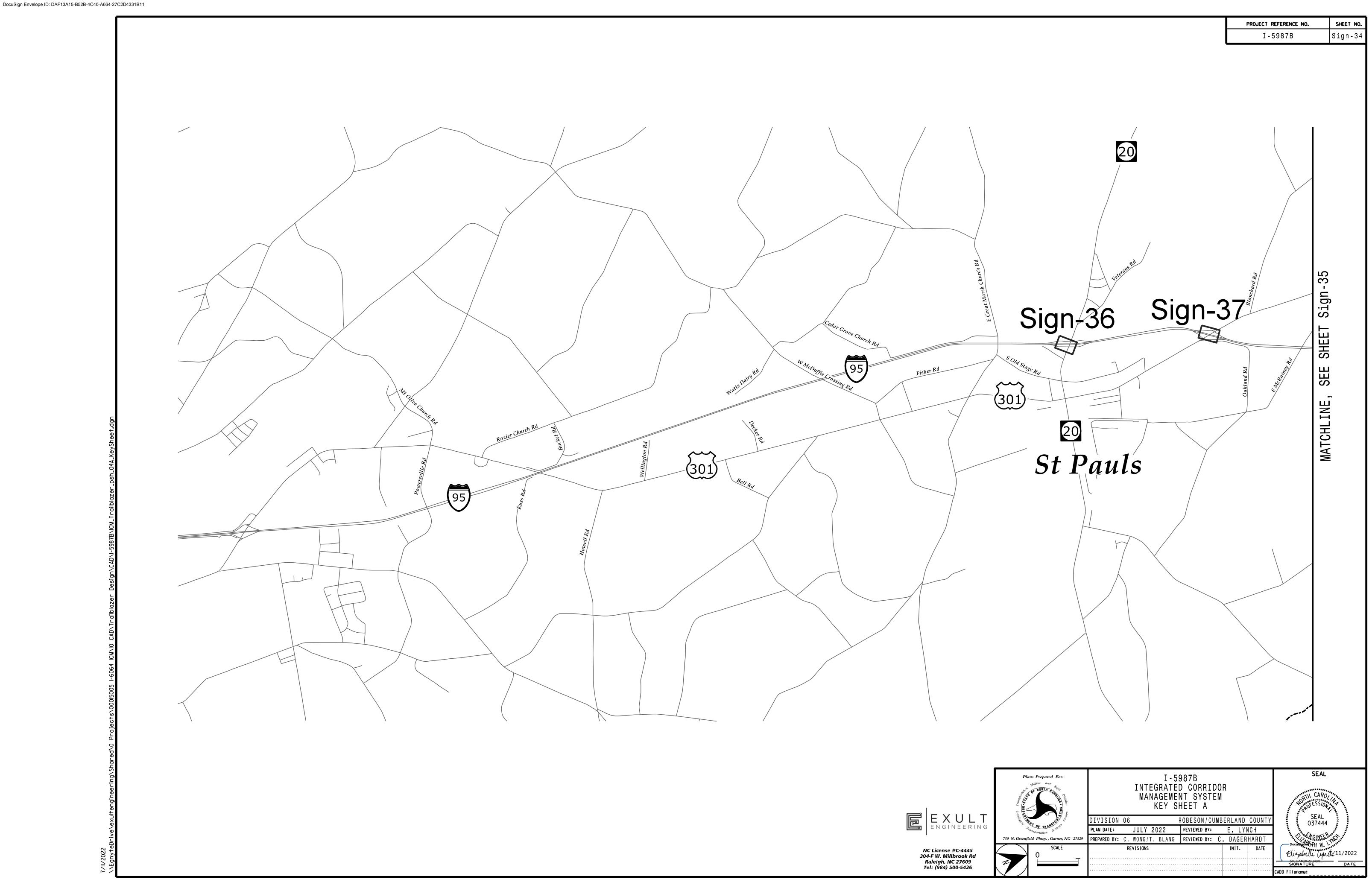


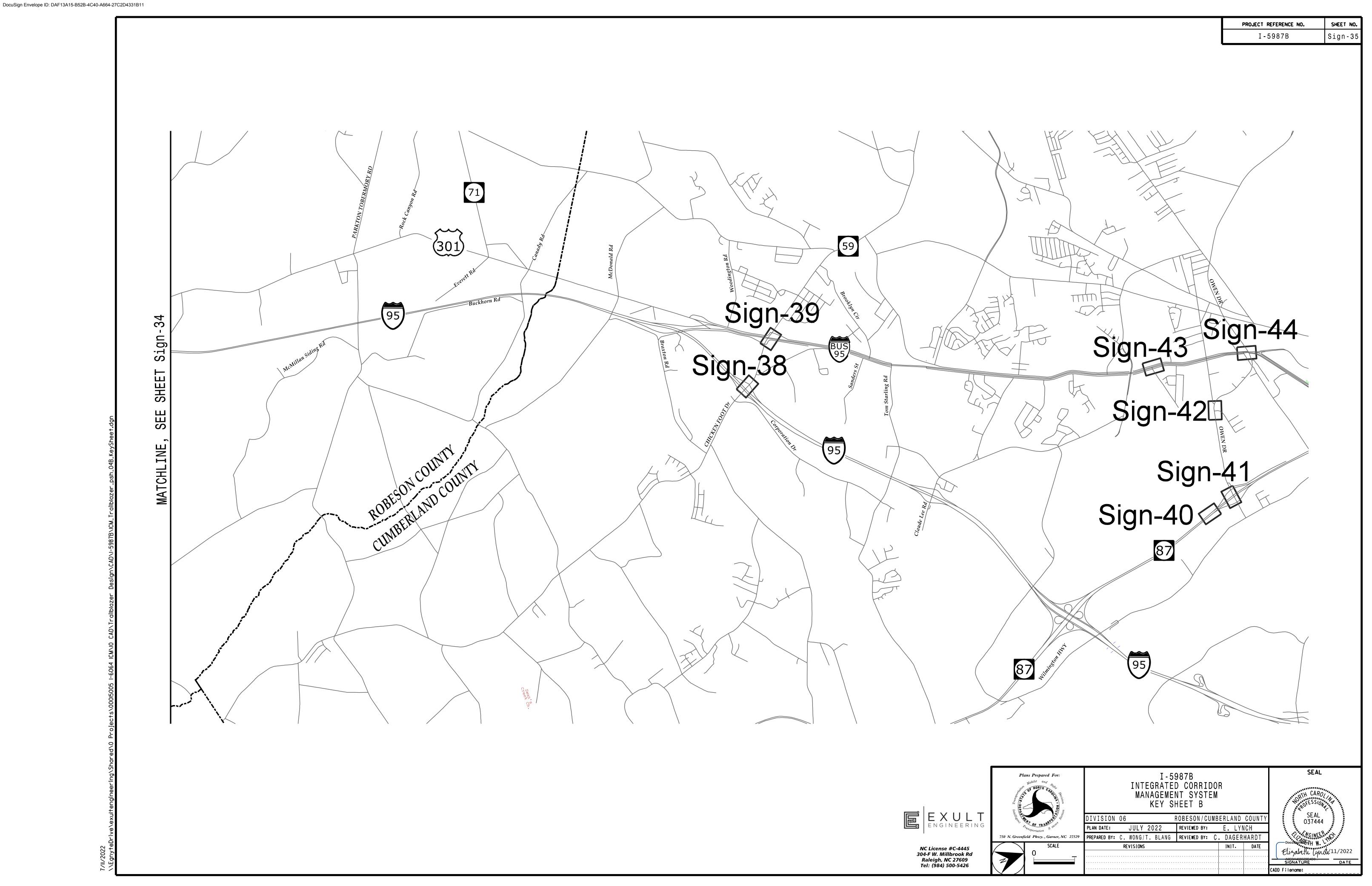
PROJECT REFEREN	CE NO.	SHEET NO.
I - 5987	В	SIGN-33
	DocuSigned by:	
APPROVED:	David M. Ea	
DATE: 7/1	DDA1C5F247484F	
SEAL	11111111111	
I I I I I I I I I I I I I I I I I I I	TH CAROL	
	OFESS /ON	
····	SEAL	
	043780	
	GINE	
×1111	VO M. EA	, ut
DOCUMENT UNLESS ALL S		IDERED FINAL ES COMPLETED

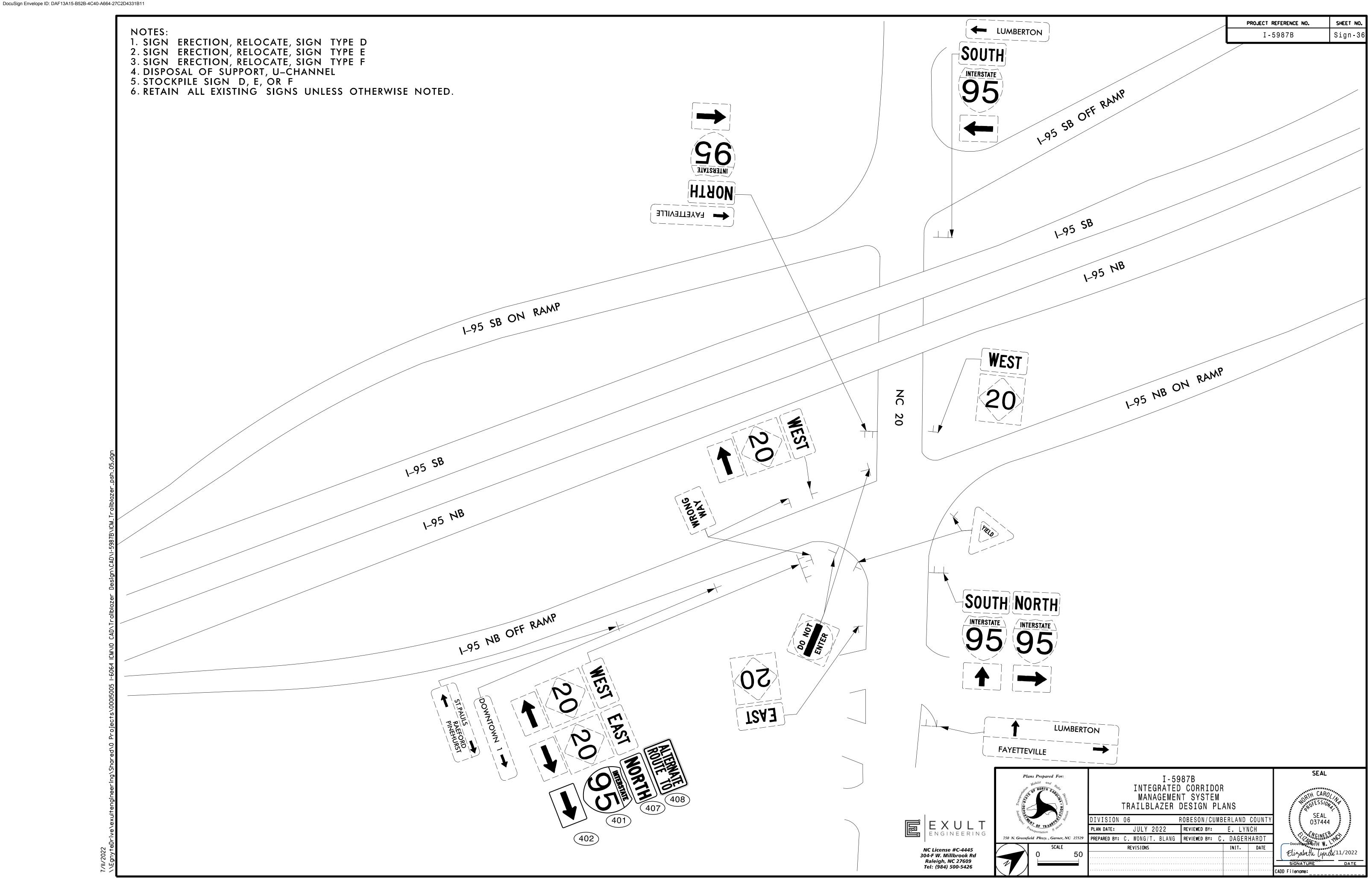
					FOC	DTINGS		FIELD	
		SUPPORT	WEIGHTS					VERIFIED	
Г SUPPO	RT (ft)	B/A	SIMPLE	DIAMETER	DEPTH	REINFORCED	PLAIN	SEE NOTE 2	
L	LENGTH	(lbs.)	(lbs.)	(ft.)	(ft.)	(c.y.)	(c.y.)	(mm/dd/yy)	
19.05	22.05	450.19	0	1.5	3.5	0.46	0.00	N/A	
	USE:	TOTAL 450.19 451.00	TOTAL 0.00 0.00			TOTAL 0.46 1.00	TOTAL 0.00 0.00		

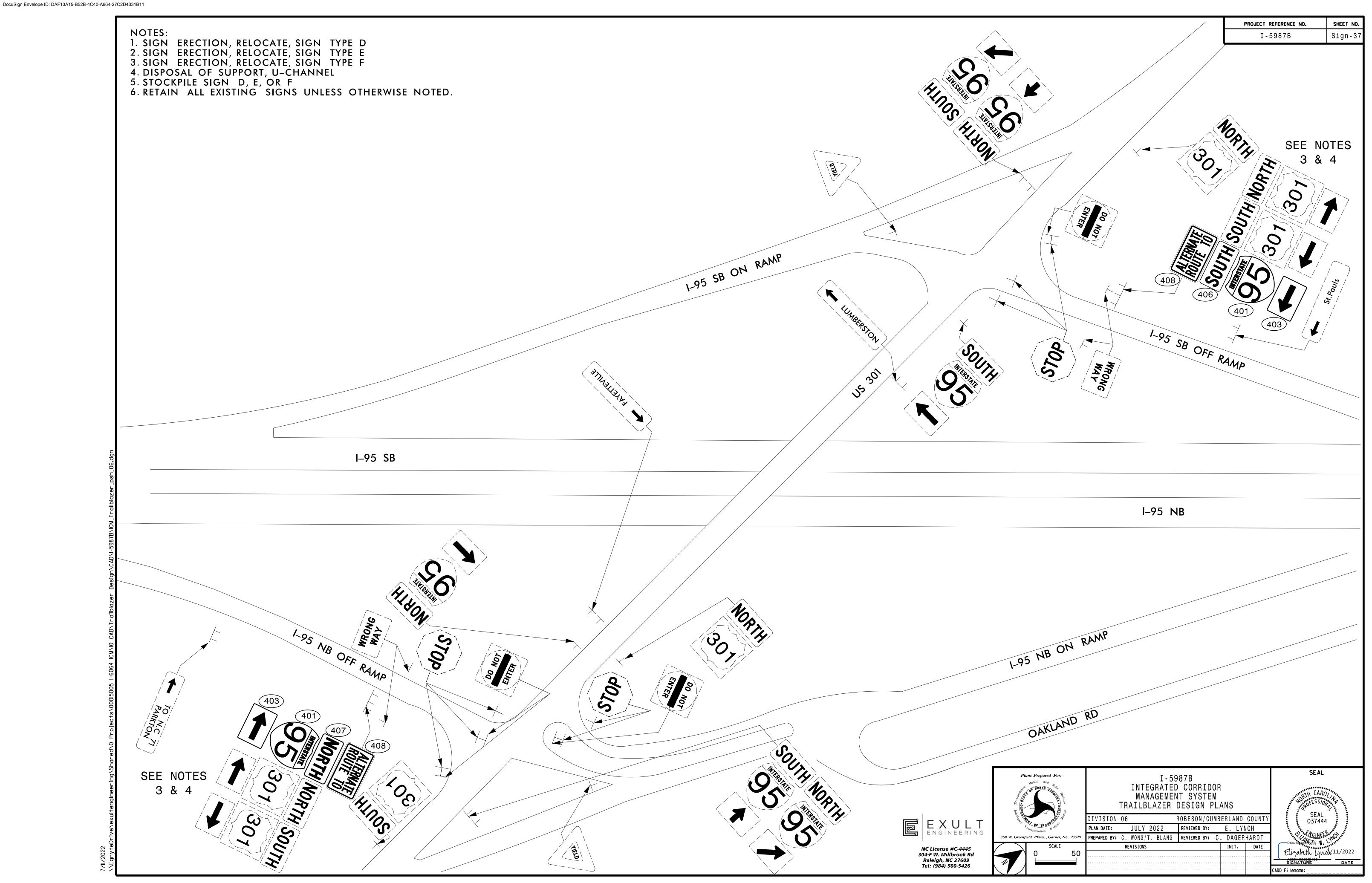


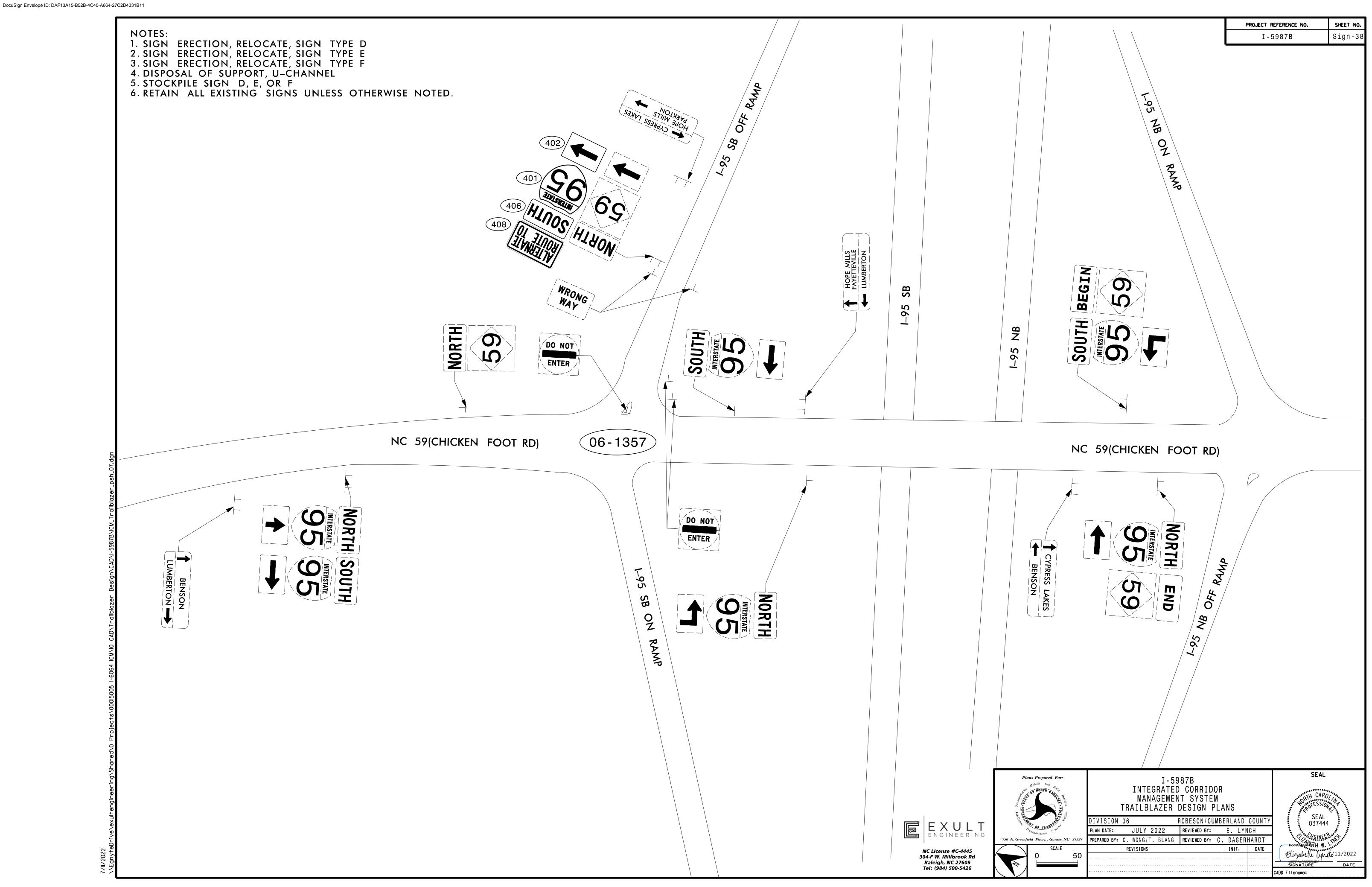


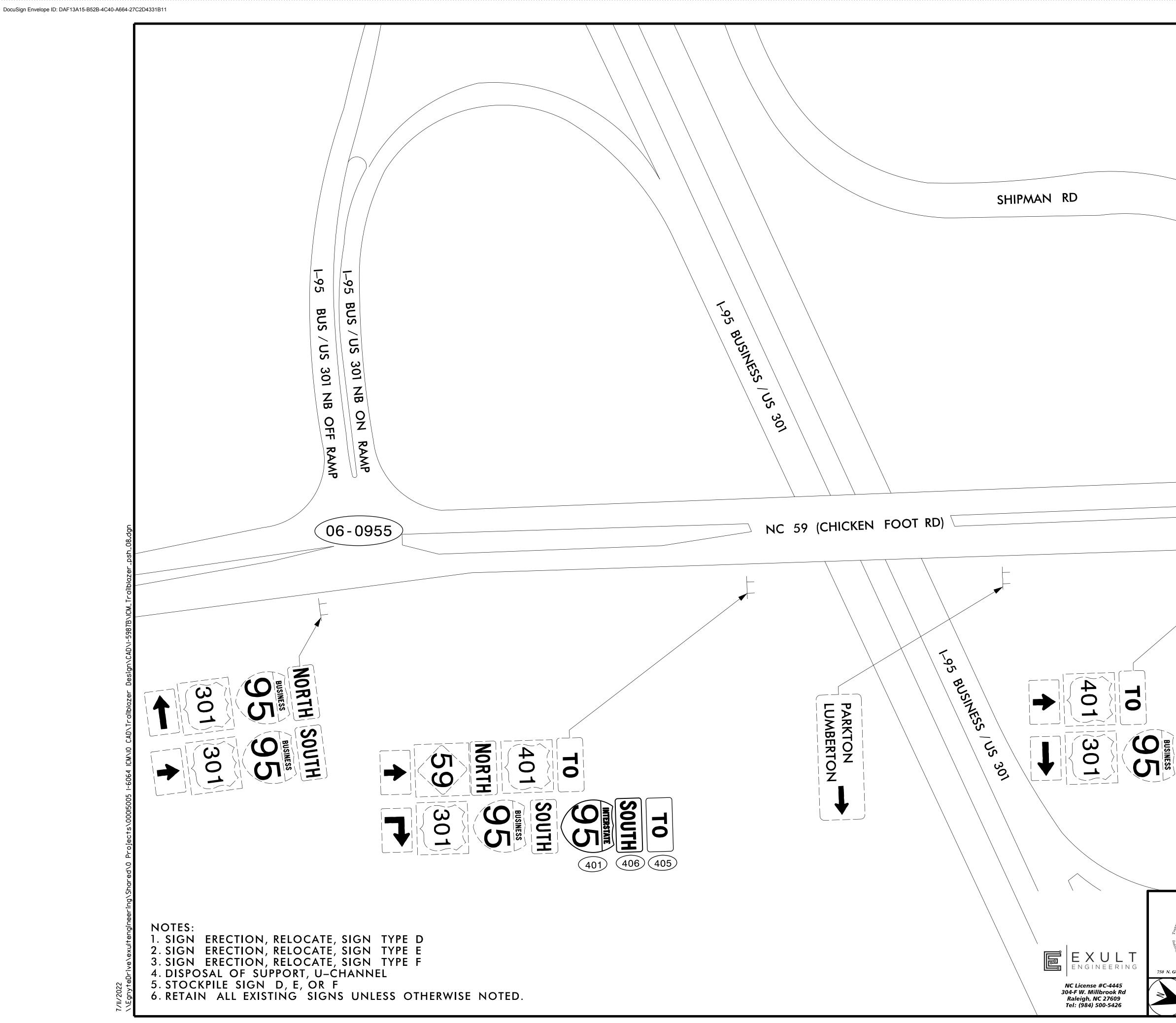




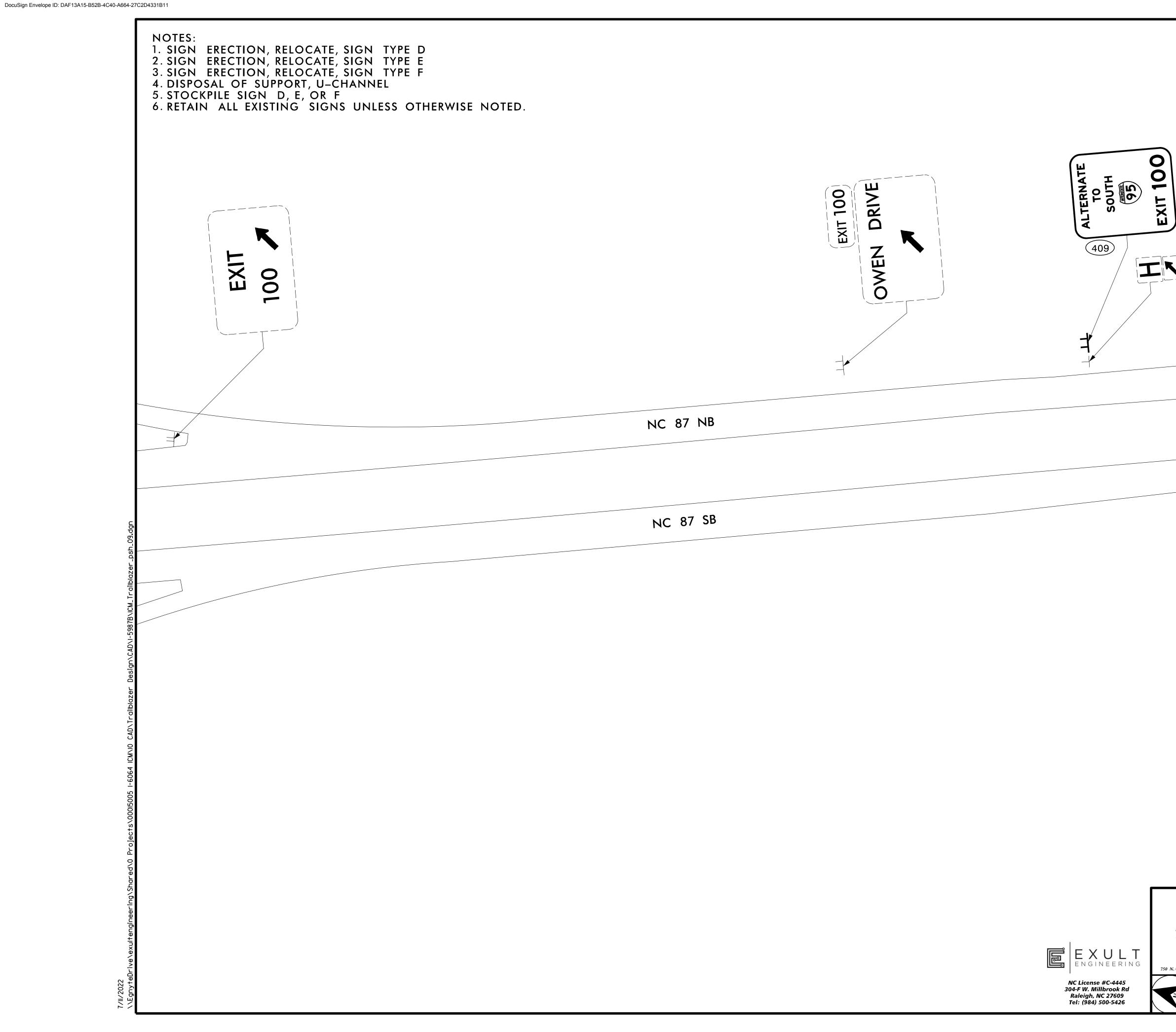




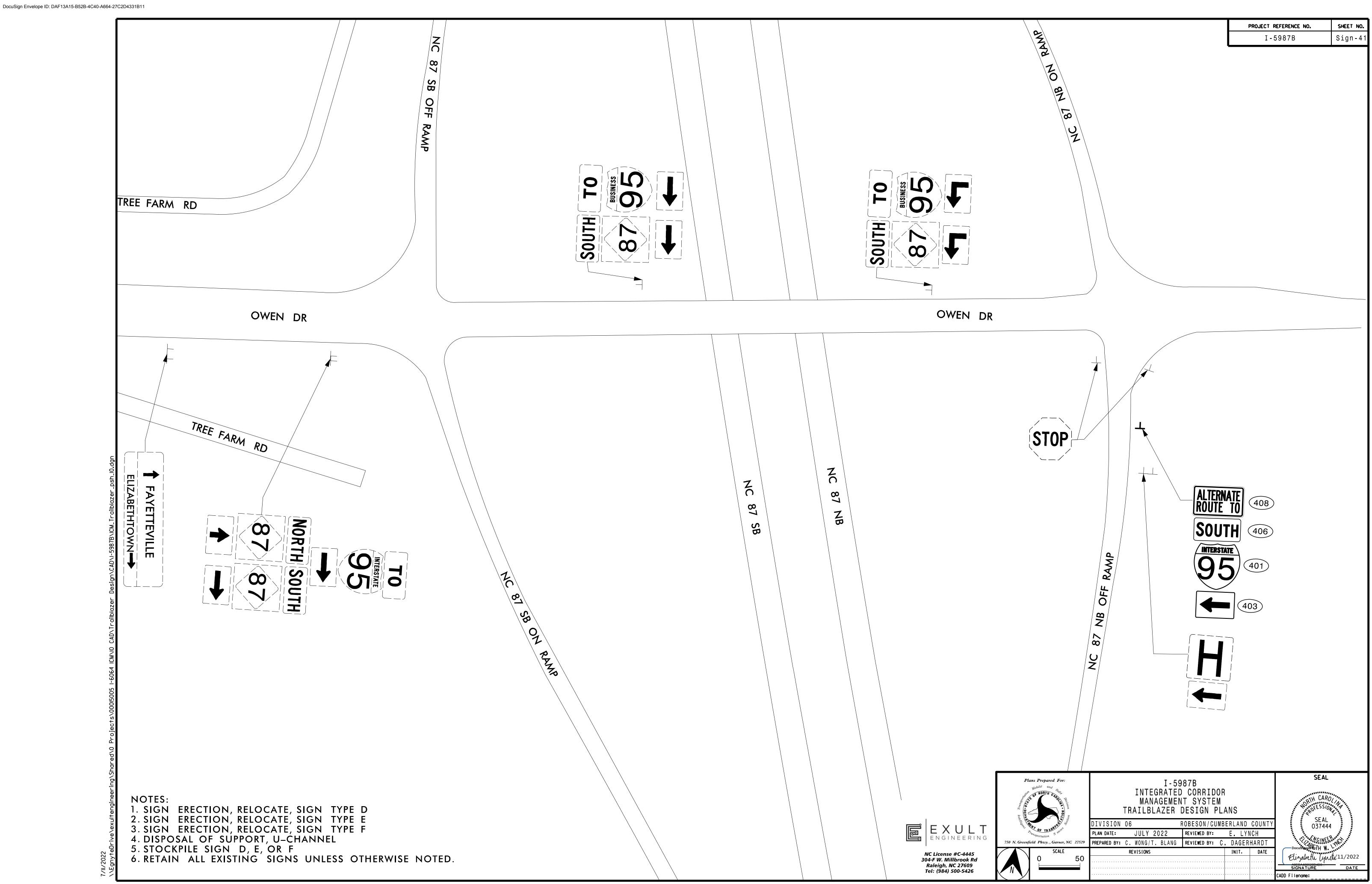


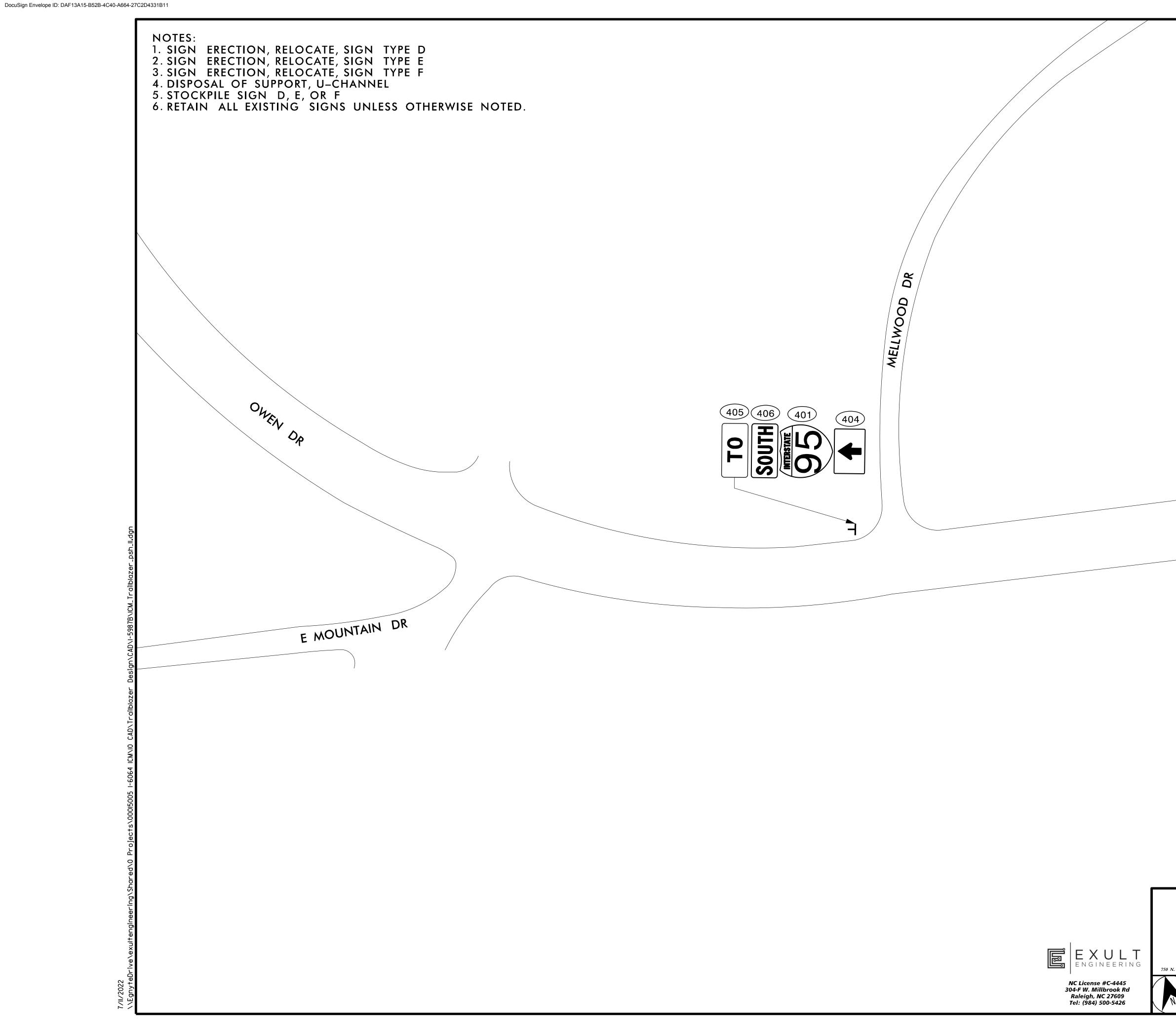


		DDA - D - -		
		PROJECT REFE		SHEET NO. Sign-39
	-0946			27.011-2.9
	OFF RAMP		риояw Yaw	
			Norti	
			(PRESS LAI E MILLS RKTON	KES →
MANAC		RLAND COUNTY E. LYNCH	SEAL	Bococo VINCH I I I I I I I I I I I I I I I I I I I
			Elizabethi (ynd <u>ACED MEDERDE</u> SIGNATURE D Filenome:	ф/11/2022



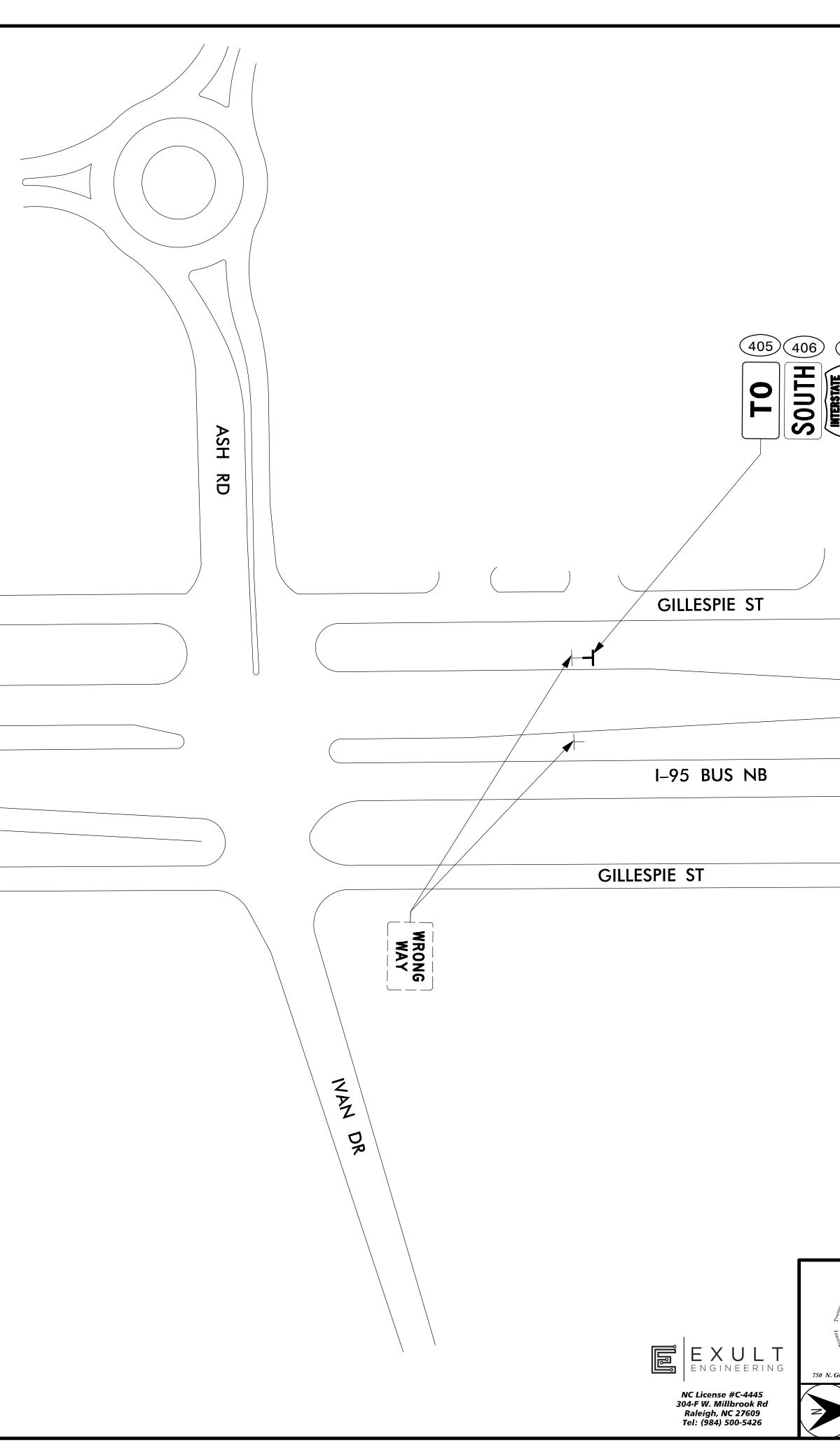
I-5987B Sign-40	I-5987B Sign-40	r	PROJECT REFERENCE NO.	SHEET NO.
OWEN DRIVE 1/4 MILE	EXT 100	t		
		OWEN DRIVE		





		•		
			EFERENCE NO.	SHEET NO.
		I - 5	0 0 0 / D	Sign-42
WO	EN DR			
Plans Prepared For: $M^{obilit} = an_{cl} + g_{cl}$			SEAL	
WORTH CA TE	INTEGRATED CORRIDOR MANAGEMENT SYSTEM TRAILBLAZER DESIGN PLA		ALAN CAR	01/1
Transport			SEAL	NA1
Transportation S storms	PLAN DATE: JULY 2022 REVIEWED BY:	ERLAND COUNTY E. LYNCH	ې 03744 مې د د	4
I. Greenfield Pkwy., Garner, NC 27529 SCALE		DAGERHARDT INIT- DATE	Docustoned with W. Elizabeth Lyn	
			Elizabeth Lyn ACEDMINISCOPIDS SIGNATURE	
			CADD Filename:	

DocuSign Envelope ID: DAF13A15-B52B-4C40-A664-27C2D4331B11 NOTES: 1. SIGN ERECTION, RELOCATE, SIGN TYPE D 2. SIGN ERECTION, RELOCATE, SIGN TYPE E 3. SIGN ERECTION, RELOCATE, SIGN TYPE F 4. DISPOSAL OF SUPPORT, U-CHANNEL 5. STOCKPILE SIGN D, E, OR F 6. RETAIN ALL EXISTING SIGNS UNLESS OTHERWISE NOTED. GILLESPIE ST I–95 BUS SB GILLESPIE ST



		PROJECT REFE		SHEET NO. Sign-43
				019
(101)				
(401) (404)				
0/-				
Plans Prepared For: $M^{obilit} = \frac{and}{2} \mathcal{L}$	I-5987B		SEA	L
Mobiliti and Stars Initiation Initiation	INTEGRATED CORRI MANAGEMENT SYST	EM	••••••••••••••••••••••••••••••••••••••	ROLIN
	TRAILBLAZER DESIGN	PLANS	A A A A A A A A A A A A A A A A A A A	
Transportation S sterns	DIVISION 06 ROBESON/ Plan date: JULY 2022 Reviewed by	CUMBERLAND COUNTY C E. LYNCH	<u>ة 0374</u>	44
Greenfield Pkwy., Garner, NC 27529	PREPARED BY: C. WONG/T. BLANG REVIEWED BY	C. DAGERHARDT	Docustoned to Internet	EB000 1. L. M
	REVISIONS	INIT. DATE	Euzandu (g	
			SIGNATURE	DATE

