## **Revised Preliminary Site Assessment Report**

Parcel 65
US 17 North of NC 171 to Multi-lanes South of Williamston 8889 U.S. Highway 17 North
Beaufort County, North Carolina
WBS Number 35494.1.1
TIP Number R-2511
NCDOT Parcel No. 65
Beaufort County PIN 5770-06-4184

## Prepared for

North Carolina Department of Transportation Geotechnical Engineering Unit GeoEnvironmental Section Raleigh, North Carolina

Prepared by

Duncklee & Dunham, P.C. Cary, North Carolina

June 14, 2019





#### **ENVIRONMENTAL GEOLOGISTS & ENGINEERS**

511 KEISLER DRIVE – SUITE 102 CARY, NORTH CAROLINA 27518 OFFICE: (919) 858–9898 WWW.DUNCKLEEDUNHAM.COM

VIA EMAIL TO: dgli@ncdot.gov

June 14, 2019

Mr. Dennis Li, L.G., PhD North Carolina Department of Transportation Geotechnical Engineering Unit GeoEnvironmental Section 1589 Mail Service Center Raleigh, North Carolina 27699-1589

Reference: Revised Preliminary Site Assessment Report

Parcel 65

US 17 North of NC 171 to Multi-lanes South of Williamston

8889 U.S. Highway 17 North Beaufort County, North Carolina

TIP Number R-2511 WBS Number 35494.1.1 NCDOT Parcel No. 65

Beaufort County PIN 5770-06-4184

### Dear Mr. Li:

Duncklee & Dunham, P.C. (Duncklee & Dunham) is pleased to submit this *Revised Preliminary Site Assessment Report* for the referenced site. The objective of our services was to assist the North Carolina Department of Transportation (NCDOT) — Geotechnical Engineering Unit with identifying potential environmental concerns within the rights-of-way and/or easements of the above-referenced parcel. This work is consistent with the NCDOT's Request for Technical and Cost Proposal dated March 5, 2019 and our *Revised Technical and Cost Proposal for Preliminary Site Assessments* dated May 14, 2019. Based on the findings from this work, Duncklee & Dunham recommends submitting this report to the Washington Regional Office of the North Carolina Department of Environmental Quality.

Revised Preliminary Site Assessment Report
R-2511 Parcel 65
US 17 North of NC 171 to Multi-lanes South of Williamston
Beaufort County, North Carolina
June 14, 2019
Page ii of ii

Please contact Rick Kolb at <u>rkolb@dunckleedunham.com</u> or (919) 858-9898, ext. 111 if you have any questions or require additional information.

Sincerely,

Duncklee & Dunham, P.C.

Alec N. Dziwanowski, G.I.T.

Staff Geologist II

Richard A. Kolb, L.G.

Senior Geologist

North Carolina License No. 1153

Senior Peer Review

Andrew M. Rodak, P.E.

al mile

Senior Engineer/Director of Engineering

North Carolina No. 24576

Attachment: Revised Preliminary Site Assessment Report

p:\ncdot-geoenv\201939 - beaufort and martin counties phase ii\reports\report #1 - parcel 65\text\psa, parcel 65, r-2511 - 19266.docx



## **Table of Contents**

1	Introduction					
2	Hist	tory	1			
3	Met	thods	1			
	3.1	Geophysics	2			
	3.2	Soil Borings	2			
	3.3	Groundwater	3			
4	Res	sults	3			
	4.1	Geophysics	3			
	4.2	Soil Borings	3			
	4.3	Groundwater	3			
5	Con	nclusions	4			
	5.1	Geophysics	4			
	5.2	Soil Sampling	4			
	5.3	Groundwater Sampling	4			
6	Rec	commendations	4			
		Tables				
		Tables				
	1	Coordinates of Soil Borings				
	2 3	Summary of Soil Screening and Soil Test Results Summary of Groundwater Test Results				
	3	Summary of Groundwater Test Results				
		Eigen				
		Figures				
	1	Site Topographic Map				
	2	Site Map				
	3 4	Site Map with Results				
	4	Legend for Plan Sheet Figures				
		A non our disease				
		Appendices				
	A	Photographic Log				
	В	Boring Logs				
	C	Geophysical Survey Report				
	D	Laboratory Reports				



## Revised Preliminary Site Assessment Report Parcel 65

US 17 North of NC 171 to Multi-lanes South of Williamston 8889 U.S. Highway 17 North Beaufort County, North Carolina TIP Number R-2511 WBS Number 35494.1.1 NCDOT Parcel No. 65 Beaufort County PIN 5770-06-4184 June 14, 2019

### 1 Introduction

Duncklee & Dunham, P.C. (Duncklee & Dunham) conducted a Preliminary Site Assessment (PSA) of the referenced site located on the western side of U.S. Highway 17 (US 17) north of Washington in Beaufort County, North Carolina (Figures 1 and 2). The North Carolina Department of Transportation (NCDOT) plans to widen the two-lane portion of US 17 between Washington and Williamston, North Carolina. Our work is consistent with the NCDOT's *Request for Technical and Cost Proposal* dated March 5, 2019 and our *Revised Technical and Cost Proposal* dated May 14, 2019. The objective of this work was to assist the NCDOT – Geotechnical Engineering Unit with identifying potential environmental concerns within the rights-of-way and/or easements of the above-referenced site. Our services included a geophysical survey to identify subsurface metallic features such as underground storage tank (UST) systems, and the advancement of nine soil borings to test for the presence of contaminants in the areas where the new roadway will be constructed, along rights-of-way for NCDOT and at new utility easements.

### 2 History

The NCDOT prepared a Hazardous Materials Report dated November 14, 2011 that identified the site as a former Wynn's Gulf gasoline station, now converted to a private residence. NCDOT determined that three USTs were reportedly filled with concrete and closed in-place. After review of the incident list of the UST Section of the North Carolina Department of Environment and Natural Resources (NCDENR, now the North Carolina Department of Environmental Quality – NCDEQ), the NCDOT determined that there were no known incidents associated with the site.

#### 3 Methods

Duncklee & Dunham called NC811 on March 26, 2019 and requested utilities to be marked in the areas of investigation. NC811 notified the Beaufort County Water Department, USIC Locating Services, CenturyLink, MCNC, Piedmont Natural Gas, Suddenlink Communications, and the City of Washington. The clearance was valid through April 16, 2019.

Duncklee & Dunham reviewed regulatory records on NCDEQ's Laserfiche website and did not find records for this parcel. During a site reconnaissance, Duncklee & Dunham did not observe evidence of past or present hydraulic lifts or drains in a storage shed present in the right of way, west of the residence. Duncklee & Dunham interviewed Sandra Wynne, owner of the property, and she stated that the three USTs were formerly used to store gasoline and kerosene. She was not aware of when the tanks were installed or closed out.



Revised Preliminary Site Assessment Report
R-2511 Parcel 65
US 17 North of NC 171 to Multi-lanes South of Williamston
Beaufort County, North Carolina
June 14, 2019
Page 2 of 4

### 3.1 Geophysics

ESP Associates (ESP), under contract to Duncklee & Dunham, conducted geophysical survey at the site on April 1, 5, and 6, 2019. ESP used a Geonics EM61 MK2® metal detector with a DGPS instrument to locate buried metal objects, and then used a Sensors and Software Noggin GPR® instrument with a 250 MHz antenna to image selected anomalies. ESP traced underground lines using a Fisher Gemini-3® conduction tool.

## 3.2 Soil Borings

Troxler Geologic Services, Inc. (Troxler), under contract to Duncklee & Dunham, used a Geoprobe® equipped with direct-push technology to advance nine soil borings, nos. B-1 through B-9 (Photograph No. 1, Appendix A) on April 8, 2019. The locations of these borings are shown on Figure 2. Troxler advanced B-1 through B-5 near the three USTs beneath a concrete pad east of the residence (Photograph No. 2), B-6 and B-7 adjacent to the former location of the dispensing island beneath the carport (Photograph No. 3), and B-8 and B-9 near a heating oil UST west of the residence (Photograph No. 4). Troxler advanced borings B-1, -2, -3, -6, and -8 to a depth of 8 feet below land surface (bls) and the remaining borings to a depth of 4 feet bls. We encountered the water table at a depth of approximately 4 feet bls. Duncklee & Dunham used a Trimble Geo 7x® handheld data collector to determine the locations and elevations of each boring. Approximate Northings, Eastings, and elevations above sea level for these borings are shown in Table 1. Duncklee & Dunham contacted Tiffany Puett, Support Specialist with Duncan-Parnell, to inquire about the difference in elevation between B-16 and the other borings advanced on the site. Ms. Puett stated that this elevation difference is due to a reduction in vertical accuracy caused by the carport canopy that was present above B-6.

Troxler collected soil samples in new acetate sleeves, each 4 feet long. A majority of the soil samples were comprised of dark brown, clayey sand and light brown, sandy, silty clay. Boring logs are provided in Appendix B. Duncklee & Dunham collected representative samples of native material at selected intervals in each soil boring and stored the samples in twin Ziploc® bags. After allowing one of the bags to sit untouched in the sun and the other in the shade for approximately 15 minutes, we used a photoionization detector (PID) to screen the headspace in each bag left in the sun for volatile organic compounds (VOCs). We recorded the soil-screening results in the field log. Table 2 summarizes the screening results. The soil samples collected above the water table were not stained and did not exhibit petroleum odors except for the samples from B-6, which exhibited petroleum odors with increasing concentration from 0.5 feet to 8 feet bls. The PID readings of these soil samples ranged from 0.0 to 25.0 parts per million (ppm). The PID readings of the samples collected from 7 to 8 feet bls did not exceed 24.6 ppm, except the reading taken from B-6 at 7.5 feet bls, which was 363 ppm. This sample exhibited a petroleum odor.

Duncklee & Dunham collected a soil sample from B-6 at 3 feet bls to be tested in the laboratory because, of all the samples above the water table, this sample exhibited the highest concentration of VOCs on the PID. We placed the soil sample in the other twin bag in a laboratory-supplied container, placed the container in a cooler with ice, and shipped the cooler under chain of custody to RED Lab, LLC (RED Lab) in Wilmington, North Carolina. The laboratory received the cooler and tested the sample for total petroleum hydrocarbons (TPH) – diesel range organics (DRO) and TPH – gasoline range organics (GRO) using Ultraviolet Fluorescence methodology.



Revised Preliminary Site Assessment Report
R-2511 Parcel 65
US 17 North of NC 171 to Multi-lanes South of Williamston
Beaufort County, North Carolina
June 14, 2019
Page 3 of 4

#### 3.3 Groundwater

The soil sample collected from B-6 below the water table at 7.5 feet bls exhibited an anomalous response on the PID. Therefore, Troxler constructed temporary monitoring well TW-1 in boring B-6 to a depth of 8 feet bls using Screen Point 16 groundwater sampling rods. Troxler screened the well from 4 to 8 feet bls. Duncklee & Dunham purged groundwater from the well using a peristaltic pump with a new length of low-density polyethylene tubing and silicon tubing for the pump head. Once the purge water appeared clear, Duncklee & Dunham sampled TW-1 with a peristaltic pump. We placed the groundwater sample in laboratory-supplied containers, placed the containers in a cooler with ice, and brought the cooler back to our office under chain of custody. A courier for Pace National Laboratory (Pace) shipped the cooler by overnight express mail to their laboratory in Mt. Juliet, Tennessee. The laboratory tested the groundwater samples for VOCs according to EPA Method 6200B, semivolatile organic compounds (SVOCs) according to EPA Method 625, and volatile petroleum hydrocarbons (VPH) according to the method of the Massachusetts Department of Environmental Protection (MADEP). In accordance with NCDEQ guidance, Duncklee & Dunham discharged the purge water on the ground around TW-1 once we had collected the groundwater sample.

#### 4 Results

### 4.1 Geophysics

ESP's *Geophysical Survey* report dated May 6, 2019 is provided in Appendix C. ESP identified the presence of four probable USTs on the site. The three USTs on the eastern side of the residence had capacities of approximately 900 gallons each and were located approximately 2 feet bls. The fourth UST, on the western side of the house, had a capacity of approximately 300 gallons and was located approximately 1.5 feet bls. ESP used ground penetrating radar to confirm the locations of these USTs. ESP used a conduction tool to locate the underground propane line that penetrated the ground on the northern side of the house and extended to an aboveground storage tank used to store propane north of the residence.

### 4.2 Soil Borings

Table 2 and Figure 3 summarize the laboratory results for the soil sample collected from soil boring B-6. The laboratory report is in Appendix D. RED Lab did not detect TPH-GRO in the sample and detected TPH-DRO at a concentration of 1.9 milligrams per kilogram (mg/kg). This concentration does not exceed the action level of 100 mg/kg established by NCDEQ. RED Lab identified the hydrocarbon fingerprint of the TPH-DRO in B-6 as "very degraded diesel," which is indicative of diesel that has had a substantial amount of time to degrade.

### 4.3 Groundwater

Table 3 and Figure 3 summarize the laboratory results for the sample collected from TW-1. Pace detected 16 petroleum constituents in this groundwater sample; the concentrations of six analytes exceeded the respective North Carolina groundwater quality standards promulgated in Title 15A, Subchapter 2L, Section .0202 of the North Carolina Administrative Code (15A NCAC 2L .0202; the "2L standards"). The concentrations did not exceed the respective Gross Contamination Levels.



Revised Preliminary Site Assessment Report
R-2511 Parcel 65
US 17 North of NC 171 to Multi-lanes South of Williamston
Beaufort County, North Carolina
June 14, 2019
Page 4 of 4

#### 5 Conclusions

### 5.1 Geophysics

ESP identified four probable USTs on Parcel 65. The three the USTs on the eastern side of the residence had capacities of approximately 900 gallons each, and the fourth UST on the western side of the residence had a capacity of approximately 300 gallons.

## 5.2 Soil Sampling

The soil sample from B-6 did not exhibit TPH-DRO at a concentration that exceeded NCDEQ's action level. Duncklee & Dunham did not detect petroleum odors or observe stains in the other soil samples collected above the water table. We do not have evidence that soil on the site exhibits petroleum constituents at concentrations that exceed the action levels established by NCDEQ.

### 5.3 Groundwater Sampling

Pace detected six analytes at concentrations that exceeded the respective 2L Standards in the groundwater sample collected from TW-1. Most of the exceedances were VOCs and VPH, which suggests that a majority of the contaminants were derived from a low boiling point fuel such as gasoline that were stored in the USTs at the site. The estimated extent of contamination is shown on Figure 3. The shape of the plume reflects what we estimate is the direction of groundwater flow.

### 6 Recommendations

Duncklee & Dunham recommends 1) closing by removal the two UST systems at the site in accordance with NCDEQ guidance to facilitate widening of the roadway and right of way, and 2) submitting this report to the Washington Regional Office of the NCDEQ.



# **Tables**

## Table 1 Coordinates of Soil Borings Parcel 65

Beaufort County, North Carolina TIP No. R-2511; WBS No. 35494.1.1

Boring	Northing	Easting	Elevation
Identification	(feet)	(feet)	(feet asl)
B-1	706187.495	2570644.385	46.251
B-2	706181.266	2570646.662	46.036
B-3	706175.142	2570648.700	45.561
B-4	706185.386	2570639.320	46.066
B-5	706171.420	2570643.066	46.499
B-6	706178.732	2570631.056	30.721
B-7	706170.056	2570636.701	43.373
B-8	706125.905	2570574.061	45.012
B-9	706116.332	2570575.900	44.777

## Notes:

Coordinate system NAD83 NC State Plane - Survey Feet

GPS data collected using a Trimble Geo 7x handheld data collector

GPS data are approximate

## Table 2 Summary of Soil Screening and Soil Test Results Parcel 65

Beaufort County, North Carolina TIP Number R-2511; WBS No. 35494.1.1

Soil Screening Results						
Boring Identification	Depth (feet bls)	PID Reading (ppm)				
	1	0.0				
B-1	3	0.0				
	7	2.8				
	1	0.1				
B-2	2	0.1				
	7	24.6				
	1	1.0				
B-3	3.5	0.3				
	7.5	0.4				
B-4	2	2.0				
D-4	3	2.7				
B-5	1.5	4.2				
<b>D-</b> 3	3	0.5				
	1.5	0.6				
B-6	3*	25.0				
	7.5	363				
B-7	2	3.1				
D-7	3.5	2.1				
	1	2.2				
B-8	3	0.2				
	8	0.6				
B-9	2	0.3				
D-9	3	0.3				
	Soil Test Results					
Sample Identification	TPH-GRO (mg/kg)	TPH-DRO (mg/kg)				
B-6	< 0.5	1.9				

#### Notes

Soil sample and PID data collected on April 8, 2019

\* - Sample selected from this interval for laboratory testing

TPH-GRO - Total Petroleum Hydrocarbons-Gasoline Range Organics

TPH-DRO - Total Petroleum Hydrocarbons-Diesel Range Organics

NCDEQ Action Level for TPH-GRO - 50 mg/kg

NCDEQ Action Level for TPH-DRO - 100 mg/kg

mg/kg - Milligrams per kilogram

bls - Feet below land surface

ppm - Parts per million

PID - Photoionization detector

Result in bold exceeds the report limit

Results shaded in blue were collected from below the water table

<# - Analyte not detected at a concentration that exceeds the reporting limit shown

# Table 3 Summary of Groundwater Test Results Parcel 65

Beaufort County, North Carolina TIP No. R-2511; WBS No. 35494.1.1

	Sample Id	entification $\rightarrow$	TW-1	1	
Analyte	2L Standard	GCL	Value	Q	
Volatile C	Organic Compour	ids by EPA Meth	od 6200B		
n-Butylbenzene	70	6,900	14.9		
sec-Butylbenzene	70	8,500	11.8		
tert-Butylbenzene	70	15,000	0.800	J	
Ethylbenzene	600	84,500	23.5		
Isopropylbenzene	70	25,000	11.7		
p-Isopropyltoluene	NE	NE	6.58		
Naphthalene	6	6,000	48.2		
n-Propylbenzene	70	30,000	27.7		
1,2,4-Trimethylbenzene	400	28,500	492		
1,3,5-Trimethylbenzene	400	25,000	201		
Xylenes, total	500	85,500	266		
Semivolatile	e Organic Compo	ounds by EPA M	ethod 625.1		
Naphthalene	6	6,000	13.9		
Phenol	30	30,000	3.10	J	
Volatile Petroleum Hydrocarbons by MADEP Method					
C5-C8 Aliphatics	400	NE	1,310		
C9-C12 Aliphatics	700	NE	2,250		
C9-C10 Aromatics	200	NE	3,540		

## Notes:

Units are  $\mu$  g/L

Sample collected on April 8, 2019

2L Standard - North Carolina Groundwater Quality Standard (15A NCAC 2L .0202)

GCL - North Carolina Gross Contamination Levels for groundwater

Result in bold exceeds the reported detection limit

Result with shaded cell exceeds the 2L Standard

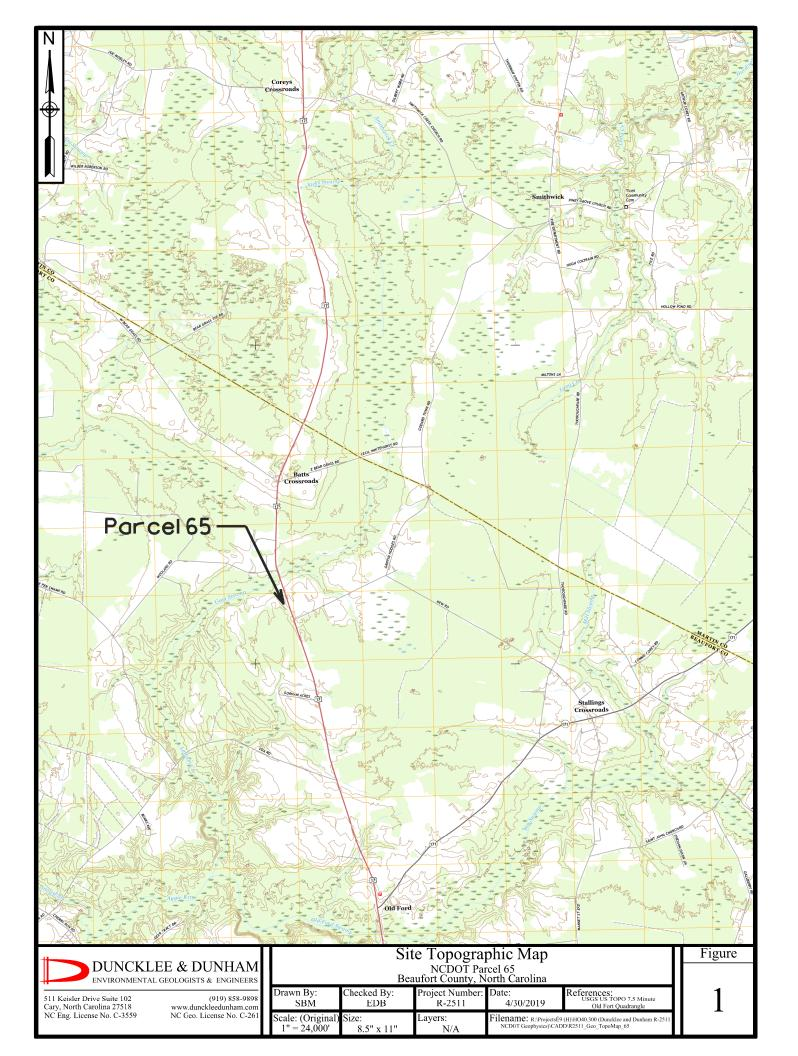
MADEP - Massachusetts Department of Environmental Protection

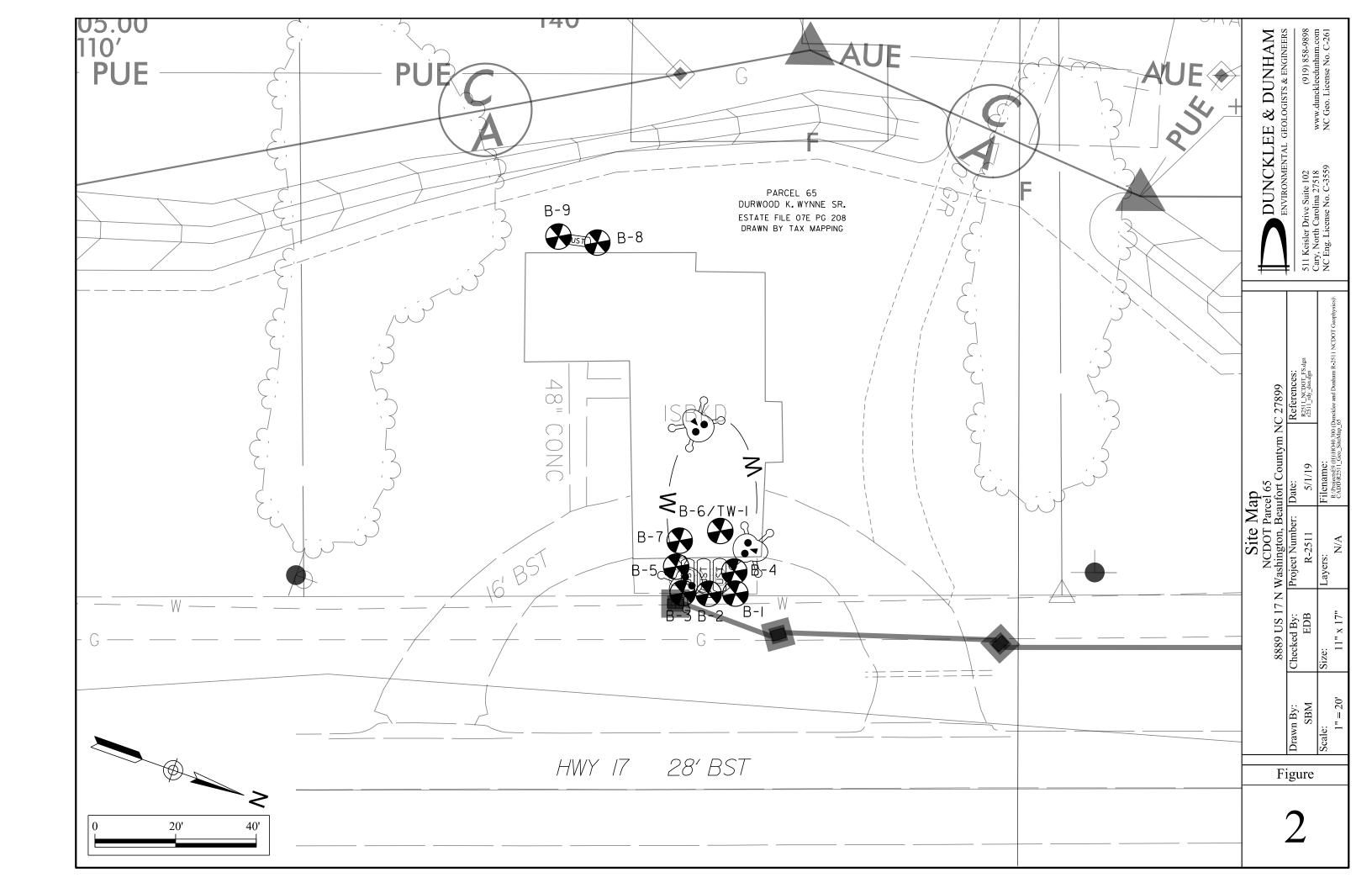
NE - Not Established

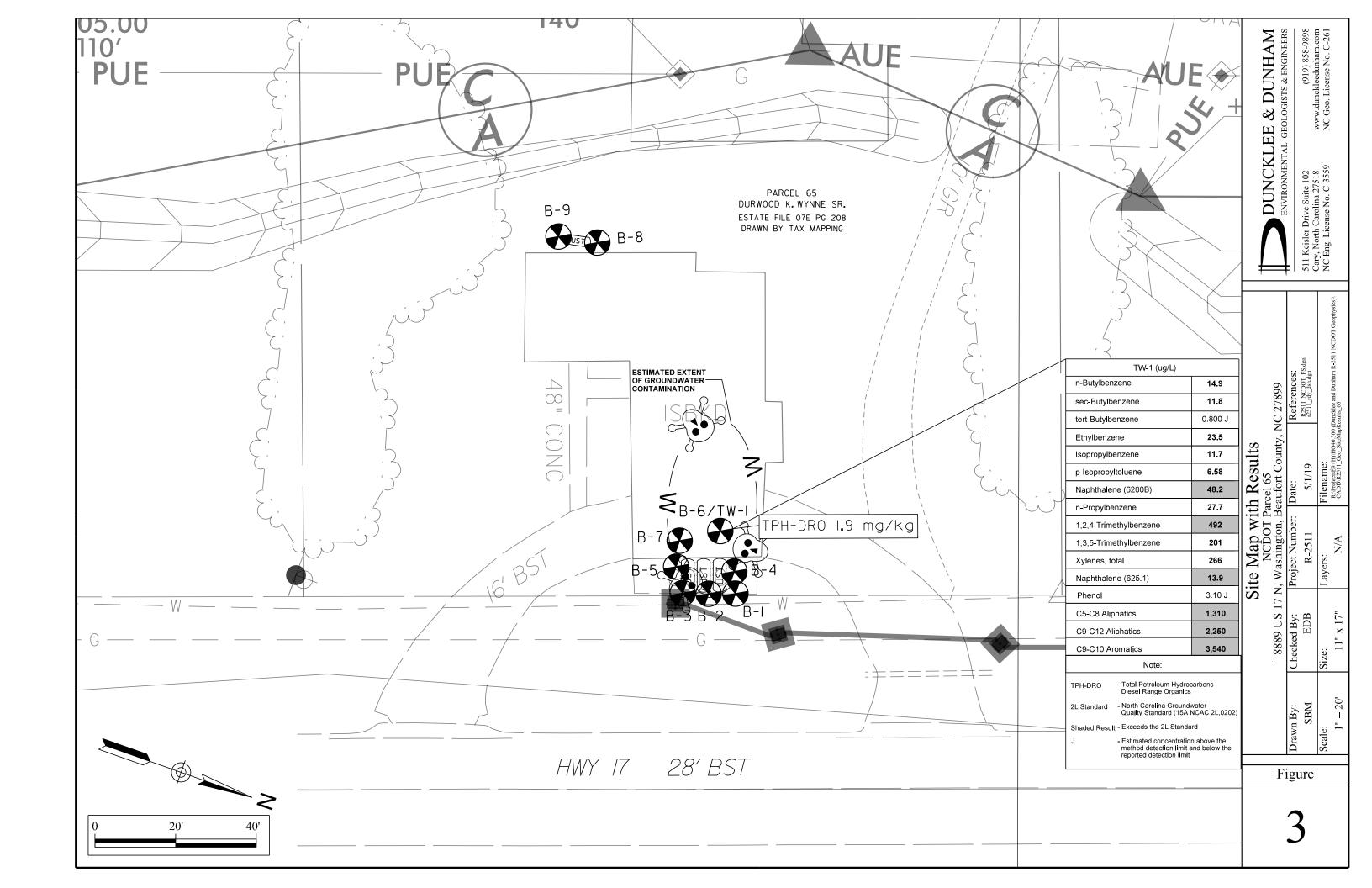
Q - Qualifier

 $J\,$  - Estimated concentration above the method detection limit and below the reported detection limit

# Figures







## STATE OF NORTH CAROLINA, DIVISION OF HIGHWAYS PLAN SHEET SYMBOLS \*S.U.E. = Subsurface Utility Engineering CONVENTIONAL Note: Not to Scale

BOUNDARIES AND PROPERT	<b>Y</b> :	PAUL BOADS. Note: Not to S	Scale *S.	.U.E. = Subsurface Utility Engineering		WATER:	
Sidle Lille		KAILKOADS:				Water Manhole —	W
County Line		Standard Gauge ————	CSX TRANSPORTATION	Hedge — Woods Line — — — — — — — — — — — — — — — — — — —		Water Meter —	0
Township Line —		RR Signal Milepost ————————————————————————————————————	WILEPOST 35			Water Valve —————	⊗
City Line		Switch —	SWITCH	Orchard —		Water Hydrant —	
Reservation Line		RR Abandoned ————		Vineyard —	Vineyard	U/G Water Line LOS B (S.U.E*)	
Property Line		RR Dismantled —————		EXISTING STRUCTURES:		U/G Water Line LOS C (S.U.E*)	
Existing Iron Pin				MAJOR:		U/G Water Line LOS D (S.U.E*)	
Computed Property Corner		RIGHT OF WAY & PROJECT C	ONTROL:	Bridge, Tunnel or Box Culvert ————	CONC	Above Ground Water Line	A/G Water
Property Monument	<u>.</u>	Secondary Horiz and Vert Control Point ——	•	Bridge Wing Wall, Head Wall and End Wall -	) CONC WW (	Above Ground Water Line —————	
Parcel/Sequence Number —		Primary Horiz Control Point ————	Ò	MINOR:		TV:	
Existing Fence Line		Primary Horiz and Vert Control Point	•	Head and End Wall	CONC HW	TV Pedestal —————	
=		Exist Permanent Easment Pin and Cap	Ĭ	Pipe Culvert ————		TV Tower —	
Proposed Woven Wire Fence		New Permanent Easement Pin and Cap —	ž.	Footbridge>		U/G TV Cable Hand Hole —————	
Proposed Chain Link Fence		Vertical Benchmark —	×	Drainage Box: Catch Basin, DI or JB ———	СВ	U/G TV Cable LOS B (S.U.E.*)	tv
Proposed Barbed Wire Fence		Existing Right of Way Marker	$\triangle$	· ·	_	U/G TV Cable LOS C (S.U.E.*)	
Existing Wetland Boundary		,	$\Delta$			U/G TV Cable LOS D (S.U.E.*)	тү
Proposed Wetland Boundary		Existing Right of Way Line		Storm Sewer Manhole ———	G	U/G Fiber Optic Cable LOS B (S.U.E.*)	TV FO
Existing Endangered Animal Boundary —	EAB	New Right of Way Line	<del></del>	Storm Sewer —	s	U/G Fiber Optic Cable LOS C (S.U.E.*)	
Existing Endangered Plant Boundary	EPB	New Right of Way Line with Pin and Cap—	<b>─</b>	UTILITIES:		U/G Fiber Optic Cable LOS D (S.U.E.*)	
Existing Historic Property Boundary	——— нРВ————	New Right of Way Line with	•	POWER:			
Known Contamination Area: Soil		Concrete or Granite R/W Marker	<del></del>	Existing Power Pole ————————————————————————————————————	•	GAS:	_
Potential Contamination Area: Soil ———		New Control of Access Line with	<b>A</b>	Proposed Power Pole —	Α.	Gas Valve ————————————————————————————————————	
Known Contamination Area: Water		Concrete C/A Marker	<b>9 4</b>	Existing Joint Use Pole		Gas Meter ———————————————————————————————————	•
Potential Contamination Area: Water —		Existing Control of Access	<b>10</b>	Proposed Joint Use Pole —	Ă	U/G Gas Line LOS B (S.U.E.*)	
Contaminated Site: Known or Potential —		New Control of Access	<b>4</b>	Power Manhole	•	U/G Gas Line LOS C (S.U.E.*)	
		Existing Easement Line ——————	_		e N	U/G Gas Line LOS D (S.U.E.*)	
BUILDINGS AND OTHER CUI		New Temporary Construction Easement -	Е	Power Line Tower	<u> </u>	Above Ground Gas Line ————	A/G Gas
Gas Pump Vent or U/G Tank Cap ———		New Temporary Drainage Easement ——	TDE	Power Transformer	Ø	SANITARY SEWER:	
Sign —		New Permanent Drainage Easement ——	PDE	U/G Power Cable Hand Hole			
Well —		New Permanent Drainage / Utility Easement	DUE	H-Frame Pole	•••	Sanitary Sewer Manhole	
Small Mine		New Permanent Utility Easement	PUE	U/G Power Line LOS B (S.U.E.*)		Sanitary Sewer Cleanout	
Foundation —		New Temporary Utility Easement	TUF	U/G Power Line LOS C (S.U.E.*)		U/G Sanitary Sewer Line ——————	
Area Outline		New Aerial Utility Easement ————		U/G Power Line LOS D (S.U.E.*)	Р	Above Ground Sanitary Sewer ————	
Cemetery		, , , , , , , , , , , , , , , , , , ,	AGE	TELEPHONE:		SS Forced Main Line LOS B (S.U.E.*) ———	FSS
Building —		ROADS AND RELATED FEATUR	PES.	TELETTIONE.		SS Forced Main Line LOS C (S.U.E.*)———	
School -		Existing Edge of Pavement		Existing Telephone Pole ————	-•-	SS Forced Main Line LOS D (S.U.E.*)——	FSS
Church —	— <del></del>	Existing Curb ———		Proposed Telephone Pole ————	<b>-O</b> -		
Dam —				Telephone Manhole	•	MISCELLANEOUS:	
HYDROLOGY:		Proposed Slope Stakes Cut		Telephone Pedestal ——————	Ⅱ	Utility Pole ————————————————————————————————————	
Stream or Body of Water —		Proposed Slope Stakes Fill ——————————————————————————————————		Telephone Cell Tower —————	,基,	Utility Pole with Base —————	
Hydro, Pool or Reservoir ————————————————————————————————————		Proposed Curb Ramp —————	CR	U/G Telephone Cable Hand Hole ———	HH	Utility Located Object ——————	0
Jurisdictional Stream		Existing Metal Guardrail ————————————————————————————————————		U/G Telephone Cable LOS B (S.U.E.*)		Utility Traffic Signal Box ——————	S
Buffer Zone 1	•••	Proposed Guardrail —————		U/G Telephone Cable LOS C (S.U.E.*)		Utility Unknown U/G Line LOS B (S.U.E.*)	
Buffer Zone 2 ———————————————————————————————————		Existing Cable Guiderail —————		U/G Telephone Cable LOS D (S.U.E.*)		U/G Tank; Water, Gas, Oil —————	
Flow Arrow		Proposed Cable Guiderail		U/G Telephone Conduit LOS B (S.U.E.*)		Underground Storage Tank, Approx. Loc. ——	UST
Disappearing Stream —		Equality Symbol ——————	•	U/G Telephone Conduit LOS C (S.U.E.*)		A/G Tank; Water, Gas, Oil	
Spring ————————————————————————————————————		Pavement Removal —————		. , ,		Geoenvironmental Boring ————	₩
Wetland —		VEGETATION:		U/G Telephone Conduit LOS D (S.U.E.*)		U/G Test Hole LOS A (S.U.E.*)	<b>⊙</b>
		Single Tree	- <del>(</del> :	U/G Fiber Optics Cable LOS B (S.U.E.*)		Abandoned According to Utility Records —	_
Proposed Lateral, Tail, Head Ditch ———	< FLOW	Single Shrub	- 0	U/G Fiber Optics Cable LOS C (S.U.E.*)——		End of Information ————	AATUR
False Sump ——————	$ \Leftrightarrow$			U/G Fiber Optics Cable LOS D (S.U.E.*)	T FO	Life of information ————————————————————————————————————	E.O.I.

(919) 858-9898 www.dunckleedunham.com NC Geo. License No. C-261 DUNCKLEE & DUNHAM ENVIRONMENTAL GEOLOGISTS & ENGINEERS

References:
NCDOT PLAN SHEET SYMBC
Microstation Cell, 12/2/2016 Legend for Plan Sheet Figures

NCDOT Parcel 65
Beaufort County, North Carolina
ed By: Project Number: Date: Refer 5/3/2019
Filename:
R:Projects #9 (H) HO40, 300 (Dunc CADD) R2511\_Goo\_Logend\_68 N/A Checked By: EDB Drawn By: SBM Scale: N/A

Figure

# Appendix A

## PHOTOGRAPHIC LOG



**Client Name:** 

NCDOT-GeoEnvironmental

**Site Location:** 

R-2511 Parcel 65; Beaufort County, North Carolina

Project No.

201939

Photo No.

**Date:** 4/8/19

**Direction of Photo:** 

Northwest



Soil boring B-1, which was advanced using a Geoprobe<sup>®</sup>. U.S. Highway 17 is to the right. Ben Troxler of Troxler Geologic Services is pictured.



Photo No.

**Date:** 4/8/19

**Direction of Photo:** 

Southwest

## **Description:**

The three USTs (outlined in pink) and the vent pipe identified by ESP Associates along the eastern side of the residence.



## PHOTOGRAPHIC LOG



**Client Name:** 

NCDOT-GeoEnvironmental

**Site Location:** 

R-2511 Parcel 65; Beaufort County, North Carolina

Project No.

201939

**Photo No. Date:** 3 4/8/19

**Direction of Photo:** 

Northeast

## **Description:**

Soil borings B-6 and B-7 advanced adjacent to the former dispensing island beneath the carport. U.S. Highway 17 is in the background.




**Photo No. Date:** 4 4/8/19

## **Direction of Photo:**

Southeast

## **Description:**

The heating oil UST identified by ESP Associates (outlined in pink) along the western side of the residence.



# Appendix B



I. D. Number	B-1	Purpose	Soil Boning
Project Name	Beaufart of Martin Co. PII - Site 6	Contractor	Troxter Geologic
Project No.	20439	Registration No.	2511
Geologist	Alei Dziwanowski	Driller	Ben Troxter
Start Date	4/8/19 Complete Date 4/8/19	Equipment	Geoprobe

Drilling Method	Direct-push
Comments	wit at: 4"
	Direct-push wit at: 4' Petroleum odors noted from 6.5-8' bts, no odor/staining elsewhere
	Collected soil from 7' to see where to pul we'll

				FID / PID
Well Const	ruction	Depth		(ppm)
Informa	ation	From - To (ft.)	Lithology	@ Depth (ft.)
Borehole Diameter		0-1.5	dark brown , clayey sand SAND light brown , sandy , sitty , CLAY light gray , sandy CLAY	0.0@1
Riser Type	WT @ 41	1.5-4.5	light brown, sandy, sitty, ally	0.003
Diameter	•	6.5-8	light gray, Sundy CLAY	2.80 7
Screen Type			3 3 1,	
Diameter				
Riser Interval				
Screen Interval				
Slot Size				
Grout Type				
Interval				
Bentonite Type				
Interval				
Filter Pack				
Interval				
Total Depth				
R.P. Elevation				
Datum				
Water Level 1	Information			
Date	W.L. Below R.P.			
		100		11

Petroleum odor?

no

no yes



I. D. Number	B-2	Purpose	Soil bonny
Project Name	Beaufort a Martin Co. PII - Sitel	Contractor	Troxler Geologic
Project No.	201939	Registration No.	2511
Geologist	Alce Dziwanowski	Driller	Ben Troxler
Start Date	4/8/14 Complete Date 4/8/19	Equipment	Geoprobe

Drilling Method Direct - push

Comments LT at: 41

Petroleum adors noted from 6.5-8 feet, no ador/Staining examere

Collected sail from 7' to see where to put well

			FID / PID
Well Construction Information	Depth From - To (ft.)		(ppm) @ Depth (ft.
Borehole Diameter	0-1.5 1.5-6.5 6.5-8	dark brown, dayey SAND light brown, Sandy, Sitty CLAY light gray, Bondy CLAY	0.1011
Riser Type Wie 4	1.5-6.5	light brown, Sandy, Sitty CLAY	0.1 @ 2' 24.6@ 7'
Diameter	6.5-8	light gray, Bandy CLAY	24.6@7
Screen Type			
Diameter			
Riser Interval			
Screen Interval			
Slot Size			
Grout Type			
Interval			
Bentonite Type			
Interval			
Filter Pack			
Interval			
Total Depth			
R.P. Elevation			
Datum			
Water Level Information			
Date W.L. Below R.P			

Petroleum odor? no no

yes



I. D. Number	B-3	Purpose	Soil buring
Project Name	Beaufort & Martin Co Site 6	Contractor	Troxler Greologic
Project No.	201939	Registration No.	2511
Geologist	Alec Dziwanowski	Driller	Ben Truxler
Start Date	4/8/19 Complete Date 4/8/19	Equipment	Geoprobe

Drilling Method direct-push,

Comments wit at : 4'

Petroteum odors moted at 4.5-8' bls, no odors/staining elsewhere collected Sal from 7.5' to see where to put well

			FID / PID
Well Construction Information	Depth From - To (ft.)		(ppm)  @ Depth (ft.)
Borehole Diameter	0-1.5	light brown, Clayey SAND light brown, Sandy Sitty CLAY light gray, Sandy CLAY	1.00 1
Riser Type VIC4	1.5-6.5	light brown, Sandy Sitty CLAY	0.3@3.5
Diameter	6.5-8	light gray, Soundy CLAY	0.4@7.5
Screen Type			
Diameter			
Riser Interval			
Screen Interval			
Slot Size			
Grout Type			
Interval			
Bentonite Type			
Interval			
Filter Pack			
Interval			
Total Depth			
R.P. Elevation			
Datum			
Water Level Information			
Date W.L. Below R	.Р.		

Petroleum odor? no

> no yes



I. D. Number	B-4	Purpose	Soil bonna
Project Name	Beaufort & Martin Co Site 6	Contractor	Troxler Geologic
Project No.	201939	Registration No.	2511
Geologist	Alec Dziwanowski	Driller	Ban Troxler
Start Date	4/8/19 Complete Date 4/8/19	Equipment	Creoprobe

Drilling Method direct-push

Comments WT at: 4

Phetroleum adors/Staining not observed

								FID / PID
Well Construction Information		Depth From - To (ft.)	Lithology			(ppm)  @ Depth (ft.)		
Borehole Diameter		0.0-0.5	concre	te			CLAY > bag 1	NA
Riser Type		0.5-4	light	brown,	Sand	Sitty	CLAY & bag 1	2.002
Diameter			J				bag 2	2.7 8 3
Screen Type							J	
Diameter								
Riser Interval								
Screen Interval								
Slot Size								
Grout Type								
Interval								
Bentonite Type								
Interval								
Filter Pack								
Interval								
Total Depth								
R.P. Elevation								
Datum								
Water Leve	el Information							
Date	W.L. Below R.P.							

Actrolaum oder?

no



I. D. Number	B-5	Purpose	Soil boning
Project Name	Beaufort & Martin Co Site 4	Contractor	Troxter Géologie
Project No.	201939	Registration No.	2511
Geologist	Alec Deiwanowski	Driller	Ben Troxler
Start Date	4/8/19 Complete Date 4/8/19	Equipment	Geophobe

Drilling Method direct - push

Comments wt @ 41

petroleum odors/staing not observed

				FID / PID
Well Con	struction	Depth		(ppm)
Information		From - To (ft.)		@ Depth (ft.)
Borehole Diameter		0-0.5	Concrete light brown, Sandy, sitty CLAY & bag 1 bag 2	NA
Riser Type		0.5-4	light brown, Sandy silty CLAY > bgg 1	4.201.
Diameter			bag 2	0.503
Screen Type			J	
Diameter				
Riser Interval				
Screen Interval				
Slot Size				
Grout Type				
Interval				
Bentonite Type				
Interval				
Filter Pack				
Interval				
Total Depth				
R.P. Elevation				
Datum				
Water Level	Information			
Date	W.L. Below R.P.			
			,	

Odor? NO

no



Project No. 201939		Purpose Contractor Registration No. Driller Equipment	Soil born Troxter b 2511 Ben Troxt Geoplobe		pling
constructed TW	odors - 0	15-4 Stronger odor-4-7, to Sec where to put well exted gw Sampre at 149	Screen point Strongest i 50 at 7 bls	dor -9-8	Potrol
Information	From - To (ft.)	Lithology		@ Depth (ft.)	tdo
Borehole Diameter 2.15 "	0.0 -0.5	Concrete			no
Riser Type Sampling (WT @ 4) Diameter Screen Type Sampling rod Diameter Riser Interval Screen Interval Slot Size Grout Type Interval Bentonite Type Interval Filter Pack Interval Total Depth R.P. Elevation Datum Uand Surface Water Level Information Date W.L. Below R.P.	0.5-4	light brown, sundy, sithy orange brown, clay will light gray Sandy clay with the sampling	CLAY Stays	NA 3.3@7.51	Stight Strong
4/8/19 3.65					



I. D. Number	B-7	Purpose	Soil Buring
Project Name	Beautort & Martin Co Site 4	Contractor	Troxper Geologic
Project No.	201939	Registration No.	2511
Geologist	Alec Dziwanowski	Driller	Ban Troxter
Start Date	4/8/19 Complete Date 4/8/19	Equipment	Geophiac

Drilling Method direct - PUSh Comments wit & 41 No petroleum todors (Stains Observed

				FID / PID	
Well Construction Information		Depth		(ppm)	
		From - To (ft.)	Lithology	@ Depth (ft.)	
Borehole Diameter	•	0-0.5	light brown, sandy, sithy CLAY bag		
Riser Type		0.5-4	light brown, Sandy, sith CLAY & bag	3.1021	
Diameter			Span	12.183.5	
Screen Type			•		
Diameter					
Riser Interval					
Screen Interval					
Slot Size					
Grout Type					
Interval					
Bentonite Type					
Interval					
Filter Pack					
Interval					
Total Depth					
R.P. Elevation					
Datum					
Water Leve	el Information				
Date	W.L. Below R.P.				

Petroleum Odor?

NO

no



B-8 Soil boning I. D. Number Purpose Beaufort & Martin U. - Site 6 Inoxier Gleologic Project Name Contractor 201939 2511 Registration No. Project No. Alec Dziwanowski Ben Troxler Driller Geologist 4/8/19 4/8/19 Complete Date Start Date Equipment CKOPYOBE

Drilling Method Direct-push

Comments UT @ 11' with percented water table near land surface

Petroleum oder noted at 7-8 feet bis

Collected Scample at -8' bis to see if well is needed

FID / PID Depth Well Construction (ppm) @ Depth (ft.) Information From - To (ft.) 2.201 0-5 **Borehole Diameter** > bag 2 0.203 Riser Type light gray, sandy silty CLAY NA Diameter 5-7 7-8 0.68 Screen Type Diameter Riser Interval Screen Interval Slot Size Grout Type Interval Bentonite Type Interval Filter Pack Interval Total Depth R.P. Elevation Datum Water Level Information W.L. Below R.P. Date

Petroleum
Odor?
No
No

no yes



I. D. Number	B-9	Purpose	Soil banky
Project Name	Beaufort & Martin Co Site 6	Contractor	Troxler Greologic
Project No.	201939	Registration No.	2511
Geologist	Alec Downowski	Driller	Ben Troxler
Start Date	4/8/19 Complete Date 4/8/19	Equipment	Geophobe

Direct-push with perched water table near land Surface no petroleum adois/staining observed **Drilling Method** Comments

			FID / PID	
Well Con	struction	Depth	4	(ppm)
Information		From - To (ft.)	Lithology	@ Depth (ft.)
Borehole Diameter		0-2	dark brown, sandy sitty cuty	0.30 2
Riser Type		2-4	light brown, sundy, sitty CLAY	0.3 € 31
Diameter				
Screen Type				
Diameter				
Riser Interval				
Screen Interval				
Slot Size				
Grout Type				
Interval				
Bentonite Type				
Interval				
Filter Pack				
Interval				
Total Depth				
R.P. Elevation				
Datum				
Water Level	Information			
Date	W.L. Below R.P.			

Petroleum Odor?

> no NO

# Appendix C



May 6, 2019

Richard A. Kolb, L.G. Duncklee & Dunham, P.C. 511 Keisler Drive, Suite 102 Cary, North Carolina 27518

**Reference: REPORT ON GEOPHYSICAL SERVICES** 

NCDOT Project R-2511, Parcel 65, Durwood K Wynne Sr.

8889 US 17 North, Washington, North Carolina

ESP Project No. HO40.300

TIP Number: R-2511 WBS Number: 35494.1.1

County: Beaufort and Martin

Description: US 17 North of NC 171 to Multi-lanes South of Williamston in Beaufort

and Martin Counties

Dear Mr. Kolb:

ESP Associates, Inc. (ESP) is pleased to present this report to Duncklee & Dunham, P.C. (Duncklee & Dunham) on the geophysical services we provided for the referenced project. This work was performed under our subcontractor agreement dated January 28, 2019, as authorized by the Work Authorization dated March 26, 2019, and in accordance with our cost proposal to you dated April 26, 2019. The purpose of the work was to help identify possible underground storage tanks (USTs).

### 1.0 GEOPHYSICAL DATA COLLECTION

On April 1, 5 and 6, 2019, ESP performed geophysical studies at Parcel 65, located on the west side of US 17, north of Washington, North Carolina. The work consisted of metal detection using a Geonics EM61 MK2 instrument, obtaining the approximate locations of relevant site features using a DGPS instrument, collecting ground-penetrating radar (GPR) data over selected EM61 anomalies, and tracing a buried propane line with a Fisher Gemini-3 conduction tool.

The limits of the study area were based on NCDOT field staking and on the NCDOT MicroStation file provided by Duncklee & Dunham, and extended from the edge of the current roadway to the proposed permanent utility easement (PUE). Representative photographs of the geophysical findings are provided on Figure 1.

The EM61 data were collected over the accessible areas of the study area using a line spacing of approximately 3 feet. We used a Hemisphere XF101 differential GPS instrument (DGPS) connected to an Archer field computer to provide approximate locations of the EM61 data in real time. The DGPS instrument was also used to obtain the approximate location of site features that could affect the EM61 readings.

We compared the location of the EM61 responses to the location of site features and noted several anomalies that did not correspond to known features. We collected GPR data in three areas using a Sensors and Software Noggin GPR system with a 250 MHz antenna, as noted on Figures 2 and 3.

### 2.0 DATA ANALYSIS AND PRESENTATION

The EM61 data were gridded and contoured in Surfer to produce plan view contour maps of the early time gate response (Figure 2) and the differential response (Figure 3). The differential response is calculated by subtracting the response of the bottom coil from the response of the top coil of the EM61. Typically, the differential response diminishes the response from smaller, near-surface metallic objects, thus emphasizing the response from deeper and larger metallic objects, such as USTs. The DGPS locations of observed site features were superimposed on the EM61 contour maps so that anomalies caused by site features such as metal objects on the ground surface could be recognized. Figures 2 and 3 show the EM61 data and the site features that we observed and mapped in the field with DGPS; these figures do not necessarily show all existing site features.

The GPR data collected over the EM61 anomalies were reviewed in the field. The GPR data collected over the concrete pad on the east side of the house indicated 3 probable USTs that were approximately 14 feet combined width by at least 9.5 feet long and buried about 2.0 feet below the concrete surface (Figure 4, images A and B). The individual USTs appear to be about 4 feet diameter by 9.5 feet long, although the west end is undetermined due the location of a low brick wall.

The GPR data collected over the EM61 anomaly by the southwest corner of the house indicated one probable UST that was approximately 3 feet diameter by 6 feet in length and buried about 1.5 feet below ground surface (Figure 4, images C and D). The GPR data did not indicate the presence of abandoned USTs in the other areas.

The EM61 early time gate response and differential response were exported from Surfer as georeferenced images and attached to the NCDOT plan sheet in MicroStation (Figures 5 and 6). The legend for the NCDOT line types and symbols is shown on Figure 7.

### 4.0 SUMMARY AND CONCLUSIONS

Our review of the geophysical data collected for this project indicates the presence of 4 probable USTs within the PUE of Parcel 65. Three probable USTs are located on the east side of the house, beneath a concrete pad with 3 metal fill port covers. These USTs are each approximately 900 gallons in size. The fourth UST is located near the southwest corner of the house and is approximately 300 gallons in size.

## 5.0 LIMITATIONS

These services have been provided to Duncklee & Dunham in accordance with generally accepted guidelines for performing geophysical surveys. It is recognized that the results of geophysical surveys are non-unique and subject to interpretation. Further, the locations of data and features included in this report are approximate and were collected using a DGPS instrument. ESP makes no guarantee as to the accuracy of these locations.

Thank you for the opportunity to be of service on this project. Please contact us if you have any questions or need further information.

Sincerely,

ESP Associates, Inc.

Sund of

Edward D. Billington, PG Senior Geophysicist

SBM/EDB

Attachments: Figures 1-7



A. Three probable USTs marked on east side of house. The combined area of the USTs is approximately 14 ft x 9.5 ft, although the west side is undetermined due to presence of low brick wall.



C. Approximate location of line leading from propane AST to north side of house.



B. One probable UST marked near southwest corner of house. The probable UST is approximately 3 ft diameter x 6 ft long. The circle on the left side of the photo marks an apparent open fill port.

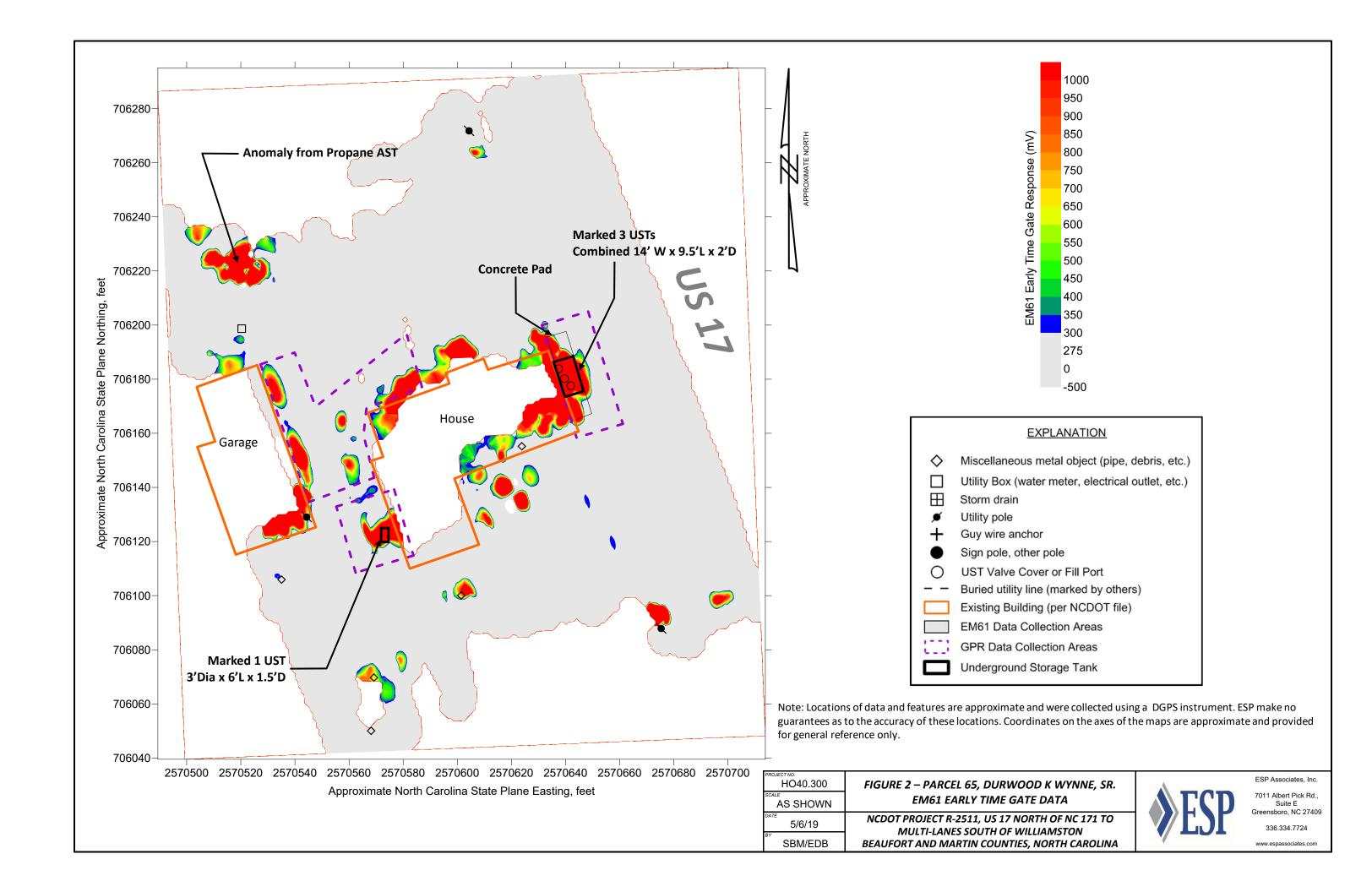
Ī	PROJECT NO. HO40.300
ŀ	SCALE
	N/A
	5/6/19
	SBM/EDB

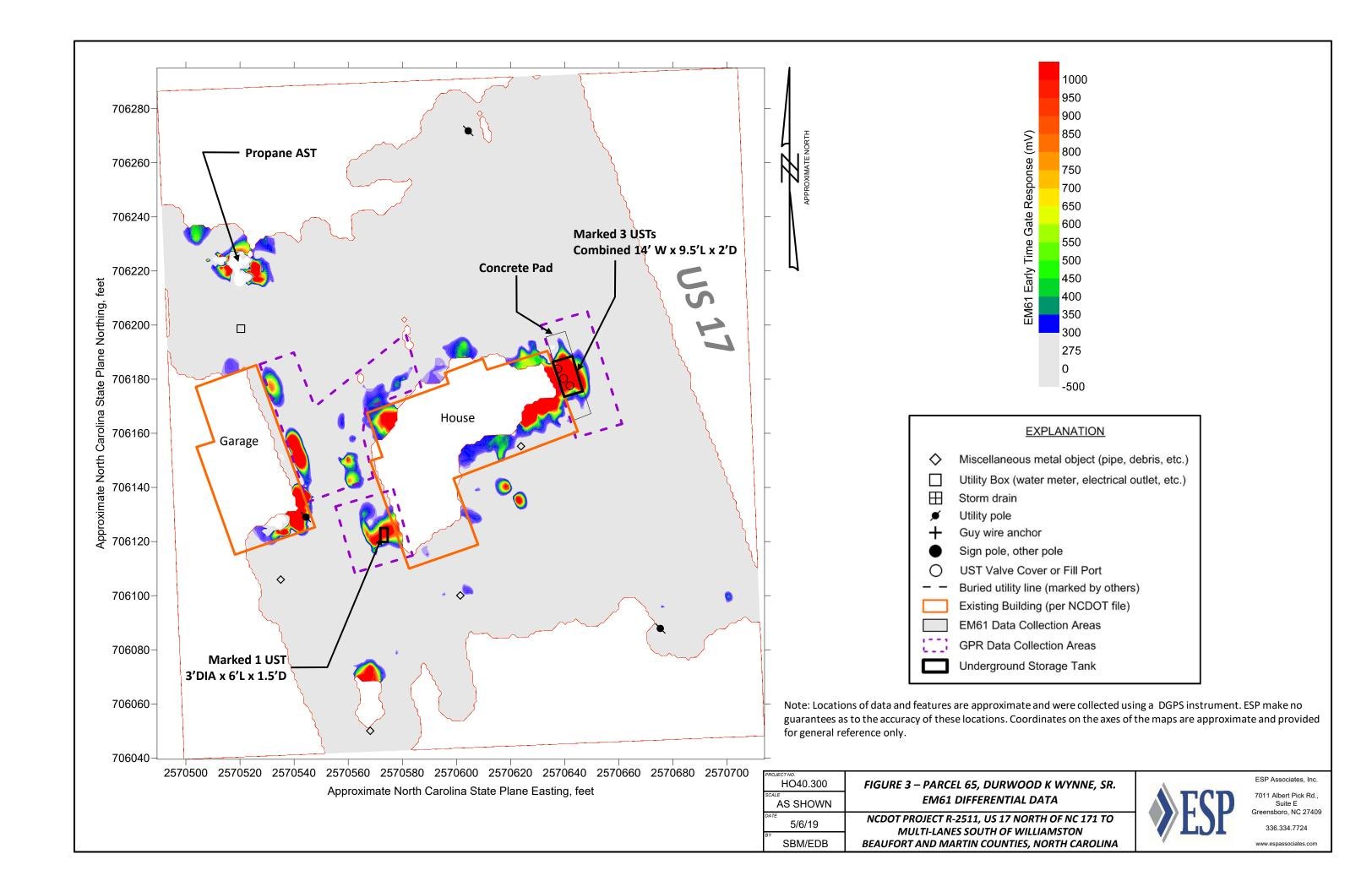
FIGURE 1 – PARCEL 65, DURWOOD K WYNNE, SR.
SITE PHOTOGRAPHS

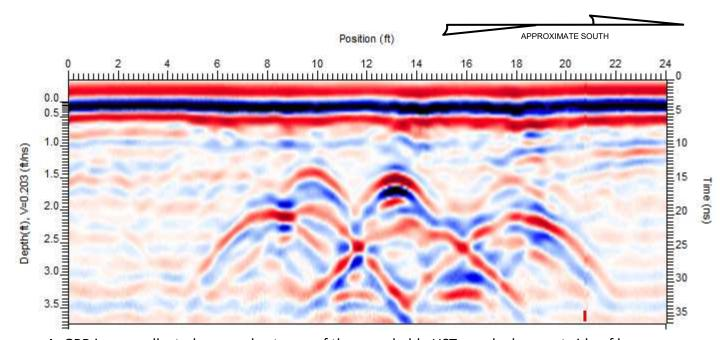
NCDOT PROJECT R-2511, US 17 NORTH OF NC 171 TO MULTI-LANES SOUTH OF WILLIAMSTON BEAUFORT AND MARTIN COUNTIES, NORTH CAROLINA



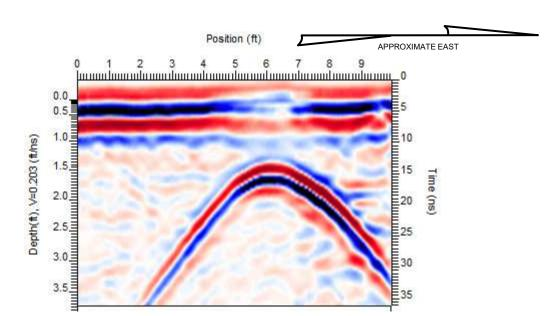
ESP Associates, Inc.
7011 Albert Pick Rd.,
Suite E
Greensboro, NC 27409
336.334.7724



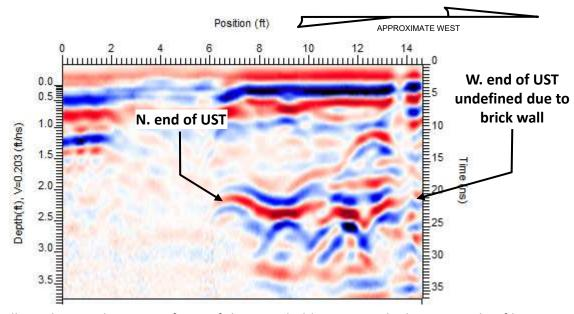




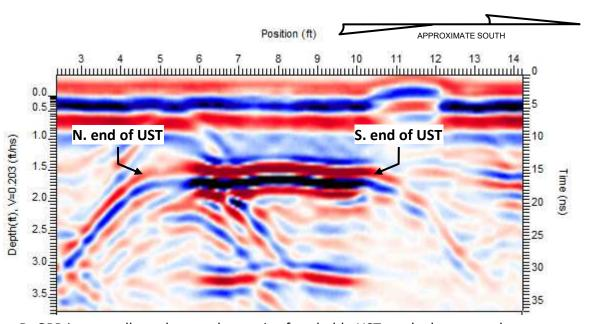
A. GPR image collected across short axes of three probable USTs marked on east side of house.



C. GPR image collected across short axis of probable UST marked near southwest corner of house.



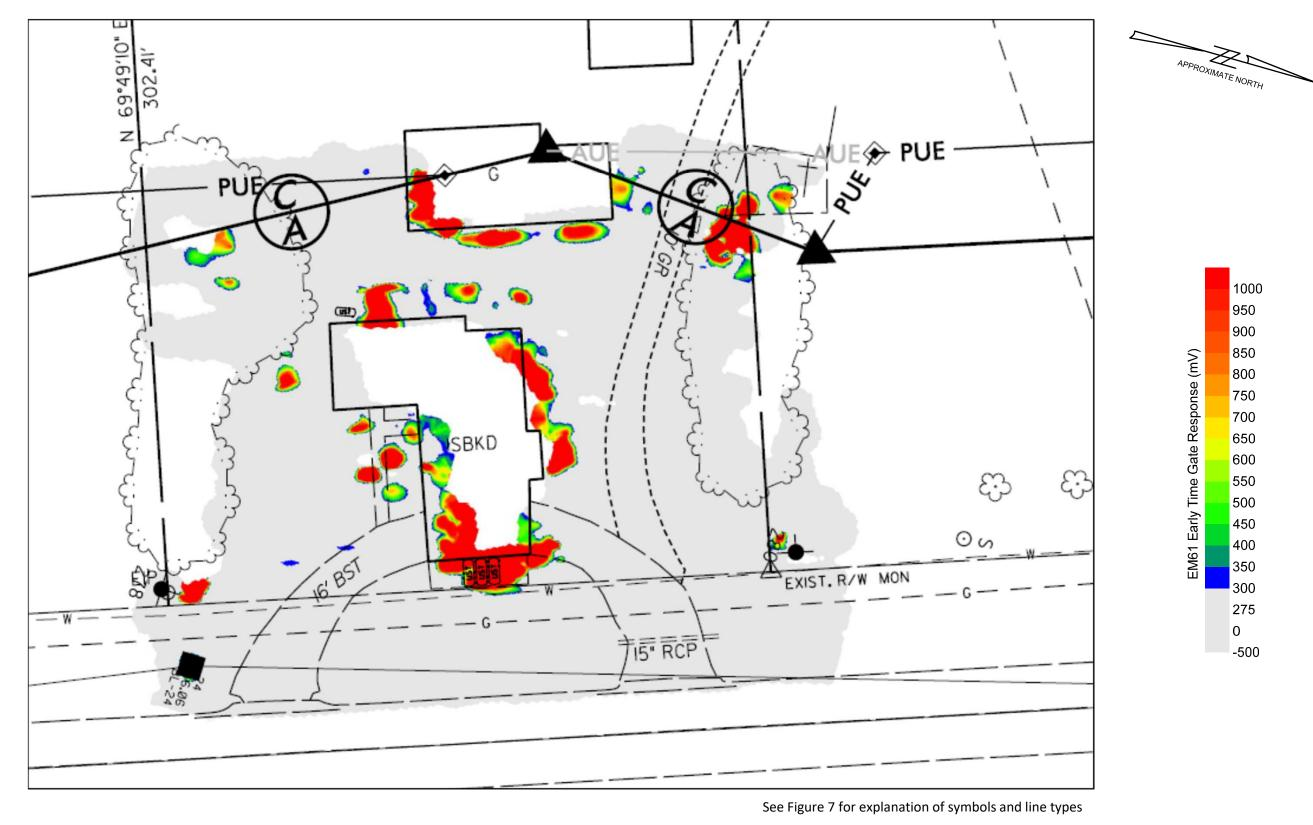
B. GPR image collected across long axis of one of three probable USTs marked on east side of house.



D. GPR image collected across long axis of probable UST marked near southwest corner of house.

PROJECT NO. HO40.300	FIGURE 4 – PARCEL 65, DURWOOD K WYNNE, SR.
AS SHOWN	GPR IMAGES OF PROBABLE USTS
5/6/19	NCDOT PROJECT R-2511, US 17 NORTH OF NC 171 TO MULTI-LANES SOUTH OF WILLIAMSTON
SBM/EDB	BEAUFORT AND MARTIN COUNTIES, NORTH CAROLINA






<u>List of NCDOT reference files</u>

R2511\_Geo\_Env.dgn

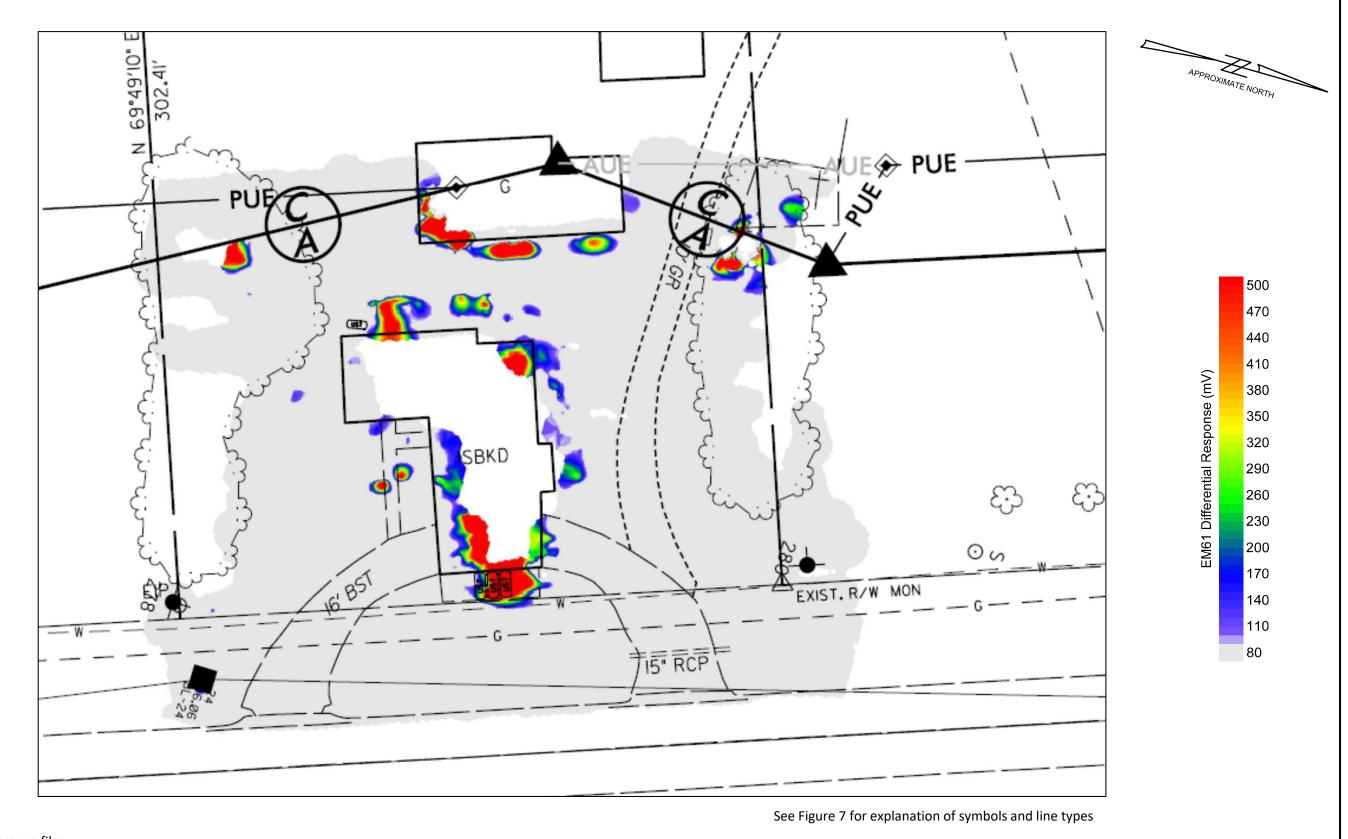
R2511\_NCDOT\_FS.dgn

R2511\_Rdy\_row.dgn



HO40.300	FIGURE 5 – PARCEL 65, DURWOOD K WYNNE, SR.
1" = 30'	EM61 EARLY TIME GATE DATA ON PLAN SHEET
5/6/19	NCDOT PROJECT R-2511, US 17 NORTH OF NC 171 TO MULTI-LANES SOUTH OF WILLIAMSTON
SBM/EDB	BEAUFORT AND MARTIN COUNTIES, NORTH CAROLINA





SBM/EDB

List of NCDOT reference files

R2511\_Geo\_Env.dgn

R2511\_NCDOT\_FS.dgn

R2511\_Rdy\_row.dgn



HO40.300	FIGURE 6 – PARCEL 65, DURWOOD K WYNNE, SR.
1" = 30'	EM61 DIFFERENTIAL DATA ON PLAN SHEET
5/6/19	NCDOT PROJECT R-2511, US 17 NORTH OF NC 171 TO MULTI-LANES SOUTH OF WILLIAMSTON
BY	WIGHT-LANES SOUTH OF WILLIAMSTON

BEAUFORT AND MARTIN COUNTIES, NORTH CAROLINA



				NA, DIVISION OF HIGHWA			
BOUNDARIES AND PROPERT	TV.	CONVENTION		AN SHEET SYMBO			
State Line	(Y:	Note: Not to S	cale *S.	S.U.E. = Subsurface Utility Engineering	1	WATER:	
						Water Manhole	- w
County Line — — — — — — — — — — — — — — — — — — —		RAILROADS:				Water Meter	
·		Standard Gauge ————	CSX TRANSPORTATION	Orchard —	- 8888	Water Valve	
City Line Reservation Line		RR Signal Milepost —	O WILEPOST 35	Vineyard —	Vineyard	Water Hydrant	
		Switch —	SWITCH	EXISTING STRUCTURES:		U/G Water Line LOS B (S.U.E*)	
, , , , , , , , , , , , , , , , , , , ,		RR Abandoned	<i>SWITCH</i> → → → →	MAJOR:		U/G Water Line LOS C (S.U.E*)	
Existing Iron Pin		RR Dismantled			COMC	U/G Water Line LOS D (S.U.E*)	
Property Corner		RIGHT OF WAY:		Bridge Wing Wall, Head Wall and End Wall		Above Ground Water Line	A/G Water
Property Monument		Baseline Control Point	•	MINOR:	,	TV:	
Parcel/Sequence Number		Existing Right of Way Marker	<b>X</b>	Head and End Wall —	- CONC HW	TV Pedestal —	— 🗆
Existing Fence Line			۵	Pipe Culvert	- ====	TV Tower	- ⊗
Proposed Woven Wire Fence	<del></del>	Existing Right of Way Line		•		U/G TV Cable Hand Hole	— <b>B</b>
Proposed Chain Link Fence	<del></del>	Proposed Right of Way Line				U/G TV Cable LOS B (S.U.E.*)	
Proposed Barbed Wire Fence	<del></del>	Proposed Right of Way Line with Iron Pin and Cap Marker	<del></del>	Drainage Box: Catch Basin, DI or JB	св	U/G TV Cable LOS C (S.U.E.*)	
Existing Wetland Boundary		Proposed Right of Way Line with	•	Paved Ditch Gutter	,	U/G TV Cable LOS D (S.U.E.*)	
Proposed Wetland Boundary		Concrete or Granite RW Marker	<del>-0</del>	Sionii Sewei Mannoje	<b>-</b> (S)	U/G Fiber Optic Cable LOS B (S.U.E.*)	
Existing Endangered Animal Boundary —		Proposed Control of Access Line with Concrete C/A Marker	<del></del>	Storm Sewer -	·s	U/G Fiber Optic Cable LOS C (S.U.E.*)	
Existing Endangered Plant Boundary —			~ ~	UTILITIES:		U/G Fiber Optic Cable LOS D (S.U.E.*)	
Existing Historic Property Boundary		Existing Control of Access	— <del>(8)</del>	POWER:			
Known Contamination Area: Soil	<u></u>	Proposed Control of Access —	<del></del>	Existing Power Pole	_ •	GAS:	
Potential Contamination Area: Soil		Existing Easement Line		Proposed Power Pole		Gas Valve	
Known Contamination Area: Water		Proposed Temporary Construction Easement -	E	Existing Joint Use Pole		Gas Meter —	•
Rnown Contamination Area: Water ————————————————————————————————————		Proposed Temporary Drainage Easement——		Proposed Joint Use Pole		U/G Gas Line LOS B (S.U.E.*)	
		Proposed Permanent Drainage Easement ——	PDE-	Proposed Joint Use Pole  Power Manhole		U/G Gas Line LOS C (S.U.E.*)	
Contaminated Site: Known or Potential —	000 000	Proposed Permanent Drainage / Utility Easement	t — DUE—			U/G Gas Line LOS D (S.U.E.*)	
BUILDINGS AND OTHER CUL		Proposed Permanent Utility Easement ———	PUE	Power Line Tower		Above Ground Gas Line	
Gas Pump Vent or U/G Tank Cap ———		Proposed Temporary Utility Easement	TUE	Power Transformer	<b>—</b> 🛮		
Sign —	•	Proposed Aerial Utility Easement —	AUE	U/G Power Cable Hand Hole	-	SANITARY SEWER:	
Well -				H-Frame Pole	- <b>-</b>	Sanitary Sewer Manhole	
Small Mine —		Proposed Permanent Easement with  Iron Pin and Cap Marker	<b>◆</b>	U/G Power Line LOS B (S.U.E.*)		Sanitary Sewer Cleanout	
Foundation —		ROADS AND RELATED FEATURE		U/G Power Line LOS C (S.U.E.*)		U/G Sanitary Sewer Line —	
Area Outline	— —	Existing Edge of Pavement		U/G Power Line LOS D (S.U.E.*)		Above Ground Sanitary Sewer	
Cemetery -	— <u> </u>	Existing Curb —		TELEPHONE:		SS Forced Main Line LOS B (S.U.E.*)	
Building		Proposed Slope Stakes Cut				SS Forced Main Line LOS C (S.U.E.*)——	
School —	_ =	Proposed Slope Stakes Cut  Proposed Slope Stakes Fill		Existing Telephone Pole -		SS Forced Main Line LOS D (S.U.E.*)	n
Church —	— <b>玉</b>			Proposed Telephone Pole	•		
Dam —		Proposed Curb Ramp	CR)	Telephone Manhole	<b>-</b> •	MISCELLANEOUS:	
HYDROLOGY:		Existing Metal Guardrail		Telephone Pedestal	<b>– m</b>	Utility Pole —	- •
Stream or Body of Water —		Troposed Coditardii	<del></del>	Telephone Cell Tower	- ♣	Utility Pole with Base —	<b>–</b> 🖸
Hydro, Pool or Reservoir	<u> </u>	Existing Cubic Colderali		U/G Telephone Cable Hand Hole —	- 6	Utility Located Object —	<del>-</del> •
, ,	— L	Proposed Cable Guiderail		U/G Telephone Cable LOS B (S.U.E.*)		Utility Traffic Signal Box —	<u> </u>
Jurisdictional StreamBuffer Zone 1	**	Equality Symbol	•	U/G Telephone Cable LOS C (S.U.E.*)		Utility Unknown U/G Line LOS B (S.U.E.*)	
		Pavement Removal	*****	U/G Telephone Cable LOS D (S.U.E.*)		U/G Tank; Water, Gas, Oil —	_
Buffer Zone 2 ———————————————————————————————————		VEGETATION:		U/G Telephone Conduit LOS B (S.U.E.*)		Underground Storage Tank, Approx. Loc. —	
Flow Arrow — — — — — — — — — — — — — — — — — — —		Single Tree	œ	U/G Telephone Conduit LOS C (S.U.E.*)		AG Tank; Water, Gas, Oil ———————————————————————————————————	_
Spring ————————————————————————————————————		Single Shrub	٥	U/G Telephone Conduit LOS D (S.U.E.*)——		Geoenvironmental Boring	_ 🛥
		Hedge ———				U/G Test Hole LOS A (S.U.E.*)	_ •
Wetland	<u>-</u>	Woods Line	-0-0-0-0-0-0-	U/G Fiber Optics Cable LOS B (S.U.E.*)			— <b>©</b>
Proposed Lateral, Tail, Head Ditch ————	< ^0	Woods Line		U/G Fiber Optics Cable LOS C (S.U.E.*)		Abandoned According to Utility Records —	
False Sump —	<b>−</b> Φ			U/G Fiber Optics Cable LOS D (S.U.E.*)	1 to	End of Information ————————————————————————————————————	E.O.I.

FIGURE 7 – PARCEL 65, DURWOOD K WYNNE, SR.

LEGEND FOR PLAN SHEET FIGURES

N/A

NCDOT PROJECT R-2511, US 17 NORTH OF NC 171 TO

MULTI-LANES SOUTH OF WILLIAMSTON

BEAUFORT AND MARTIN COUNTIES, NORTH CAROLINA

SBM/EDB



# Appendix D







#### **Hydrocarbon Analysis Results**

Client: DUNCKLEE AND DUNHAM Address: 511 KEISLER DR STE 102

**CARY NC 27518** 

Samples taken Samples extracted Samples analysed

Monday, April 08, 2019 Monday, April 08, 2019 Thursday, April 11, 2019

Contact: RICK KOLB Operator JENN RYAN

**Project**: 201939

													U04049
Matrix	Sample ID	Dilution used	BTEX (C6 - C9)	GRO (C5 - C10)	DRO (C10 - C35)	TPH (C5 - C35)	Total Aromatics (C10-C35)	16 EPA PAHs	ВаР	•	% Ratios	5	HC Fingerprint Match
										C5 - C10	C10 - C18	C18	
Soil	B - 6	19.8	<0.5	<0.5	1.9	1.9	0.38	0.03	<0.006	0	98.6	1.4	V.Deg.Diesel 59.3%,(FCM)
	Initial Ca	alibrator (	QC check	OK					Final FO	CM QC	Check	OK	91.3%

Concentration values in mg/kg for soil samples and mg/L for water samples. Soil values uncorrected for moisture or stone content. Fingerprints provide a tentative hydrocarbon identification.

Abbreviations:- FCM = Results calculated using Fundamental Calibration Mode: % = confidence of hydrocarbon identification: (PFM) = Poor Fingerprint Match: (T) = Turbid: (P) = Particulate detected

B = Blank Drift : (SBS)/(LBS) = Site Specific or Library Background Subtraction applied to result : (BO) = Background Organics detected : (OCR) = Outside cal range : (M) = Modifed Result.

% Ratios estimated aromatic carbon number proportions: HC = Hydrocarbon: PHC = Petroleum HC: FP = Fingerprint only. Data generated by HC-1 Analyser

Client Name:	Denckice & Dunham
Address:	511 Keister Drive, Suite 102 Cany, NC 27518
Contact:	Rick Kolb
Project Ref.:	201939
Email:	rksib & dunckier dunnam co
Phone #:	(919) 358-9898
Collected by:	Alec Dziwanowski



RED Lab, LLC 5598 Marvin K Moss Lane MARBIONC Bldg, Suite 2003 Wilmington, NC 28409

Each sample will be analyzed for BTEX, GRO, DRO, TPH, PAH total aromatics and BaP

Sample Collection	TAT Red	quested	luitiala.							=		
Date/Time	24 Hour	48 Hour	Initials			Sa	ample ID			Total Wt.	Tare Wt.	Sample Wt.
4/8/9 1405			40	B-6						57.5	44.4	13.1
, ,												
										,		
						The same that th						
	-											
						values e sumanos e e e e e e						
						***************************************						
				77-1-1-1-1-1-1-1-1-1-1-1-1-1-1-1-1-1-1-								
								AAAAA AAAAA AAAAA AAAAA AAAAA AAAAA AAAA				
			,			· · · · · · · · · · · · · · · · · · ·						
					CHINA PARAMETER AND						CALLES AND	
				4								
							Water Water Water May transfer more game.		www.			
				P					NH Trong construction of the second s			
							-	17				
Comments:	Water the second se							- Anna ann an		 DE	D Lab USE	ONLY
comments.										NE.	D Lab USE	JINLY
Relinqu	ished by		Date/	Time		Accepted	l by		Date/Time			,
Ven Ve	-b		4/10/1		V)	<del>I</del>			4/11		(  )	
Ame Relinqu	ished by		Date/	Time		Accepted	l by		Date/Time			

# Divider Page



# ANALYTICAL REPORT

April 26, 2019

#### **Duncklee and Dunham**

Sample Delivery Group: L1088281 Samples Received: 04/11/2019 Project Number: 201939

Description: NCDOT R-2511 Beaufort and Martin Counties-Parcel 65

Report To: Rick Kolb

PO Box 639

Cary, NC 27512

Gl ΆΙ

Sc

Ss

Cn

Sr

<sup>°</sup>Qc

Entire Report Reviewed By:

Heather J Wagner

Hanhlage

Project Manager Results relate only to the items tested or calibrated and are reported as rounded values. This test report shall not be reproduced, except in full, without written approval of the laboratory. Where applicable, sampling conducted by Pace National is performed per guidance provided in laboratory standard operating procedures: 060302, 060303, and 060304.

Cp: Cover Page	1
Tc: Table of Contents	2
Ss: Sample Summary	3
Cn: Case Narrative	4
Sr: Sample Results	5
TW-1 L1088281-01	5
Qc: Quality Control Summary	8
Volatile Organic Compounds (GC/MS) by Method 6200B-2011	8
Semi Volatile Organic Compounds (GC/MS) by Method 625.1	13
GI: Glossary of Terms	18
Al: Accreditations & Locations	19
Sc: Sample Chain of Custody	20





















Collected by

Collected date/time Received date/time



TW-1 L1088281-01 GW	Alec Dziwanowski	04/08/19 14:50	04/11/19 09:0	0		
Method	Batch	Dilution	Preparation	Analysis	Analyst	Location
			date/time	date/time		
Volatile Organic Compounds (GC/MS) by Method 6200B-2011	WG1265185	1	04/12/19 22:43	04/12/19 22:43	GLN	Mt. Juliet, TN
Volatile Organic Compounds (GC/MS) by Method 6200B-2011	WG1267331	10	04/17/19 12:07	04/17/19 12:07	GLN	Mt. Juliet, TN
Semi Volatile Organic Compounds (GC/MS) by Method 625.1	WG1264757	1	04/12/19 16:46	04/13/19 12:49	LEA	Mt. Juliet, TN



















#### CASE NARRATIVE



All sample aliquots were received at the correct temperature, in the proper containers, with the appropriate preservatives, and within method specified holding times, unless qualified or notated within the report. Where applicable, all MDL (LOD) and RDL (LOQ) values reported for environmental samples have been corrected for the dilution factor used in the analysis. All Method and Batch Quality Control are within established criteria except where addressed in this case narrative, a non-conformance form or properly qualified within the sample results. By my digital signature below, I affirm to the best of my knowledge, all problems/anomalies observed by the laboratory as having the potential to affect the quality of the data have been identified by the laboratory, and no information or data have been knowingly withheld that would affect the quality of the data.





















Heather J Wagner Project Manager

#### Project Narrative

Sample TW-1 are reported separately per client request. All samples listed on the attached COC have been reported individually under SDG number L1088281 based on their Parcel ID.

ONE LAB. NATIONWIDE.

Ss

Cn

СQс

GI

³Sc

Collected date/time: 04/08/19 14:50

L1088281

Volatile Organic Compounds (GC/MS) by Method 6200B-2011

Volatile Organic Co	mpounas	(GC/MS)	by Method	6200B-20	)		
	Result	Qualifier	MDL	RDL	Dilution	Analysis	Batch
Analyte	ug/l		ug/l	ug/l		date / time	
Acetone	U		10.0	50.0	1	04/12/2019 22:43	WG1265185
Acrolein	U		8.87	50.0	1	04/12/2019 22:43	WG1265185
Acrylonitrile	U		1.87	10.0	1	04/12/2019 22:43	WG1265185
Benzene	U		0.331	1.00	1	04/12/2019 22:43	WG1265185
Bromobenzene	U		0.352	1.00	1	04/12/2019 22:43	WG1265185
Bromodichloromethane	U		0.380	1.00	1	04/12/2019 22:43	WG1265185
Bromoform	U		0.469	1.00	1	04/12/2019 22:43	WG1265185
Bromomethane	U		0.866	5.00	1	04/12/2019 22:43	WG1265185
n-Butylbenzene	14.9		0.361	1.00	1	04/12/2019 22:43	WG1265185
sec-Butylbenzene	11.8		0.365	1.00	1	04/12/2019 22:43	WG1265185
tert-Butylbenzene	0.800	<u>J</u>	0.399	1.00	1	04/12/2019 22:43	WG1265185
Carbon tetrachloride	U	_	0.379	1.00	1	04/12/2019 22:43	WG1265185
Chlorobenzene	U		0.348	1.00	1	04/12/2019 22:43	WG1265185
Chlorodibromomethane	U		0.327	1.00	1	04/12/2019 22:43	WG1265185
Chloroethane	U		0.453	5.00	1	04/12/2019 22:43	WG1265185
Chloroform	U		0.324	5.00	1	04/12/2019 22:43	WG1265185
Chloromethane	U		0.276	2.50	1	04/12/2019 22:43	WG1265185
2-Chlorotoluene	U		0.270	1.00	1	04/12/2019 22:43	WG1265185
4-Chlorotoluene	U		0.373	1.00	1	04/12/2019 22:43	WG1265185
1,2-Dibromo-3-Chloropropane	U		1.33	5.00	1	04/12/2019 22:43	WG1265185
1,2-Dibromoethane	U		0.381	1.00	1	04/12/2019 22:43	WG1265185
Dibromomethane	U		0.346	1.00	1	04/12/2019 22:43	WG1265185
1,2-Dichlorobenzene	U		0.349	1.00	1	04/12/2019 22:43	WG1265185
	U		0.220	1.00	1	04/12/2019 22:43	WG1265185
1,3-Dichlorobenzene	U		0.220	1.00	1	04/12/2019 22:43	WG1265185
1,4-Dichlorobenzene	U		0.274	5.00	1	04/12/2019 22:43	WG1265185
Dichlorodifluoromethane	U		0.259	1.00	1	04/12/2019 22:43	WG1265185
1,1-Dichloroethane 1,2-Dichloroethane	U		0.259	1.00	1	04/12/2019 22:43	WG1265185
1,1-Dichloroethene	U		0.398	1.00	1	04/12/2019 22:43	WG1265185
cis-1,2-Dichloroethene	U		0.390	1.00	1	04/12/2019 22:43	WG1265185
•	U			1.00	1		
trans-1,2-Dichloroethene	U		0.396		1	04/12/2019 22:43	WG1265185
1,2-Dichloropropane	U		0.306	1.00	1	04/12/2019 22:43	WG1265185
1,1-Dichloropropene	U		0.352		1	04/12/2019 22:43	WG1265185
1,3-Dichloropropane			0.366	1.00	1	04/12/2019 22:43	WG1265185
2,2-Dichloropropane	U		0.321	1.00	1	04/12/2019 22:43	WG1265185
Di-isopropyl ether	23.5		0.320 0.384	1.00	1	04/12/2019 22:43	WG1265185
Ethylbenzene Hexachloro-1,3-butadiene				1.00	1	04/12/2019 22:43	WG1265185
Isopropylbenzene	U 11.7		0.256 0.326	1.00	1	04/12/2019 22:43 04/12/2019 22:43	WG1265185 WG1265185
p-lsopropyltoluene	6.58		0.350	1.00	1	04/12/2019 22:43	WG1265185
2-Butanone (MEK)	U.36		3.93	10.0	1	04/12/2019 22:43	WG1265185
Methylene Chloride	U		1.00	5.00	1	04/12/2019 22:43	WG1265185
4-Methyl-2-pentanone (MIBK)	U		2.14	10.0	1	04/12/2019 22:43	WG1265185
	U		0.367		1		
Methyl tert-butyl ether				1.00 5.00		04/12/2019 22:43 04/12/2019 22:43	WG1265185
Naphthalene n Brandhanzana	48.2		1.00 0.349		1		WG1265185
n-Propylbenzene	27.7 U		0.349	1.00		04/12/2019 22:43 04/12/2019 22:43	WG1265185
Styrene					1		WG1265185
1,1,1,2-Tetrachloroethane	U		0.385 0.130	1.00	1	04/12/2019 22:43 04/12/2019 22:43	WG1265185
1,1,2,2-Tetrachloroethane	U				1		WG1265185
Tetrachloroethene	U		0.372	1.00	1	04/12/2019 22:43	WG1265185
Toluene	U		0.412	1.00	1	04/12/2019 22:43	WG1265185
1,2,3-Trichlorobenzene	U		0.230	1.00	1	04/12/2019 22:43	WG1265185
1,2,4-Trichlorobenzene	U		0.355	1.00	1	04/12/2019 22:43	WG1265185
1,1,1-Trichloroethane	U		0.319	1.00	1	04/12/2019 22:43	WG1265185
1,1,2-Trichloroethane	U		0.383	1.00	1	04/12/2019 22:43	WG1265185
Trichloroethene	U		0.398	1.00	1	04/12/2019 22:43	<u>WG1265185</u>

ONE LAB. NATIONWIDE.

WG1267331

04/17/2019 12:07

Collected date/time: 04/08/19 14:50

(S) 1,2-Dichloroethane-d4 96.5

L1088281

Volatile Organic Compounds (GC/MS) by Method 6200B-2011									
	Result	Qualifier	MDL	RDL	Dilution	Analysis	Batch		
Analyte	ug/l		ug/l	ug/l		date / time			
Trichlorofluoromethane	U		1.20	5.00	1	04/12/2019 22:43	WG1265185		
1,2,3-Trichloropropane	U		0.807	2.50	1	04/12/2019 22:43	WG1265185		
1,2,4-Trimethylbenzene	492		3.73	10.0	10	04/17/2019 12:07	WG1267331		
1,3,5-Trimethylbenzene	201		3.87	10.0	10	04/17/2019 12:07	WG1267331		
Vinyl chloride	U		0.259	1.00	1	04/12/2019 22:43	WG1265185		
Xylenes, Total	266		1.06	3.00	1	04/12/2019 22:43	WG1265185		
(S) Toluene-d8	85.1			80.0-120		04/12/2019 22:43	WG1265185		
(S) Toluene-d8	94.3			80.0-120		04/17/2019 12:07	WG1267331		
(S) a,a,a-Trifluorotoluene	94.2			80.0-120		04/12/2019 22:43	WG1265185		
(S) a,a,a-Trifluorotoluene	97.7			80.0-120		04/17/2019 12:07	WG1267331		
(S) 4-Bromofluorobenzene	89.2			77.0-126		04/12/2019 22:43	WG1265185		
(S) 4-Bromofluorobenzene	96.5			77.0-126		04/17/2019 12:07	WG1267331		
(S) 1,2-Dichloroethane-d4	104			70.0-130		04/12/2019 22:43	WG1265185		

70.0-130

# Ss Cn







#### Semi Volatile Organic Compounds (GC/MS) by Method 625.1

	Result	Qualifier	MDL	RDL	Dilution	Analysis	Batch
Analyte	ug/l		ug/l	ug/l		date / time	<del></del>
Acenaphthene	U		0.316	1.00	1	04/13/2019 12:49	WG1264757
Acenaphthylene	U		0.309	1.00	1	04/13/2019 12:49	WG1264757
Anthracene	U		0.291	1.00	1	04/13/2019 12:49	WG1264757
Benzidine	U		4.32	10.0	1	04/13/2019 12:49	WG1264757
Benzo(a)anthracene	U		0.0975	1.00	1	04/13/2019 12:49	WG1264757
Benzo(b)fluoranthene	U		0.0896	1.00	1	04/13/2019 12:49	WG1264757
Benzo(k)fluoranthene	U		0.355	1.00	1	04/13/2019 12:49	WG1264757
Benzo(g,h,i)perylene	U		0.161	1.00	1	04/13/2019 12:49	WG1264757
Benzo(a)pyrene	U		0.340	1.00	1	04/13/2019 12:49	WG1264757
Bis(2-chlorethoxy)methane	U		0.329	10.0	1	04/13/2019 12:49	WG1264757
Bis(2-chloroethyl)ether	U		1.62	10.0	1	04/13/2019 12:49	WG1264757
Bis(2-chloroisopropyl)ether	U		0.445	10.0	1	04/13/2019 12:49	WG1264757
4-Bromophenyl-phenylether	U		0.335	10.0	1	04/13/2019 12:49	WG1264757
2-Chloronaphthalene	U	<u>J4</u>	0.330	1.00	1	04/13/2019 12:49	WG1264757
4-Chlorophenyl-phenylether	U		0.303	10.0	1	04/13/2019 12:49	WG1264757
Chrysene	U		0.332	1.00	1	04/13/2019 12:49	WG1264757
Dibenz(a,h)anthracene	U		0.279	1.00	1	04/13/2019 12:49	WG1264757
3,3-Dichlorobenzidine	U		2.02	10.0	1	04/13/2019 12:49	WG1264757
2,4-Dinitrotoluene	U		1.65	10.0	1	04/13/2019 12:49	WG1264757
2,6-Dinitrotoluene	U		0.279	10.0	1	04/13/2019 12:49	WG1264757
Fluoranthene	U		0.310	1.00	1	04/13/2019 12:49	WG1264757
Fluorene	U		0.323	1.00	1	04/13/2019 12:49	WG1264757
Hexachlorobenzene	U		0.341	1.00	1	04/13/2019 12:49	WG1264757
Hexachloro-1,3-butadiene	U		0.329	10.0	1	04/13/2019 12:49	WG1264757
Hexachlorocyclopentadiene	U		2.33	10.0	1	04/13/2019 12:49	WG1264757
Hexachloroethane	U	<u>J4</u>	0.365	10.0	1	04/13/2019 12:49	WG1264757
Indeno(1,2,3-cd)pyrene	U		0.279	1.00	1	04/13/2019 12:49	WG1264757
Isophorone	U		0.272	10.0	1	04/13/2019 12:49	WG1264757
Naphthalene	13.9		0.372	1.00	1	04/13/2019 12:49	WG1264757
Nitrobenzene	U		0.367	10.0	1	04/13/2019 12:49	WG1264757
n-Nitrosodimethylamine	U		1.26	10.0	1	04/13/2019 12:49	WG1264757
n-Nitrosodiphenylamine	U		1.19	10.0	1	04/13/2019 12:49	WG1264757
n-Nitrosodi-n-propylamine	U		0.403	10.0	1	04/13/2019 12:49	WG1264757
Phenanthrene	U		0.366	1.00	1	04/13/2019 12:49	WG1264757
Benzylbutyl phthalate	U		0.275	3.00	1	04/13/2019 12:49	WG1264757
Bis(2-ethylhexyl)phthalate	U		0.709	3.00	1	04/13/2019 12:49	WG1264757
Di-n-butyl phthalate	U		0.266	3.00	1	04/13/2019 12:49	WG1264757
Diethyl phthalate	U		0.282	3.00	1	04/13/2019 12:49	WG1264757



PAGE:

6 of 20

ACCOUNT: PROJECT: SDG: DATE/TIME: Duncklee and Dunham 201939 L1088281 04/26/19 09:34

ONE LAB. NATIONWIDE.

Collected date/time: 04/08/19 14:50

(S) 2,4,6-Tribromophenol

64.0

L1088281

Semi Volatile Organic Compounds (GC/MS) by Method 625.1

	Result	Qualifier	MDL	RDL	Dilution	Analysis	Batch
Analyte	ug/l		ug/l	ug/l		date / time	
Dimethyl phthalate	U		0.283	3.00	1	04/13/2019 12:49	WG1264757
Di-n-octyl phthalate	U		0.278	3.00	1	04/13/2019 12:49	WG1264757
Pyrene	U		0.330	1.00	1	04/13/2019 12:49	WG1264757
1,2,4-Trichlorobenzene	U	<u>J4</u>	0.355	10.0	1	04/13/2019 12:49	WG1264757
4-Chloro-3-methylphenol	U		0.263	10.0	1	04/13/2019 12:49	WG1264757
2-Chlorophenol	U		0.283	10.0	1	04/13/2019 12:49	WG1264757
2,4-Dichlorophenol	U		0.284	10.0	1	04/13/2019 12:49	WG1264757
2,4-Dimethylphenol	U		0.624	10.0	1	04/13/2019 12:49	WG1264757
4,6-Dinitro-2-methylphenol	U		2.62	10.0	1	04/13/2019 12:49	WG1264757
2,4-Dinitrophenol	U		3.25	10.0	1	04/13/2019 12:49	WG1264757
2-Nitrophenol	U		0.320	10.0	1	04/13/2019 12:49	WG1264757
4-Nitrophenol	U		2.01	10.0	1	04/13/2019 12:49	WG1264757
Pentachlorophenol	U		0.313	10.0	1	04/13/2019 12:49	WG1264757
Phenol	3.10	<u>J</u>	0.334	10.0	1	04/13/2019 12:49	WG1264757
2,4,6-Trichlorophenol	U		0.297	10.0	1	04/13/2019 12:49	WG1264757
(S) Nitrobenzene-d5	31.7			15.0-314		04/13/2019 12:49	WG1264757
(S) 2-Fluorobiphenyl	27.9			22.0-127		04/13/2019 12:49	WG1264757
(S) p-Terphenyl-d14	61.4			29.0-141		04/13/2019 12:49	WG1264757
(S) Phenol-d5	22.4			8.00-424		04/13/2019 12:49	WG1264757
(S) 2-Fluorophenol	32.6			10.0-120		04/13/2019 12:49	WG1264757

10.0-153

04/13/2019 12:49

WG1264757

















ONE LAB. NATIONWIDE.

Volatile Organic Compounds (GC/MS) by Method 6200B-2011

L1088281-01

#### Method Blank (MB)

Method Blank (MB)					
(MB) R3402078-3 04/12/19	9 15:56				
	MB Result	MB Qualifier	MB MDL	MB RDL	
Analyte	ug/l		ug/l	ug/l	
Acetone	U		10.0	50.0	
Acrolein	U		8.87	50.0	
Acrylonitrile	U		1.87	10.0	
Benzene	U		0.331	1.00	
Bromobenzene	U		0.352	1.00	
Bromodichloromethane	U		0.380	1.00	
Bromoform	U		0.469	1.00	
Bromomethane	U		0.866	5.00	
n-Butylbenzene	U		0.361	1.00	
sec-Butylbenzene	U		0.365	1.00	
tert-Butylbenzene	U		0.399	1.00	
Carbon tetrachloride	U		0.379	1.00	
Chlorobenzene	U		0.348	1.00	
Chlorodibromomethane	U		0.327	1.00	
Chloroethane	U		0.453	5.00	
Chloroform	U		0.324	5.00	
Chloromethane	U		0.276	2.50	
2-Chlorotoluene	U		0.375	1.00	
4-Chlorotoluene	U		0.351	1.00	
1,2-Dibromo-3-Chloropropane	U		1.33	5.00	
1,2-Dibromoethane	U		0.381	1.00	
Dibromomethane	U		0.346	1.00	
1,2-Dichlorobenzene	U		0.349	1.00	
1,3-Dichlorobenzene	U		0.220	1.00	
1,4-Dichlorobenzene	U		0.274	1.00	
Dichlorodifluoromethane	U		0.551	5.00	
1,1-Dichloroethane	U		0.259	1.00	
1,2-Dichloroethane	U		0.361	1.00	
1,1-Dichloroethene	U		0.398	1.00	
cis-1,2-Dichloroethene	U		0.260	1.00	
trans-1,2-Dichloroethene	U		0.396	1.00	
1,2-Dichloropropane	U		0.306	1.00	
1,1-Dichloropropene	U		0.352	1.00	
1,3-Dichloropropane	U		0.366	1.00	
2,2-Dichloropropane	U		0.321	1.00	
Di-isopropyl ether	U		0.320	1.00	
Ethylbenzene	U		0.384	1.00	
Hexachloro-1,3-butadiene	U		0.256	1.00	
Isopropylbenzene	U		0.326	1.00	
p-Isopropyltoluene	U		0.350	1.00	



ONE LAB. NATIONWIDE.

Volatile Organic Compounds (GC/MS) by Method 6200B-2011

L1088281-01

#### Method Blank (MB)

(S) 1,2-Dichloroethane-d4

94.4

(MB) R3402078-3 04/12/1	9 15:56				
	MB Result	MB Qualifier	MB MDL	MB RDL	2
Analyte	ug/l		ug/l	ug/l	ľ
2-Butanone (MEK)	U		3.93	10.0	L
Methylene Chloride	U		1.00	5.00	3
4-Methyl-2-pentanone (MIBK)	U		2.14	10.0	L
Methyl tert-butyl ether	U		0.367	1.00	4
Naphthalene	U		1.00	5.00	ı
n-Propylbenzene	U		0.349	1.00	느
Styrene	U		0.307	1.00	5
1,1,1,2-Tetrachloroethane	U		0.385	1.00	L
1,1,2,2-Tetrachloroethane	U		0.130	1.00	6
Tetrachloroethene	U		0.372	1.00	
Toluene	U		0.412	1.00	
1,2,3-Trichlorobenzene	U		0.230	1.00	7
1,2,4-Trichlorobenzene	U		0.355	1.00	L
1,1,1-Trichloroethane	U		0.319	1.00	8
1,1,2-Trichloroethane	U		0.383	1.00	
Trichloroethene	U		0.398	1.00	Ŀ
Trichlorofluoromethane	U		1.20	5.00	9
1,2,3-Trichloropropane	U		0.807	2.50	L
Vinyl chloride	U		0.259	1.00	
Xylenes, Total	U		1.06	3.00	
(S) Toluene-d8	102			80.0-120	
(S) a,a,a-Trifluorotoluene	98.5			80.0-120	
(S) 4-Bromofluorobenzene	98.7			77.0-126	

#### Laboratory Control Sample (LCS) • Laboratory Control Sample Duplicate (LCSD)

70.0-130

(LCS) R3402078-1 04/12	2/19 14:53 • (LCSE	)) R3402078-2	2 04/12/19 15:14	ŀ							
	Spike Amount	LCS Result	LCSD Result	LCS Rec.	LCSD Rec.	Rec. Limits	LCS Qualifier	LCSD Qualifier	RPD	RPD Limits	
Analyte	ug/l	ug/l	ug/l	%	%	%			%	%	
Acetone	125	134	142	107	114	19.0-160			5.73	27	
Acrolein	125	126	131	101	105	10.0-160			3.94	26	
Acrylonitrile	125	128	136	103	109	55.0-149			5.92	20	
Benzene	25.0	24.7	25.6	98.7	102	70.0-123			3.67	20	
Bromobenzene	25.0	23.0	24.0	92.0	96.0	73.0-121			4.31	20	
Bromodichloromethane	25.0	25.2	26.1	101	104	75.0-120			3.49	20	
Bromoform	25.0	24.9	26.0	99.5	104	68.0-132			4.55	20	
Bromomethane	25.0	28.2	30.3	113	121	10.0-160			7.10	25	
n-Butylbenzene	25.0	24.7	25.8	99.0	103	73.0-125			4.17	20	

1,1,2,2-Tetrachloroethane

25.0

24.0

24.8

95.9

#### QUALITY CONTROL SUMMARY

ONE LAB. NATIONWIDE.

Volatile Organic Compounds (GC/MS) by Method 6200B-2011

#### Laboratory Control Sample (LCS) • Laboratory Control Sample Duplicate (LCSD)

(LCS) R3402078-1 04/12/19 14:53 • (LCSD) R3402078-2 04/12/19 15:14 **RPD Limits** Spike Amount LCS Result LCSD Result LCS Rec. LCSD Rec. Rec. Limits LCS Qualifier LCSD Qualifier RPD Analyte ug/l ug/l % % % % % ug/l 25.0 25.5 26.2 102 105 75.0-125 3.00 20 sec-Butylbenzene tert-Butylbenzene 20 25.0 25.6 26.8 102 107 76.0-124 4.56 Carbon tetrachloride 25.0 26.2 27.4 105 109 68.0-126 4.27 20 99.0 20 Chlorobenzene 25.0 24.7 25.7 103 80.0-121 3.79 25.0 25.2 25.9 101 104 77.0-125 2.85 20 Chlorodibromomethane 20 Chloroethane 25.0 25.4 27.1 101 108 47.0-150 6.49 25.0 25.5 26.9 102 107 73.0-120 5.06 20 Chloroform Chloromethane 25.0 24.9 27.6 99.4 111 41.0-142 10.6 20 25.0 25.2 26.7 101 107 76.0-123 5.62 20 2-Chlorotoluene 20 4-Chlorotoluene 25.0 24.9 26.0 99.7 104 75.0-122 4.00 25.0 24.8 26.2 99.2 105 58.0-134 5.54 20 1,2-Dibromo-3-Chloropropane 20 1,2-Dibromoethane 25.0 25.9 26.4 103 106 80.0-122 2.19 Dibromomethane 25.0 25.0 26.0 99.8 104 80.0-120 4.01 20 20 1,2-Dichlorobenzene 25.0 25.1 26.5 101 106 79.0-121 5.48 20 25.0 25.6 26.6 102 107 79.0-120 3.94 1,3-Dichlorobenzene 1,4-Dichlorobenzene 25.0 23.5 24.5 94.1 98.1 79.0-120 4.24 20 25.0 22.4 23.5 89.8 94.1 51.0-149 4.75 20 Dichlorodifluoromethane 1,1-Dichloroethane 25.0 24.3 26.1 97.0 104 70.0-126 7.21 20 22.7 23.8 90.8 70.0-128 4.53 20 1,2-Dichloroethane 25.0 95.0 25.0 24.9 26.3 99.4 105 71.0-124 5.72 20 1,1-Dichloroethene 24.8 26.4 99.2 106 73.0-120 20 cis-1,2-Dichloroethene 25.0 6.26 25.0 27.8 115 73.0-120 20 trans-1,2-Dichloroethene 28.7 111 3.33 1,2-Dichloropropane 25.0 25.1 25.6 101 102 77.0-125 1.73 20 25.0 25.9 104 107 74.0-126 3.40 20 1,1-Dichloropropene 26.8 106 107 80.0-120 0.930 20 1,3-Dichloropropane 25.0 26.5 26.8 77.7 58.0-130 2.04 20 2,2-Dichloropropane 25.0 19.0 19.4 76.1 20 Di-isopropyl ether 25.0 24.2 25.4 96.8 101 58.0-138 4.71 Ethylbenzene 25.0 26.7 26.9 107 108 79.0-123 1.07 20 20 Hexachloro-1,3-butadiene 25.0 24.2 25.0 96.9 99.8 54.0-138 2.92 26.4 106 20 25.0 25.4 102 76.0-127 3.98 Isopropylbenzene 99.2 20 p-Isopropyltoluene 25.0 24.8 26.2 105 76.0-125 5.50 119 124 44.0-160 3.57 20 2-Butanone (MEK) 125 95.6 99.0 Methylene Chloride 25.0 23.5 24.2 94.0 96.7 67.0-120 2.84 20 128 129 102 68.0-142 0.817 20 4-Methyl-2-pentanone (MIBK) 125 103 25.0 25.0 25.4 100 102 68.0-125 1.46 20 Methyl tert-butyl ether 20 Naphthalene 25.0 24.2 26.2 97.0 105 54.0-135 7.92 25.0 24.7 25.9 99.0 103 77.0-124 4.45 20 n-Propylbenzene Styrene 25.0 27.4 28.3 110 113 73.0-130 3.30 20 25.0 25.0 25.7 100 103 75.0-125 2.52 20 1,1,1,2-Tetrachloroethane





















PAGE:

10 of 20

65.0-130

99.2

20

3.46



Volatile Organic Compounds (GC/MS) by Method 6200B-2011

L1088281-01

#### Laboratory Control Sample (LCS) • Laboratory Control Sample Duplicate (LCSD)

(LCS) R3402078-1 04/12/19 14:53 • (LCSD) R3402078-2 04/12/19 15:14

	Spike Amount	LCS Result	LCSD Result	LCS Rec.	LCSD Rec.	Rec. Limits	LCS Qualifier	LCSD Qualifier	RPD	RPD Limits
Analyte	ug/l	ug/l	ug/l	%	%	%			%	%
Tetrachloroethene	25.0	25.6	26.5	102	106	72.0-132			3.76	20
Toluene	25.0	24.0	24.6	95.8	98.5	79.0-120			2.76	20
1,2,3-Trichlorobenzene	25.0	25.5	27.9	102	112	50.0-138			9.02	20
1,2,4-Trichlorobenzene	25.0	25.4	27.0	102	108	57.0-137			6.03	20
1,1,1-Trichloroethane	25.0	25.1	26.4	101	105	73.0-124			4.80	20
1,1,2-Trichloroethane	25.0	24.6	25.2	98.5	101	80.0-120			2.16	20
Trichloroethene	25.0	28.8	29.4	115	118	78.0-124			2.18	20
Trichlorofluoromethane	25.0	27.2	28.1	109	112	59.0-147			3.12	20
1,2,3-Trichloropropane	25.0	25.4	27.1	102	108	73.0-130			6.33	20
Vinyl chloride	25.0	25.8	27.7	103	111	67.0-131			7.31	20
Xylenes, Total	75.0	78.2	80.0	104	107	79.0-123			2.28	20
(S) Toluene-d8				98.1	98.7	80.0-120				
(S) a,a,a-Trifluorotoluene				97.1	101	80.0-120				
(S) 4-Bromofluorobenzene				101	103	77.0-126				
(S) 1,2-Dichloroethane-d4				107	106	70.0-130				



















ONE LAB. NATIONWIDE.

Volatile Organic Compounds (GC/MS) by Method 6200B-2011

L1088281-01

#### Method Blank (MB)

(MB) R3402560-4 04/17/19	9 10:08			
	MB Result	MB Qualifier	MB MDL	MB RDL
Analyte	ug/l		ug/l	ug/l
1,2,4-Trimethylbenzene	U		0.373	1.00
1,3,5-Trimethylbenzene	U		0.387	1.00
(S) Toluene-d8	97.7			80.0-120
(S) a,a,a-Trifluorotoluene	98.0			80.0-120
(S) 4-Bromofluorobenzene	95.9			77.0-126
(S) 1,2-Dichloroethane-d4	94.8			70.0-130

#### Laboratory Control Sample (LCS) • Laboratory Control Sample Duplicate (LCSD)

(LCS) R3402560-1 04/17/1	19 08:50 • (LCS	D) R3402560-	-2 04/17/19 09:	09						
	Spike Amount	LCS Result	LCSD Result	LCS Rec.	LCSD Rec.	Rec. Limits	LCS Qualifier	LCSD Qualifier	RPD	RPD Limits
Analyte	ug/l	ug/l	ug/l	%	%	%			%	%
1,2,4-Trimethylbenzene	25.0	23.2	24.4	92.9	97.6	76.0-121			4.87	20
1,3,5-Trimethylbenzene	25.0	23.1	24.0	92.4	95.9	76.0-122			3.65	20
(S) Toluene-d8				94.9	96.1	80.0-120				
(S) a,a,a-Trifluorotoluene				97.7	98.6	80.0-120				
(S) 4-Bromofluorobenzene				101	96.5	77.0-126				
(S) 1,2-Dichloroethane-d4				93.9	92.4	70.0-130				



















ONE LAB. NATIONWIDE.

Semi Volatile Organic Compounds (GC/MS) by Method 625.1

L1088281-01

#### Method Blank (MB)

(MB) R3401482-3 04/13/19				
(IVID) K34U140Z-3 U4/13/19	MB Result	MB Qualifier	MB MDL	MB RDL
Analyte	ug/l	MD Qualifiel	ug/l	ug/l
Acenaphthene	U		0.316	1.00
Acenaphthylene	U		0.309	1.00
	U		0.309	1.00
Anthracene Benzidine	U		4.32	10.0
			0.0975	1.00
Benzo(a)anthracene	U		0.0975	1.00
Benzo(b)fluoranthene	U			
Benzo(k)fluoranthene	U		0.355	1.00
Benzo(g,h,i)perylene	U		0.161	1.00
Benzo(a)pyrene	U		0.340	1.00
Bis(2-chlorethoxy)methane	U		0.329	10.0
Bis(2-chloroethyl)ether	U		1.62	10.0
Bis(2-chloroisopropyl)ether	U		0.445	10.0
4-Bromophenyl-phenylether	U		0.335	10.0
2-Chloronaphthalene	U		0.330	1.00
4-Chlorophenyl-phenylether	U		0.303	10.0
Chrysene	U		0.332	1.00
Dibenz(a,h)anthracene	U		0.279	1.00
3,3-Dichlorobenzidine	U		2.02	10.0
2,4-Dinitrotoluene	U		1.65	10.0
2,6-Dinitrotoluene	U		0.279	10.0
Fluoranthene	U		0.310	1.00
Fluorene	U		0.323	1.00
Hexachlorobenzene	U		0.341	1.00
Hexachloro-1,3-butadiene	U		0.329	10.0
Hexachlorocyclopentadiene	U		2.33	10.0
Hexachloroethane	U		0.365	10.0
Indeno(1,2,3-cd)pyrene	U		0.279	1.00
Isophorone	U		0.272	10.0
Naphthalene	U		0.372	1.00
Nitrobenzene	U		0.367	10.0
n-Nitrosodimethylamine	U		1.26	10.0
n-Nitrosodiphenylamine	U		1.19	10.0
n-Nitrosodi-n-propylamine	U		0.403	10.0
Phenanthrene	U		0.366	1.00
Benzylbutyl phthalate	U		0.275	3.00
Bis(2-ethylhexyl)phthalate	U		0.709	3.00
Di-n-butyl phthalate	U		0.266	3.00
Diethyl phthalate	U		0.282	3.00
Dimethyl phthalate	U		0.283	3.00
Di-n-octyl phthalate	U		0.278	3.00
S octyr prictidiaec			3.270	0.00



ONE LAB. NATIONWIDE.

Semi Volatile Organic Compounds (GC/MS) by Method 625.1

L1088281-01

#### Method Blank (MB)

(MB) R3401482-3 04/13/1	9 12:08				
	MB Result	MB Qualifier	MB MDL	MB RDL	
Analyte	ug/l		ug/l	ug/l	
Pyrene	U		0.330	1.00	
1,2,4-Trichlorobenzene	U		0.355	10.0	
4-Chloro-3-methylphenol	U		0.263	10.0	
2-Chlorophenol	U		0.283	10.0	
2,4-Dichlorophenol	U		0.284	10.0	
2,4-Dimethylphenol	U		0.624	10.0	
4,6-Dinitro-2-methylphenol	U		2.62	10.0	
2,4-Dinitrophenol	U		3.25	10.0	
2-Nitrophenol	U		0.320	10.0	
4-Nitrophenol	U		2.01	10.0	
Pentachlorophenol	U		0.313	10.0	
Phenol	U		0.334	10.0	
2,4,6-Trichlorophenol	U		0.297	10.0	
(S) Nitrobenzene-d5	49.5			15.0-314	
(S) 2-Fluorobiphenyl	48.0			22.0-127	
(S) p-Terphenyl-d14	63.6			29.0-141	
(S) Phenol-d5	24.1			8.00-424	
(S) 2-Fluorophenol	37.8			10.0-120	
(S) 2,4,6-Tribromophenol	51.0			10.0-153	

## Laboratory Control Sample (LCS) • Laboratory Control Sample Duplicate (LCSD)

(LCS) R3401482-1 04/13/19	9 11:27 • (LCSD)	R3401482-2 (	04/13/19 11:47							
	Spike Amount	LCS Result	LCSD Result	LCS Rec.	LCSD Rec.	Rec. Limits	LCS Qualifier	LCSD Qualifier	RPD	RPD Limits
Analyte	ug/l	ug/l	ug/l	%	%	%			%	%
Acenaphthene	50.0	32.8	31.7	65.6	63.4	47.0-145			3.41	48
Acenaphthylene	50.0	31.5	30.7	63.0	61.4	33.0-145			2.57	74
Anthracene	50.0	36.0	35.5	72.0	71.0	27.0-133			1.40	66
Benzidine	100	34.7	40.5	34.7	40.5	1.00-120			15.4	36
Benzo(a)anthracene	50.0	37.0	36.6	74.0	73.2	33.0-143			1.09	53
Benzo(b)fluoranthene	50.0	36.0	35.9	72.0	71.8	24.0-159			0.278	71
Benzo(k)fluoranthene	50.0	36.9	35.9	73.8	71.8	11.0-162			2.75	63
Benzo(g,h,i)perylene	50.0	35.4	35.0	70.8	70.0	1.00-219			1.14	97
Benzo(a)pyrene	50.0	35.0	34.4	70.0	68.8	17.0-163			1.73	72
Bis(2-chlorethoxy)methane	50.0	30.1	29.2	60.2	58.4	1.00-219			3.04	54
Bis(2-chloroethyl)ether	50.0	30.0	28.5	60.0	57.0	33.0-185			5.13	108
Bis(2-chloroisopropyl)ether	50.0	29.9	28.7	59.8	57.4	36.0-166			4.10	76
4-Bromophenyl-phenylether	50.0	37.0	35.7	74.0	71.4	53.0-127			3.58	43
2-Chloronaphthalene	50.0	29.7	28.3	59.4	56.6	60.0-120	<u>J4</u>	<u>J4</u>	4.83	24

















ONE LAB. NATIONWIDE.

Semi Volatile Organic Compounds (GC/MS) by Method 625.1

L1088281-01

#### Laboratory Control Sample (LCS) • Laboratory Control Sample Duplicate (LCSD)

(LCS) R3401482-1 04/13/1				LCC D	I CCD D-	Dec Limit	1.00.0	1.000.0	DDD	DDD Limite	
Analyta	Spike Amount		LCSD Result	LCS Rec. %	LCSD Rec.	Rec. Limits %	LCS Qualifier	LCSD Qualifier	RPD %	RPD Limits %	
Analyte	ug/l	ug/l	ug/l		%						
I-Chlorophenyl-phenylether	50.0	33.7	33.2	67.4	66.4	25.0-158			1.49 1.88	61 87	
Chrysene	50.0	37.6 35.7	36.9 35.2	75.2 71.4	73.8	17.0-168 1.00-227			1.00	126	
Dibenz(a,h)anthracene	50.0				70.4						
3,3-Dichlorobenzidine	100	73.2	72.0	73.2	72.0	1.00-262			1.65	108	
2,4-Dinitrotoluene	50.0	37.4	37.7	74.8	75.4	39.0-139			0.799	42	
,6-Dinitrotoluene	50.0	34.9	34.4	69.8	68.8	50.0-158			1.44	48	
Fluoranthene 	50.0	38.3	38.2	76.6	76.4	26.0-137			0.261	66	
luorene	50.0	33.9	33.4	67.8	66.8	59.0-121			1.49	38	
lexachlorobenzene	50.0	36.4	35.3	72.8	70.6	1.00-152			3.07	55	
Hexachloro-1,3-butadiene	50.0	21.0	18.9	42.0	37.8	24.0-120			10.5	62	
lexachlorocyclopentadiene	50.0	21.4	20.0	42.8	40.0	10.0-120			6.76	31	
lexachloroethane	50.0	19.0	17.4	38.0	34.8	40.0-120	<u>J4</u>	<u>J4</u>	8.79	52	
ndeno(1,2,3-cd)pyrene	50.0	33.8	34.2	67.6	68.4	1.00-171			1.18	99	
sophorone	50.0	31.2	30.0	62.4	60.0	21.0-196			3.92	93	
aphthalene	50.0	26.0	24.4	52.0	48.8	21.0-133			6.35	65	
itrobenzene	50.0	27.6	26.8	55.2	53.6	35.0-180			2.94	62	
-Nitrosodimethylamine	50.0	21.5	20.8	43.0	41.6	10.0-120			3.31	34	
-Nitrosodiphenylamine	50.0	35.0	35.0	70.0	70.0	44.0-120			0.000	21	
-Nitrosodi-n-propylamine	50.0	34.5	33.4	69.0	66.8	1.00-230			3.24	87	
henanthrene	50.0	36.1	35.4	72.2	70.8	54.0-120			1.96	39	
enzylbutyl phthalate	50.0	37.6	37.4	75.2	74.8	1.00-152			0.533	60	
is(2-ethylhexyl)phthalate	50.0	38.4	37.6	76.8	75.2	8.00-158			2.11	82	
i-n-butyl phthalate	50.0	39.2	39.3	78.4	78.6	1.00-120			0.255	47	
iethyl phthalate	50.0	35.5	35.3	71.0	70.6	1.00-120			0.565	100	
imethyl phthalate	50.0	34.9	34.3	69.8	68.6	1.00-120			1.73	183	
i-n-octyl phthalate	50.0	38.9	38.9	77.8	77.8	4.00-146			0.000	69	
yrene	50.0	37.2	36.7	74.4	73.4	52.0-120			1.35	49	
2,4-Trichlorobenzene	50.0	23.0	21.2	46.0	42.4	44.0-142		<u>J4</u>	8.14	50	
-Chloro-3-methylphenol	50.0	33.5	33.6	67.0	67.2	22.0-147		<u>5 i</u>	0.298	73	
-Chlorophenol	50.0	29.1	28.0	58.2	56.0	23.0-134			3.85	61	
,4-Dichlorophenol	50.0	29.4	28.4	58.8	56.8	39.0-135			3.46	50	
,4-Dimethylphenol	50.0	29.4	28.6	58.8	57.2	32.0-130			2.76	58	
,6-Dinitro-2-methylphenol	50.0	39.7	40.2	79.4	80.4	1.00-181			1.25	203	
* *											
4-Dinitrophenol	50.0	30.0	29.8	60.0	59.6	1.00-191			0.669	132	
-Nitrophenol	50.0	31.1	30.4	62.2	60.8	29.0-182			2.28	55	
-Nitrophenol	50.0	17.6	17.9	35.2	35.8	1.00-132			1.69	131	
entachlorophenol 	50.0	30.4	30.5	60.8	61.0	14.0-176			0.328	86	
Phenol	50.0	15.4	15.2	30.8	30.4	5.00-120			1.31	64	
2,4,6-Trichlorophenol	50.0	31.3	30.5	62.6	61.0	37.0-144			2.59	58	
(S) Nitrobenzene-d5	30.0	J1.J	30.3	56.3	53.7	15.0-314			2.33	J0	



ONE LAB. NATIONWIDE.

Semi Volatile Organic Compounds (GC/MS) by Method 625.1

#### Laboratory Control Sample (LCS) • Laboratory Control Sample Duplicate (LCSD)

(LCS) R3401482-1 04/13/19	9 11:27 • (LCSD)	R3401482-2	04/13/19 11:47								
	Spike Amount	LCS Result	LCSD Result	LCS Rec.	LCSD Rec.	Rec. Limits	LCS Qualifier	LCSD Qualifier	RPD	RPD Limits	
Analyte	ug/l	ug/l	ug/l	%	%	%			%	%	
(S) 2-Fluorobiphenyl				60.1	58.1	22.0-127					
(S) p-Terphenyl-d14				72.1	70.2	29.0-141					
(S) Phenol-d5				28.4	27.8	8.00-424					
(S) 2-Fluorophenol				43.3	41.7	10.0-120					
(S) 2,4,6-Tribromophenol				66.0	66.0	10.0-153					





### L1087068-01 Original Sample (OS) • Matrix Spike (MS) • Matrix Spike Duplicate (MSD)

(OS) L1087068-01 04/13/19 14:47 • (MS) R3401475-1 04/13/19 15:11 • (MSD) R3401475-2 04/13/19 15:34												
	Spike Amount	Original Result	MS Result	MSD Result	MS Rec.	MSD Rec.	Dilution	Rec. Limits	MS Qualifier	MSD Qualifier	RPD	RPD Limits
Analyte	ug/l	ug/l	ug/l	ug/l	%	%		%			%	%
Acenaphthene	50.0	U	26.4	30.2	52.8	60.4	1	47.0-145			13.4	48
Acenaphthylene	50.0	U	24.8	28.6	49.6	57.2	1	33.0-145			14.2	74
Anthracene	50.0	U	31.2	35.7	62.4	71.4	1	27.0-133			13.5	66
Benzo(a)anthracene	50.0	U	33.9	37.0	67.8	74.0	1	33.0-143			8.74	53
Benzo(b)fluoranthene	50.0	0.0164	31.3	33.8	62.6	67.6	1	24.0-159			7.68	71
Benzo(k)fluoranthene	50.0	U	32.5	34.3	65.0	68.6	1	11.0-162			5.39	63
Benzo(g,h,i)perylene	50.0	U	33.3	36.1	66.6	72.2	1	1.00-219			8.07	97
Benzo(a)pyrene	50.0	U	31.0	33.2	62.0	66.4	1	17.0-163			6.85	72
Bis(2-chlorethoxy)methane	50.0	U	21.2	23.8	42.4	47.6	1	33.0-184			11.6	54
Bis(2-chloroethyl)ether	50.0	U	18.9	22.7	37.8	45.4	1	12.0-158			18.3	108
Bis(2-chloroisopropyl)ether	50.0	U	22.7	27.5	45.4	55.0	1	36.0-166			19.1	76
4-Bromophenyl-phenylether	50.0	U	30.4	33.3	60.8	66.6	1	53.0-127			9.11	43
2-Chloronaphthalene	50.0	U	22.9	26.6	45.8	53.2	1	60.0-120	<u>J6</u>	<u>J6</u>	14.9	24
4-Chlorophenyl-phenylether	50.0	U	27.6	31.1	55.2	62.2	1	25.0-158			11.9	61
Chrysene	50.0	U	31.4	34.1	62.8	68.2	1	17.0-168			8.24	87
Dibenz(a,h)anthracene	50.0	U	32.7	35.2	65.4	70.4	1	1.00-227			7.36	126
3,3-Dichlorobenzidine	100	U	38.9	50.5	38.9	50.5	1	1.00-262			26.0	108
2,4-Dinitrotoluene	50.0	U	33.7	38.7	67.4	77.4	1	39.0-139			13.8	42
2,6-Dinitrotoluene	50.0	U	29.2	33.2	58.4	66.4	1	50.0-158			12.8	48
Benzidine	100	U	ND	4.71	0.000	4.71	1	1.00-120	<u>J6</u>	<u>J3</u>	200	40
Fluoranthene	50.0	U	36.0	39.4	72.0	78.8	1	26.0-137			9.02	66
Fluorene	50.0	U	28.6	32.7	57.2	65.4	1	59.0-121	<u>J6</u>		13.4	38
Hexachlorobenzene	50.0	U	29.5	32.9	59.0	65.8	1	1.00-152			10.9	55
Hexachloro-1,3-butadiene	50.0	U	18.2	21.3	36.4	42.6	1	24.0-120			15.7	62
Hexachlorocyclopentadiene	50.0	U	17.1	20.3	34.2	40.6	1	10.0-146			17.1	34
Hexachloroethane	50.0	U	15.7	18.4	31.4	36.8	1	40.0-120	<u>J6</u>	<u>J6</u>	15.8	52
Indeno(1,2,3-cd)pyrene	50.0	U	32.0	34.8	64.0	69.6	1	1.00-171			8.38	99
Isophorone	50.0	U	22.0	24.6	44.0	49.2	1	21.0-196			11.2	93











(S) 2-Fluorophenol

(S) 2,4,6-Tribromophenol

#### QUALITY CONTROL SUMMARY

ONE LAB. NATIONWIDE.

Semi Volatile Organic Compounds (GC/MS) by Method 625.1

#### L1087068-01 Original Sample (OS) • Matrix Spike (MS) • Matrix Spike Duplicate (MSD)

(OS) L1087068-01 04/13/19 14:47 • (MS) R3401475-1 04/13/19 15:11 • (MSD) R3401475-2 04/13/19 15:34

,	Spike Amount	Original Result	MS Result	MSD Result	MS Rec.	MSD Rec.	Dilution	Rec. Limits	MS Qualifier	MSD Qualifier	RPD	RPD Limits
Analyte	ug/l	ug/l	ug/l	ug/l	%	%		%			%	%
Naphthalene	50.0	U	20.9	24.0	41.8	48.0	1	21.0-133			13.8	65
Nitrobenzene	50.0	0.827	21.3	25.2	40.9	48.7	1	35.0-180			16.8	62
n-Nitrosodimethylamine	50.0	U	19.6	24.1	39.2	48.2	1	10.0-120			20.6	40
n-Nitrosodiphenylamine	50.0	U	31.1	35.5	62.2	71.0	1	16.0-160			13.2	28
n-Nitrosodi-n-propylamine	50.0	U	23.1	27.2	46.2	54.4	1	1.00-230			16.3	87
Phenanthrene	50.0	U	31.9	34.9	63.8	69.8	1	54.0-120			8.98	39
Benzylbutyl phthalate	50.0	U	37.4	40.2	74.8	80.4	1	1.00-152			7.22	60
Bis(2-ethylhexyl)phthalate	50.0	0.772	38.4	41.5	75.3	81.5	1	8.00-158			7.76	82
Di-n-butyl phthalate	50.0	U	38.9	43.0	77.8	86.0	1	1.00-120			10.0	47
Diethyl phthalate	50.0	U	33.2	36.8	66.4	73.6	1	1.00-120			10.3	100
Dimethyl phthalate	50.0	U	30.0	33.5	60.0	67.0	1	1.00-120			11.0	183
Di-n-octyl phthalate	50.0	0.420	40.9	44.6	81.0	88.4	1	4.00-146			8.65	69
Pyrene	50.0	U	31.1	34.2	62.2	68.4	1	52.0-120			9.49	49
1,2,4-Trichlorobenzene	50.0	U	18.7	21.3	37.4	42.6	1	44.0-142	<u>J6</u>	<u>J6</u>	13.0	50
4-Chloro-3-methylphenol	50.0	U	30.1	34.3	60.2	68.6	1	22.0-147			13.0	73
2-Chlorophenol	50.0	U	22.0	25.8	44.0	51.6	1	23.0-134			15.9	61
2,4-Dichlorophenol	50.0	U	26.9	31.8	53.8	63.6	1	39.0-135			16.7	50
2,4-Dimethylphenol	50.0	U	26.1	29.3	52.2	58.6	1	32.0-120			11.6	58
4,6-Dinitro-2-methylphenol	50.0	U	42.7	49.2	85.4	98.4	1	1.00-181			14.1	203
2,4-Dinitrophenol	50.0	U	28.9	33.6	57.8	67.2	1	1.00-191			15.0	132
2-Nitrophenol	50.0	U	28.7	33.1	57.4	66.2	1	29.0-182			14.2	55
4-Nitrophenol	50.0	U	16.2	18.4	32.4	36.8	1	1.00-132			12.7	131
Pentachlorophenol	50.0	U	29.8	32.8	59.6	65.6	1	14.0-176			9.58	86
Phenol	50.0	U	11.1	13.7	22.2	27.4	1	5.00-120			21.0	64
2,4,6-Trichlorophenol	50.0	U	27.5	32.2	55.0	64.4	1	37.0-144			15.7	58
(S) Nitrobenzene-d5					44.0	50.0		15.0-314				
(S) 2-Fluorobiphenyl					47.6	54.3		22.0-127				
(S) p-Terphenyl-d14					60.3	65.4		29.0-141				
(S) Phenol-d5					19.9	22.0		8.00-424				





















32.5

65.0

38.3

72.0

10.0-120

10.0-153

#### **GLOSSARY OF TERMS**

#### Guide to Reading and Understanding Your Laboratory Report

The information below is designed to better explain the various terms used in your report of analytical results from the Laboratory. This is not intended as a comprehensive explanation, and if you have additional questions please contact your project representative.

#### Abbreviations and Definitions

Appleviations and	d Definitions
MDL	Method Detection Limit.
ND	Not detected at the Reporting Limit (or MDL where applicable).
RDL	Reported Detection Limit.
Rec.	Recovery.
RPD	Relative Percent Difference.
SDG	Sample Delivery Group.
(S)	Surrogate (Surrogate Standard) - Analytes added to every blank, sample, Laboratory Control Sample/Duplicate and Matrix Spike/Duplicate; used to evaluate analytical efficiency by measuring recovery. Surrogates are not expected to be detected in all environmental media.
U	Not detected at the Reporting Limit (or MDL where applicable).
Analyte	The name of the particular compound or analysis performed. Some Analyses and Methods will have multiple analytes reported.
Dilution	If the sample matrix contains an interfering material, the sample preparation volume or weight values differ from the standard, or if concentrations of analytes in the sample are higher than the highest limit of concentration that the laboratory can accurately report, the sample may be diluted for analysis. If a value different than 1 is used in this field, the result reported has already been corrected for this factor.
Limits	These are the target % recovery ranges or % difference value that the laboratory has historically determined as normal for the method and analyte being reported. Successful QC Sample analysis will target all analytes recovered or duplicated within these ranges.
Original Sample	The non-spiked sample in the prep batch used to determine the Relative Percent Difference (RPD) from a quality control sample. The Original Sample may not be included within the reported SDG.
Qualifier	This column provides a letter and/or number designation that corresponds to additional information concerning the result reported. If a Qualifier is present, a definition per Qualifier is provided within the Glossary and Definitions page and potentially a discussion of possible implications of the Qualifier in the Case Narrative if applicable.
Result	The actual analytical final result (corrected for any sample specific characteristics) reported for your sample. If there was no measurable result returned for a specific analyte, the result in this column may state "ND" (Not Detected) or "BDL" (Below Detectable Levels). The information in the results column should always be accompanied by either an MDL (Method Detection Limit) or RDL (Reporting Detection Limit) that defines the lowest value that the laboratory could detect or report for this analyte.
Uncertainty (Radiochemistry)	Confidence level of 2 sigma.
Case Narrative (Cn)	A brief discussion about the included sample results, including a discussion of any non-conformances to protocol observed either at sample receipt by the laboratory from the field or during the analytical process. If present, there will be a section in the Case Narrative to discuss the meaning of any data qualifiers used in the report.
Quality Control Summary (Qc)	This section of the report includes the results of the laboratory quality control analyses required by procedure or analytical methods to assist in evaluating the validity of the results reported for your samples. These analyses are not being performed on your samples typically, but on laboratory generated material.
Sample Chain of Custody (Sc)	This is the document created in the field when your samples were initially collected. This is used to verify the time and date of collection, the person collecting the samples, and the analyses that the laboratory is requested to perform. This chain of custody also documents all persons (excluding commercial shippers) that have had control or possession of the samples from the time of collection until delivery to the laboratory for analysis.
Sample Results (Sr)	This section of your report will provide the results of all testing performed on your samples. These results are provided by sample ID and are separated by the analyses performed on each sample. The header line of each analysis section for each sample will provide the name and method number for the analysis reported.
Sample Summary (Ss)	This section of the Analytical Report defines the specific analyses performed for each sample ID, including the dates and times of preparation and/or analysis.

#### Qualifier Description

J	The identification of the analyte is acceptable; the reported value is an estimate.
J3	The associated batch QC was outside the established quality control range for precision.
J4	The associated batch QC was outside the established quality control range for accuracy.
16	The sample matrix interfered with the ability to make any accurate determination; spike value is low









Ss











#### **ACCREDITATIONS & LOCATIONS**





#### **State Accreditations**

Alabama	40660
Alaska	17-026
Arizona	AZ0612
Arkansas	88-0469
California	2932
Colorado	TN00003
Connecticut	PH-0197
Florida	E87487
Georgia	NELAP
Georgia <sup>1</sup>	923
Idaho	TN00003
Illinois	200008
Indiana	C-TN-01
Iowa	364
Kansas	E-10277
Kentucky 16	90010
Kentucky <sup>2</sup>	16
Louisiana	Al30792
Louisiana <sup>1</sup>	LA180010
Maine	TN0002
Maryland	324
Massachusetts	M-TN003
Michigan	9958
Minnesota	047-999-395
Mississippi	TN00003
Missouri	340
Montana	CERT0086

Nationalis	NE OC 4E OE
Nebraska	NE-OS-15-05
Nevada	TN-03-2002-34
New Hampshire	2975
New Jersey–NELAP	TN002
New Mexico <sup>1</sup>	n/a
New York	11742
North Carolina	Env375
North Carolina <sup>1</sup>	DW21704
North Carolina <sup>3</sup>	41
North Dakota	R-140
Ohio-VAP	CL0069
Oklahoma	9915
Oregon	TN200002
Pennsylvania	68-02979
Rhode Island	LAO00356
South Carolina	84004
South Dakota	n/a
Tennessee 1 4	2006
Texas	T104704245-18-15
Texas <sup>5</sup>	LAB0152
Utah	TN00003
Vermont	VT2006
Virginia	460132
Washington	C847
West Virginia	233
Wisconsin	9980939910
Wyoming	A2LA
,9	

#### Third Party Federal Accreditations

A2LA – ISO 17025	1461.01
A2LA - ISO 17025 5	1461.02
Canada	1461.01
EPA-Crypto	TN00003

AIHA-LAP,LLC EMLAP	100789
DOD	1461.01
USDA	P330-15-00234

<sup>&</sup>lt;sup>1</sup> Drinking Water <sup>2</sup> Underground Storage Tanks <sup>3</sup> Aquatic Toxicity <sup>4</sup> Chemical/Microbiological <sup>5</sup> Mold <sup>6</sup> Wastewater n/a Accreditation not applicable

#### Our Locations

Pace National has sixty-four client support centers that provide sample pickup and/or the delivery of sampling supplies. If you would like assistance from one of our support offices, please contact our main office. Pace National performs all testing at our central laboratory.



















PAGE:

19 of 20

		Agent Agen	Billing Info	rmation.					Δ	nalysis /	Contair	er / Pre	eservat	ive			Chain of Cust	tody	Page of
Dunckies and Dunham PO Box 639 Cary, NC 27512	1		Project N 511 Keis Cary, NC	ler Drive, Su	ite 102	Pres Chk							Pace Analytical Netional Center for Testing & Innovati						
Report to:			Email To: r	kolb@duncklee	dunham.com										12065 Lebanon Rd Mount Juliet, TN 371 Phone: 615-758-5851			TN 37122	0.430
Project Description: NCDOT R-2511 Beaut	fort and Ma	rtin Coun	tie	City/State (A	Ushington	and / NC			157							Phone: 800-767-5859 Fax: 615-758-5859		<b>高級</b>	
Phone: <b>919-858-9898</b> Fax: <b>919-858-9899</b>	Client Project	1939		Lab Project # DUNDUNNC-NCDOT R2511			NoPres										L# L10	કક: )78	
Alec Dziwanowski		D&D standard			7			DH-G		5							Acctnum: C		
Collected by (signature):  Aut June 15 Immediately Packed on Ice N Y	Rush? (LSame DaNext DaTwo DayThree Da	y 5 Day		Quote #	esults Needed	No.	3 100ml Amb	9 40mlAmb-HC									Prelogin: P	699	
Sample ID	Comp/Grab	Matrix *	Depth	Date	Time	Cntrs		6200									Shipped Via		Sample # (lab only)
TW-l	Grab	GW	NA	1 4/8/1	9 1450	)   5	X	X									Remarks		-01
TW-Z		GW			9 1800		X	X											-02
TW-3		GW		4/9/10		economic decision is a	X	Х											-03
TW-4		GW		4/10/19	11120	5	X	Х											-04
TW-5	J	GW	J	4/10/10	1 1215	5	X	Х								13.5			
		GW <sup>™</sup>				5	X	X	NO.										
										RAD	SCR	EEN:	<0.5	mR/h					
* Matrix:  SS - Soil AIR - Air F - Filter  GW - Groundwater B - Bioassay  WW - WasteWater  DW - Drinking Water  OT - Other	Samples retur		when	→ we we we know	Will Cont	eact -	the cod	lab it to	sted			TemOth			Bottl Corre Suffi	Seal Pr Signed, les arr ect bot icient	rive intac ttles used volume se If Appli	act:	A A A A A A A A A A A A A A A A A A A
Relinquished by: (Signature)  Relinquished by: (Signature)		Date:	/19	Fime:	Received by: (Signature of Signature of Sign	11	1	/	7	Trip Bla	4	C Bot	HCL / TBR ttles Rec	МеоН	Prese	ervatio	eadspace: on Correct on required b		n: Date/Time
Relinguished by (Stenature)		Date:		/55 S /	Received for lab	by: (Sign	ature)			2-5 Date: 1	-0.1= 19		ne:	0	Ном.	03-	-0237		Condition: NCF / OK

# Divider Page



# ANALYTICAL REPORT

April 26, 2019

#### **Duncklee and Dunham**

Sample Delivery Group: L1091336 Samples Received: 04/11/2019 Project Number: 201939

Description: NCDOT R-2511 Beaufort and Martin Counties-Parcel 65

Report To: Rick Kolb

PO Box 639

Cary, NC 27512

Sr

Gl

ΆΙ



Entire Report Reviewed By:

Heather J Wagner

Hanhlage

Project Manager Results relate only to the items tested or calibrated and are reported as rounded values. This test report shall not be reproduced, except in full, without written approval of the laboratory. Where applicable, sampling conducted by Pace National is performed per guidance provided in laboratory standard operating procedures: 060302, 060303, and 060304.

















Cp: Cover Page	1
Tc: Table of Contents	2
Ss: Sample Summary	3
Cn: Case Narrative	4
Sr: Sample Results	5
TW-1 L1091336-01	5
Qc: Quality Control Summary	6
Volatile Petroleum Hydrocarbons by Method MADEPV	6
GI: Glossary of Terms	7
Al: Accreditations & Locations	8
Sc: Sample Chain of Custody	9























TW-1 L1091336-01 GW			Collected by Alec Dziwanowski	Collected date/time 04/08/19 14:50	Received date/ 04/11/19 09:00	
Method	Batch	Dilution	Preparation	Analysis	Analyst	Location
			date/time	date/time		
Volatile Petroleum Hydrocarbons by Method MADEPV	WG1270096	5	04/22/19 18:44	04/22/19 18:44	ACG	Mt. Juliet. TN





















All sample aliquots were received at the correct temperature, in the proper containers, with the appropriate preservatives, and within method specified holding times, unless qualified or notated within the report. Where applicable, all MDL (LOD) and RDL (LOQ) values reported for environmental samples have been corrected for the dilution factor used in the analysis. All Method and Batch Quality Control are within established criteria except where addressed in this case narrative, a non-conformance form or properly qualified within the sample results. By my digital signature below, I affirm to the best of my knowledge, all problems/anomalies observed by the laboratory as having the potential to affect the quality of the data have been identified by the laboratory, and no information or data have been knowingly withheld that would affect the quality of the data.





















Heather J Wagner Project Manager

#### Project Narrative

Sample TW-1 is reported separately per client request. All samples listed on the attached COC have been reported individually under SDG number L1091336 based on their Parcel ID.

ONE LAB. NATIONWIDE.

Collected date/time: 04/08/19 14:50

L1091336

#### Volatile Petroleum Hydrocarbons by Method MADEPV

	Result	Qualifier	MDL	RDL	Dilution	Analysis	Batch
Analyte	ug/l		ug/l	ug/l		date / time	
Unadjusted C5-C8 Aliphatics	1310		166	500	5	04/22/2019 18:44	WG1270096
Unadjusted C9-C12 Aliphatics	2250		166	500	5	04/22/2019 18:44	WG1270096
Unadjusted C9-C10 Aromatics	3540		166	500	5	04/22/2019 18:44	WG1270096
Total VPH	7100		166	500	5	04/22/2019 18:44	WG1270096
(S) 2,5-Dibromotoluene(FID)	99.5			70.0-130		04/22/2019 18:44	WG1270096
(S) 2,5-Dibromotoluene(PID)	91.9			70.0-130		04/22/2019 18:44	WG1270096



















ONE LAB. NATIONWIDE.

Volatile Petroleum Hydrocarbons by Method MADEPV

L1091336-01

#### Method Blank (MB)

(MB) R3404446-3 04/22/1	19 17:38			
	MB Result	MB Qualifier	MB MDL	MB RDL
Analyte	ug/l		ug/l	ug/l
Unadjusted C5-C8 Aliphatics	U		33.3	100
Unadjusted C9-C12 Aliphatics	U		33.3	100
Unadjusted C9-C10 Aromatics	U		33.3	100
Total VPH	U		33.3	100
(S) 2,5-Dibromotoluene(FID)	96.7			70.0-130
(S) 2,5-Dibromotoluene(PID)	91.2			70.0-130

#### Laboratory Control Sample (LCS) • Laboratory Control Sample Duplicate (LCSD)

(LCS) R3404446-1 04/22/	19 15:28 • (LCSI	D) R3404446-	2 04/22/19 15:5	59						
	Spike Amount	LCS Result	LCSD Result	LCS Rec.	LCSD Rec.	Rec. Limits	LCS Qualifier	LCSD Qualifier	RPD	RPD Limits
Analyte	ug/l	ug/l	ug/l	%	%	%			%	%
Unadjusted C5-C8 Aliphatics	1200	1030	1030	86.0	86.2	70.0-130			0.289	25
Unadjusted C9-C12 Aliphatics	1400	1280	1290	91.5	92.1	70.0-130			0.700	25
Unadjusted C9-C10 Aromatics	200	159	160	79.5	79.9	70.0-130			0.510	25
Total VPH	2800	2470	2480	88.2	88.6	70.0-130			0.445	25
(S) 2,5-Dibromotoluene(FID)				95.5	99.0	70.0-130				
(S) 2,5-Dibromotoluene(PID)				90.8	92.8	70.0-130				

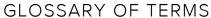








PAGE:



#### Guide to Reading and Understanding Your Laboratory Report

The information below is designed to better explain the various terms used in your report of analytical results from the Laboratory. This is not intended as a comprehensive explanation, and if you have additional questions please contact your project representative.

#### Abbreviations and Definitions

Delimitions
Method Detection Limit.
Reported Detection Limit.
Recovery.
Relative Percent Difference.
Sample Delivery Group.
Surrogate (Surrogate Standard) - Analytes added to every blank, sample, Laboratory Control Sample/Duplicate and Matrix Spike/Duplicate; used to evaluate analytical efficiency by measuring recovery. Surrogates are not expected to be detected in all environmental media.
Not detected at the Reporting Limit (or MDL where applicable).
The name of the particular compound or analysis performed. Some Analyses and Methods will have multiple analytes reported.
If the sample matrix contains an interfering material, the sample preparation volume or weight values differ from the standard, or if concentrations of analytes in the sample are higher than the highest limit of concentration that the laboratory can accurately report, the sample may be diluted for analysis. If a value different than 1 is used in this field, the result reported has already been corrected for this factor.
These are the target % recovery ranges or % difference value that the laboratory has historically determined as normal for the method and analyte being reported. Successful QC Sample analysis will target all analytes recovered or duplicated within these ranges.
This column provides a letter and/or number designation that corresponds to additional information concerning the result reported. If a Qualifier is present, a definition per Qualifier is provided within the Glossary and Definitions page and potentially a discussion of possible implications of the Qualifier in the Case Narrative if applicable.
The actual analytical final result (corrected for any sample specific characteristics) reported for your sample. If there was no measurable result returned for a specific analyte, the result in this column may state "ND" (Not Detected) or "BDL" (Below Detectable Levels). The information in the results column should always be accompanied by either an MDL (Method Detection Limit) or RDL (Reporting Detection Limit) that defines the lowest value that the laboratory could detect or report for this analyte.
Confidence level of 2 sigma.
A brief discussion about the included sample results, including a discussion of any non-conformances to protocol observed either at sample receipt by the laboratory from the field or during the analytical process. If present, there will be a section in the Case Narrative to discuss the meaning of any data qualifiers used in the report.
This section of the report includes the results of the laboratory quality control analyses required by procedure or analytical methods to assist in evaluating the validity of the results reported for your samples. These analyses are not being performed on your samples typically, but on laboratory generated material.
This is the document created in the field when your samples were initially collected. This is used to verify the time and date of collection, the person collecting the samples, and the analyses that the laboratory is requested to perform. This chain of custody also documents all persons (excluding commercial shippers) that have had control or possession of the samples from the time of collection until delivery to the laboratory for analysis.
This section of your report will provide the results of all testing performed on your samples. These results are provided by sample ID and are separated by the analyses performed on each sample. The header line of each analysis section for each sample will provide the name and method number for the analysis reported.
This section of the Analytical Report defines the specific analyses performed for each sample ID, including the dates and times of preparation and/or analysis.

#### Qualifier Description

The remainder of this page intentionally left blank, there are no qualifiers applied to this SDG.























#### **ACCREDITATIONS & LOCATIONS**





#### State Accreditations

State Accreditations	
Alabama	40660
Alaska	17-026
Arizona	AZ0612
Arkansas	88-0469
California	2932
Colorado	TN00003
Connecticut	PH-0197
Florida	E87487
Georgia	NELAP
Georgia <sup>1</sup>	923
Idaho	TN00003
Illinois	200008
Indiana	C-TN-01
lowa	364
Kansas	E-10277
Kentucky <sup>1 6</sup>	90010
Kentucky <sup>2</sup>	16
Louisiana	Al30792
Louisiana <sup>1</sup>	LA180010
Maine	TN0002
Maryland	324
Massachusetts	M-TN003
Michigan	9958
Minnesota	047-999-395
Mississippi	TN00003
Missouri	340
Montana	CERT0086

Nebraska	NE-OS-15-05
Nevada	TN-03-2002-34
New Hampshire	2975
New Jersey-NELAP	TN002
New Mexico <sup>1</sup>	n/a
New York	11742
North Carolina	Env375
North Carolina <sup>1</sup>	DW21704
North Carolina <sup>3</sup>	41
North Dakota	R-140
Ohio-VAP	CL0069
Oklahoma	9915
Oregon	TN200002
Pennsylvania	68-02979
Rhode Island	LAO00356
South Carolina	84004
South Dakota	n/a
Tennessee 1 4	2006
Texas	T104704245-18-15
Texas <sup>5</sup>	LAB0152
Utah	TN00003
Vermont	VT2006
Virginia	460132
Washington	C847
West Virginia	233
Wisconsin	9980939910
Wyoming	A2LA

#### Third Party Federal Accreditations

A2LA – ISO 17025	1461.01	
A2LA - ISO 17025 5	1461.02	
Canada	1461.01	
EPA-Crypto	TN00003	

AIHA-LAP,LLC EMLAP	100789
DOD	1461.01
USDA	P330-15-00234

<sup>&</sup>lt;sup>1</sup> Drinking Water <sup>2</sup> Underground Storage Tanks <sup>3</sup> Aquatic Toxicity <sup>4</sup> Chemical/Microbiological <sup>5</sup> Mold <sup>6</sup> Wastewater n/a Accreditation not applicable

#### Our Locations

Pace National has sixty-four client support centers that provide sample pickup and/or the delivery of sampling supplies. If you would like assistance from one of our support offices, please contact our main office. Pace National performs all testing at our central laboratory.



















PAGE:

8 of 10

			Billing Inform	nation					ļ .	4. 6	Ar	nalysis /	Contair	er / Pre	servativ	re .	. 7. 44.	Chain of Cus	tody	Page of	
			511 Keisle	Project Manager 511 Keisler Drive, Suite 102 Cary, NC 27518														Pic	) ace An ores Center	alytical® for Teating & Innovestio	
Report to:		Email To: rk			7 14 2 (1) (1) (1) (1) (1)								12065 Lebano Mount Juliet, Phone: 615-7	TN 37122 58-5858							
Project Description: NCDOT R-2511 Beaufort and Martin Counti			tie	city/state Washington and williamston / A						***								Phone: 800-767-5859 Fax: 615-758-5859			
Phone: 919-858-9898   Client Project # 201939				Lab Project # DUNDUNNC-NCDOT R2511																1336	
ollected by (print): Alec Dziwanowski	by (print): Site/Facility ID #			P.O.#					Amb NoPres	DH-								Acctnum: Template	DUND	DUNNC	
collected by (signature):	Same Day Five Day  Next Day 5 Day (Rad Only)  Two Day 10 Day (Rad Only)				Quote #  Date Results Needed					40mlAmb-HCl								Prelogin:	P6992		
Packed on Ice N Y Sample ID	Three Da	Matrix *	Depth		Date		Time	of Cntrs	8/8/			Shipped Via Remarks		Sample # (lab only)							
TW-1	Grab	GW	NA	L	1/8	19	1450	5	X	X										-01	
TW-Z	101100	GW		4	181	19	1800	5	X	Х										-02	
7W-3		GW		4	9	19	1655	5	Х	Х					1000			From Section (195)		-03-	
TW-4	Table 1	GW			hol	19	1120	5	Х	X								The place of the second		-04	
TW-5		GW	1			19	1215	5	X	Х											
W C		GW 4						5	X	X	10										
		The state of the s										RAI	SCF	REEN:	<0.5	mR/hi					
The second secon		Pleas								2									17.		
* Matrix: SS - Soil AIR - Air F - Filter GW - Groundwater B - Bioassay WW - WasteWater DW - Drinking Water OT - Other  * Matrix: B - Bioassay WW Samples returned via:UPS V_FedExCourier			u-5 -> we will content then we know if we i					the ed	lab	sted	pH femp Flow Other					Sample Receipt Checklist COC Seal Present/Intact: NP Y COC Signed/Accurate: TY Bottles arrive intact: JY Correct bottles used: JY Sufficient volume sent: JY VOA Zero Headspace: JY					
Relinquished by: (Signature)					Time: Received by: (Signature							Trip Blank Received: Yes / No HCL / MeoH TBR					Preserv	Preservation Correct/Checked: TY			
Relinquished by (Signature)	7	Date:	260	Time:	-c	Rec	perved by: (Sie)	swiet.				Temp:	-0.1		1 2		III preser	-ution required	37 COS	oce in the	
Relinguished by (Stanature)	The second secon	Date:		Time:	7	Red	ceived for lab b	y: (Sign	ature)			Date:	1 4	Т	ime:		Hold.	03-0237		Condition:	

#### **Andy Vann**

From: Heather Wagner

**Sent:** Monday, April 22, 2019 9:09 AM

To: Login

**Subject:** L1088281 - relog for VPH - expires today

Please relog L1088281-01, -02, -03 and -04 for VPHNC. -01 and -02 go out of hold today. R5 due 4/29

Thanks,

Heather Wagner

Project Manager

Pace Analytical National Center for Testing & Innovation 12065 Lebanon Road | Mt. Juliet, TN 37122 Office 615.773.9686 | Cell 615.289.9801 hwagner@pacenational.com | pacenational.com

ESC Lab Sciences is now Pace Analytical National Center for Testing & Innovation! Please make note of my new email address and website.