# **Preliminary Site Assessment**

US 221 South of US 74 Business (Charlotte Road) to North of SR 1366 (Roper Loop Road) Parcel 243 – Heath and Erin McSwain 174 US Highway 64, Rutherfordton, North Carolina State Project No. R-2233BB WBS Element: 34400.1.S5 December 1, 2017

Terracon Project No. 71177323



Prepared for: North Carolina Department of Transportation Raleigh, North Carolina

## **Prepared by:**

Terracon Consultants, Inc. Charlotte, North Carolina



# TABLE OF CONTENTS

#### Page No.

1.0	INTRODUCTION	.1
1.1	Site Description	.1
1.2	Site History	.1
1.3	Scope of Work	.1
1.4	Standard of Care	.2
1.5	Additional Scope Limitations	.2
1.6	Reliance	.2
2.0	FIELD ACTIVITIES	.2
2.1	Geophysical Survey	.3
2.2	Soil Sampling	.3
3.0	DATA EVALUATION	
3.1	Soil Analytical Results	.4
4.0	CONCLUSIONS AND RECOMMENDATIONS	

## TABLES

- Table 1 Summary of Field Screening Results
- Table 2 Summary of Soil Analytical Results

### EXHIBITS

- Exhibit 1 Topographic Vicinity Map
- Exhibit 2A Site Diagram with Soil Boring Locations
- Exhibit 2B Site Diagram with Soil Boring Locations and Analytical Data

## APPENDICES

- Appendix A: Geophysical Survey Report
- Appendix B: Soil Boring Logs
- Appendix C: Laboratory Analytical Reports and Chain-of-Custody Forms

December 1, 2017



North Carolina Department of Transportation Attention: Mr. Craig Haden GeoEnvironmental Engineering Unit Century Center Complex Building B 1020 Birch Ridge Drive Raleigh, North Carolina 27610

Re: Preliminary Site Assessment (PSA)
US 221 South of US 74 Business (Charlotte Road) to North SR 1366 (Roper Loop Road)
Parcel 243 – Heath and Erin McSwain
174 US Highway 64, Rutherfordton, North Carolina
State Project No. R-2233BB
WBS Element: 34400.1.S5

Dear Mr. Haden:

Terracon Consultants, Inc. (Terracon) is pleased to submit a Preliminary Site Assessment (PSA) report for the above referenced site. This assessment was performed in accordance with our Proposal for Preliminary Site Assessment (Terracon Proposal No. P71177323) dated June 2, 2017. This report includes the findings of the investigation, and provides our conclusions and recommendations.

Terracon appreciates the opportunity to provide these services to the North Carolina Department of Transportation (NCDOT). If you have any questions concerning this report or need additional information, please contact us at 919-873-2211.

Sincerely,

#### Terracon Consultants, Inc.

Senior Staff Environmental Engineer

Prepared by:

S. Alex Chinery, E.I.

— DocuSigned by: *S. Alex Chrinery* — F3F142104F4941D...

Reviewed by:

— DocuSigned by: *Christopher L. Corbited* — D334903BD0324DE...

Christopher L. Corbitt, P.G. Senior Geologist

Terracon Consultants, Inc. 2020 Starita Road, Suite E Charlotte, NC 28206 P [704] 509 1777 F [704] 509 1888 terracon.com

## PRELIMINARY SITE ASSESSMENT

# US 221 SOUTH OF US 74 BUSINESS (CHARLOTTE ROAD) TO NORTH SR 1366 (ROPER LOOP ROAD) RUTHERFORDTON, RUTHERFORD COUNTY, NORTH CAROLINA STATE PROJECT NO. R-2233BB WBS ELEMENT: 34400.1.S5 PARCEL 243 – HEATH AND ERIN MCSWAIN 174 US HIGHWAY 64, RUTHERFORDTON, NORTH CAROLINA

# **1.0 INTRODUCTION**

Site Name	US 221 South of US 74 Business (Charlotte Road) to North SR 1366 (Roper Loop Road) in Rutherfordton
Site Location/Address	174 US Highway 64, Rutherfordton, NC 27834 (Rutherford County Tax PIN: 1628243)
General Site Description	The site is occupied by a commercial building that is currently operating as D&J Used Cars.

### 1.1 Site Description

### 1.2 Site History

The site is located at 174 US Highway 64 in Rutherfordton, Rutherford County, North Carolina (site). At the time of the PSA, the site was developed as a one-story commercial building occupied by D&J Used Cars. According to the property owner, the facility operates as a vehicle sales lot and conducts auto detailing activities. According to available regulatory information, the site does not appear in the UST registry and there are no known release incidents associated with the site.

### 1.3 Scope of Work

Terracon conducted the following Preliminary Site Assessment (PSA) scope of work in accordance with Terracon's Proposal No. P71177323 dated June 2, 2017. This PSA is being completed prior to planned roadway improvements along US Highway 221 in Rutherfordton, North Carolina. The scope of work included a geophysical investigation, collection of two soil samples and preparation of a report documenting the investigation activities. The PSA is not intended to delineate potential impacts. The PSA was performed within the proposed right-of-way (ROW) as indicated by North Carolina Department of Transportation (NCDOT) provided plan sheets.

#### **Preliminary Site Assessment**

Parcel 243 – Heath and Erin McSwain Rutherfordton, North Carolina December 1, 2017 Terracon Project No. 71177323



## 1.4 Standard of Care

Terracon's services were performed in a manner consistent with generally accepted practices of the profession undertaken in similar studies in the same geographical area during the same time period. Terracon makes no warranties, either expressed or implied, regarding the findings, conclusions or recommendations. Please note that Terracon does not warrant the work of laboratories, regulatory agencies or other third parties supplying information used in the preparation of the report. These services were performed in accordance with Terracon Proposal No. P71177323 dated June 2, 2017 and were not conducted in accordance with ASTM E1903-11.

### 1.5 Additional Scope Limitations

Findings, conclusions and recommendations resulting from these services are based upon information derived from the on-site activities and other services performed under this scope of work; such information is subject to change over time. Certain indicators of the presence of hazardous substances, petroleum products, or other constituents may have been latent, inaccessible, unobservable, undetectable or not present during these services; thus, we cannot represent that the site is free of hazardous substances, toxic materials, petroleum products, or other latent conditions beyond those identified during this PSA. Subsurface conditions may vary from those encountered at specific borings or wells or during other surveys, tests, assessments, investigations or exploratory services; the data, interpretations, findings, and our recommendations are based solely upon data obtained at the time and within the scope of these services.

#### 1.6 Reliance

This report has been prepared for the exclusive use of the NCDOT. Authorization for use or reliance by any other party (except a governmental entity having jurisdiction over the site) is prohibited without the expressed written authorization of the client and Terracon.

# 2.0 FIELD ACTIVITIES

The following PSA activities are presented in the order that they were conducted in the field.

**Exhibit 1** presents the topography of the site on a portion of the USGS topographic quadrangle map of Rutherfordton North, NC 2002. **Exhibit 2** is a site layout plan that indicates the approximate locations of the site features and soil boring locations.



## 2.1 Geophysical Survey

On July 28 and August 2, 2017, Geophysical Survey Investigations, conducted a geophysical investigation at the site in an effort to evaluate and detect potentially unknown, metallic underground storage tanks and buried utilities beneath the proposed ROW area. The geophysical investigation included an electromagnetic (EM) induction survey using a Geonics EM61-MK2A metal detection instrument with a Hemisphere A101 GPS unit and a ground penetrating radar (GPR) survey using a Geophysical Survey Systems SIR-3000 unit equipped with a 400 MHz antenna.

The geophysical investigation detected evidence of an unknown subsurface metallic conduit which was identified as a potential UST on the site. The metal detection and GPR scans also identified underground utility lines reinforced concrete pavement and metallic conduits. A copy of the geophysical report is included in **Appendix A**.

## 2.2 Soil Sampling

Based on the findings of the geophysical investigation and Terracon's site observations, Terracon provided oversight for the advancement of two soil borings (B-243-1 and B-243-2) within the NCDOT ROW of Parcel 243. The borings were completed by a North Carolina Certified Well Contractor (Innovative Environmental Technologies) using a track-mount Geoprobe® direct-push drill rig.

Soil samples were collected in 5-foot, disposable, Macro-Core® sampler tubes to document soil lithology, color, moisture content, and sensory evidence of impacts. Each soil sample was screened for organic vapors using an 11.7 eV photoionization detector (PID). The PID data were collected in order to corroborate laboratory data and assist in selection of sample intervals for laboratory analysis. PID readings from the borings ranged from 1.3 parts per million (ppm) to 9.8 ppm.

Based on the proposed disturbance depths and discussions with the NCDOT, each of the soil borings was advanced to a depth of approximately 15 feet bls. Two soil samples, one from each boring, were collected from depths of approximately 5 feet bls, placed in laboratory provided sample containers and sent to RED Lab, LLC (RED) for UVF analysis of gasoline range organics (GRO) and diesel range organics (DRO). Soil samples were collected in the depth interval that was most likely to be impacted based on PID readings and field observations.

Soils generally consisted of dark brown to reddish orange sandy silty clay. Groundwater was not encountered in the on-site borings. The soil boring logs are included in **Appendix B**. Sample locations were measured relative to site features and the locations depicted on **Exhibit 2** are approximate.

#### Preliminary Site Assessment Parcel 243 – Heath and Erin McSwain Rutherfordton, North Carolina December 1, 2017 Terracon Project No. 71177323



The drilling equipment used at the site was decontaminated prior to use and between the advancement of each boring. Non-dedicated sampling equipment was decontaminated using a Liquinox®/water wash followed by a distilled water rinse. Each of the boreholes was backfilled with hydrated bentonite pellets and investigation derived waste (IDW).

# 3.0 DATA EVALUATION

### 3.1 Soil Analytical Results

Laboratory analyses reported the following constituent detections in soil borings B-243-1 and B-243-2.

Boring B-243-1:

- n DRO (24.4 milligrams per kilogram [mg/kg])
- n total aromatics (11.7 mg/kg)
- n PAHs (1.3 mg/kg)
- n BaP (0.031 mg/kg)

Boring B-243-2:

- n GRO (0.91 mg/kg)
- n DRO (8.7 mg/kg)
- n Total aromatics (4.2 mg/kg)
- n PAHs (0.46 mg/kg)

The identified constituents were detected at concentrations below their respective NCDEQ regulatory action levels (50 mg/kg for GRO and 100 mg/kg for DRO). **Table 1** summarizes the results of the UVF analyses of the soil samples.

# 4.0 CONCLUSIONS AND RECOMMENDATIONS

The findings of this investigation are discussed below.

- n The geophysical investigation revealed evidence of an unknown subsurface metallic conduit which was identified as a potential UST within the survey area at a depth interval of zero to six feet bls. Underground utility lines and steel reinforced concrete were also detected in the survey area.
- n Petroleum compounds were detected in the two borings above their respective laboratory reporting limits but laboratory analyses did not identify petroleum constituents above regulatory action levels in the on-site borings (B-243-1 and B-243-2).

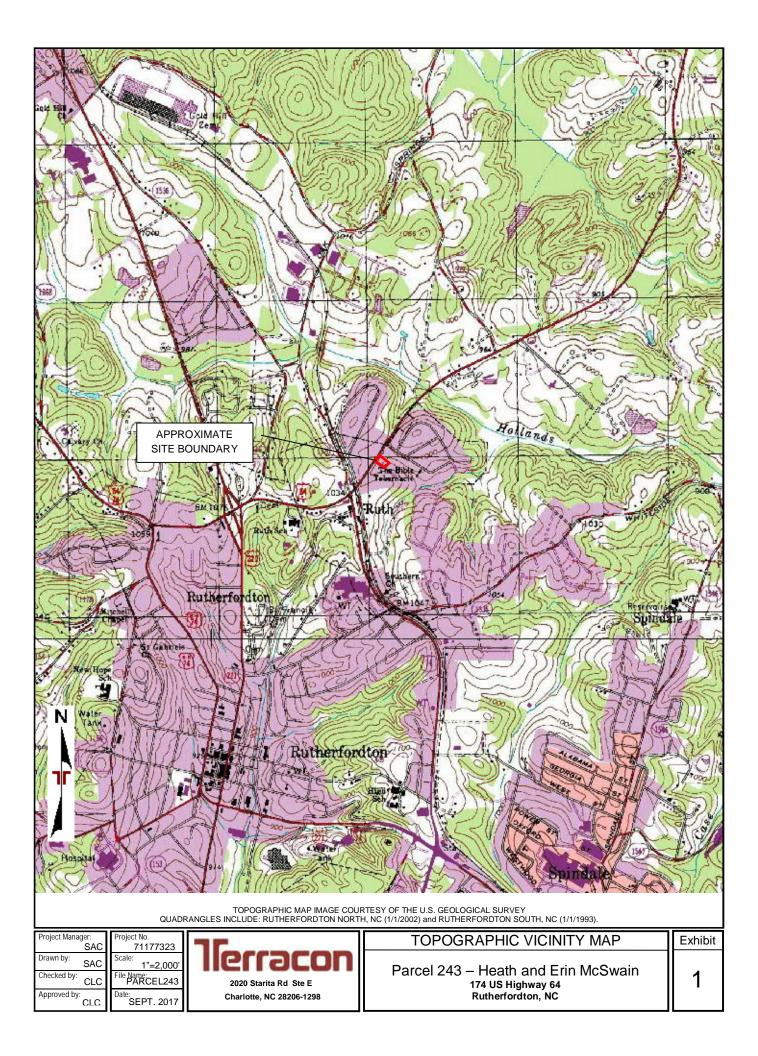
#### Preliminary Site Assessment

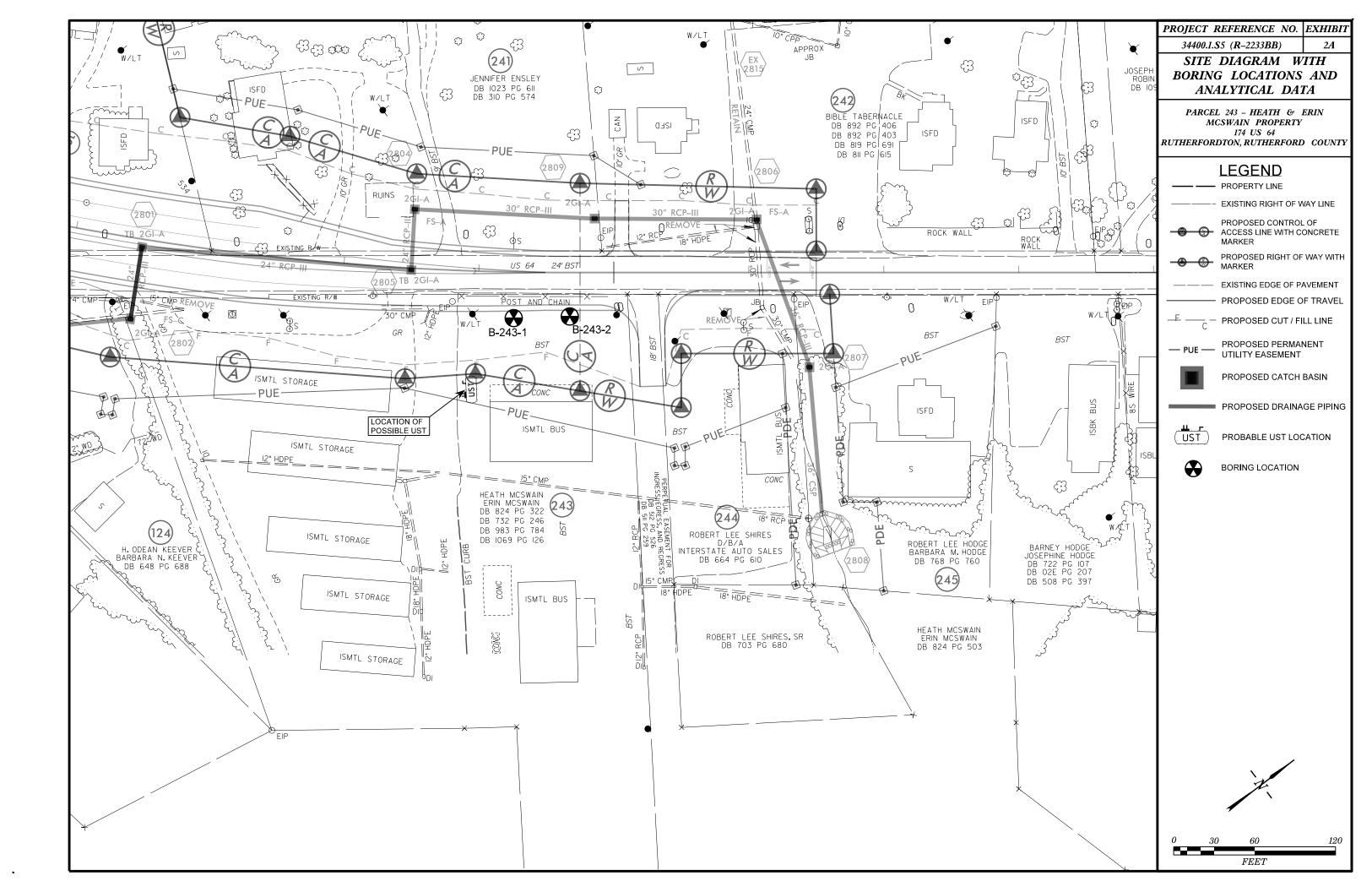
Parcel 243 – Heath and Erin McSwain Rutherfordton, North Carolina December 1, 2017 Terracon Project No. 71177323

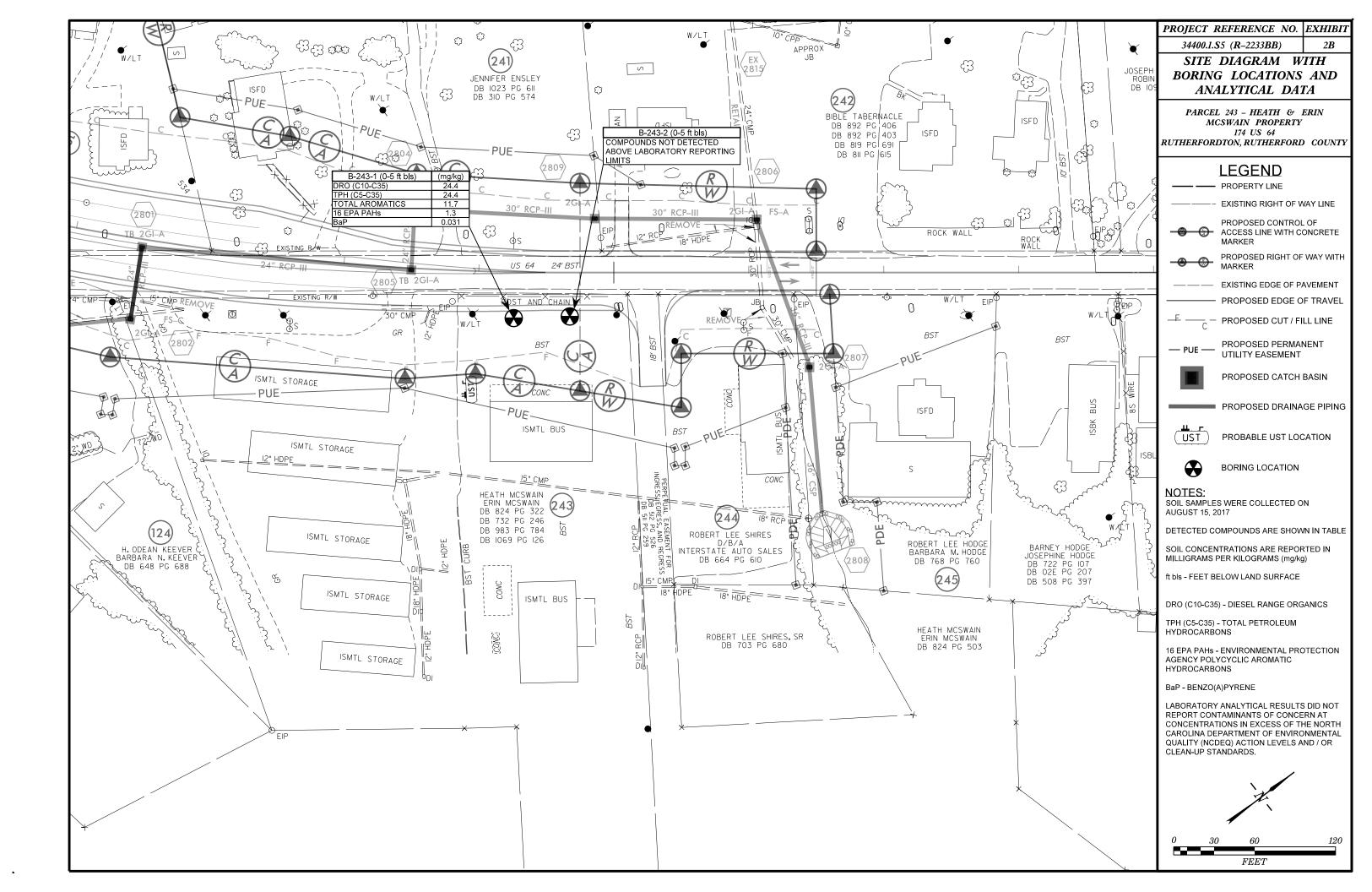


n Based on the analytical results, Terracon does not recommend additional assessment of the ROW at Parcel 243 at this time. The detection of petroleum constituents (below regulatory standards) in the two borings is an indication that future roadway construction activities at the site could encounter petroleum impacted soils within other areas of the ROW.

# FIGURES EXHIBIT 1 - TOPOGRAPHIC MAP EXHIBIT 2A – SITE DIAGRAM WITH SOIL BORING LOCATIONS EXHIBIT 2B – SITE DIAGRAM WITH SOIL BORING LOCATIONS AND ANALYTICAL DATA







# TABLES TABLE 1 - FIELD SCREENING RESULTS SUMMARY TABLE 2 – SOIL SAMPLING ANALYTICAL RESULTS SUMMARY (UVF)

#### Table 1 Summary of Field Screening Results Preliminary Site Assessment Parcel 243 - Heath & Erin McSwain Rutherfordton, Rutherford County, North Carolina Terracon Project No. 71177323

Sample ID	Screened Interval	PID Value
B-243-1	0-5 5-10	9.8* 1.3
	10-15	3.5
	0-5	2.2*
B-243-2	5-10	1.4
	10-15	1.4

Notes:

Soil screening was conducted on August 15, 2017.

\*indicates sampled interval.

Concentrations are reported in parts per million (ppm).

#### Table 2 Summary of Soil Analytical Results Preliminary Site Assessment Parcel 243 - Heath & Erin McSwain Rutherfordton, Rutherford County, North Carolina Terracon Project No. 71177323

Sample ID:	B-243-1	B-243-2	TPH
Sample Depth (ft bls):	0-5	0-5	Action Level
UVF Analysis			
BTEX (C6-C9)	<0.49	<0.92	NE
GRO (C5-C10)	<0.49	<0.92	50
DRO (C10-C35)	24.4	<0.92	100
TPH (C5-C35)	24.4	<0.92	NE
Total Aromatics	11.7	<0.18	NE
16 EPA PAHs	1.3	<0.29	NE
BaP	0.031	<0.037	NE

Notes:

Soil samples were collected on August 15, 2017.

Detected compounds are shown in the table.

Concentrations are reported in milligrams per kilogram (mg/kg).

ft bls - feet below land surface.

Bold: Constituent concentration reported above the method detection limit.

APPENDIX A GEOPHYSICAL SURVEY REPORT **Terracon Consultants, Inc.** 

# GEOPHYSICAL INVESTIGATION TO LOCATE METALLIC USTS

Heath & Erin McSwain Property (Parcel 243) 174 US Highway 64 Rutherford County, North Carolina



November 27, 2017 Geophysical Survey Investigations, PLLC Project No. 2017-22



Terracon Consultants, Inc. GEOPHYSICAL INVESTIGATION TO LOCATE METALLIC USTS Heath & Erin McSwain Property (Parcel 243) 174 US Highway 64 Rutherford County, North Carolina

# TABLE OF CONTENTS

#### Page 1

1.0	INTRODUCTION	1
2.0	FIELD METHODOLOGY	1
3.0	DISCUSSION OF RESULTS	2
4.0	SUMMARY & CONCLUSIONS	3
5.0	LIMITATIONS	4

## **FIGURES**

Figure 1	Geophysical Equipment & Site Photographs
Figure 2	EM61-MK2A Metal Detection – Early Time Gate Results
Figure 3	EM61-MK2A Metal Detection – Differential Results
Figure 4	GPR Image & Photograph Across Probable Conduits or Possible UST
Figure 5	NCDOT Map – EM61 Early Time Gate Results
Figure 6	NCDOT Map – EM61 Differential Results

Report prepared for:

Christopher L. Corbitt, PG Terracon Consultants, Inc. 2020 Starita Road, Suite E Charlotte, North Carolina 28206

Prepared by:

Mark J. Denil, P.G. Geophysical Survey Investigations, PLLC

# 1.0 INTRODUCTION

Geophysical Survey Investigations, PLLC (GSI) conducted an electromagnetic (EM) metal detection survey, ground penetrating radar (GPR) scanning and utility line clearance search for Terracon Consultants, Inc. on July 28 and August 2, 2017 across the northwesterly portion of the Heath & Erin McSwain property (Parcel 243) located at 174 US Highway 64 in Rutherford County, North Carolina. The geophysical investigation was performed as part of the North Carolina Department of Transportation (NCDOT) preliminary site assessment for State Project R-2233BB (WBS Element 34400.1.S1) US 221 south of US 74 Business (Charlotte Rd) to north of SR 1366.

The geophysical investigation was conducted to determine if buried, metallic, underground, storage tanks (USTs) are present beneath the proposed Right-of-Way (ROW) and PUE areas of the site. The perimeter of the geophysical survey area (approximate ROW & PUE areas) is shown as a red polygon in the aerial photograph presented in **Figure 1**. The property consists of a commercial building surrounded by grass and asphalt-covered surfaces.

Terracon representative Mr. Christopher L. Corbitt, PG provided guidance and site maps to Geophysical Survey Investigations, PLLC personnel prior to conducting the geophysical field work. The geophysical survey area at Parcel 243 has a maximum length and width of 145 feet and 80 feet, respectively. Please note that the ROW and PUE areas at this site were not marked in the field or the survey markers were not visible at the time the geophysical investigation was conducted.

# 2.0 FIELD METHODOLOGY

The EM investigation was performed across the geophysical survey area (proposed ROW and PUE areas) using a Geonics EM61-MK2A metal detection instrument with a Hemisphere A101 GPS unit. EM61 metal detection data and GPS coordinates were digitally collected in latitude and longitude geodetic format (NAD83) using a Juniper data recorder at approximately 1.0 foot intervals along survey lines spaced approximately five feet apart. The Trackmaker NAV61MK2 software program was used with the data recorder to view the relative positions of the survey lines in real time during data acquisition.

According to the instrument specifications, the EM61-MK2A can detect a metal drum down to a maximum depth of approximately 8 to 10 feet. Objects less than one foot in size can be detected to a maximum depth of 4 or 5 feet. The EM61 and GPS data were downloaded to a computer and processed in the field using the Trackmaker61 and Surfer for Windows software programs. GPS coordinates were converted during data processing to Universal Transverse Mercator (UTM) coordinates (in feet) which are used as location control in this report.

GPR scans were performed along northerly-southerly and easterly-westerly directions spaced primarily 3 to 5 feet apart across selected EM61differential anomalies and areas containing steel reinforced concrete using the Geophysical Survey Systems SIR-3000 unit equipped with a 400 MHz antenna. GPR data were viewed in real time in a continuous mode using a vertical scan of 512 samples, at a sampling rate of 48 scans per second. A 70 MHz high pass filter and an 800 MHz low pass filter were used during data acquisition with the 400 MHz antenna. GPR data were viewed to a maximum investigating depth of approximately 6.0 feet based on an estimated two-way travel time of 8.0 nanoseconds per foot.

Following the UST investigation, areas around the proposed Terracon soil borings were scanned with the GPR unit and a DitchWitch 910 utility locator for buried utility line clearance and no further discussion regarding the utility clearance work will be made in this report. Photographs of the geophysical equipment used for the investigation and of the site are presented in Figure 1.

# 3.0 DISCUSSION OF RESULTS

Contour plots of the EM61 early time gate results and the EM61 differential results are presented in **Figures 2 and 3**, respectively. The early time gate results represent the most sensitive component of the EM61 instrument and detect metal objects regardless of size. The early time gate response can be used to delineate metallic conduits or utility lines, small, isolated, metal objects and areas containing insignificant metal debris. The differential results are obtained from the difference between the early time gate channel and late time gate channel of the EM61 instrument. The differential results focus on the larger metal objects such as drums and UST-size objects and ignore the smaller, insignificant, metal objects or debris.

The linear, EM61 early time gate anomalies intersecting UTM coordinates 1358411-E 12848323-N and 1358473-E 12848330-N are probably in response to buried utility lines. The early time gate anomalies at 1358431-E 12848337-N and 1358413-E 12848228-N are probably in response to buried, miscellaneous metal debris or objects.

GPR scanning suggests that the large, high-amplitude, EM61 anomaly centered near UTM coordinates 1358463-E 12848272-N is in response to steel reinforced concrete pavement that runs along the edge of the building. GPR data suggest the EM61 differential anomalies centered near coordinates 1358399-E 12848272-N are in response to the tractor that was present during data acquisition.

GPR scanning suggests that the EM61 differential anomaly centered near UTM coordinates 1358427-E 12848230-N is probably in response to two short segments of metallic conduits or a possible (low confidence) UST oriented in a northwest-southeast direction. Based on the GPR data, the probable conduits or possible UST is approximately 5.0 feet long, 2.5 feet wide and buried 2.0 feet below present grade. A GPR image across the buried object and a photograph showing the location of the buried object are presented in **Figure 4**. An intrusive investigation is recommended to determine the identity of the buried object.

Excluding the aforementioned probable buried conduits or possible UST, the EM61 and GPR investigation suggests the remaining portion of the geophysical survey area (proposed ROW/PUE area) at Parcel 243 does not contain metallic USTs. Please refer to Figures 2 through 4 for additional (detailed) information regarding the geophysical findings at this site. The EM61 results are also shown on NCDOT base maps in **Figures 5** and **6**.


# 4.0 SUMMARY & CONCLUSIONS

Our evaluation of the EM61 and GPR data collected across the geophysical survey area at the Heath & Erin McSwain property (Parcel 243) located at 174 US Highway 64 in Rutherford County, North Carolina provides the following summary and conclusions:


- The combination of EM61 and GPR surveys provided reliable results for the detection of metallic USTs across the survey area within the depth interval of 0 to 8 feet.
- The linear, EM61 early time gate anomalies intersecting UTM coordinates 1358411-E 12848323-N and 1358473-E 12848330-N are probably in response to buried utility lines.
- GPR scanning suggests that the large, high-amplitude EM61 anomaly centered near coordinates 1358463-E 12848272-N is in response to steel reinforced concrete pavement that runs along the edge of the building.
- GPR scanning suggests that the EM61 differential anomaly centered near UTM coordinates 1358427-E 12848230-N is probably in response to two short segments of metallic conduits or a possible (low confidence) UST oriented in a northwest-southeast direction. An intrusive investigation is recommended to determine the identity of the buried object.
- The EM61 and GPR investigation suggests the remaining portion of the geophysical survey area (proposed ROW/PUE area) does not contain metallic USTs.

# 5.0 LIMITATIONS

EM61 and GPR surveys have been performed and this report prepared for Terracon Consultants, Inc. in accordance with generally accepted guidelines for EM61 and GPR surveys. It is generally recognized that the results of the geophysical surveys are non-unique and may not represent actual subsurface conditions. Some of the EM61 and GPR anomalies interpreted as possible/probable USTs, utility lines, conduits, steel reinforced concrete, or miscellaneous, metal debris may be attributed to other surface or subsurface features and/or interference from cultural features.



Geophysical Investigation Report – Heath & Erin McSwain Property (Parcel 243) Geophysical Survey Investigations, PLLC



#### EM61 METAL DETECTOR

The photograph shows the Geonics EM61-MK2A metal detector, a Hemisphere A101 GPS unit, a Juniper data recorder, and a Honda Recon ATV which were used to conduct the metal detection survey across the Heath & Erin McSwain property.

#### **GROUND PENETRATING RADAR UNIT**

The photograph shows the Geophysical Survey Systems SIR-3000 ground penetrating radar (GPR) unit equiped with a 400 MHz antenna that were used to conduct the GPR scanning across selected portions of the site.





#### DITCHWITCH UTILITY LOCATOR

The photograph shows the DitchWitch 910 utility locator which was used to detect buried lines across the proposed boring locations.



The red polygon in the aerial photograph represents the approximate perimeter of the geophysical survey area at the Heath & Erin McSwain property (Parcel 243). The geophysical investigation was conducted on July 28 and August 2, 2017.

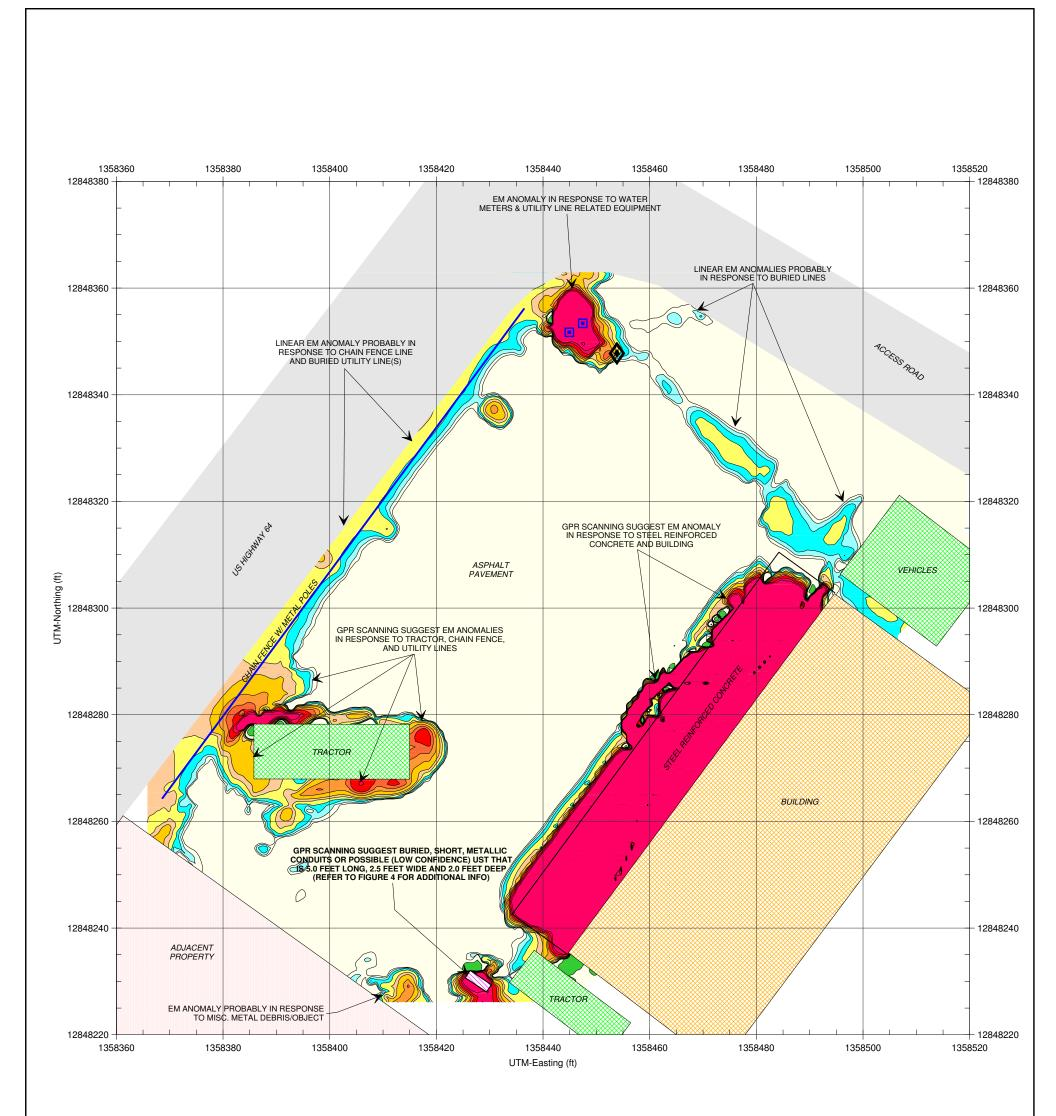


11/27/17



<u>Terracon Consultants, Inc.</u> Heath & Erin McSwain Property (Parcel 243) 174 US Highway 64 Rutherford County, North Carolina

GEOPHYSICAL EQUIPMENT & SITE PHOTOGRAPHS

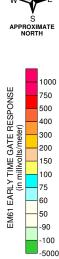




The red polygon in the aerial photograph represents the approximate perimeter of the geophysical survey area at Parcel 243.



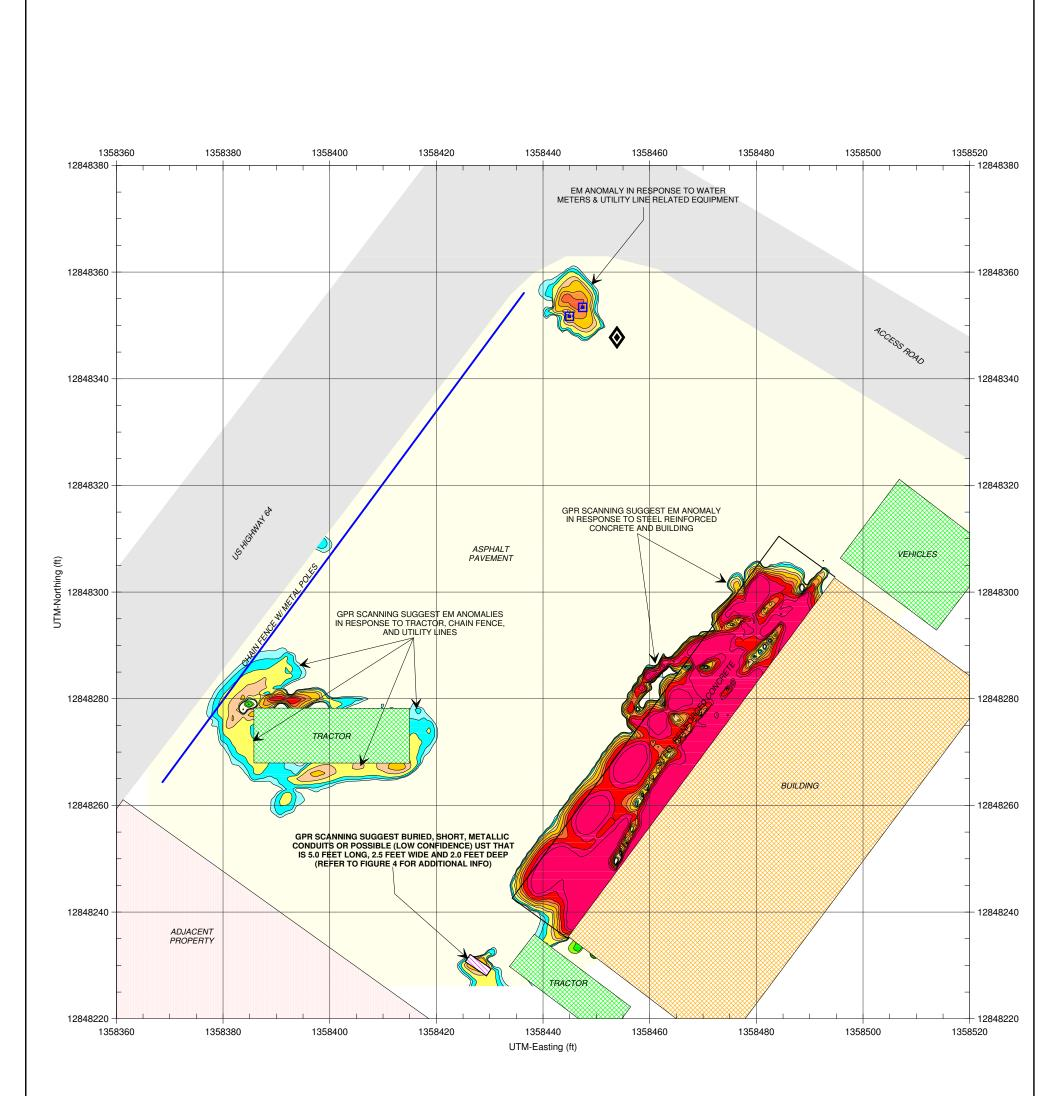
The contour plot shows the early time gate (most sensitive) response of the Geonics EM61-MK2A metal detection instrument in millivolts (mV). The early time gate response shows buried, metallic objects, lines and conduits regardless of size. GPR scans were conducted across selected EM61 anomalies and steel reinforced concrete using a Geophysical Survey Systems SIR 3000 instrument with a 400 MHz antenna. The geophysical investigation was conducted on July 28 and August 2, 2017.



EM61-MK2A METAL DETECTION (EARLY TIME GATE RESULTS)

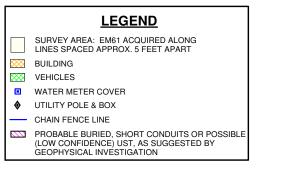
TERRACON, INC. Heath & Erin McSwain Property (Parcel 243) 174 US Highway 64 Rutherford County, North Carolina








The red polygon in the aerial photograph represents the approximate perimeter of the geophysical survey area at Parcel 243.



Note: The contour plot shows the differential response between the early time gate and the late time gate channels of the Geonics EM61-MK2A metal detection instrument in millivolts (mV). The as drums and USTs and ignores smaller miscellaneous, metal debris. Ground penetrating radar (GPR) scans were conducted across selected EM61 anomalies and areas containing reinforced concrete using a Geophysical Survey Systems SIR 3000 unit with a 400 MHz antenna. The geophysical investigation was conducted on July 28 and August 2, 2017.



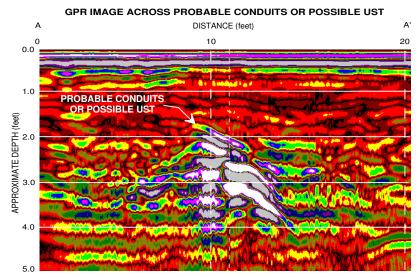
336-286-9718 FIGURE 3

PHYSICAL


VESTIGATIONS

SURVE

<u>11/27/17</u>



The high amplitude, hyperbolic reflections in the GPR image (above) are probably in response to two short metallic conduits or a possible UST buried approximately 2.0 feet below present grade. The purple line labeled AA' in the photograph shown below represents the approximate location of the GPR image.



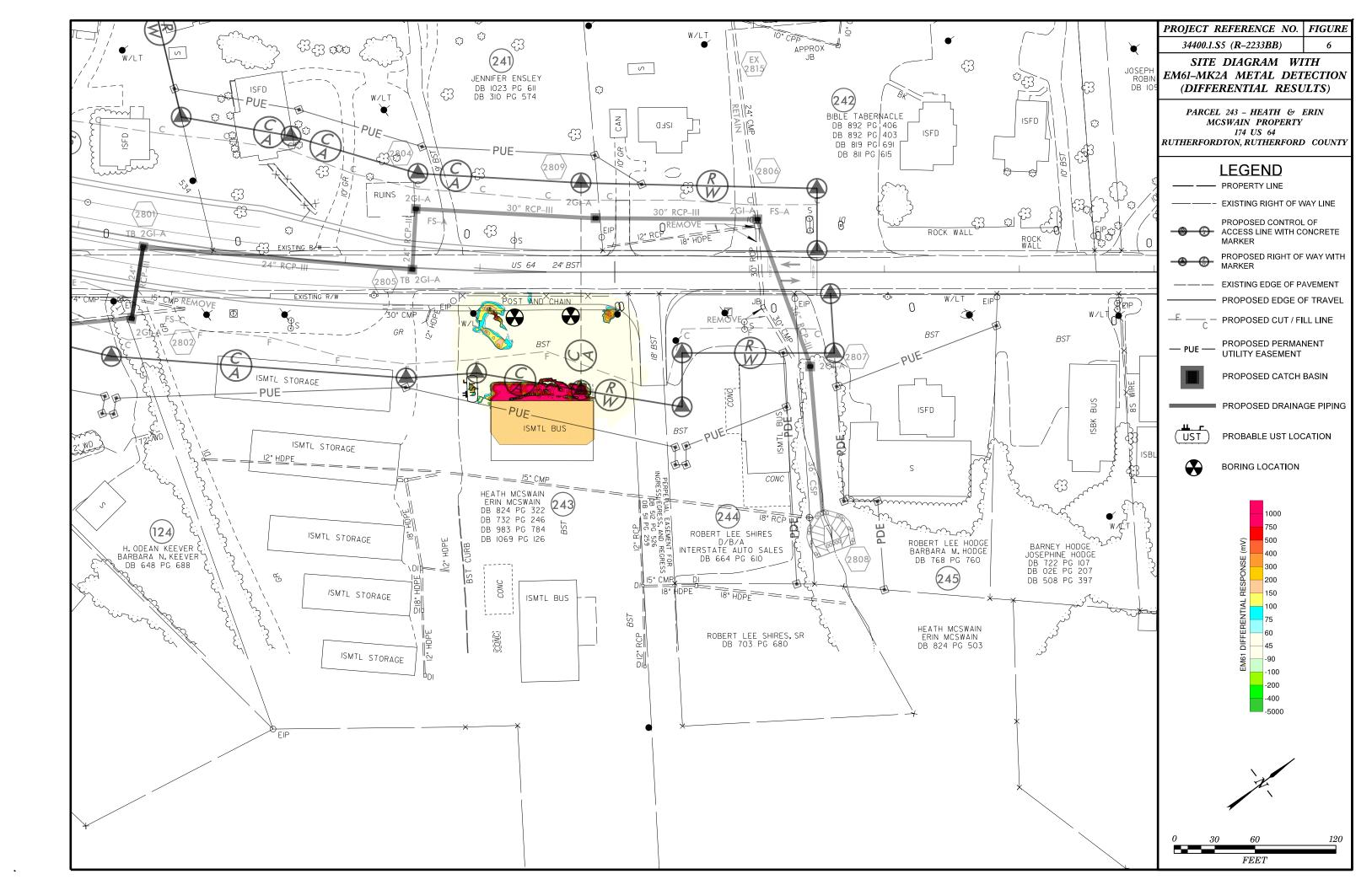
The orange rectangle in the photograph represents the approximate foot print of probable two short pieces of metallic conduits or a possible (low confidence) UST that were/was detected by the geophysical investigation. Based on the GPR data, the buried object(s) is approximately 5.0 feet long, 2.5 feet wide and buried 2.0 feet below present grade. The solid purple line labeled AA' in the photograph represents the approximate location of GPR image AA' shown above. The photograph is viewed in a northeasterly direction.



TERRACON, INC. Heath & Erin McSwain Property (Parcel 243) 174 US Highway 64 Rutherford County, North Carolina

GPR IMAGE & PHOTOGRAPH ACROSS PROBABLE CONDUITS OR POSSIBLE UST





# APPENDIX B BORING LOGS

					oring l	
			n & Erin McSwai	n		SOIL BORING I.D. B-243-1
PROJECT N	O. 7117732	23				DATE(S) DRILLED: August 15, 2017
			hwov 64			DRILLING CONTRUINDOUGHUS Equironmental Technologies
PROJECT LO				-		DRILLING CONTR: Innovative Environmental Technologies
		Rutheriorato	n, North Carolin	а		DRILL METHOD: Direct Push
	h Caralina	Dementingent				
LOGGED BY			of Transportation	1		SAMPLING METHOD/INTERVAL: GP (5-Foot) REMARKS: BGS = below grade surface
DESCRIPTIV		riiriery				REMARKS. BGS = below grade surface
SAMPLE	SAMPLE	BLOWS	PID/FID	GRAPHIC	DEPTH	
INTERVAL	REC. (IN.)	PER 6"	(ppm)	COLUMN	(FT)	DESCRIPTION OF SOIL
					0.0	
					0.5	
					1.0	
					1.5	
					2.0	
					2.5	dark brown sandy silty clay
					3.0	· · · · · · · · · · · · · · · · · · ·
					3.5	
					4.0	
					4.5	
0-5.0		NA	9.8		5.0	
					5.5	
					6.0	
					6.5	
					7.0	
					7.5	
					8.0	
					8.5	
					9.0	
					9.5	
5.0-10.0		NA	1.3		10.0	
					10.5	red/orange silty clay
					11.0	
					11.5	
					12.0	
					15.5	
					13.0	
					13.5	
					14.0	
					14.5	
10.0-15.0		NA	3.5		15.0	BORING TERMINATED AT 15 FEET BGS
					15.5	
					16.0	
	<b>↓</b>		_			
	ļļ					
	ļļ					
			<b>├</b> ─── <b>│</b>			
			<b>├</b> ─── <b>│</b>			
DRILLING METH AR - AIR ROTAR CFA - CONTINUC DC - DRIVEN CA HA - HAND AUGE HSA - HOLLOW S MD - MUD DRILL PC BOCK COP	Y DUS FLIGHT AI SING ER STEM AUGER ING	UGER S	CAMPLING METHODS SS - SPLIT SPOON ST - SHELBY TUBE GP - GEOPROBE - Sample collected for			llerracon
RC - ROCK COR WR - WATER RC			ND = <1 ppm			

					oring l	
			n & Erin McSwai	n		SOIL BORING I.D. B-243-2
PROJECT N	0. 7117732	23				DATE(S) DRILLED: August 15, 2017
						DBILLING CONTRUINDOUGHUS Equironmental Technologies
PROJECT LO				_		DRILLING CONTR: Innovative Environmental Technologies
		Rutherforato	n, North Carolin	a		DRILL METHOD: Direct Push
	th Carolina I	Department	of Transportation			
LOGGED BY			of Transportation	1		SAMPLING METHOD/INTERVAL: GP (5-Foot) REMARKS: BGS = below grade surface
DESCRIPTIV		riiriery				REMARKS. BGS = below glade suitace
SAMPLE	SAMPLE	BLOWS	PID/FID	GRAPHIC	DEPTH	
INTERVAL	REC. (IN.)	PER 6"	(ppm)	COLUMN	(FT)	DESCRIPTION OF SOIL
			(FF)		0.0	
					0.5	
					1.0	
					1.5	
					2.0	
	1				2.5	dark brown sandy clay
					3.0	· · · · · · · · · · · · · · · · · · ·
					3.5	
					4.0	
					4.5	
0-5.0		NA	2.2		5.0	
					5.5	
					6.0	
					6.5	
					7.0	
					7.5	
					8.0	
					8.5	
					9.0	
					9.5	
5.0-10.0		NA	1.4		10.0	
					10.5	red/orange silty clay
					11.0	
					11.5	
					12.0	
					15.5	
					13.0	
					13.5	
	┟──┤				14.0	
10.0-15.0		NA	1.4		14.5 15.0	BORING TERMINATED AT 15 FEET BGS
10.0-10.0	+	INA.	1.7		15.0	
					15.5	
					10.0	
DRILLING METH AR - AIR ROTAR CFA - CONTINUC DC - DRIVEN CA HA - HAND AUG HSA - HOLLOW MD - MUD DRILL PC BOCK COB	Y DUS FLIGHT AI SING ER STEM AUGER ING	UGER S	AMPLING METHODS SS - SPLIT SPOON ST - SHELBY TUBE GP - GEOPROBE - Sample collected for			Terracon
RC - ROCK COR WR - WATER RC			ND = <1 ppm			

# APPENDIX C LABORATORY ANAYLTICAL REPORT AND CHAIN OF CUSTODY





**Hydrocarbon Analysis Results** 

Client: TERRACON Address: 2020-E STARITA ROAD CHARLOTTE NC Samples taken Samples extracted Samples analysed Tuesday, August 15, 2017 Tuesday, August 15, 2017 Thursday, August 17, 2017

Operator

NICK HENDRIX

Project: #71177323

Contact: ALEX CHINERY

														U00902
Matrix		Sample ID	Dilution used	BTEX (C6 - C9)	GRO (C5 - C10)	DRO (C10 - C35)	TPH (C5 - C35)	Total Aromatics (C10-C35)	16 EPA PAHs	BaP	0,	% Ratios	5	HC Fingerprint Match
											C5 - C10	C10 - C18	C18	
S	B-116-1		24.5	<0.61	1.1	2.6	3.7	1.3	<0.2	<0.025	51.8	39.7	8.6	Road Tar 77.9%,(FCM)
s	B-116-2		23.2	<0.58	<0.58	0.58	0.58	0.33	<0.19	<0.023	0	80.2	19.8	Deg.PHC 78.1%,(FCM),(BO)
S	B-116-3		19.7	<0.49	<0.49	60.2	60.2	29.6	3.2	0.056	0	82.2	17.8	V.Deg.PHC 71.8%,(FCM),(BO),(OCR)
S	B-116-4		20.5	<0.51	<0.51	0.51	0.51	0.41	<0.16	<0.02	91.1	6.8	2	V.Deg.PHC 76.9%,(FCM),(P)
S	B-116-5		20.5	<0.51	<0.51	<0.51	<0.51	<0.1	<0.16	<0.02	0	0	0	PHC not detected,(BO)
S	B-116-6		19.3	<0.48	<0.48	1.6	1.6	0.8	<0.15	<0.019	0	81.8	18.2	Road Tar 77.8%,(FCM)
S	B-116-7		11.0	<0.55	1	<0.28	1	0.14	<0.09	<0.011	92.1	6.3	1.6	Deg.PHC 77.4%,(FCM)
S	B-244-1		20.6	<0.52	<0.52	<0.52	<0.52	<0.1	<0.17	<0.021	0	0	0	PHC not detected,(BO),(P)
S	B-244-2		36.8	<0.92	<0.92	<0.92	<0.92	<0.18	<0.29	<0.037	0	0	0	PHC not detected,(P)
S	B-243-1		19.4	<0.49	<0.49	24.4	24.4	11.7	1.3	0.031	0	86.3	13.7	Road Tar 91.8%,(FCM),(BO)
		Initial Ca	librator (	DC check	OK					Final FC	OD M	Check	OK	98.7 %

Concentration values in mg/kg for soil samples and mg/L for water samples. Soil values uncorrected for moisture or stone content. Fingerprints provide a tentative hydrocarbon identification.

Abbreviations :- FCM = Results calculated using Fundamental Calibration Mode : % = confidence of hydrocarbon identification : (PFM) = Poor Fingerprint Match : (T) = Turbid : (P) = Particulate detected

B = Blank Drift : (SBS)/(LBS) = Site Specific or Library Background Subtraction applied to result : (BO) = Background Organics detected : (OCR) = Outside cal range : (M) = Modifed Result.

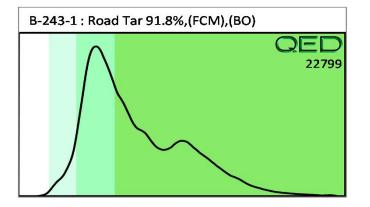
% Ratios estimated aromatic carbon number proportions : HC = Hydrocarbon : PHC = Petroleum HC : FP = Fingerprint only. Data generated by HC-1 Analyser

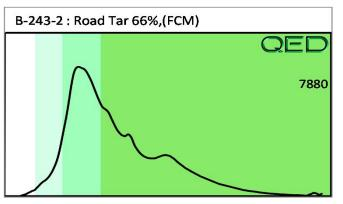
	TERRACON CONSULTANTS 2020-E STARITA RD CHARLOTTE, NC 28206								Sar Sample Sample		acted		Tuesday, August 15, 2017 Tuesday, August 15, 2017 Thursday, August 17, 2017
ontact:	ALEX CHINERY									Оре	erator		PANTESCO
roject:	# 71177323												
-													H09
Matrix	Sample ID	Dilution used	BTEX (C6 - C9)	GRO (C5 - C10)	DRO (C10 - C35)	TPH (C5 - C35)	Total Aromatics (C10-C35)	16 EPA PAHs	BaP	%	% Ratios		HC Fingerprint Match
							(0.0000)			C5 - C10	C10 - C18	C18	
	B-243-2	21.1	<1.1	0.91	8.7	9.6	4.2	0.46	<0.021	21.4	67.3	11.4	Road Tar 66%,(FCM)
s			<0.55	1.5	5.8	7.3	2.8	0.31	<0.022	38.7	49.5	11.8	Road Tar 76.8%,(FCM)
S S	B-212-1	22.0	<0.00			0 57	<0.11	.0.40	0.000	-		0	
		22.0 22.6		<0.57	<0.57	<0.57	<0.11	<0.18	<0.023	0	100	0	PHC not detected,(BO)
S	B-212-1		<0.57	<0.57 <0.54	<0.57 <0.54	<0.57 <0.54	<0.11	<0.18	<0.023	0	100 0		PHC not detected,(BO) PHC not detected
S S	B-212-1 B-212-2	22.6	<0.57					<0.17		-		0	
S S S	B-212-1 B-212-2 B-155-1	22.6 21.5	<0.57 <0.54	<0.54	<0.54	<0.54	<0.11	<0.17	<0.021	0	0	0	PHC not detected
S S S	B-212-1 B-212-2 B-155-1	22.6 21.5	<0.57 <0.54	<0.54	<0.54	<0.54	<0.11	<0.17	<0.021	0	0	0	PHC not detected

#### QED Hydrocarbon Fingerprints

# Project: #71177323

Thursday, August 17, 2017





Client Name: Address: Contact:	TERRACON 2020-E STAR	EIW	A RUAD JC 28206	RED	Ś		RED Lab, LLC 5598 Marvin K Moss Lane MARBIONC Bldg, Suite 20 Wilmington, NC 28409	RED Lab, LLC 5598 Marvin K Moss Lane MARBIONC Bldg, Suite 2003 Wilmington, NC 28409	ane 2003
Project Ref.: Email:	71177323	0	CTALON.LO	RAPID ENVIRONMENTAL DIAGNOSTICS	DIAGNOS	rics	Each sam	ple will be	Each sample will be analyzed for
Phone #:	Port-Sug	12		CHAIN OF CUSTODY AND ANALYTICAL	D ANALYT	ICAL	BTEX, GR	O, DRO, TP	BTEX, GRO, DRO, TPH, PAH total
Collected by:	ALEX	CHINERY	T	REQUEST FORM	RM		0	aromatics and bar	JPOD
Sample Collection	TAT Re	TAT Requested	Matrix	Samula ID	IIVE	GC RTFX	Total Wt.	Tare Wt.	Sample Wt.
Date/Time	24 Hour	48 Hour	(s/w)	an and mar					
8/15/17 : 10:15		×	s	3-116-1	×		55.3	4.11	10H
1 10:13		×	v	8-116-2	×		55.8	44.6	100
01:01		×	S	3-116-3	×		57.9	5.44	9
10:03		×	S	8-116-4	×		57.3	14.6	0
10:55		×	N	8-116-5	×		58.2	45.5	5
10:58		×	s	8-116-6	×		53.4	4.4	0
11:02		X	S	8-116-3	×		56.9	44.2	0
12:35		X	S	13-244-1	×		51.2	14.4	0
12:38		X	S	B- 244-2	×		48.3	44.5	Q
21:21		X	S	B-243-1	×		57.8	エーコ	0
12:55		×	N	8-243-2	×		56.4	44.1	0
15:30		×	N	8-212-1	×		56.3	44.5	0
15:33		X	S	B-212-2	X		56.4	44.3	ID a
15:56		×	S	8-155-1	×		57.0	44.9	100
A ISISA		×	N	B-155-2	X		24.8	L.+1	0
1									
Comments.							æ	RED Lab USE ONLY	ONLY
Relin	Relinquished by		Date/	/Time Accepted by		Date/Time		7	K
SAC	17761	TERMON		A H	18	01:12 C			
Dollar	Delinguiched h.		Date/	/Time / Accepted by	-	Date/Time	_		

o the change and the