US 221 South of US 74 Business (Charlotte Road) to North of SR 1366 (Roper Loop Road)

Parcel 155 – Joey M. Godfrey

2042 Old US 221, Rutherfordton, North Carolina

State Project No. R-2233BB

WBS Element: 34400.1.S5

December 1, 2017

Terracon Project No. 71177323



#### Prepared for:

North Carolina Department of Transportation Raleigh, North Carolina

#### Prepared by:

Terracon Consultants, Inc. Charlotte, North Carolina

terracon.com



Environmental Facilities Geotechnical Materials

#### **TABLE OF CONTENTS**

Page No.

1.0	INTRODUCTION	1
1.1	Site Description	1
1.2	Site History	
1.3	Scope of Work	
1.4	Standard of Care	
1.5	Additional Scope Limitations	
1.6	Reliance	
2.0	FIELD ACTIVITIES	
2.1	Geophysical Survey	3
2.2	Soil Sampling	3
3.0	DATA EVALUATION	
3.1	Soil Analytical Results	4
4.0	CONCLUSIONS AND RECOMMENDATIONS	4

#### **TABLES**

Table 1 – Summary of Field Screening Results

Table 2 – Summary of Soil Analytical Results

#### **EXHIBITS**

Exhibit 1 – Topographic Vicinity Map

Exhibit 2A - Site Diagram with Soil Boring Locations

Exhibit 2B – Site Diagram with Soil Boring Locations and Analytical Data

#### **APPENDICES**

Appendix A: Geophysical Survey Report

Appendix B: Soil Boring Logs

Appendix C: Laboratory Analytical Reports and Chain-of-Custody Forms

#### December 1, 2017



North Carolina Department of Transportation Attention: Mr. Craig Haden GeoEnvironmental Engineering Unit Century Center Complex Building B 1020 Birch Ridge Road Raleigh, North Carolina 27610

Re: Preliminary Site Assessment (PSA)

US 221 South of US 74 Business (Charlotte Road) to North SR 1366 (Roper Loop

Road)

Parcel 155 – Joey M. Godfrey

2042 Old US 221, Rutherfordton, North Carolina

State Project No. R-2233BB WBS Element: 34400.1.S5

Dear Mr. Haden:

Terracon Consultants, Inc. (Terracon) is pleased to submit a Preliminary Site Assessment (PSA) report for the above referenced site. This assessment was performed in accordance with our Proposal for Preliminary Site Assessment (Terracon Proposal No. P71177323) dated June 2, 2017. This report includes the findings of the investigation, and provides our conclusions and recommendations.

Terracon appreciates the opportunity to provide these services to the North Carolina Department of Transportation (NCDOT). If you have any questions concerning this report or need additional information, please contact us at 919-873-2211.

Sincerely,

Terracon Consultants, Inc.

Prepared by:

—DocuSigned by:

S. Alex Chinery

---F3F142104F4941D...

Reviewed by:

DocuSigned by:

Christopher L Corbitt

—D334903BD0324DE...

S. Alex Chinery, E.I.

Senior Staff Environmental Engineer

Christopher L. Corbitt, P.G.

Senior Geologist

Terracon Consultants, Inc. 2020 Starita Road, Suite E Charlotte, NC 28206 P [704] 509 1777 F [704] 509 1888 terracon.com

Environmental 🛑 Facilities 🛑 Geotechnical 🛑 Materials

#### PRELIMINARY SITE ASSESSMENT

# US 221 SOUTH OF US 74 BUSINESS (CHARLOTTE ROAD) TO NORTH SR 1366 (ROPER LOOP ROAD)

RUTHERFORDTON, RUTHERFORD COUNTY, NORTH CAROLINA
STATE PROJECT NO. R-2233BB
WBS ELEMENT: 34400.1.S5
PARCEL 155 – JOEY M. GODFREY
2042 OLD US 221, RUTHERFORDTON, NORTH CAROLINA

#### 1.0 INTRODUCTION

#### 1.1 Site Description

Site Name	US 221 South of US 74 Business (Charlotte Road) to North SR 1366 (Roper Loop Road) in Rutherfordton
Site Location/Address	2042 Old US 221, Rutherfordton, NC 27834 (Rutherford County Tax PIN: 1204300)
General Site Description	The site consists of a prefabricated warehouse building and a residential structure.

#### 1.2 Site History

The site is located at 2042 Old US 221 in Rutherfordton, Rutherford County, North Carolina (site). At the time of the PSA, the site was improved with a one-story commercial warehouse building and a residence. The on-site warehouse reportedly operates as an underground wrestling venue and storage areas for an auction house. According to available regulatory information, the site does not appear in the UST registry and there are no known release incidents associated with the site.

#### 1.3 Scope of Work

Terracon conducted the following Preliminary Site Assessment (PSA) scope of work in accordance with Terracon's Proposal No. P71177323 dated June 2, 2017. This PSA is being completed prior to planned roadway improvements along US Highway 221 in Rutherfordton, North Carolina. The scope of work included a geophysical investigation, collection of two soil samples and preparation of a report documenting the investigation activities. The PSA is not intended to delineate potential impacts. The PSA was performed within the proposed right-of-way (ROW) as indicated by North Carolina Department of Transportation (NCDOT) provided plan sheets.

Parcel 155 – Joey M. Godfrey ■ Rutherfordton, North Carolina December 1, 2017 ■ Terracon Project No. 71177323



#### 1.4 Standard of Care

Terracon's services were performed in a manner consistent with generally accepted practices of the profession undertaken in similar studies in the same geographical area during the same time period. Terracon makes no warranties, either expressed or implied, regarding the findings, conclusions or recommendations. Please note that Terracon does not warrant the work of laboratories, regulatory agencies or other third parties supplying information used in the preparation of the report. These services were performed in accordance with Terracon Proposal No. P71177323 dated June 2, 2017 and were not conducted in accordance with ASTM E1903-11.

#### 1.5 Additional Scope Limitations

Findings, conclusions and recommendations resulting from these services are based upon information derived from the on-site activities and other services performed under this scope of work; such information is subject to change over time. Certain indicators of the presence of hazardous substances, petroleum products, or other constituents may have been latent, inaccessible, unobservable, undetectable or not present during these services; thus, we cannot represent that the site is free of hazardous substances, toxic materials, petroleum products, or other latent conditions beyond those identified during this PSA. Subsurface conditions may vary from those encountered at specific borings or wells or during other surveys, tests, assessments, investigations or exploratory services; the data, interpretations, findings, and our recommendations are based solely upon data obtained at the time and within the scope of these services.

#### 1.6 Reliance

This report has been prepared for the exclusive use of the NCDOT. Authorization for use or reliance by any other party (except a governmental entity having jurisdiction over the site) is prohibited without the expressed written authorization of the client and Terracon.

#### 2.0 FIELD ACTIVITIES

The following PSA activities are presented in the order that they were conducted in the field.

**Exhibit 1** presents the topography of the site on a portion of the USGS topographic quadrangle map of Rutherfordton North, NC 2002. **Exhibit 2** is a site layout plan that indicates the approximate locations of the site features and soil boring locations.

Parcel 155 – Joey M. Godfrey ■ Rutherfordton, North Carolina December 1, 2017 ■ Terracon Project No. 71177323



#### 2.1 Geophysical Survey

On July 27 and August 2, 2017, Geophysical Survey Investigations, conducted a geophysical investigation at the site in an effort to evaluate and detect potentially unknown, metallic underground storage tanks and buried utilities beneath the proposed ROW area. The geophysical investigation included an electromagnetic (EM) induction survey using a Geonics EM61-MK2A metal detection instrument with a Hemisphere A101 GPS unit and a ground penetrating radar (GPR) survey using a Geophysical Survey Systems SIR-3000 unit equipped with a 400 MHz antenna.

The geophysical investigation did not detect evidence of unknown metallic USTs across the survey area within the depth interval of zero to six feet below land surface (bls). The metal detection and GPR scans identified underground utility lines and miscellaneous metal debris and the on-site warehouse building. A copy of the geophysical report is included in **Appendix A**.

#### 2.2 Soil Sampling

Based on the findings of the geophysical investigation and Terracon's site observations, Terracon provided oversight for the advancement of two soil borings (B-155-1 and B-155-2) within Parcel 155 along the NCDOT ROW. The borings were completed by Innovative Environmental Technologies, a North Carolina Certified Well Contractor using a track-mounted AMS 9500-VTR® direct-push drill rig.

Soil samples were collected in 5-foot, disposable, Macro-Core® sampler tubes to document soil lithology, color, moisture content, and sensory evidence of impacts. Each soil sample was screened for organic vapors using an 11.7 eV photoionization detector (PID). The PID data were collected in order to corroborate laboratory data and assist in selection of sample intervals for laboratory analysis. PID readings from the borings ranged from 1.1 parts per million (ppm) to 1.5 ppm.

Based on the proposed disturbance depths and discussions with the NCDOT, each of the soil borings was advanced to a depth of approximately 15 feet bls. Two soil samples, one from each boring, were collected from depths ranging between 5 to 10 feet bls, placed in laboratory provided sample containers and sent to RED Lab, LLC (RED) for UVF analysis of gasoline range organics (GRO) and diesel range organics (DRO). Soil samples were collected in the depth interval that was most likely to be impacted based on PID readings and field observations.

Soil generally consisted of reddish brown silty clay and sandy clay. Groundwater was not encountered in the on-site borings. The soil boring logs are included in **Appendix B**. Sample locations were measured relative to site features and the locations depicted on **Exhibit 2** are approximate.

Parcel 155 – Joey M. Godfrey ■ Rutherfordton, North Carolina December 1, 2017 ■ Terracon Project No. 71177323



The drilling equipment used at the site was decontaminated prior to use and between the advancement of each boring. Non-dedicated sampling equipment was decontaminated using a Liquinox®/water wash followed by a distilled water rinse. Each of the boreholes was backfilled with hydrated bentonite pellets and investigation derived waste (IDW).

#### 3.0 DATA EVALUATION

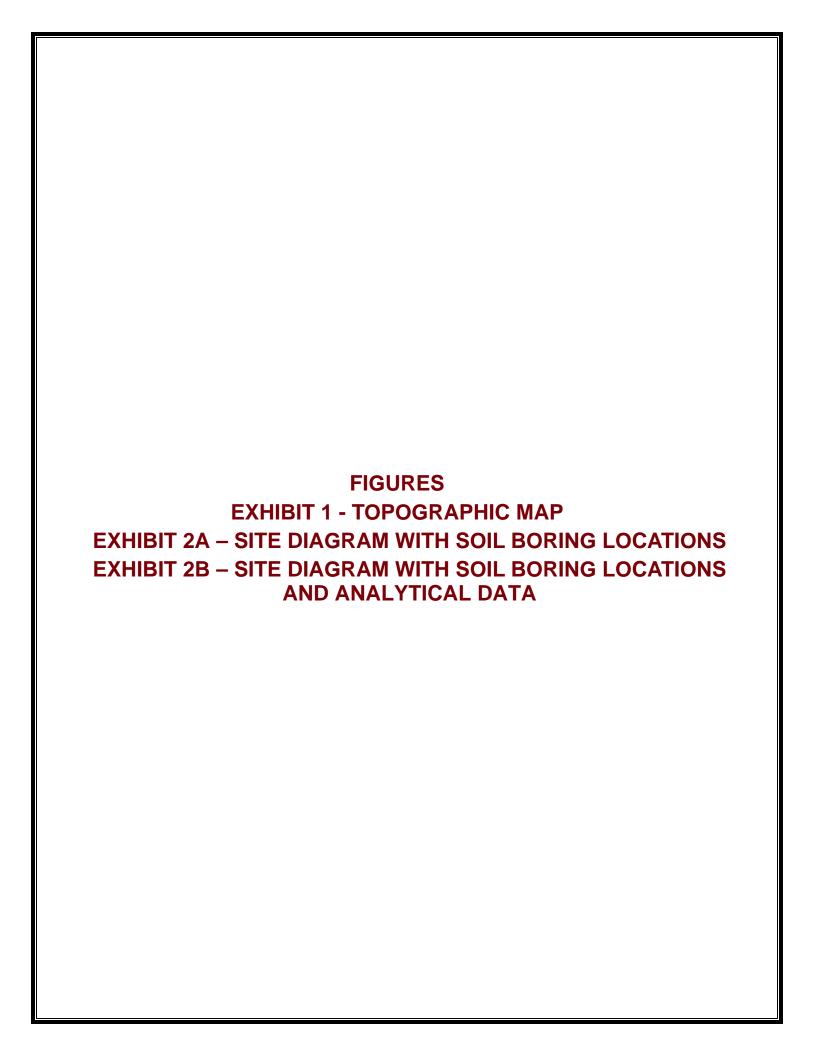
#### 3.1 Soil Analytical Results

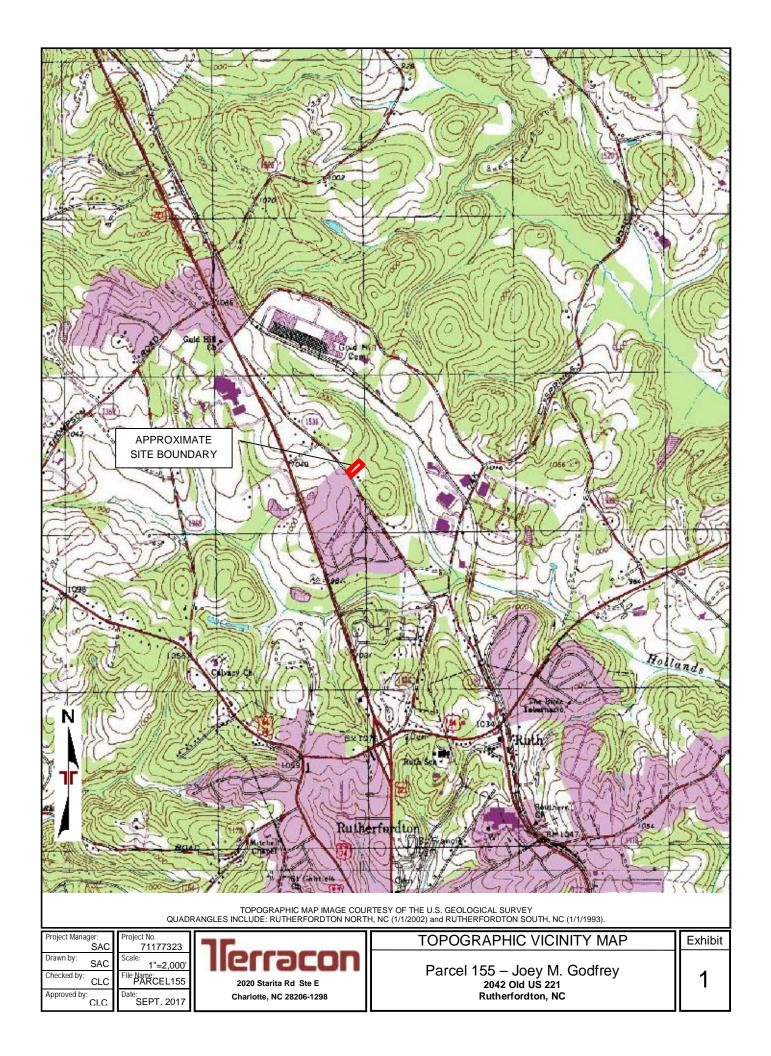
Laboratory analyses did not identify petroleum constituents above their respective laboratory reporting limits in soil borings B-155-1 or B-155-2. **Table 1** summarizes the results of the UVF analyses of the soil samples. **Exhibit 2** depicts the boring locations.

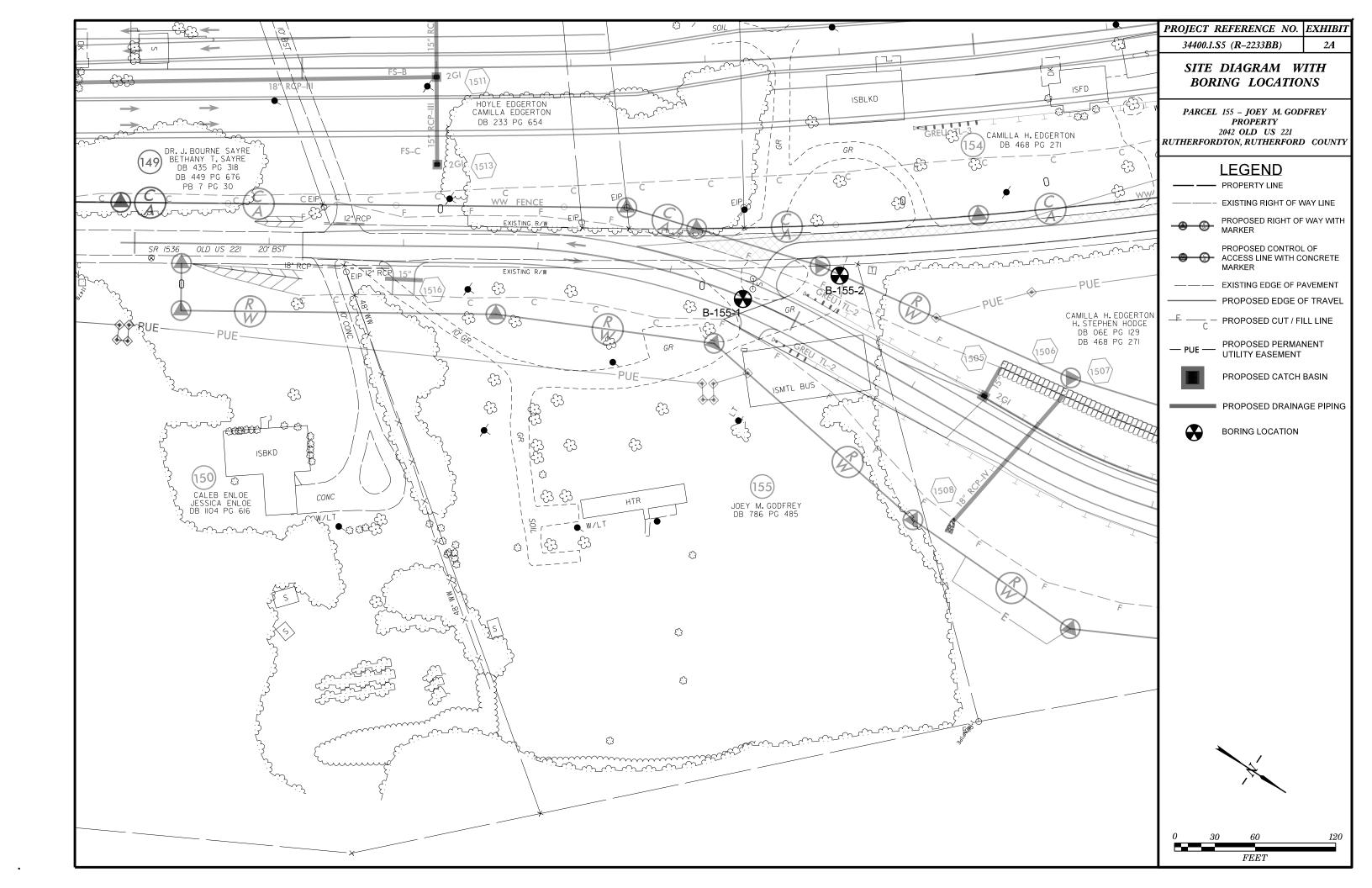
#### 4.0 CONCLUSIONS AND RECOMMENDATIONS

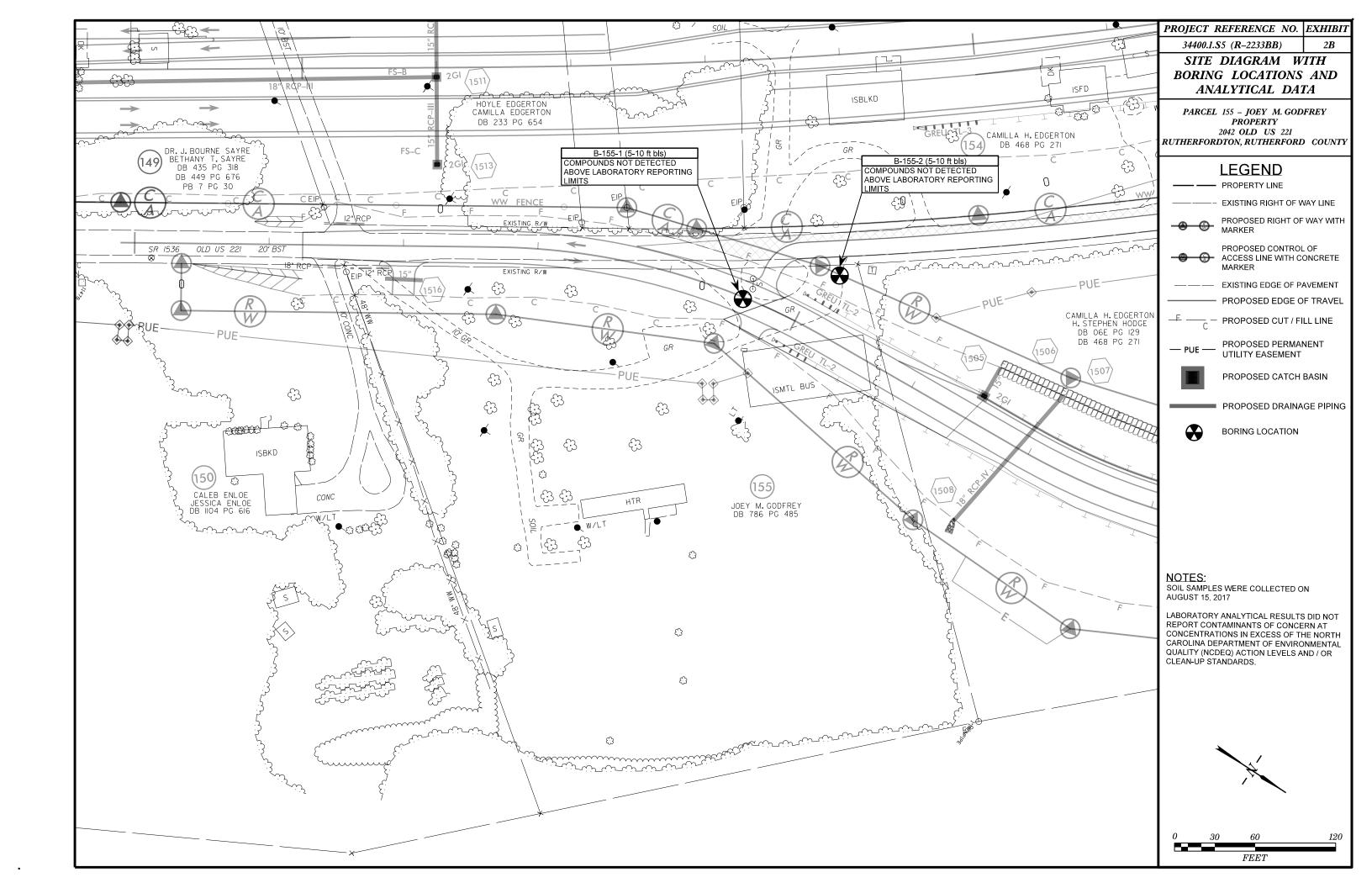
The findings of this investigation are discussed below.

- n The geophysical investigation did not reveal evidence of unknown metallic USTs within the survey area at a depth interval of zero to six feet bls. Underground utility lines, miscellaneous metal debris and the on-site warehouse building were detected in the survey area.
- n Laboratory analyses did not identify petroleum constituents above their respective laboratory reporting limits in on-site soil borings B-155-1 and B-155-2.
- n Terracon does not recommend further assessment of the ROW at Parcel 155.









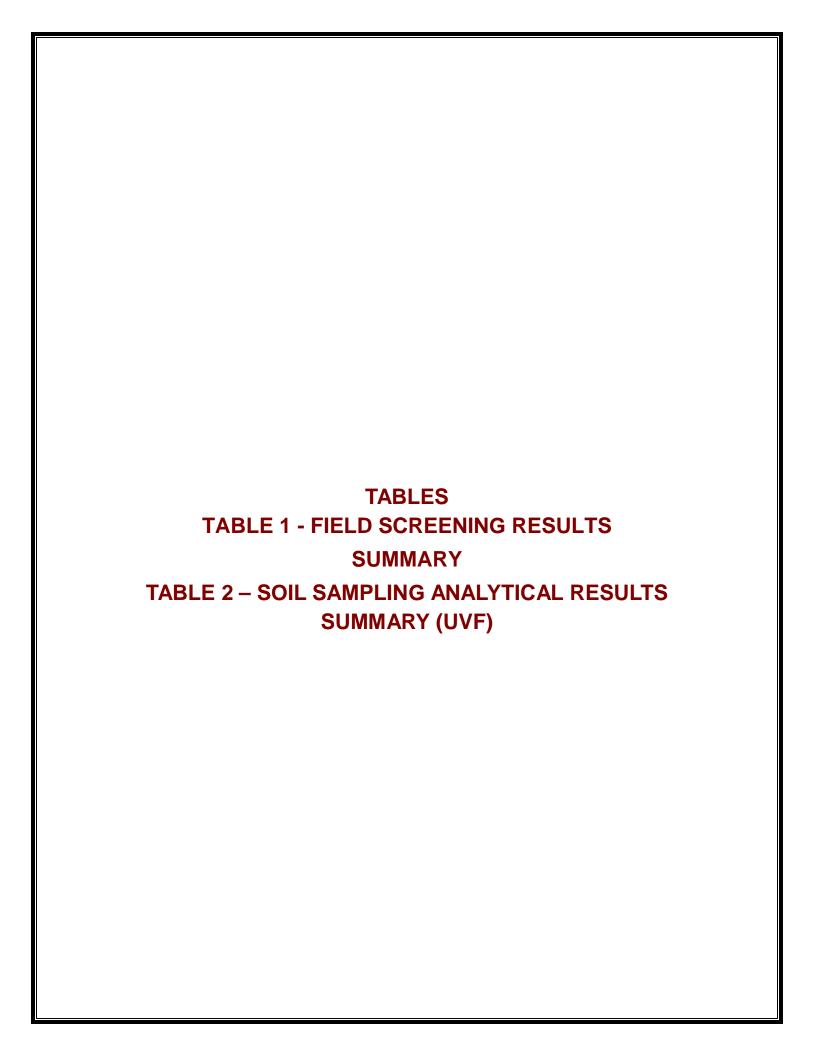


Table 1
Summary of Field Screening Results
Preliminary Site Assessment
Parcel 155 - Joey M. Godfrey
Rutherfordton, Rutherford County, North Carolina
Terracon Project No. 71177323

Sample ID	Screened Interval	PID Value
	0-5	1.3
B-155-1	5-10	1.5*
	10-15	1.3
	0-5	1.2
B-155-2	5-10	1.3*
	10-15	1.1

#### Notes:

Soil screening was conducted on August 15, 2017.

Concentrations are reported in parts per million (ppm).

<sup>\*</sup>indicates sampled interval.

Table 1
Summary of Soil Analytical Results
Preliminary Site Assessment
Parcel 155 - Joey M. Godfrey
Rutherfordton, Rutherford County, North Carolina
Terracon Project No. 71177323

Sample ID:	B-155-1	B-155-2	TPH
Sample Depth (ft bls):	5-10	5-10	Action Level
UVF Analysis			
BTEX (C6-C9)	< 0.54	<0.66	NE
GRO (C5-C10)	< 0.54	<0.66	50
DRO (C10-C35)	< 0.54	<0.66	100
TPH (C5-C35)	< 0.54	<0.66	NE
Total Aromatics	<0.11	<0.13	NE
16 EPA PAHs	<0.17	<0.21	NE
BaP	<0.021	<0.026	NE

#### Notes:


Soil samples were collected on August 15, 2017.

Detected compounds are shown in the table.

Concentrations are reported in milligrams per kilogram (mg/kg).

ft bls - feet below land surface.

Bold: Constituent concentration reported above the method detection limit.



### **Terracon Consultants, Inc.**

# GEOPHYSICAL INVESTIGATION TO LOCATE METALLIC USTS

Joey M. Godfrey Property (Parcel 155) 2042 Old US 221 Rutherford County, North Carolina



November 27, 2017 Geophysical Survey Investigations, PLLC Project No. 2017-22



4 Willimantic Drive, Greensboro, NC 27455 Office Tel: (336) 286-9718 denilm@bellsouth.net

# Terracon Consultants, Inc. GEOPHYSICAL INVESTIGATION TO LOCATE METALLIC USTS Joey M. Godfrey Property (Parcel 155) 2042 Old US 221 Rutherford County, North Carolina

#### TABLE OF CONTENTS

		<u>Page</u>
1.0	INTRODUCTION	
2.0	FIELD METHODOLOG	GY 1
3.0	DISCUSSION OF RESU	ULTS 2
4.0	SUMMARY & CONCL	USIONS
5.0	LIMITATIONS	4
		<u>FIGURES</u>
Figur Figur Figur Figur Figur	re 2 EM61-MK re 3 EM61-MK re 4 NCDOT M	al Equipment & Site Photographs 2A Metal Detection – Early Time Gate Results 2A Metal Detection – Differential Results (ap – EM61 Early Time Gate Results (ap – EM61 Differential Results
	Report prepared for:	Christopher L. Corbitt, PG Terracon Consultants, Inc. 2020 Starita Road, Suite E Charlotte, North Carolina 28206
	Prepared by:	Mark J. Denil P.G.

Geophysical Survey Investigations, PLLC

#### 1.0 INTRODUCTION

Geophysical Survey Investigations, PLLC (GSI) conducted an electromagnetic (EM) metal detection survey, ground penetrating radar (GPR) scanning and utility line clearance search for Terracon Consultants, Inc. on July 27 and August 2, 2017 across the southwesterly portion of the Joey M. Godfrey property (Parcel 155) located at 2042 Old US 221 in Rutherford County, North Carolina. The geophysical investigation was performed as part of the North Carolina Department of Transportation (NCDOT) preliminary site assessment for State Project R-2233BB (WBS Element 34400.1.S1) US 221 south of US 74 Business (Charlotte Rd) to north of SR 1366.

The geophysical investigation was conducted to determine if buried, metallic, underground, storage tanks (USTs) are present beneath the proposed Right-of-Way (ROW) and PUE areas of the site. The perimeter of the geophysical survey area (approximate ROW & PUE areas) is shown as a red polygon in the aerial photograph presented in **Figure 1**. The property consists of a metal garage surrounded by flay-lying grass and gravel-covered surfaces.

Terracon representative Mr. Christopher L. Corbitt, PG provided guidance and site maps to Geophysical Survey Investigations, PLLC personnel prior to conducting the geophysical field work. The geophysical survey area at Parcel 155 has a maximum length and width of 350 feet and 110 feet, respectively. Please note that the ROW and PUE areas at this site were not marked in the field or the survey markers were not visible at the time the geophysical investigation was conducted.

#### 2.0 FIELD METHODOLOGY

The EM investigation was performed across the geophysical survey area (proposed ROW and PUE areas) using a Geonics EM61-MK2A metal detection instrument with a Hemisphere A101 GPS unit. EM61 metal detection data and GPS coordinates were digitally collected in latitude and longitude geodetic format (NAD83) using a Juniper data recorder at approximately 1.0 foot intervals along survey lines spaced approximately five feet apart. The Trackmaker NAV61MK2 software program was used with the data recorder to view the relative positions of the survey lines in real time during data acquisition.

According to the instrument specifications, the EM61-MK2A can detect a metal drum down to a maximum depth of approximately 8 to 10 feet. Objects less than one foot in size can be detected to a maximum depth of 4 or 5 feet. The EM61 and GPS data were downloaded to a computer and processed in the field using the Trackmaker61 and Surfer for Windows software programs. GPS coordinates were converted during data processing to Universal Transverse Mercator (UTM) coordinates (in feet) which are used as location control in this report.

GPR scans were performed along northerly-southerly and easterly-westerly directions spaced primarily 3 to 5 feet apart across selected EM61differential anomalies using the Geophysical Survey Systems SIR-3000 unit equipped with a 400 MHz antenna. GPR data were viewed in real time in a continuous mode using a vertical scan of 512 samples, at a sampling rate of 48 scans per second. A 70 MHz high pass filter and an 800 MHz low pass filter were used during data acquisition with the 400 MHz antenna. GPR data were viewed to a maximum investigating depth of approximately 6.0 feet based on an estimated two-way travel time of 8.0 nanoseconds per foot.

Following the UST investigation, areas around the proposed Terracon soil borings were scanned with the GPR unit and a DitchWitch 910 utility locator for buried utility line clearance and no further discussion regarding the utility clearance work will be made in this report. Photographs of the geophysical equipment used for the investigation and of the site are presented in Figure 1.

#### 3.0 <u>DISCUSSION OF RESULTS</u>

Contour plots of the EM61 early time gate results and the EM61 differential results are presented in Figures 2 and 3, respectively. The early time gate results represent the most sensitive component of the EM61 instrument and detect metal objects regardless of size. The early time gate response can be used to delineate metallic conduits or utility lines, small, isolated, metal objects and areas containing insignificant metal debris. The differential results are obtained from the difference between the early time gate channel and late time gate channel of the EM61 instrument. The differential results focus on the larger metal objects such as drums and UST-size objects and ignore the smaller, insignificant, metal objects or debris.

The linear, EM61 early time gate anomalies intersecting UTM coordinates 1354682-E 12852992-N, 1354818-E 12852865-N, 1354796-E 12852849-N, and 1354783-E 12852841-N are probably in response to buried lines or conduits. The EM61 early time gate anomalies, such as the ones centered near UTM coordinates 1354668-E 12853010-N, 1354775-E 12852924-N and 1354809-E 12852804-N, are probably in response to buried, miscellaneous, metal debris and small objects.

GPR data suggest the EM61 differential anomalies centered near coordinates 1354704-E 12852978-N, 1354682-E 12852935-N, 1354704-E 12852900-N, and 1354796-E 12852883-N are in response to the metal building, a metal sign, a water meter and a metal trash can, respectively. The remaining EM61 anomalies are probably in response to buried, miscellaneous, metal debris or to surface metal objects. The EM61 and GPR investigation suggests the geophysical survey area (proposed ROW/PUE area) does not contain metallic USTs. Please refer to Figures 2 and 3 for additional (detailed) information regarding the geophysical findings at this site. The EM61 results are also shown on NCDOT base maps in **Figures 4** and **5**.

#### 4.0 **SUMMARY & CONCLUSIONS**

Our evaluation of the EM61 and GPR data collected across the geophysical survey area at the Joey M. Godfrey property (Parcel 155) located at 2042 Old US 221 in Rutherford County, North Carolina provides the following summary and conclusions:

- The combination of EM61 and GPR surveys provided reliable results for the detection of metallic USTs across the survey area within the depth interval of 0 to 6 feet.
- The linear, EM61 early time gate anomalies intersecting UTM coordinates 1354682-E 12852992-N, 1354818-E 12852865-N, 1354796-E 12852849-N, and 1354783-E 12852841-N are probably in response to buried lines or conduits.
- GPR data suggest the EM61 differential anomalies centered near coordinates 1354704-E
   12852978-N, 1354682-E 12852935-N, 1354704-E 12852900-N, and 1354796-E 12852883-


N are in response to the metal building, a metal sign, a water meter and a metal trash can, respectively.

• The EM61 and GPR investigation suggests the geophysical survey area (proposed ROW/PUE area) does not contain metallic USTs.

#### **5.0 LIMITATIONS**

EM61 and GPR surveys have been performed and this report prepared for Terracon Consultants, Inc. in accordance with generally accepted guidelines for EM61 and GPR surveys. It is generally recognized that the results of the geophysical surveys are non-unique and may not represent actual subsurface conditions. Some of the EM61 and GPR anomalies interpreted as possible/probable USTs, utility lines, conduits, steel reinforced concrete, or miscellaneous, metal debris may be attributed to other surface or subsurface features and/or interference from cultural features.





#### **EM61 METAL DETECTOR**

The photograph shows the Geonics EM61-MK2A metal detector, a Hemisphere A101 GPS unit, a Juniper data recorder, and a Honda Recon ATV which were used to conduct the metal detection survey across the Joey M. Godfrey property.

#### **GROUND PENETRATING RADAR UNIT**

The photograph shows the Geophysical Survey Systems SIR-3000 ground penetrating radar (GPR) unit equiped with a 400 MHz antenna that were used to conduct the GPR scanning across selected portions of the site.



#### **DITCHWITCH UTILITY LOCATOR**

The photograph shows the DitchWitch 910 utility locator which was used to detect buried lines across the proposed boring locations.



#### **GEOPHYSICAL SURVEY AREA**


The red polygon in the aerial photograph represents the approximate perimeter of the geophysical survey area at the Joey M. Godfrey property (Parcel 155) located at 2042 Old US 221 in Rutherford County, North Carolina. The geophysical investigation was conducted on July 27 and August 2, 2017.

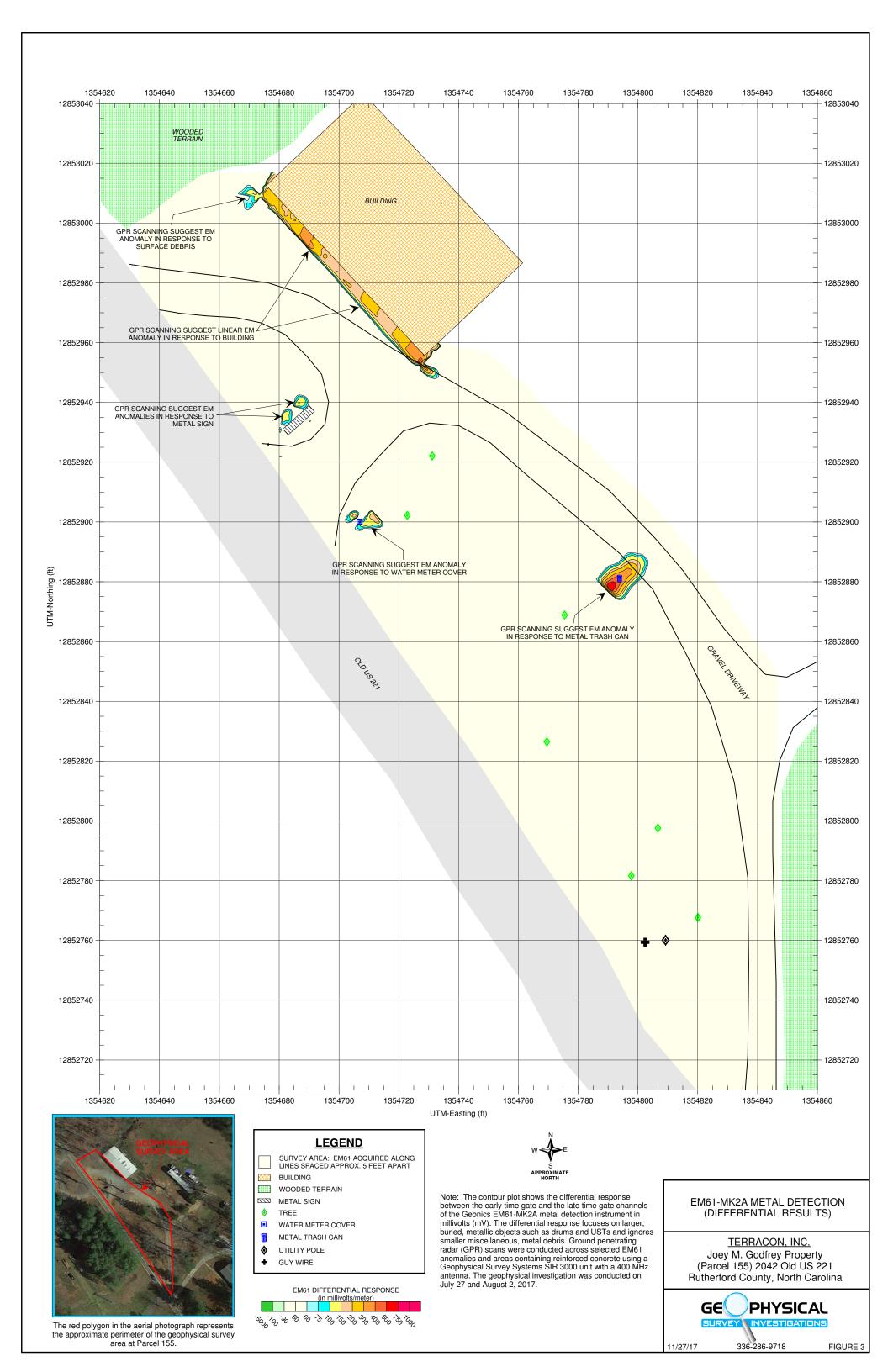


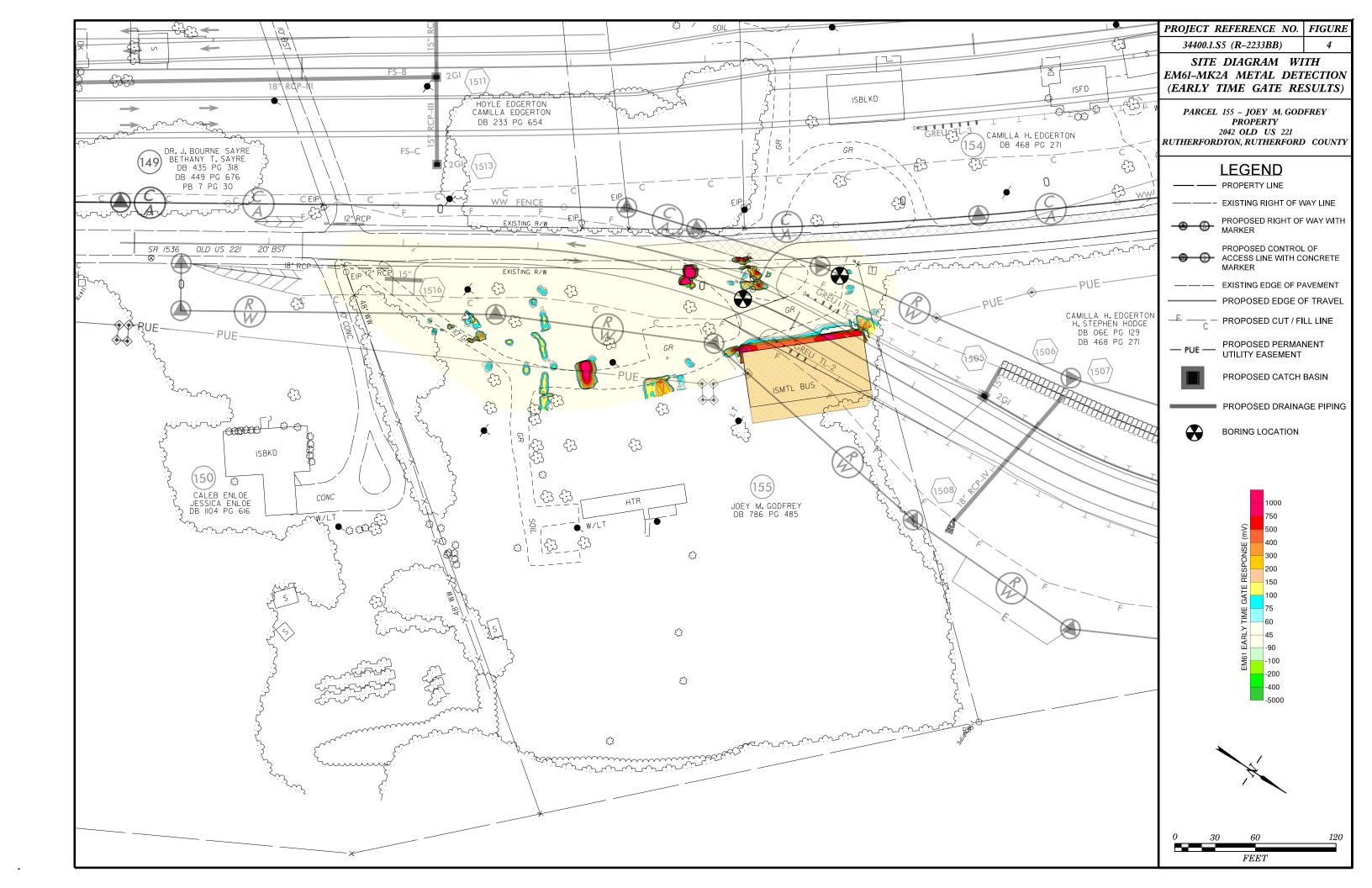
Terracon Consultants, Inc.
Joey M. Godfrey Property
(Parcel 155) 2042 Old US 221
Rutherford County, North Carolina

GEOPHYSICAL EQUIPMENT & SITE PHOTOGRAPHS


11/27/17 FIGURE 1





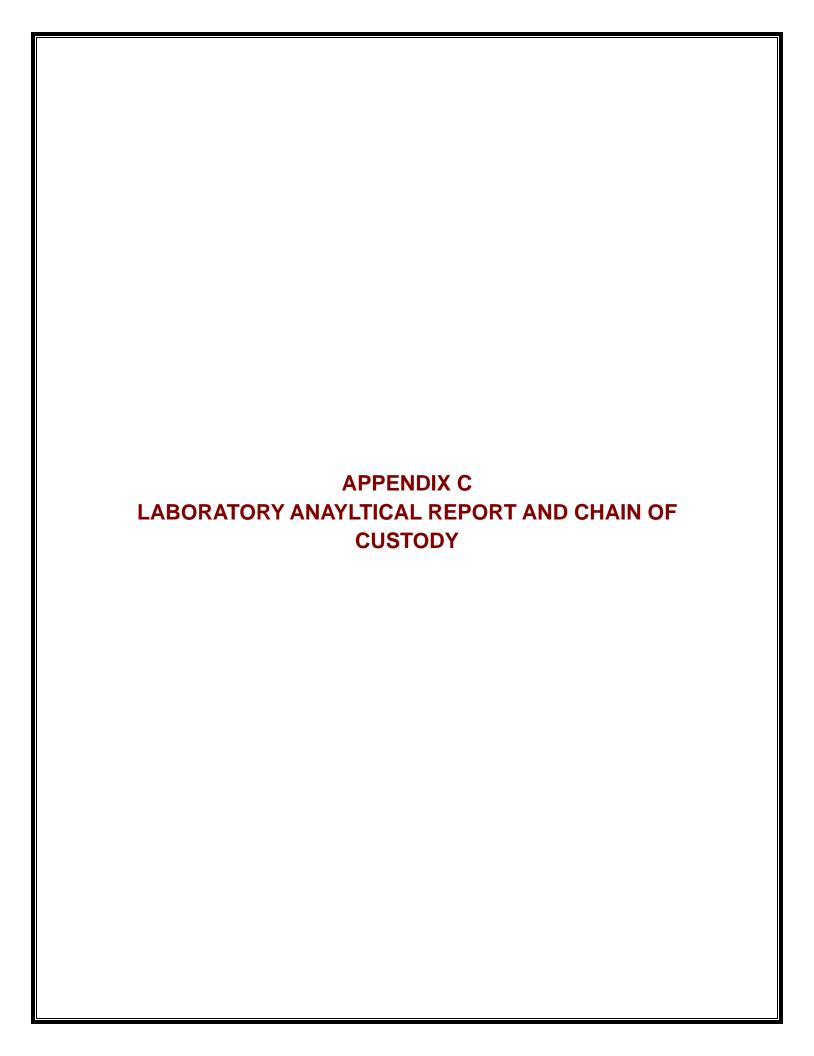






				SOIL	BORING L	.OG
PROJECT N	AME: Parce	el 155 -Joey	M. Godfrey			SOIL BORING I.D. B-155-1
PROJECT N						DATE(S) DRILLED: August 16, 2017
PROJECT L	OCATION:	2042 Old U	S 221			DRILLING CONTR: Innovative Environmental Technologies
		Rutherfordto	on, North Caro	lina		DRILL METHOD: Direct Push
						BORING DIAMETER: 2 inches
			of Transportat	ion		SAMPLING METHOD/INTERVAL: GP (5-Foot)
LOGGED BY		hinery				REMARKS: BGS = below grade surface
DESCRIPTIV			1	1		
SAMPLE	SAMPLE	BLOWS	PID/FID	GRAPHIC	DEPTH	DESCRIPTION OF COIL
INTERVAL	REC. (IN.)	PER 6"	(ppm)	COLUMN	(FT)	DESCRIPTION OF SOIL
					0.0	
					1.0	
					1.5	
					2.0	
	1		1		2.5	
					3.0	
					3.5	
					4.0	
					4.5	dark red/brown sandy silty clay
0-5.0		NA	1.3		5.0	
					5.5	
					6.0	
					6.5	
					7.0 7.5	
					8.0	
					8.5	
					9.0	
					9.5	
5.0-10.0		NA	1.5		10.0	
					10.5	
					11.0	
					11.5	
					12.0	
					15.5	
					13.0	
	+		<del>                                     </del>		13.5 14.0	
					14.0	
10.0-15.0		NA	1.3		15.0	BORING TERMINATED AT 15 FEET BGS
					15.5	
					16.0	
			<u> </u>			
DRILLING METH AR - AIR ROTAR CFA - CONTINU DC - DRIVEN CA HA - HAND AUG HSA - HOLLOW MD - MUD DRILI	YY DUS FLIGHT A ASING ER STEM AUGER	UGER \$	SAMPLING METHO SS - SPLIT SPOON ST - SHELBY TUE GP - GEOPROBE	E	<u> </u>	Terracon
RC - ROCK COR WR - WATER RO	ING		ND = <1 ppm	ioi ailaiyois		

				SOIL	BORING L	.OG
PROJECT N	AME: Parce	l 155 -Joev	M. Godfrev			SOIL BORING I.D. B-155-2
PROJECT NO						DATE(S) DRILLED: August 16, 2017
						•
PROJECT LO	OCATION:	2042 Old U	S 221			DRILLING CONTR: Innovative Environmental Technologies
		Rutherfordto	on, North Carol	ina		DRILL METHOD: Direct Push
						BORING DIAMETER: 2 inches
CLIENT: Nort	th Carolina I	Department	of Transportati	ion		SAMPLING METHOD/INTERVAL: GP (5-Foot)
LOGGED BY		hinery				REMARKS: BGS = below grade surface
DESCRIPTIV	E LOG				Ī:	
SAMPLE	SAMPLE	BLOWS	PID/FID	GRAPHIC	DEPTH	
INTERVAL	REC. (IN.)	PER 6"	(ppm)	COLUMN	(FT)	DESCRIPTION OF SOIL
					0.0	
					0.5	
					1.0	
					1.5 2.0	red/brown silty clay
					2.5	red/brown silty clay
	1				3.0	
					3.5	
					4.0	
					4.5	
0-5.0		NA	1.2		5.0	
					5.5	
					6.0	
					6.5	
					7.0	
					7.5	
					8.0	
					8.5	
					9.0	
					9.5	
5.0-10.0		NA	1.3		10.0	brown sandy clay
					10.5	
					11.0 11.5	
					12.0	
					15.5	
					13.0	
					13.5	
					14.0	
					14.5	
10.0-15.0		NA	1.1		15.0	BORING TERMINATED AT 15 FEET BGS
					15.5	
					16.0	
DRILLING METH			1			
AR - AIR ROTAR CFA - CONTINUC DC - DRIVEN CA HA - HAND AUG HSA - HOLLOW MD - MUD DRILL RC - ROCK COR WR - WATER RC	Y TOUS FLIGHT AUSING ER STEM AUGER ING	JGER \$	SAMPLING METHO SS - SPLIT SPOON ST - SHELBY TUB GP - GEOPROBE - Sample collected ND = <1 ppm	E		Terracon









#### **Hydrocarbon Analysis Results**

Client: TERRACON CONSULTANTS

Address: 2020-E STARITA RD

CHARLOTTE, NC 28206

Samples taken Samples extracted Samples analysed Tuesday, August 15, 2017 Tuesday, August 15, 2017

Thursday, August 17, 2017

Contact: ALEX CHINERY **PANTESCO** Operator

Project: # 71177323

Matrix	Sample ID	Dilution used	BTEX (C6 - C9)	GRO (C5 - C10)	DRO (C10 - C35)	TPH (C5 - C35)	Total Aromatics (C10-C35)	16 EPA PAHs	ВаР	0	% Ratios	3	HC Fingerprint Match
										C5 - C10	C10 - C18	C18	
s	B-243-2	21.1	<1.1	0.91	8.7	9.6	4.2	0.46	< 0.021	21.4	67.3	11.4	Road Tar 66%,(FCM)
s	B-212-1	22.0	<0.55	1.5	5.8	7.3	2.8	0.31	<0.022	38.7	49.5	11.8	Road Tar 76.8%,(FCM)
s	B-212-2	22.6	<0.57	<0.57	<0.57	<0.57	<0.11	<0.18	<0.023	0	100	0	PHC not detected,(BO)
s	B-155-1	21.5	<0.54	<0.54	<0.54	<0.54	<0.11	<0.17	<0.021	0	0	0	PHC not detected
S	B-155-2	26.3	<0.66	<0.66	<0.66	<0.66	<0.13	<0.21	<0.026	0	0	0	PHC not detected,(BO)

Initial Calibrator QC check OK Final FCM QC Check OK

97.6 %


Concentration values in mg/kg for soil samples and mg/L for water samples. Soil values uncorrected for moisture or stone content. Fingerprints provide a tentative hydrocarbon identification.

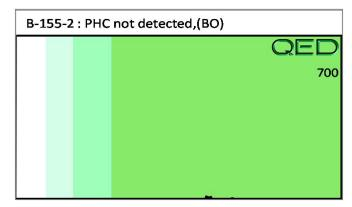
Abbreviations :- FCM = Results calculated using Fundamental Calibration Mode : % = confidence of hydrocarbon identification : (PFM) = Poor Fingerprint Match : (T) = Turbid : (P) = Particulate detected

B = Blank Drift : (SBS)/(LBS) = Site Specific or Library Background Subtraction applied to result : (BO) = Background Organics detected : (OCR) = Outside cal range : (M) = Modifed Result.

% Ratios estimated aromatic carbon number proportions: HC = Hydrocarbon: PHC = Petroleum HC: FP = Fingerprint only. Data generated by HC-1 Analyser QED Hydrocarbon Fingerprints

Project: # 71177323 Thursday, August 17, 2017





TERRACON CONSULTANT CHARLOTTE, NC 28206 2020-E STARTTA RUAD

CHAIN OF CUSTODY AND ANALYTICAL RAPID ENVIRONMENTAL DIAGNOSTICS REQUEST FORM

alex. chinery @ terracon.co

ALEX CHIMERY 71177323

Project Ref .:

Contact:

Client Name:

Address:

ALEX CHINGRY 704-508-1777

Collected by:

Phone #:

Email:

MARBIONC Bldg, Suite 2003 5598 Marvin K Moss Lane Wilmington, NC 28409 RED Lab, LLC

Each sample will be analyzed for BTEX, GRO, DRO, TPH, PAH total aromatics and BaP

Sample Collection	TAT Requested	ested	Matrix	Cample ID	LIVE	GCRTEX	Total Wt.	Tare Wt.	Sample Wt.
Date/Time	24 Hour	48 Hour	(s/w)	Campie 15	3	5			•
8/15/17:10:15		×	V	B-116-1	×		55.3	ナーナ	MOR
1 16:13		×	N	8-116-2	×		55.8	44.6	100
01:01		×	N	13-116-3	×		57.9	44.7	0
10:03		×	S	B-116-4	×		57.3	4.6	0
10:55		×	N	8-116-5	×		58.7	45.5	0.
10:58		×	'n	B-116-6	×		53.4	44.9	0
11:02		X	S	B-1116-7	~		56.9	44.2	0
12:35		×	S	13-244-1	×		51.3	14.4	0
12:38		×	N	B-244-2	×	11	48.3	い、ナナ	0
12:42		×	S	B-243-1	×		57.8	ナ・サゴ	
12:55		×	N	2-243-2	×		56.4	1-44	(0)
15:30		×	N	8-212-1	×		56.3	44.5	0
15:33		×	S	B-212-2	×		56.4	44.3	
15:56		×	S	8-155-1	×		57.0	44.9	100
PS:51		×	N	B-185-2	×		24.8	44.7	100
Comments.							œ	RED Lab USE ONLY	ONLY
Reling	Relinquished by		Date/Time	lime Accepted by		Dat		7	(
いくか	/ TERRAGON	29		- -	8	(2) [			_
Relinc	Relinquished by		Date/Time	Time / Accepted by		Date/Time		)	1