C
46
57.

• •	I	
7	7	
J	ĺ	
7		
7		
7	l	
	I	
2		
5		

STATE	$\mathbb{OF}$	N	ORT	$\mathbb{H}'$	CAROLINA
DIVI	SIO	J	$\mathbb{OF}$	HIC	GHWAYS

STATE PROJECT REFERENCE NO. N.C. I-5746 C 52024.3.4 NHPIM-0277(019)

**LOCATION:** 

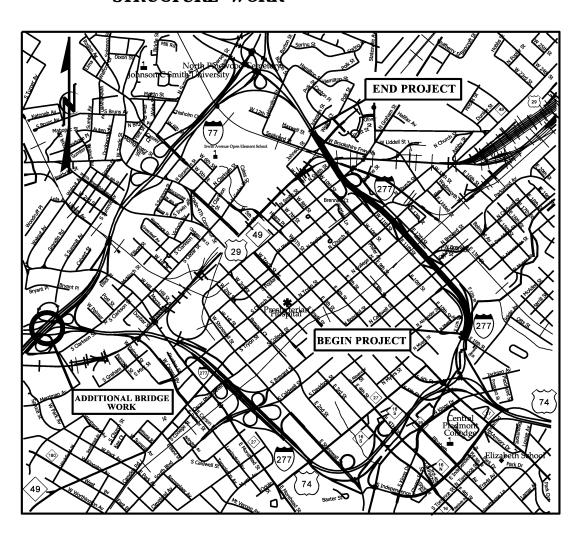
I-277 BROOKSHIRE FRWY, I-77 TO EAST 10TH STREET,

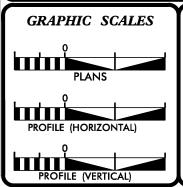
RESURFACE ROADWAY AND REHABILITATE BRÍDGES FROM

JOHNSON STREET TO EAST 10TH STREET

TYPE OF WORK:

MILLING AND PAVING WITH HOT MIX ASPHALT CONCRETE PAVEMENT REPAIR, PAVEMENT MARKINGS SNOWPLOWABLE PAVEMENT MARKERS, AND BRIDGE STRUCTURE WORK





## DESIGN DATA ADT 2016 = 96,000V = 50 MPH\* TTST = DUAL

## PROJECT LENGTH


LENGTH OF ROADWAY PROJECT 52024.3.4 = 0.918 MILES LENGTH OF STRUCTURES PROJECT 52024.3.4 = 0412 MILES TOTAL LENGTH OF STATE PROJECT 52024.3.4 = 1.33 MILES

## Presented in the Office of: **DIVISION OF HIGHWAYS** DIVISION 10 2018 STANDARD SPECIFICATIONS RIGHT OF WAY DATE: JOHN H. EDMONDS N/A

LETTING DATE:

OCTOBER 19,2021

JOHN H. EDMONDS



ROADWAY DESIGN **ENGINEER** 

