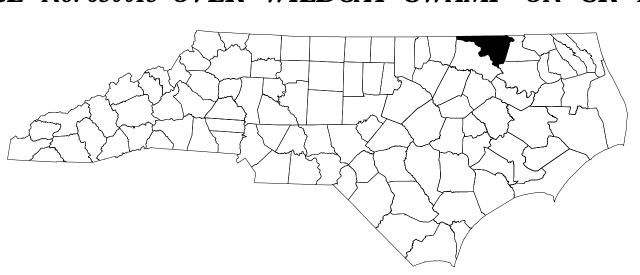
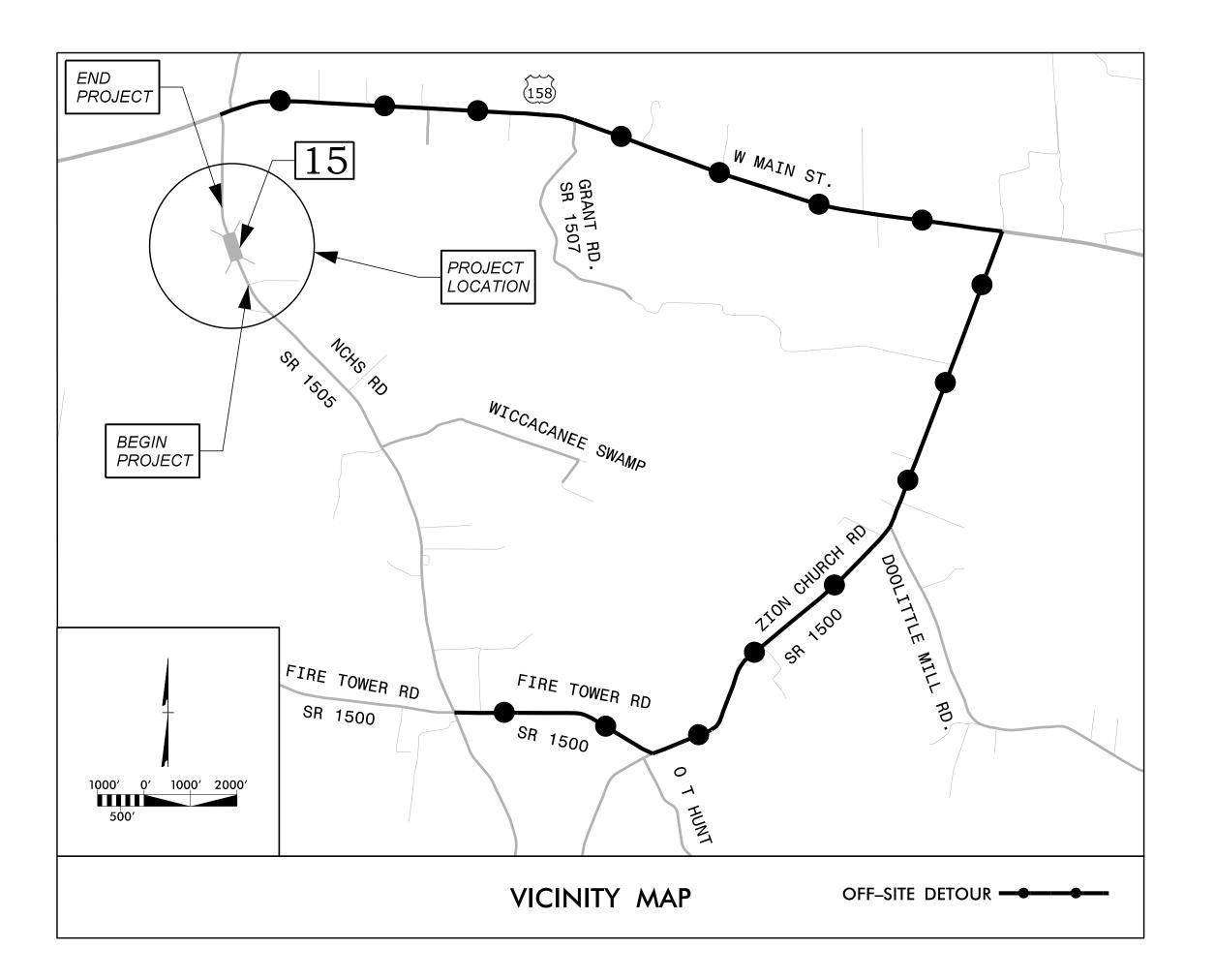
TRANSPORTATION MANAGEMENT PLAN

NORTHAMPTON

LOCATION: BRIDGE No. 650015 OVER WILDCAT SWAMP ON SR 1505 (NCHS RD.)





WORK ZONE SAFETY & MOBILITY "from the MOUNTAINS to the COAST"


PLANS PREPARED BY:

JACOB H. DUKE, P.E. WZTC ENGINEER

JASON DEBONE DESIGN ENGINEER NCDOT CONTACTS:

STEVE KITE, P.E. PROJECT ENGINEER

SPENCER B. JENNINGS PROJECT DESIGN ENGINEER



INDEX OF SHEETS

SHEET NO.

TITLE

SHEET NO.

TMP-1

TMP - 1

TITLE SHEET, VICINITY MAP, INDEX OF SHEETS, AND ROADWAY STANDARD DRAWINGS, LEGEND

TMP-1A

OFFSITE DETOUR, GENERAL NOTES, AND PHASING NOTES

TMP-2

SIGN DESIGN

ROADWAY STANDARD DRAWINGS

THE FOLLOWING ROADWAY STANDARDS AS SHOWN IN "ROADWAY STANDARD DRAWINGS" - N.C. DEPARTMENT OF TRANSPORTATION - RALEIGH, N.C., DATED JANUARY 2018 ARE APPLICABLE TO THIS PROJECT AND BY REFERENCE HEREBY ARE CONSIDERED A PART OF THESE PLANS:

STD. NO.

TITLE

1101.01 WORK ZONE ADVANCE WARNING SIGNS 1101.03 TEMPORARY ROAD CLOSURES 1101.11 TRAFFIC CONTROL DESIGN TABLES STATIONARY WORK ZONE SIGNS 1110.01 PORTABLE WORK ZONE SIGNS 1110.02 BARRICADES 1145.01 PAVEMENT MARKINGS - LINE TYPES AND OFFSETS 1205.02

PAVEMENT MARKINGS - TWO LANE AND MULTILANE ROADWAYS 1205.12 PAVEMENT MARKINGS - BRIDGES

RAISED PAVEMENT MARKERS - INSTALLATION SPACING 1250.01 RAISED PAVEMENT MARKERS - (PERMANENT AND TEMPORARY)

GUARDRAIL AND BARRIER DELINEATORS 1261.01 INSTALLATION SPACING

GUARDRAIL AND BARRIER DELINEATORS 1261.02 TYPES AND MOUNTING

1262.01 GUARDRAIL END DELINEATION

LEGEND

GENERAL

NORTH ARROW

TRAFFIC CONTROL DEVICES

BARRICADE (TYPE III)

TEMPORARY SIGNING

- STATIONARY SIGN

DOCUMENT NOT CONSIDERED FINAL UNLESS ALL SIGNATURES COMPLETED



Kisinger Campo & Associates Corp. 301 Fayetteville Street Suite 1500, Raleigh, NC 27601 Jacob H. Duke, PE No. 043777 Firm License #: C-1506

APPROVED. DATE: 3/11/2021 SEAL Jacob Duke