I.P. BR-0047

ONTRACT

STATE OF NORTH CAROLINA DEPARTMENT OF TRANSPORTATION

SIGNING PLAN STOKES COUNTY

LOCATION: REPLACE BRIDGE 10 ON SR 1105 (MEADOWBROOK DR.) OVER U.S. 52

PROJECT REFERENCE NO. BR - 0047 APPROVED: DATE: SEAL Docusigned by: SEAL Docusigned by: SEAL 12/22/2020 NG | NE FEAL 12/22/2020 NG | NE FEAL NG

DOCUMENT NOT CONSIDERED FINAL UNLESS ALL SIGNATURES COMPLETED

ROADWAY STANDARD DRAWING

THE FOLLOWING ROADWAY STANDARDS AS APPEAR IN "ROADWAY STANDARD DRAWINGS" - PROJECT SERVICES UNIT - N.C. DEPARTMENT OF TRANSPORTATION - RALEIGH, N.C., DATED JANUARY 2018 ARE APPLICABLE TO THIS PROJECT AND BY REFERENCE HEREBY ARE CONSIDERED A PART OF THESE PLANS:

STD. NO.

<u>TITLE</u>

904.10

ORIENTATION OF GROUND MOUNTED SIGNS

904.50

MOUNTING OF TYPE 'D', 'E' AND 'F' SIGNS ON 'U' CHANNEL POSTS

SUMMARY OF QUANTITIES ITEM NO. ITEM DESCRIPTION QUANTITY UNIT SECT. DESC. 4025000000 CONTRACTOR FURNISHED, TYPE E SIGN SF. 4072000000 SUPPORTS, 3-LB STEEL U-CHANNEL E LF. 4102000000 SIGN ERECTION, TYPE E EA. 4116100000 SIGN ERECTION, RELOCATE SIGN TYPE E (GROUND MOUNTED) EA. 4155000000 DISPOSAL OF SIGN SYSTEM, U-CHANNEL EA.

GENERAL NOTES

- . IF REMOVAL OR RELOCATION OF SIGNS ON PRIVATE STREET (NON-STATE MAINTAINED) IS REQUIRED DUE TO CONSTRUCTION, THE CONTRACTOR SHALL INFORM THE ENGINEER. THE WORK WILL BE COMPLETED BY OTHERS.
- . WHEN NOT STATIONED OR DIMENSIONED ON PLANS, ALL $^\prime E^\prime$ AND $^\prime F^\prime$ SIGNS SHALL BE FIELD LOCATED BY THE ENGINEER
- . ALL EXISTING SIGNS ON "U" CHANNEL POST WITHIN THE PROJECT LIMITS SHALL BE REMOVED AND DISPOSED OF UNLESS OTHERWISE NOTED ON PLANS.
- . WHEN EXISTING SIGNS ARE REMOVED AND INSTALLED ON NEW SUPPORTS, THE RE-ERECTION SHALL IMMEDIATELY FOLLOW THE REMOVAL.

INDEX

SHEET NO.

DESCRIPTION

SIGN-1

TITLE SHEET
TYPE E SIGNS

SIGN-3-4

SIGN-2

SIGNING PLAN SHEETS

PLAN PREPARED BY: PARRISH AND PARTNERS

CHAD ROGERS, PE SIGNING & DELINEATION PROJECT ENGINEER


CURTIS HALL, PE SIGNING & DELINEATION PROJECT DESIGN ENGINEER

PARRISH PARTNERS

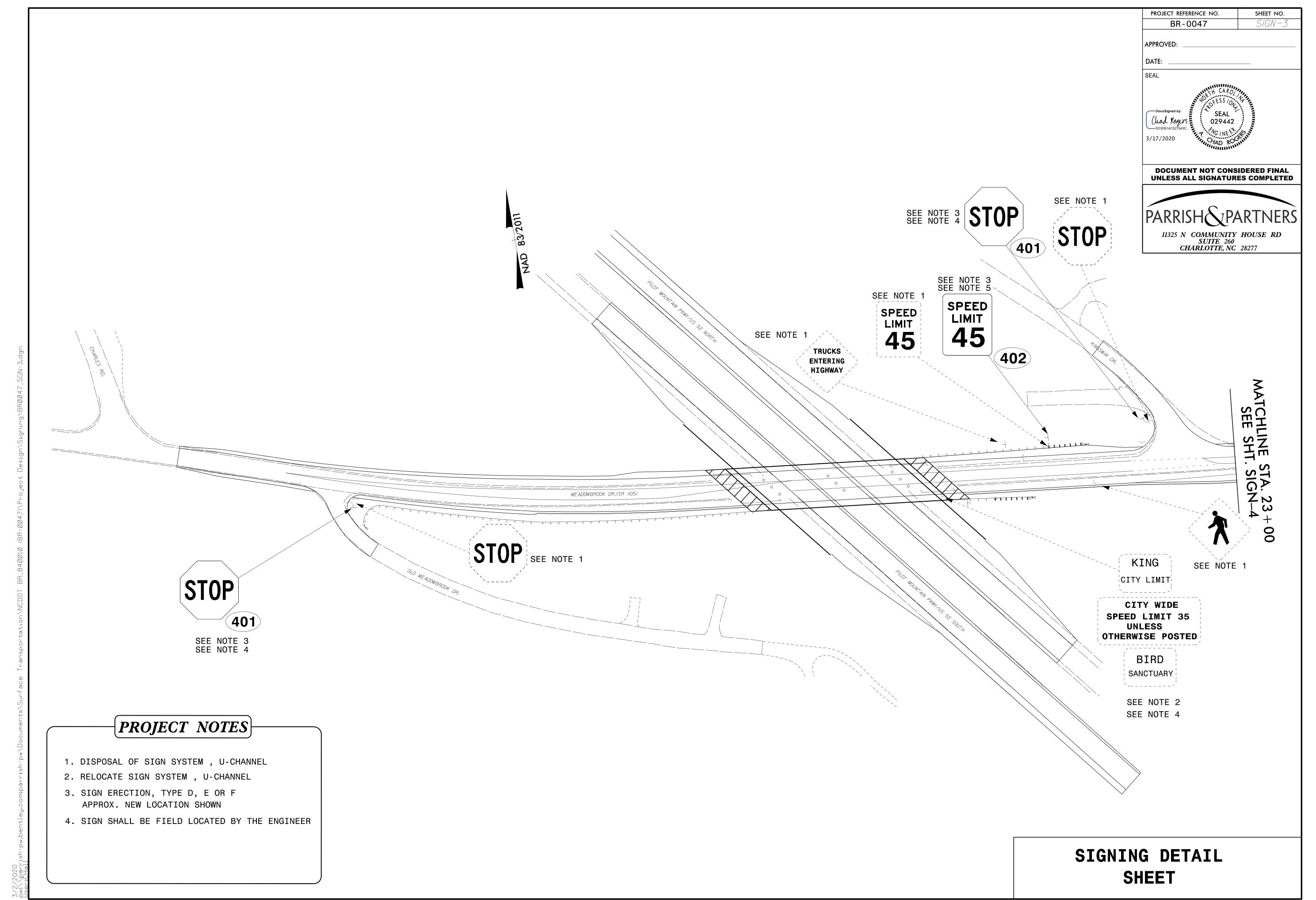
11325 N COMMUNITY HOUSE RD
SUITE 260
CHARLOTTE, NC 28277

___ SIGNING & DELINEATION REGIONAL ENGINEER
___ SIGNING & DELINEATION PROJECT DESIGN ENGINEER

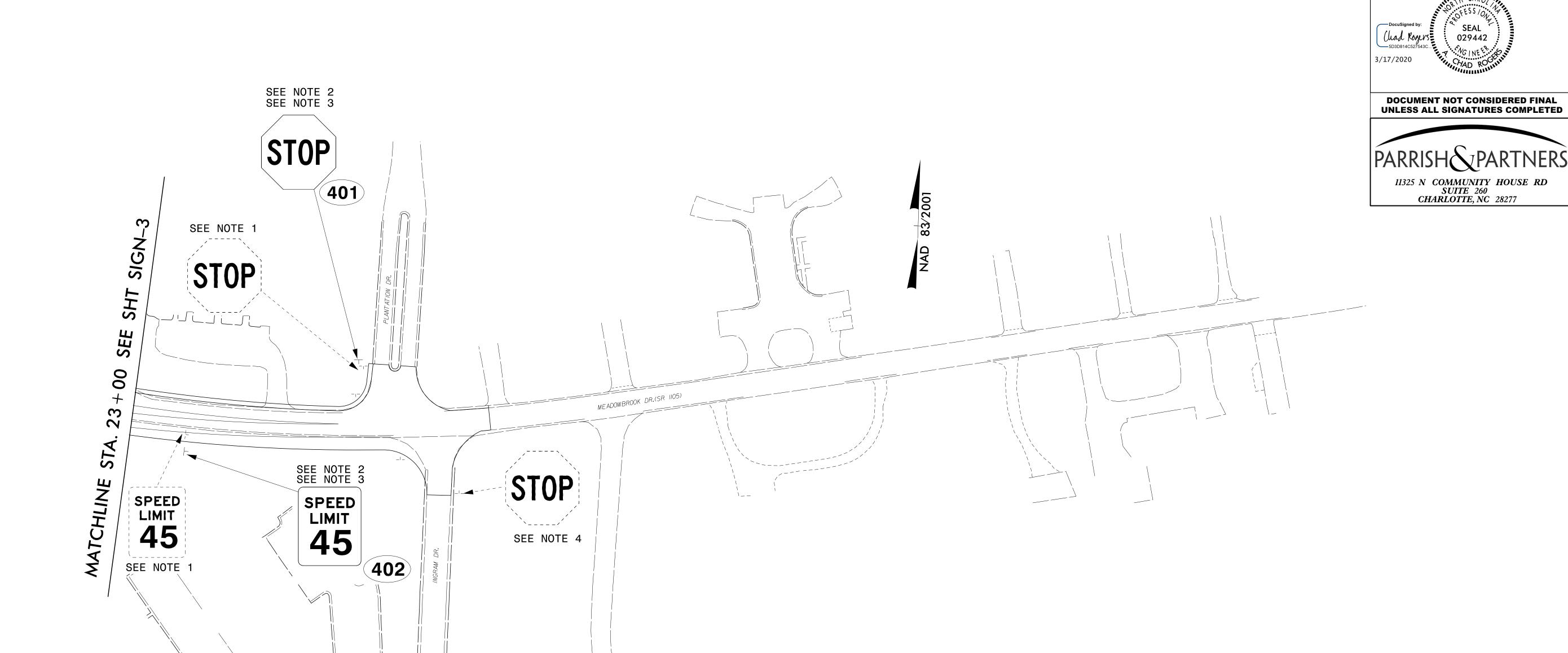
PLAN REVIEWED BY: N.C.D.O.T. SIGNING AND DELINEATION UNIT



						PROJECT REFERENCE NO. BR - 0047	SHEET NO. SIGN-2
						APPROVED:	31div-2
	401 QUANTITY REQ'D _3_	402 QUANTITY REQ'D _2_				DATE:	
		SPEED				SEAL SEAL CAROL	Mary Company
	STOP 36 X 36 R1-1	SPEED LIMIT				Docusigned by: SEAL 029442 5D3D814C527543C	
		45 R2-1				3/17/2020 **********************************	
						DOCUMENT NOT CONS	SIDERED FINAL
	ONE "U" POST PER SIGN	ONE "U" POSTS PER SIGN				UNLESS ALL SIGNATUR	RES COMPLETED
						PARRISH & PA	ARTNERS
						11325 N COMMUNITY SUITE 260 CHARLOTTE, NC	HOUSE RD
						CHARLOTTE, NC	28277
1-2,dgn							
47_SGN							
\BR-00							
้ายกาก							
sign\S							
ect De							
7)\Proj							
3R-0047							
3010 (B							
BR_840							
NCDOT							
ation/							
nsport							
oe Tra							
Surfac							
ıments							
w\Doc							
rısh-p							
comipar							
entley.							
h-рм.be							
parrish Hall					TYPE	"E" SIGNS	



DocuSign Envelope ID: 5FDCE98F-A157-4CFA-A134-EE7374B5E5B4



PROJECT NOTES

- 1. DISPOSAL OF SIGN SYSTEM , U-CHANNEL
- 2. SIGN ERECTION, TYPE D, E OR F APPROX. NEW LOCATION SHOWN
- 3. SIGN SHALL BE FIELD LOCATED BY THE ENGINEER APPROX. NEW LOCATION SHOWN
- 4. RETAIN SIGN SYSTEM , U-CHANNEL

SIGNING DETAIL
SHEET

PROJECT REFERENCE NO.

BR-0047

SHEET NO.

SIGN-4