DOCUMENT NOT CONSIDERED FINAL	
15BPR.45	PMP-1
TIP NO.	SHEET NO.

UNLESS ALL SIGNATURES COMPLETED

STATE OF NORTH CAROLINA DIVISION OF HIGHWAYS

PAVEMENT MARKING PLAN DUPLIN & PENDER COUNTY

DUPLIN COUNTY BRIDGE No. 433 OVER I-40 ON NC 903 BETWEEN SR 1909 (JOHN WILLIAMS EVANS RD) AND SR 1991 (BRINSON RD).

PENDER COUNTY BRIDGE No. 219 OVER I-40 ON US 117 BETWEEN SR 1625 (JOHNSON LEE RD) AND SR 1504 (MURPHY RD).

INDEX OF SHEETS

PMP - 1

TITLE SHEET, ROADWAY STANDARD DRAWINGS, GENERAL NOTES, AND

INDEX OF SHEETS

PMP-2

DUPLIN 433 BRIDGE (NC 903)

PMP-3

PENDER 219 BRIDGE (US 117)

ROADWAY STANDARD DRAWING

THE FOLLWING ROADWAY STANDARDS AS APPEARS IN "ROADWAY STANDARD DRAWINGS", PROJECT SEVICES UNIT, N.C. DEPARTMENT OF TRANSPORTAION, RALEIGH, N.C., DATED JANUARY 2018 ARE APPLICABLE TO THIS PROJECT AND BY REFERENCE HEREBY ARE CONSIDERED A PART OF THESE PLANS:

STD. NO.	<u>TITLE</u>
1205.01	PAVEMENT MARKINGS - LINE TYPES AND OFFSETS
1205.02	PAVEMENT MARKINGS - TWO-LANE AND MULTILANE ROADWAYS
1205.12	PAVEMENT MARKINGS - BRIDGES
1250.01	RAISED PAVEMENT MARKERS - INSTALLATION SPACING
1251.01	RAISED PAVEMENT MARKERS - PERMANENT AND TEMPORARY

GENERAL NOTES

THE FOLLOWING GENERAL NOTES APPLY AT ALL TIMES FOR THE DURATION OF THE CONSTRUCTION PROJECT, EXCEPT WHEN OTHERWISE NOTED IN THE PLANS, OR DIRECTED BY THE ENGINEER.

A) INSTALL PAVEMENT MARKINGS AND PAVEMENT MARKERS ON THE FINAL SURFACE AS FOLLOWS:

ROAD NAME	MARKING	MARKER
NC 903 (BRIDGE 300433)	POLYUREA	RAISED
US 117 (BRIDGE 700219)	POLYUREA	RAISED

- B) TIE PROPOSED PAVEMENT MARKING LINES TO EXISTING PAVEMENT MARKING LINES.
- C) REMOVE/REPLACE ANY CONFLICTING/DAMAGED PAVEMENT MARKINGS AND MARKERS.
- D) PASSING ZONES WILL BE DETERMINED IN THE FIELD AND MUST BE APPROVED BY THE ENGINEER.
- E) REMOVE ALL RESIDUE AND SURFACE LAITANCE BY ACCEPTABLE METHODS ON CONCRETE BRIDGE DECKS PRIOR TO PLACING POLYUREA W/ HIGHLY REFLECTIVE MEDIA PAVEMENT MARKING MATERIAL.


PLANS PREPARED BY:

EMILY MURRAY, P.E.

PROJECT ENGINEER


PATRICK HOLDER, P.E. PROJECT DESIGN ENGINEER NCDOT CONTACTS:

TIM SHERRILL, P.E. PROJECT ENGINEER PLANS PREPARED BY:



APPROVED: DATE: SEALPatrick Holder

12/11/2020



DocuSign Envelope ID: 6C59D1F5-3D1C-478D-BC3D-717C2221566F

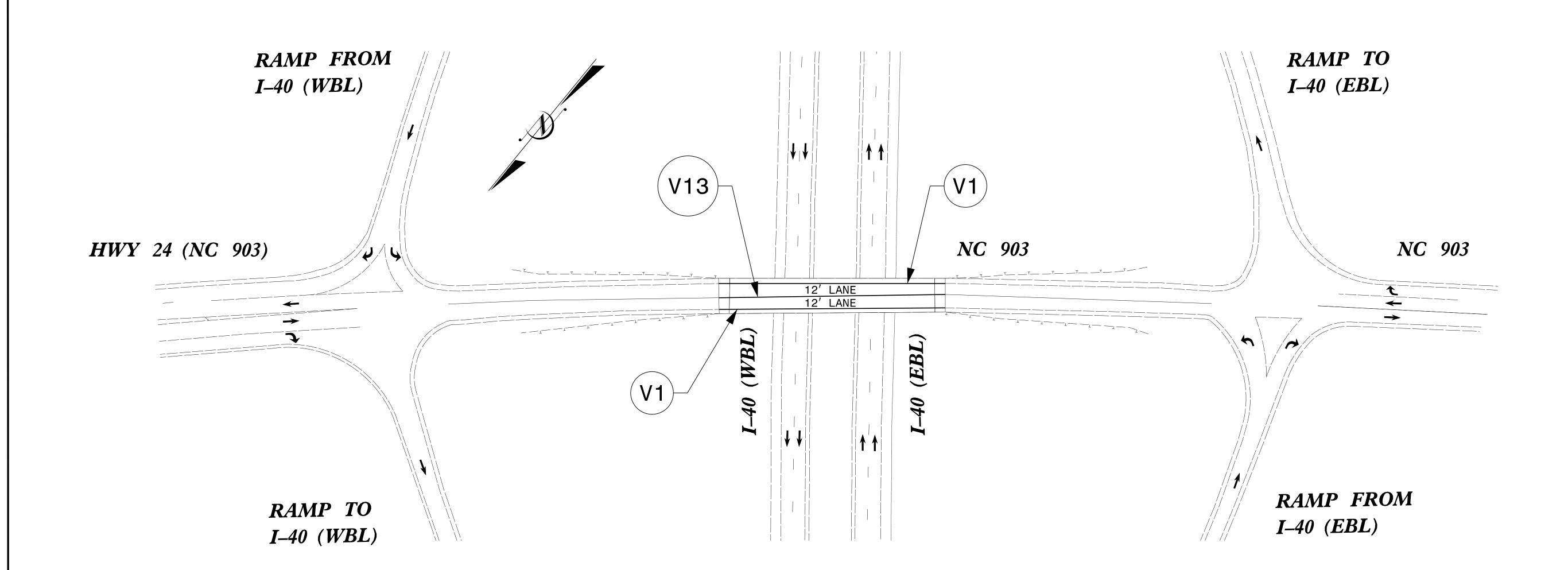
TIP NO. SHEET NO.

15BPR.45 PMP-2

DOCUMENT NOT CONSIDERED FINAL UNLESS ALL SIGNATURES COMPLETED

PAVEMENT MARKING SCHEDULE

SYMBOL	DISCRIPTION
V1	WHITE EDGELINE (4" POLYUREA)
V13	YELLOW DOUBLE CENTER (4" POLYUREA)
MA	RAISED MARKER



DUPLIN COUNTY BRIDGE No. 433 OVER I-40 ON NC 903 BETWEEN SR 1909 (JOHN WILLIAMS EVANS RD) AND SR 1991 (BRINSON RD).

PLANS PREPARED BY:

PROJECT ENGINEER

PATRICK HOLDER, P.E.

PROJECT DESIGN ENGINEER

NCDOT CONTACTS:

TIM SHERRILL, P.E.

PROJECT ENGINEER

PLANS PREPARED BY:


DATE:

SEAL

Patrick Holder

31822A236FC7473...

12/11/2020

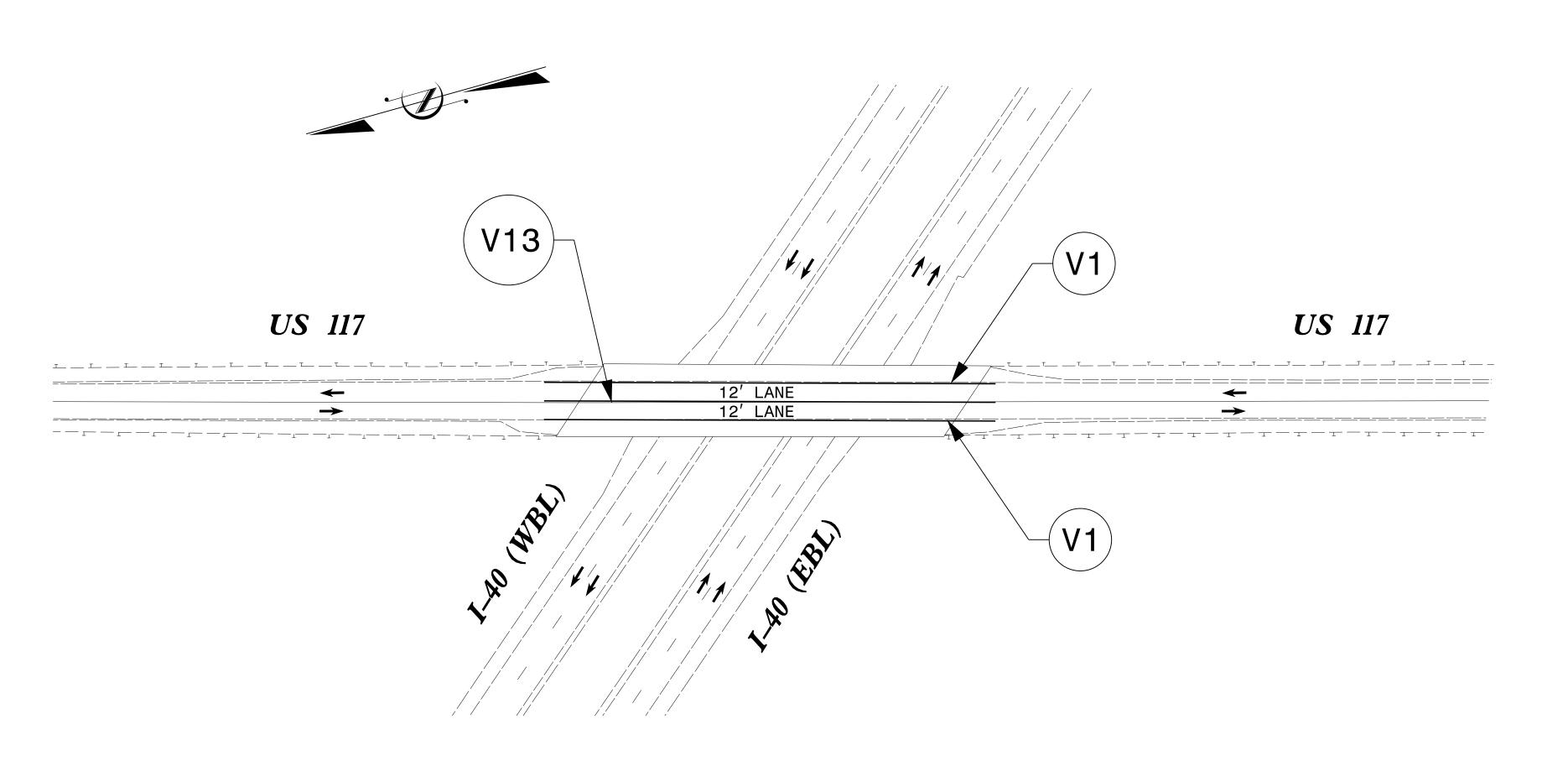


TIP NO. SHEET NO. 15BPR.45 PMP-3 DOCUMENT NOT CONSIDERED FINAL

UNLESS ALL SIGNATURES COMPLETED

PAVEMENT MARKING SCHEDULE

SYMBOL	DISCRIPTION
V1	WHITE EDGELINE (4" POLYUREA)
V13	YELLOW DOUBLE CENTER (4" POLYUREA)
MA	RAISED MARKER



PENDER COUNTY BRIDGE No. 219 OVER I-40 ON US 117 BETWEEN SR 1625 (JOHNSON LEE RD) AND SR 1504 (MURPHY RD).

PLANS PREPARED BY:

EMILY MURRAY, P.E. PROJECT ENGINEER

PATRICK HOLDER, P.E. PROJECT DESIGN ENGINEER NCDOT CONTACTS:

TIM SHERRILL, P.E. PROJECT ENGINEER

5540 Centerview Drive, Suite 305 Raleigh, NC 27606 Tel. 919-854-0344 Fax. 919-854-0355 NC License No. F-0765

PLANS PREPARED BY:

APPROVED: DATE:_

SEAL Patrick Holder 12/11/2020

