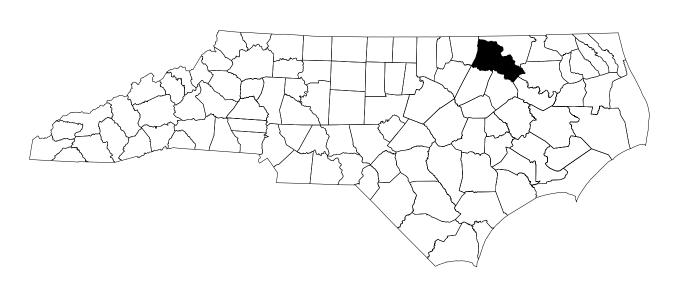
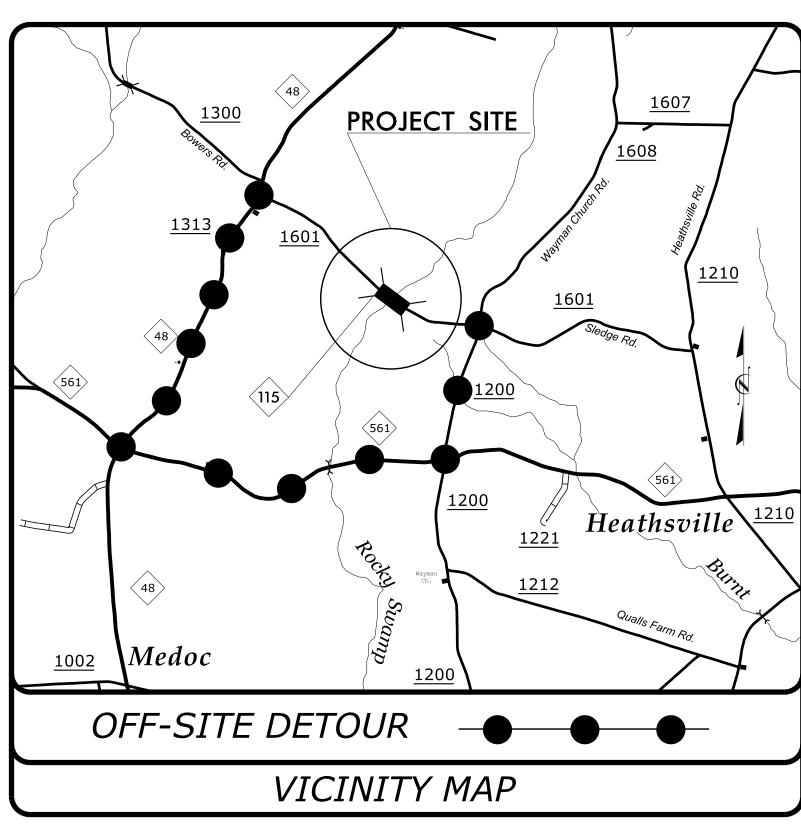
TRANSPORTATION MANAGEMENT PLAN

HALIFAX COUNTY





LOCATION: BRIDGE NO. 410115 OVER ROCKY SWAMP ON SR 1601 (SLEDGE RD.)

TYPE OF WORK: GRADING, DRAINAGE, PAVING & STRUCTURE

WORK ZONE SAFETY & MOBILITY "from the MOUNTAINS to the COAST"

PLANS PREPARED BY:

NOSAKHERE WALCOTT, P.E.

D. ALLEN HAYES, E.I.

NCDOT CONTACTS:

STEVE KITE, P.E. PROJECT ENGINEER

SPENCER JENNINGS PROJECT DESIGN ENGINEER



SHEET NO. TITLE

TITLE SHEET, VICINITY MAP, AND INDEX OF SHEETS TMP-01

LIST OF APPLICABLE ROADWAY STANDARD DRAWINGS, AND LEGEND TMP-01A

TRANSPORTATION OPERATIONS PLAN: (MANAGEMENT STRATEGIES, GENERAL NOTES, AND LOCAL NOTES) TMP-02

AND PHASING

SPECIAL SIGN DESIGN TMP-03 TMP-04

OFFSITE DETOUR

BRIDGE #410115

DOCUMENT NOT CONSIDERED FINAL UNLESS ALL SIGNATURES COMPLETED

APPROVED: Docusioned by:

Nosakhere Walcott *DATE*:______2/3/2020

TRANSPORTATION PLANNING/DESIGN - BRIDGE/STRUCTURE DESIGN

SEAL

TMP-01

BRIDGE #410115

PROJ. REFERENCE NO. SHEET NO. BR-0113 TMP-01A

ROADWAY STANDARD DRAWINGS

THE FOLLOWING ROADWAY STANDARDS AS SHOWN IN "ROADWAY STANDARD DRAWINGS" - N.C. DEPARTMENT OF TRANSPORTATION - RALEIGH, N.C., DATED JANUARY 2018 ARE APPLICABLE TO THIS PROJECT AND BY REFERENCE HEREBY ARE CONSIDERED A PART OF THESE PLANS:

TITLE

1101.03	TEMPORARY ROAD CLOSURES
1101.11	TRAFFIC CONTROL DESIGN TABLES
1110.01	STATIONARY WORK ZONE SIGNS
1145.01	BARRICADES

LEGEND

GENERAL

NORTH ARROW

TRAFFIC CONTROL DEVICES

BARRICADE (TYPE III)

TEMPORARY SIGNING

- STATIONARY SIGN

APPROVED:

Nosakhere Walcott

900459505A19476...

DATE:

2/3/2020

SEAL
47751

SWINGRER
WALLELLE WALLEL WALLE WALLEL WALLEL WALLEL WALLEL WALLEL WALLEL WALLEL WALLEL WALLE WALLEL WALLEL WALLE WALL

OF HIGH CAROL NORTH CARPOL NORTH CARPOL NO. 1 TRANSPOLO

** DEPPRAMENT OF TRANSPOLO

** TRANSPOLO

*

ROADWAY STANDARD DRAWINGS & LEGEND

GENERAL NOTES

CHANGES MAY BE REQUIRED WHEN PHYSICAL DIMENSIONS IN THE DETAIL DRAWINGS, STANDARD DETAILS, AND ROADWAY DETAILS ARE NOT ATTAINABLE TO MEET FIELD CONDITIONS OR RESULT IN DUPLICATE OR UNDESIRED OVERLAPPING OF DEVICES. MODIFICATION MAY INCLUDE: MOVING, SUPPLEMENTING, COVERING, OR REMOVAL OF DEVICES AS DIRECTED BY THE ENGINEER.

THE FOLLOWING GENERAL NOTES APPLY AT ALL TIMES FOR THE DURATION OF THE CONSTRUCTION PROJECT EXCEPT WHEN OTHERWISE NOTED IN THE PLAN OR DIRECTED BY THE ENGINEER.

TRAFFIC PATTERN ALTERATIONS

A) NOTIFY THE ENGINEER THIRTY (30) CALENDAR DAYS PRIOR TO ANY TRAFFIC PATTERN ALTERATION.

SIGNING

B) PROVIDE SIGNING AND DEVICES REQUIRED TO CLOSE THE ROAD ACCORDING TO THE ROADWAY STANDARD DRAWINGS AND TRAFFIC CONTROL PLANS.

AND

PROVIDE SIGNING REQUIRED FOR THE OFF-SITE DETOUR ROUTE AS SHOWN IN THE TRAFFIC CONTROL PLANS.

C) COVER OR REMOVE ALL SIGNS AND DEVICES REQUIRED TO CLOSE THE ROAD WHEN ROAD CLOSURE IS NOT IN OPERATION.

AND

COVER OR REMOVE ALL SIGNS REQUIRED FOR THE OFF-SITE DETOUR WHEN THE DETOUR IS NOT IN OPERATION.

D) ENSURE ALL NECESSARY SIGNING IS IN PLACE PRIOR TO ALTERING ANY TRAFFIC PATTERN.

TRAFFIC CONTROL DEVICES

E) PLACE TYPE III BARRICADES, WITH "ROAD CLOSED" SIGN R11-2 ATTACHED, OF SUFFICIENT LENGTH TO CLOSE ENTIRE ROADWAY.

LOCAL NOTES

- 1) IN ORDER TO HAVE TIME TO ADEQUATELY REROUTE SCHOOL BUSSES, HALIFAX COUNTY SCHOOLS WILL BE CONTACTED AT LEAST ONE MONTH PRIOR TO ROAD CLOSURE. CONTACT PERSON IS TONY ALSTON - DIRECTOR OF TRANSPORTATION AT (252)-583-2381.
- 2) HALIFAX COUNTY EMERGENCY SERVICES WILL BE CONTACTED AT LEAST ONE MONTH PRIOR TO ROAD CLOSURE TO MAKE THE NECESSARY TEMPORARY REASSIGNMENTS TO PRIMARY RESPONSE UNITS. CONTACT PERSON IS PHIL RICKS - EMERGENCY SERVICES DIRECTOR AT (252)-583-2088.

BRIDGE #410115

PROJ. REFERENCE NO. SHEET NO. TMP-02 BR-0113

PHASING

- STEP 1) INSTALL ALL OFFSITE DETOUR SIGNING AND ROAD CLOSURE SIGNING. COVER SIGNS USING AN APPROVED METHOD PER THE DISCRETION OF THE ENGINEER. [SEE SHEETS TMP-03 - 04]
- STEP 2) WHEN READY TO CLOSE THE ROADWAY, UNCOVER THE DETOUR AND ROAD CLOSURE SIGNING, CLOSE -L- (SR 1601 SLEDGE ROAD), AND DETOUR TRAFFIC. [SEE SHEETS TMP-03 - 04]
- STEP 3) AWAY FROM TRAFFIC, CONSTRUCT -L- FROM THE BEGIN PROJECT LIMITS TO THE END PROJECT LIMITS UP TO AND INCLUDING THE FINAL LIFT OF SURFACE COURSE, FINAL PAVEMENT MARKINGS, AND FINAL PAVEMENT MARKERS. [SEE ROADWAY PLANS AND FINAL PAVEMENT MARKING PLAN]
- STEP 4) REMOVE ALL ROAD CLOSURE SIGNING, OFFSITE DETOUR SIGNING, TEMPORARY TRANSPORATION MANAGEMENT DEVICES, AND OPEN -L- TO TRAFFIC. [SEE SHEET TMP-04 FOR SIGN LOCATIONS]

MANAGEMENT STRATEGIES

THE FOLLOWING LISTED WORK ZONE STRATEGIES ARE RECOMMENDED FOR INCLUSION WITHIN THIS TRANSPORTATION MANAGEMENT PLAN (TMP).

RECOMMENDED STRATEGIES:


TRAFFIC MANAGEMENT STRATEGIES: OFF-SITE DETOURS / USE OF ALTERNATIVE ROUTES

TRANSPORTATION PLANNING/DESIGN - BRIDGE/STRUCTURE DESIGN CIVIL/SITE DESIGN - GIS/GPS - CONSTRUCTION OBSERVATION

APPROVED: Docusigned by:

Nosakhere Walcott

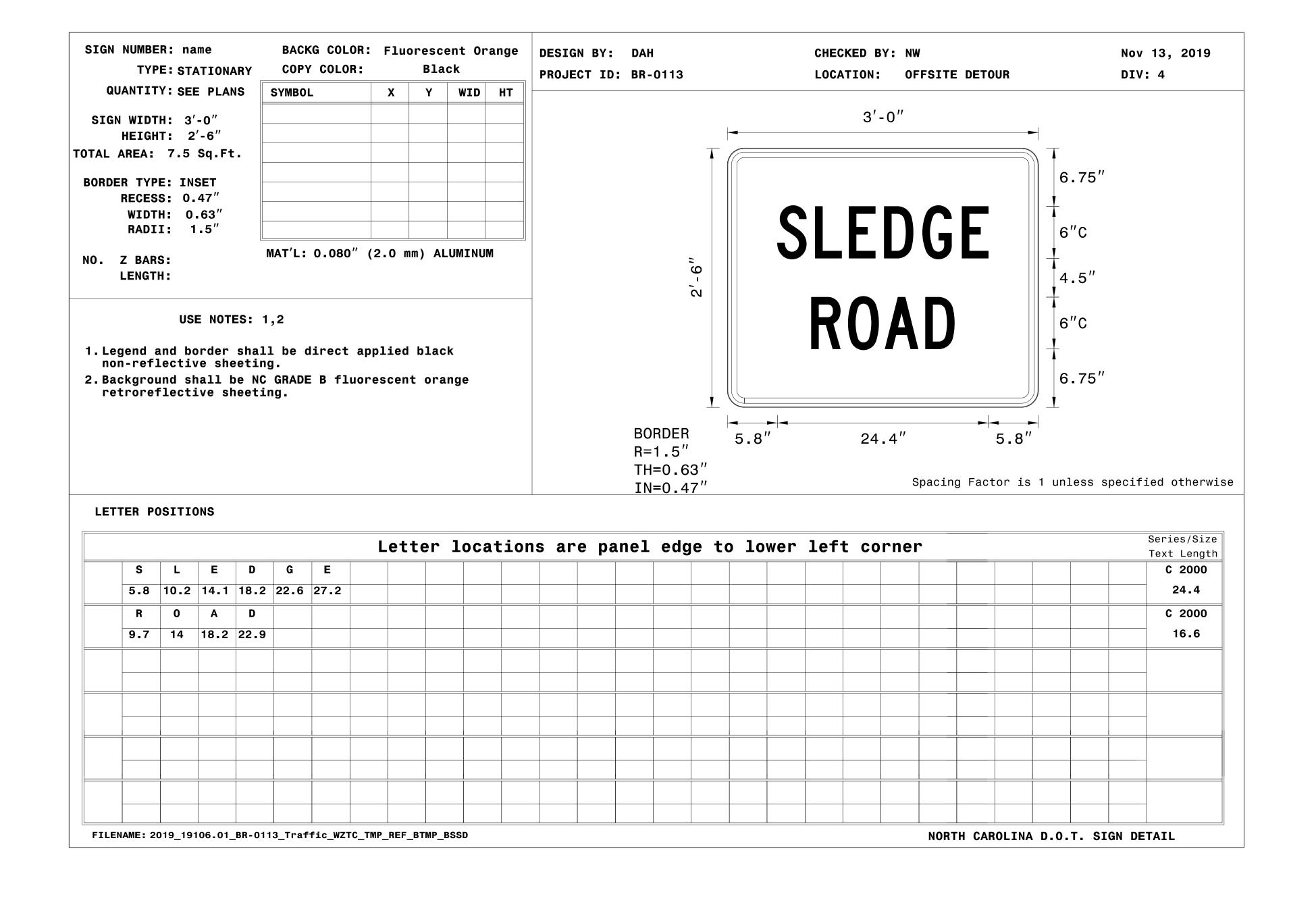
900459505A19476... DATE: 47751



PROJECT NOTES AND PHASING

BRIDGE #410115

PROJ. REFERENCE NO. SHEET NO. TMP-03 BR-0113



CIVIL/SITE DESIGN - GIS/GPS - CONSTRUCTION OBSERVATION


1223 Jones Franklin Rd. Raleigh, N.C. 27606 License No. F-0377 Bus: 919 851 8077 Fax: 919 851 8107

DOCUMENT NOT CONSIDERED FINAL TRANSPORTATION PLANNING/DESIGN - BRIDGE/STRUCTURE DESIGN **UNLESS ALL SIGNATURES COMPLETED**

APPROVED: Docusigned by:

Nosakhere Walcott

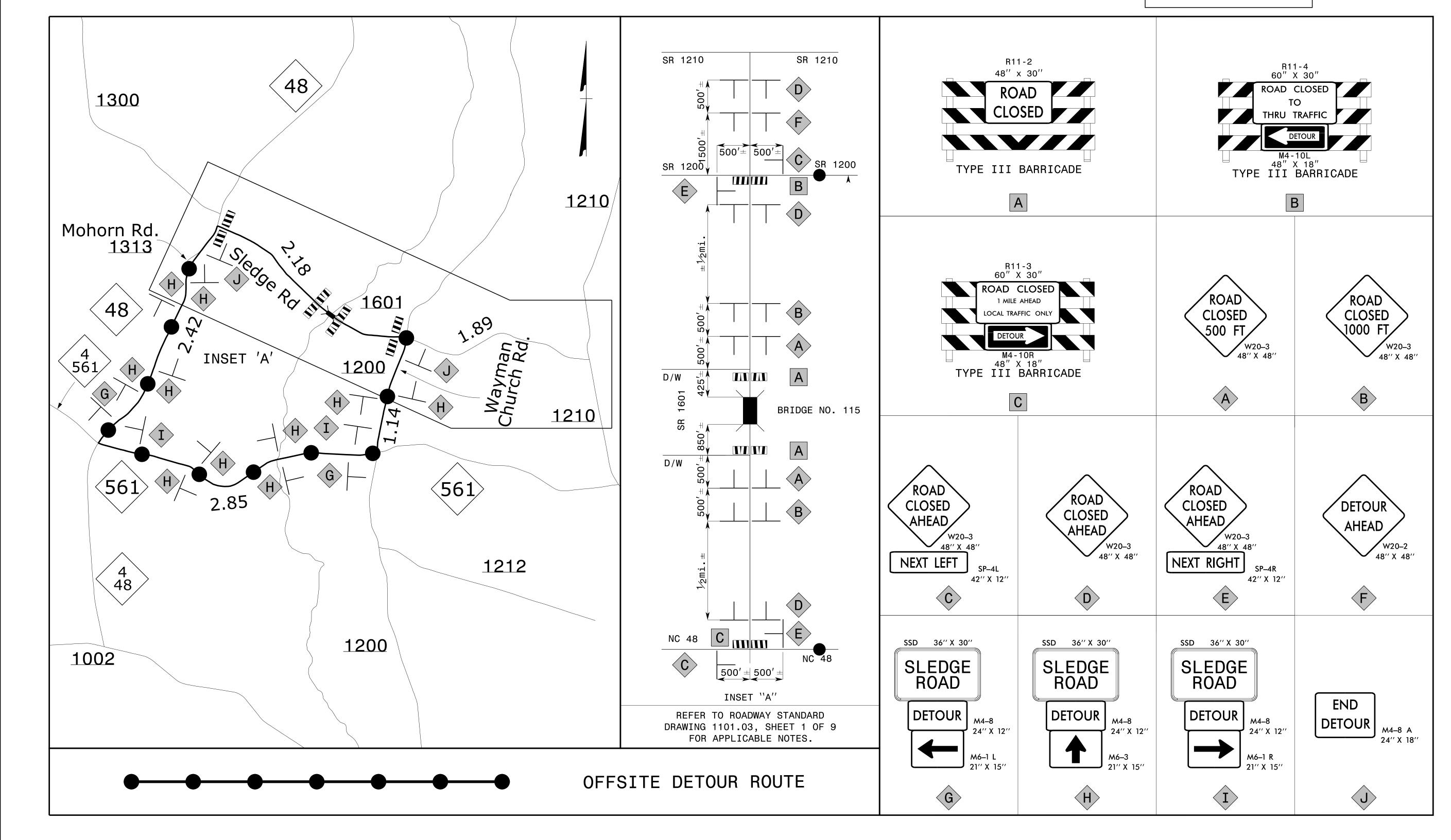
DATE: ____2/3/2020



SPECIAL SIGN DESIGN

BRIDGE #410115


PROJ. REFERENCE NO. BR-0113 TMP-04



TRANSPORTATION PLANNING/DESIGN - BRIDGE/STRUCTURE DESIGN CIVIL/SITE DESIGN - GIS/GPS - CONSTRUCTION OBSERVATION

1223 Jones Franklin Rd. Raleigh, N.C. 27606 License No. F-0377 Bus: 919 851 8077 Fax: 919 851 8107

DATE: _



OFFSITE DETOUR