This electronic collection of documents is provided for the convenience of the user and is Not a Certified Document –

The documents contained herein were originally issued and sealed by the individuals whose names and license numbers appear on each page, on the dates appearing with their signature on that page.

This file or an individual page shall not be considered a certified document.

00 2


STATE OF NORTH CAROLINA DEPARTMENT OF TRANSPORTATION

PAVEMENT MARKING PLAN ALLEGHANY COUNTY

LOCATION: REPLACE BRIDGE 21 OVER LITTLE RIVER ON NC 18

B-5388 PMP - 1

APPROVED: Kener Koach 9/13/2018



UNLESS ALL SIGNATURES COMPLETED

ROADWAY STANDARD DRAWING

THE FOLLOWING ROADWAY STANDARDS AS APPEAR IN "ROADWAY STANDARD DRAWINGS" -PROJECT SERVICES UNIT - N.C. DEPARTMENT OF TRANSPORTATION - RALEIGH, N.C., DATED JANUARY 2018 ARE APPLICABLE TO THIS PROJECT AND BY REFERENCE HEREBY ARE CONSIDERED A PART OF THESE PLANS:

STD. NO.	<u>TITLE</u>
1205.02	PAVEMENT MARKINGS - TWO-LANE AND MULTILANE ROADWAYS
1205.12	PAVEMENT MARKINGS - BRIDGES
1250.01	RAISED PAVEMENT MARKERS - INSTALLATION SPACING
1251.01	RAISED PAVEMENT MARKERS - PERMANENT AND TEMPORARY
1253.01	RAISED PAVEMENT MARKERS - SNOWPLOWABLE
1261.01	GUARDRAIL AND BARRIER DELINEATORS - INSTALLATION SPACING
1261.02	GUARDRAIL AND BARRIER DELINEATORS - TYPES AND MOUNTING
1262.01	GUARDRAIL END DELINEATION

GENERAL NOTES

THE FOLLOWING GENERAL NOTES APPLY AT ALL TIMES FOR THE DURATION OF THE CONSTRUCTION PROJECT, EXCEPT WHEN OTHERWISE NOTED IN THE PLAN, OR DIRECTED BY THE ENGINEER.

A) INSTALL PAVEMENT MARKINGS AND PAVEMENT MARKERS ON THE FINAL SURFACE AS FOLLOWS:


ROAD NAME	MARKING	MARKER
NC 18	POLYUREA WITH HIGHLY	RAISED MARKERS
	REFLECTIVE MEDIA	

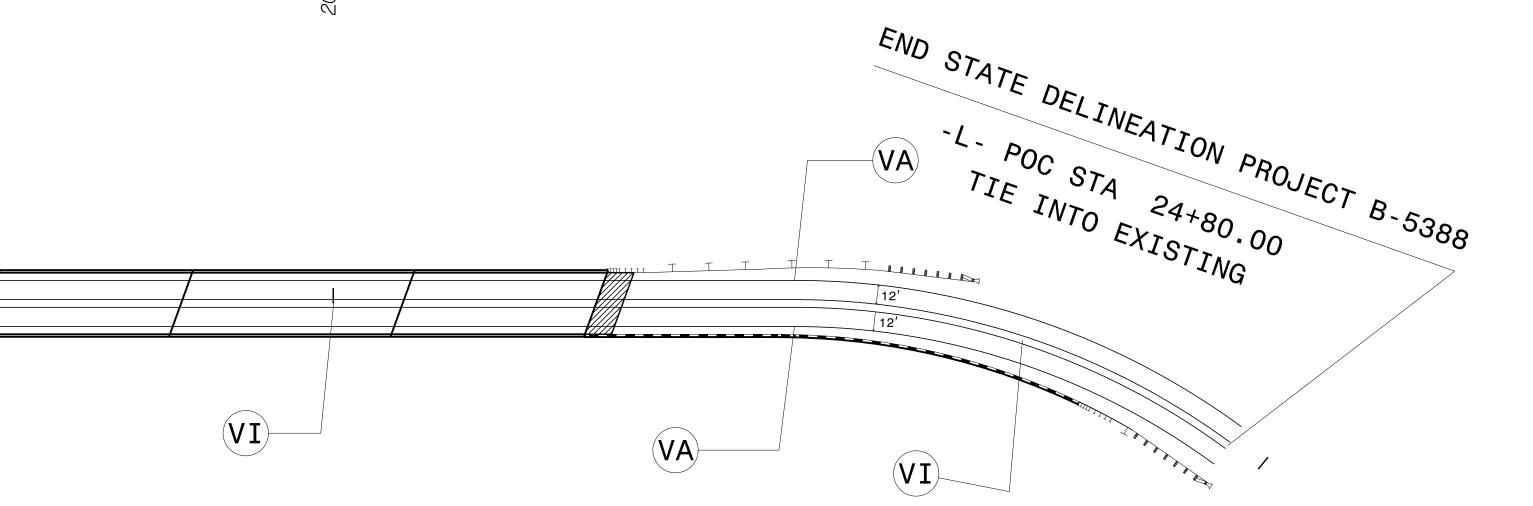
- B) TIE PROPOSED PAVEMENT MARKING LINES TO EXISTING PAVEMENT MARKING LINES.
- C) REMOVE/REPLACE ANY CONFLICTING/DAMAGED PAVEMENT MARKINGS AND MARKERS.
- D) PASSING ZONES WILL BE DETERMINED IN THE FIELD AND MUST BE APPROVED BY THE ENGINEER.

PAVEMENT MARKING SCHEDULE

SYMBOL	DESCRIPTION		
VA VI MA	WHITE EDGELINE (4", 20MILS) YELLOW DOUBLE CENTER (4", 20MILS) PERMANENT RAISED PAVEMENT MARKERS		

12'





PLAN PREPARED BY: N.C.D.O.T. SIGNING AND DELINEATION UNIT


(VA)

KELVIN JORDAN SIGNING & DELINEATION REGIONAL ENGINEER J.Navarrete SIGNING & DELINEATION PROJECT DESIGN ENGINEER

BEGIN STATE DELINEATION PROJECT B-5388

-L- POT STA 13+00.00

TIE INTO EXISTING



INDEX

SHEET NO.

DESCRIPTION

PMP - 1

PAVEMENT MARKING PLAN TITLE, SCHEDULE, AND DETAIL SHEET