LEGEND

GENERAL

ROADWAY STANDARD DRAWINGS

THE FOLLOWING ROADWAY STANDARDS AS APPEAR IN "ROADWAY STANDARD DRAWINGS" -PROJECT SERVICES UNIT - N.C. DEPARTMENT OF TRANSPORTATION - RALEIGH, N.C.,

TITLE

WORK ZONE ADVANCE WARNING SIGNS

WARNING SIGNS FOR BLASTING ZONES

WORK VEHICLE LIGHTING SYSTEMS AND TMA DELINEATION

PAVEMENT MARKINGS - TWO LANE AND MULTILANE ROADWAYS

PAVEMENT MARKINGS - LINE TYPES AND OFFSETS

PAVEMENT MARKINGS - INTERSECTIONS

PAVEMENT MARKINGS - PAINTED ISLANDS

PAVEMENT MARKINGS - LANE REDUCTIONS

PAVEMENT MARKINGS - TURN LANES

PAVEMENT MARKINGS - LANE DROPS

PAVEMENT MARKINGS - BRIDGES

PAVEMENT MARKINGS - EXITS AND ENTRANCE RAMPS

PAVEMENT MARKINGS - SYMBOLS AND WORD MESSAGES

RAISED PAVEMENT MARKERS - INSTALLATION SPACING

RAISED PAVEMENT MARKERS - (PERMANENT AND TEMPORARY)

GUARDRAIL AND BARRIER DELINEATORS - INSTALLATION SPACING

GUARDRAIL AND BARRIER DELINEATORS - TYPES AND MOUNTING

TRAFFIC CONTROL DESIGN TABLES

STATIONARY WORK ZONE SIGNS

PORTABLE WORK ZONE SIGNS

TEMPORARY CRASH CUSHION

PORTABLE CONCRETE BARRIER

FLASHING ARROW BOARDS

DRUMS

CONES

BARRICADES

FLAGGING DEVICES

SKINNY - DRUM

TEMPORARY LANE CLOSURES

TEMPORARY ROAD CLOSURES

TEMPORARY SHOULDER CLOSURES WORK ZONE VEHICLE ACCESSES

CONSIDERED A PART OF THESE PLANS:

STD. NO.

1101.01

1101.02

1101.03

1101.04

1101.05

1101.06

1101.11

1110.01

1110.02

1115.01

1130.01

1135.01

1145.01

1150.01 1160.01

1165.01

1170.01 1180.01

1205.01

1205.02

1205.03

1205.04

1205.05

1205.06 1205.08

1205.09

1205.12

1205.13

1250.01

1251.01

1261.01

1261.02

DATED JANUARY 2012 ARE APPLICABLE TO THIS PROJECT AND BY REFERENCE HEREBY ARE

---- EXIST. PVMT.

- PROPOSED PVMT.

DIRECTION OF TRAFFIC FLOW

WORK AREAS

PROPOSED ROADWAY

PROPOSED ROADWAY PREVIOUSLY STARTED (ONGOING CONSTRUCTION)





TEMPORARY TRAFFIC CONTROL DEVICES

TYPE III BARRICADE

CONE

① TUBULAR MARKER SKINNY DRUM

CHANGEABLE MESSAGE SIGN (CMS)

FLAGGER

—— AUTOMATED FLAGGER ASSISTANCE DEVICE (AFAD)



LAW ENFORCEMENT

TRUCK MOUNTED ATTENUATOR (TMA)

WORK ZONE SIGN-PORTABLE

WORK ZONE SIGN-STATIONARY

TEMPORARY SHORING


TEMPORARY CRASH CUSHION


PORTABLE CONCRETE BARRIER (PCB)

WORK ZONE SIGN-STATIONARY OR PORTABLE

SIGNALS







TEMPORARY PAVEMENT MARKING LEGEND

PROJ. REFERENCE NO.

R-5703

SHEET NO.

TMP-1A

PAINT PAVEMENT MARKING LINES				
CODE	COLOR	LINE WIDTH	DESCRIPTION	
P2	WHITE	24"	STOPBAR	
P8	WHITE	4"	MINISKIP 2FT-6FT	
PA	WHITE	4"	EDGELINE	
РВ	YELLOW	4"	EDGELINE	
PC	WHITE	4"	SKIP	
PD	WHITE	4"	MINISKIP 3FT-9FT	
PE	WHITE	4"	LANELINE	
PF	YELLOW	4"	SKIP	
PI	YELLOW	4"	DOUBLE CENTER SOLID/SOLID	
PN	WHITE	8"	GORELINE	
PP	YELLOW	8"	DIAGONAL	

PAINT PAVEMENT MARKING SYMBOLS & CHARACTERS				
CODE	COLOR	DESCRIPTION		
\ QA	WHITE	LEFT TURN ARROW		
P QB	WHITE	RIGHT TURN ARROW		
↑ QC	WHITE	STRAIGHT ARROW		
₽ QD	WHITE	LEFT/STRAIGHT ARROW		
À QE	WHITE	RIGHT/STRAIGHT ARROW		

PAVEMENT MARKING LINES

— DOUBLE YELLOW CENTER LINE

— SKIP LINES

— SOLID LINES — EXISTING LINES (GRAY)

----- MINI-SKIP LINES

PAVEMENT MARKING SYMBOLS & CHARACTERS

PROPOSED SYMBOLS

EXISTING SYMBOLS (HOLLOW) ALPHANUMERIC CHARACTERS

TEMPORARY RAISED PAVEMENT MARKERS

CRYSTAL/CRYSTAL


CRYSTAL/RED

YELLOW/YELLOW

Michael Baker INTERNATIONAL

8000 Regency Parkway, Suite 600, Cary, NC 27518 Phone: (919) 463-5488 MBAKERINTL.COM





ROADWAY STANDARD DRAWINGS

LEGEND

TEMPORARY PAVEMENT MARKING LEGEND