Prepared for:

North Carolina Department of Transportation

Geotechnical Engineering Unit GeoEnvironmental Section 1589 Mail Service Center Raleigh, North Carolina 27699-1589

Preliminary Site Assessment Report

National Properties Corp. (Circle K/Shell Gas)

Parcel #37

770 N Wesleyan Blvd. (aka 760 S Wesleyan Blvd.)

Rocky Mount, Nash County, North Carolina

Rocky Mounty -US 301 Bypass from NC 43-48 (Benvenue Rd.) to SR 1836

TIP Number: U-3330 WBS Element: 36596.1.1



10610 Metromont Parkway, Suite 206 Charlotte, North Carolina 28269

Prepared for:

North Carolina Department of Transportation

Geotechnical Engineering Unit GeoEnvironmental Section 1589 Mail Service Center Raleigh, North Carolina 27699-1589

Preliminary Site Assessment Report

National Properties Corp. (Circle K/Shell Gas)

Parcel #37

770 N Wesleyan Blvd. (aka 760 S Wesleyan Blvd.)

Rocky Mount, Nash County, North Carolina

Rocky Mounty -US 301 Bypass from NC 43-48 (Benvenue Rd.) to SR 1836

TIP Number: U-3330 WBS Element: 36596.1.1



10610 Metromont Parkway, Suite 206 Charlotte, North Carolina 28269

Prepared by:

Troy L. Holzschuh

Assistant Project Manager

Reviewed by:

Kathleen Roush, L.G. RSM

Division Manager

NC Geologist License No. 1353

October 2, 2015

TABLE OF CONTENTS

1.0	INTRODUCTION	1
	1.1 Site History	
	1.2 Site Description	1
2.0	GEOLOGY	2
	2.1 Regional Geology	2
	2.2 Site Geology	
3.0	FIELD ACTIVITIES	2
	3.1 Preliminary Activities	2
	3.2 Site Reconnaissance	3
	3.3 Geophysics Survey Results	3
	3.4 Well Survey	3
	3.5 Soil Sampling	
4.0	SAMPLING RESULTS	4
	4.1 Soil Sampling Results	. 4
5.0	CONCLUSIONS	2
	RECOMMENDATIONS	
U.U	\LCC	•••



TABLES

Table 1 UVF Onsite Hydrocarbon Analysis

FIGURES

Figure 1 Site Location Map

Figure 2 Site Map with Soil Boring Locations

Figure 3 Onsite UVF Hydrocarbon Analysis Results

APPENDICES

Appendix A Photograph Log Appendix B Boring Logs

Appendix C Geophysical Report

Appendix D UVF Hydrocarbon Analysis Results



1.0 INTRODUCTION

This report presents the results of a Preliminary Site Assessment (PSA) for the North Carolina Department of Transportation (NCDOT) Parcel 37 performed by Apex Companies, LLC (Apex) on behalf of the NCDOT. The subject site of this PSA report will be affected by the realignment of N Wesleyan Blvd. The Site is located on 770 N Wesleyan Blvd. and is identified as Parcel 37, National Properties Corp. (Circle K/Shell Gas), within the NCDOT U-3330 design project. The property is located on the western side of N Wesleyan Blvd., as shown in the Vicinity Map, Figure 1 and is in Rocky Mount of Nash County, North Carolina. The investigation was conducted in accordance with Apex Company's Technical and Cost proposal dated May 28, 2015.

NCDOT contracted Apex to perform the PSA within the proposed right-of-way (ROW) and/or easement due to the potential presence of contamination at the site and the fact that excavation and grading may occur within the area. The PSA was performed to evaluate if soils have been impacted as a result of past and present uses of the property within the proposed investigation area, if buried underground storage tanks (USTs) are present in the area of investigation, and if groundwater is impacted.

The following report summarizes a geophysical survey in the investigation area, and describes the subsurface field investigation at the site. The report includes the evaluation of field screening, as well as field analyses with regards to the presence or absence of soil contamination within the area of investigation across Parcel 37. **Appendix A** includes a Photograph log for the site.

1.1 Site History

Parcel 37 operates as a gas station and convenience store. Its facility ID is #0-036159. According to the North Carolina Department of Environment and Natural Resources (NCDENR) UST Database registry two gasoline/gasoline mixture tanks with 20,000 and 12,000 gallon capacities, as well as one diesel tank with a 10,000 gallon capacity are associated with this facility. All three were installed April 24, 2000 and are currently in use. They are located in the southwest corner of the parking lot and will not impact the proposed roadway construction. No incidents were identified for this parcel.

1.2 Site Description

The site is located in a commercial area of Rocky Mount in Nash County. The convenience store and gas station parking lot occupy the central portion of the parcel while the northern and south eastern portions are predominantly grass. The eastern edge of the parcel is bordered by



N Wesleyan Blvd., with undeveloped wooded land across the street. Lowe's Home Improvement borders the property to the west while restaurants border the property to the north and south.

The geophysical surveyor, Taylor Wiseman and Taylor, did not identify other possible USTs or tanks within the area of investigation. Three known USTs, associated with the active pump station, are located on the southwestern portion of the parcel, which is beyond and west of the area of investigation for this PSA.

2.0 GEOLOGY

2.1 Regional Geology

Parcel 37 is located within the Eastern Slate Belt. This belt contains slightly metamorphosed volcanic and sedimentary rocks similar to those in the Carolina Slate Belt. The rocks are poorly exposed and partially covered by Coastal Plain sediments. The metamorphic rocks, 500-600 million years old, are intruded by younger, approximately 300 million year old, granitic bodies. Gold was once mined in the belt, and small occurrences of molybdenite, an ore of molybdenum, have been prospected here. Crushed stone, clay, sand and gravel are currently mined in this belt.

2.2 Site Geology

Site geology was observed through the drilling and sampling of six direct push probe soil borings onsite. **Figure 2** presents the boring locations and site layout. Borings did not exceed a total depth of ten feet below ground surface (bgs) since that depth was the maximum excavation depth for proposed drainage features. Soil consisting predominantly of orange to tan clayey silt was observed across the parcel. Soil displayed varying degrees of moisture. Groundwater was not encountered during the assessment of this parcel. Boring logs are presented in **Appendix B**.

3.0 FIELD ACTIVITIES

3.1 Preliminary Activities

Prior to commencing field sampling activities at the site, several tasks were accomplished in preparation for the subsurface investigation. The Health and Safety Plan (HASP) was modified to include the site-specific health and safety information necessary for the field activities. North Carolina-One-Call was contacted on July 14, 2015 to report the proposed drilling activities and



subsequently notify all affected utilities for the parcel. Apex subcontracted Taylor Wiseman & Taylor (TWT) to locate subsurface utilities and other subsurface drilling hazards as well as to perform a geophysical survey. Regional Probing Services of Wake Forest, North Carolina was retained by Apex to perform the direct push sampling for soil borings. QROS was contacted for acquisition of a rented ultraviolet florescence (UVF) Hydrocarbon Analyzer and Eastern Solutions was contacted for rental of a Photoionization Detector (PID). Boring locations were strategically placed in a pattern within the area of investigation to maximize the opportunity to encounter potentially contaminated soil.

3.2 Site Reconnaissance

Apex personnel performed a site reconnaissance on July 24th, 2015. During the site reconnaissance, the area was visually examined for the presence of USTs and/or areas/obstructions that could potentially affect the subsurface investigation. The number and placement of boring locations were developed prior to boring activity which began on July 27th, 2015. Apex personnel also used the site visit as an opportunity to contact the property manager/owner to inform them of upcoming field activities.

3.3 Geophysics Survey Results

The geophysical survey of the site occurred the week of July 13th, 2015. TWT performed an electromagnetic (EM) survey followed by ground penetrating radar (GPR) survey. Their Geophysical Report is presented in **Appendix C**. No unknown EM features were identified.

3.4 Well Survey

Apex personnel did not observe water supply wells or monitoring wells within the investigation area.

3.5 Soil Sampling

Apex conducted drilling activities at the site on July 27th, 2015. Apex drilling subcontractor Regional Probing Services advanced six direct push soil borings within the proposed expanded NCDOT ROW. These six boring locations were placed in a pattern to maximize the likelihood of intercepting potential soil contamination. **Figure 2** presents the Site Map with boring locations and identifications.

The purpose of soil sampling was to determine if a petroleum release has occurred within the ROW and/or easement of the parcel, and if so, to estimate the volume of impacted soil that might require special handling during construction activities.



Soil sampling was performed utilizing direct push methods accompanied by field screening and onsite quantitative analyses. Apex conducted field screening of the soil borings utilizing a photoionization detector (PID) that was used to screen recovered soil. One to two intervals of the soil boring, possibly exhibiting elevated PID readings, were selected for onsite quantitative analysis of total petroleum hydrocarbons (TPH) in soil via ultraviolet fluorescence (UVF) utilizing a QROS-QED Hydrocarbon Analyzer. The analysis was performed onsite by Troy Holzschuh, a certified QED UVF technician with Apex. The UVF results were generated concurrent with soil boring activities so that real-time decision making could be utilized for strategic boring placement.

4.0 SAMPLING RESULTS

4.1 Soil Sampling Results

Based on PID field screening and onsite UVF hydrocarbon analysis from the July 2015 soil sampling, there is no evidence of petroleum hydrocarbon contamination onsite within the area of investigation. Elevated PID readings, above ten parts per million (ppm), were not observed in the borings conducted at the site. The PID readings were non-detectable. The PID field screening results are provided on the boring logs in **Appendix B**.

TPH gasoline range organics (GRO) and diesel range organics (DRO) measured using the onsite UVF unit are presented in **Table 1**, with instrument generated tables and chromatographs in **Appendix D**. **Figure 3** presents the GRO and DRO results at each boring.

Based on the UVF analyses GRO was not detected above the instrument reporting limits. DRO concentrations were identified on Parcel 37, however the concentrations do not exceed the regulatory action level of 10 milligram per kilogram (mg/kg).

5.0 CONCLUSIONS

Based on site observations and onsite UVF analysis, petroleum-impacted soil contamination was not identified on this parcel.

The following bulleted summary is based upon Apex's evaluation of field observations and onsite quantitative analyses of samples collected from the Site on July 27th, 2015.

· Results of the geophysical survey produced no evidence of a possible UST.



- Six soil borings were performed and soil samples were collected from each boring. The
 analyzed samples were generally collected from one foot intervals at the midsection and
 deepest section of the boring. Each sample was analyzed via UVF in the field utilizing a
 QROS QED Hydrocarbon Analyzer.
- All GRO values were either non detectable or below the NCDENR Action level of 10 mg/kg.
- All DRO values were either non detectable or below the NCDENR Action level of 10 mg/kg.

6.0 RECOMMENDATIONS

Based on these PSA results, Apex does not recommend further assessment or soil sampling in the area of investigation.



TABLES



Table 1
UVF Onsite Hydrocarbon Analytical Soil Data from July 2015
U-3330, Parcel 37, National Properties Corp (Circle K/Shell Gas)
Rocky Mount, North Carolina

Sample ID Number	Sample Date	Sample Depth (ft bgs)	GRO (mg/kg) (C5-C10)	DRO(mg/kg) (C10-C35)
P37-B1	7/27/2015	4 to 5	<0.62	0.34
P37-B1	7/27/2015	9 to 10	<0.66	4.6
P37-B2	7/27/2015	4 to 5	<0.48	0.24
P37-B2	7/27/2015	9 to 10	<0.53	<0.21
P37-B3	7/27/2015	4 to 5	<0.66	0.34
P37-B3	7/27/2015	9 to 10	<0.42	0.17
P37-B4	7/27/2015	4 to 5	<0.52	<0.21
P37-B4	7/27/2015	7 to 8	<0.75	<0.3
P37-B5	7/27/2015	4 to 5	<0.64	0.45
P37-B5	7/27/2015	7 to 8	<0.48	<0.19
P37-B6	7/27/2015	4 to 5	<0.62	<0.25
P37-B6	7/27/2015	7 to 8	<0.46	0.18

NOTES:

(mg/kg) = Millograms per kilogram GRO = Gasoline Range Organics DRO = Diesel Range Organics

DRO = Diesel Range Organics
ft bgs = feet below ground surface

Bold Concentrations indicate an exceedance of NCDENR Action Level of 10 mg/Kg

FIGURES



Figure 1 **Site Location Map**

Parcel #37 **Gate Station 410** 770 N. Wesleyan Blvd. aka 760 S. Weslyan Blvd. **Rocky Mount, North Carolina**



USGS, National Geospatial Program 1) Topographic Map, Rocky Mount, NC, 7.5 Minute Year: 2013

2) Orthoimagery, USGS EROS Ortho 1

Year: 2011

Foot



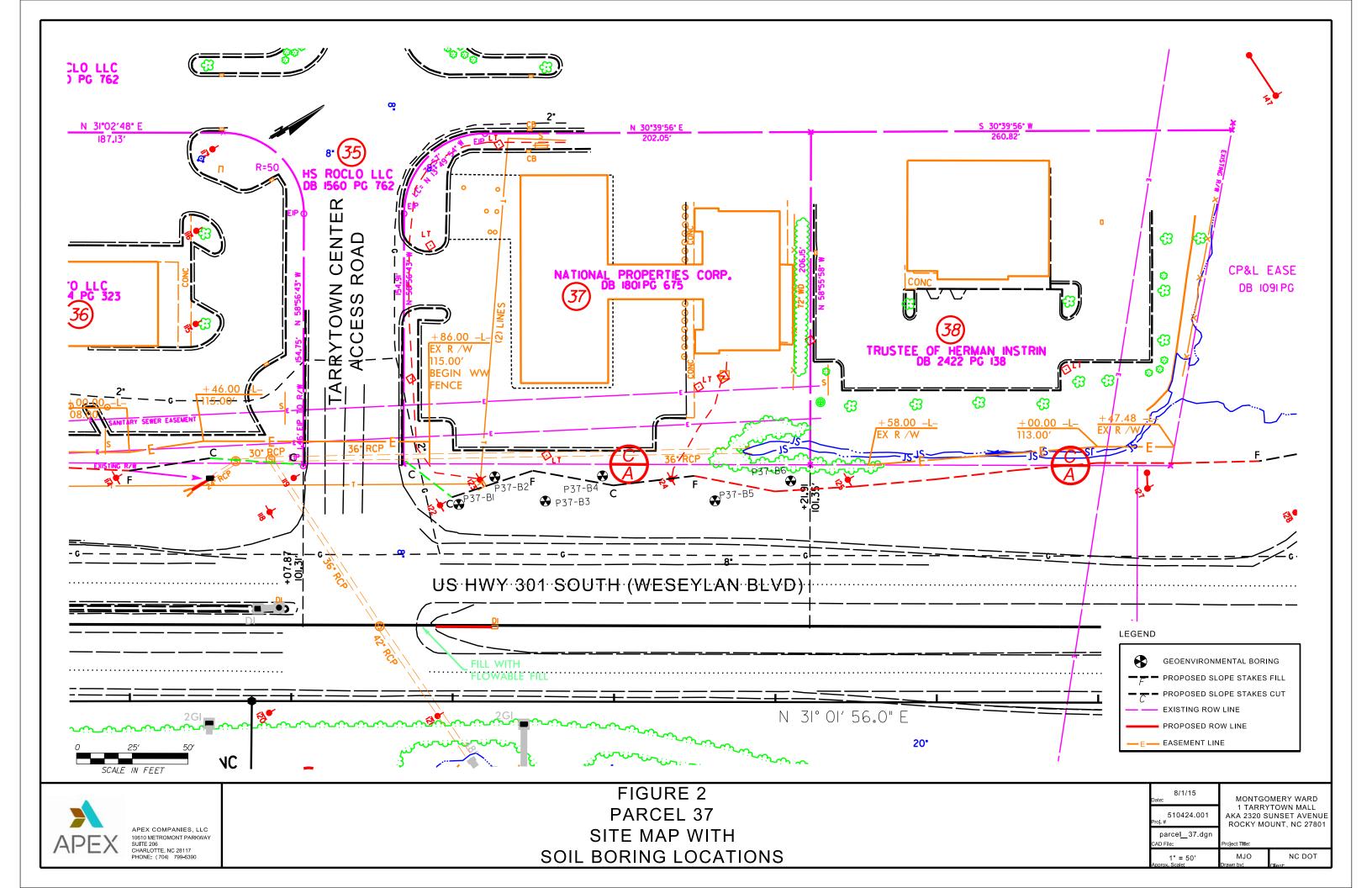
10610 Metromont Parkway, Suite 206 Charlotte, NC Telephone: (704) 799-6390

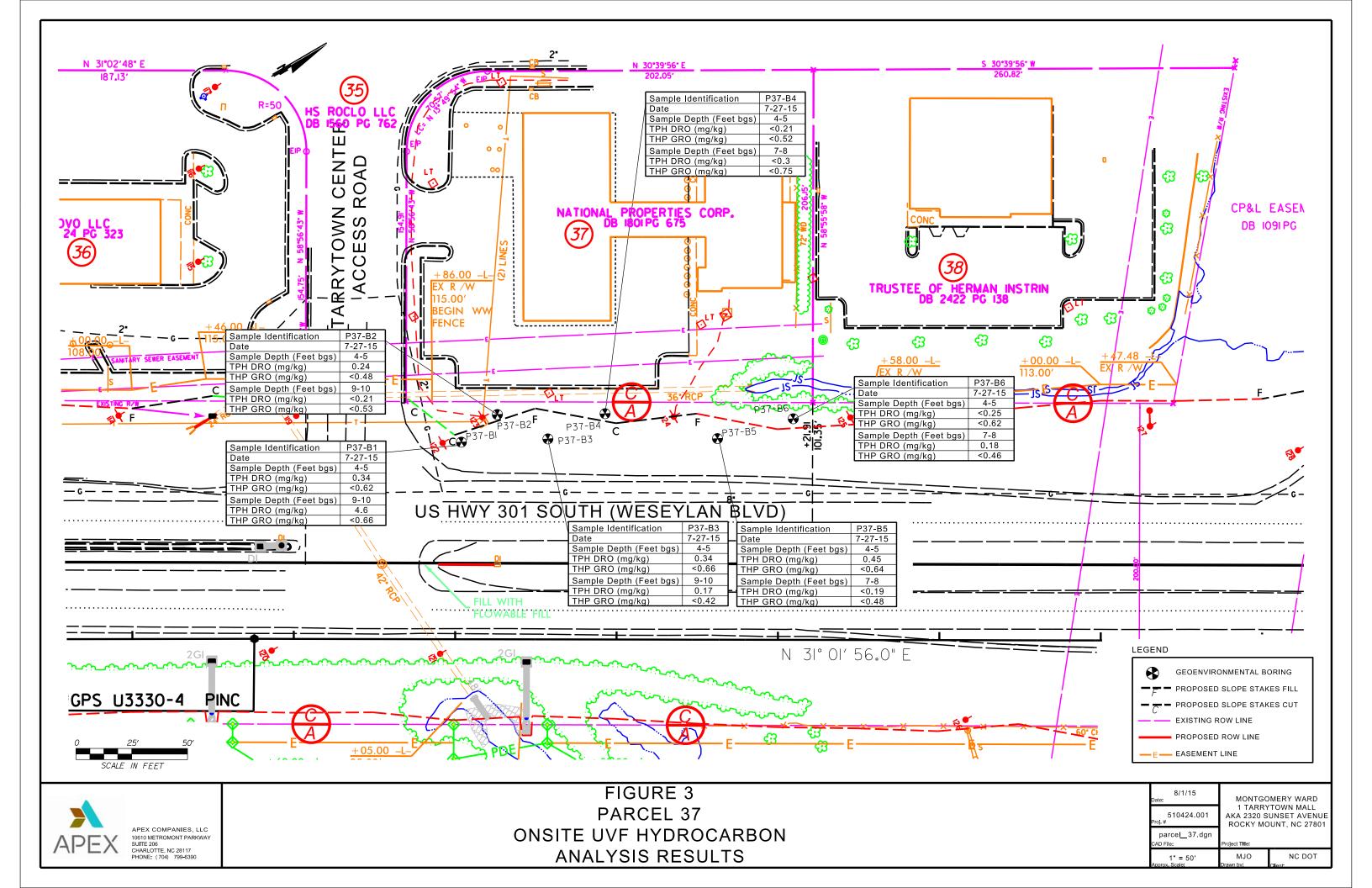
Project: NCDOT – Nash Co.

Apex Job #: 510424-001

Date: August 2015







APPENDIX A PHOTOGRAPH LOG





Photo 1

Viewing Parcel 37 Prior to Drilling Activities.



Photo 2

Viewing a portion of the investigation area. Cones are placed by the predetermined boring locations.





Photo 3

Viewing Parcel 37. Utilities are located in site investigation area.



Photo 4

Viewing more utilities in the investigation area.

APPENDIX B BORING LOGS





Boring/Well No.: P37-B1	Site Name: National Properties Corp (Circle K/Shell Gas)		
Date: 7-27-15	Location: Rocky Mount, Nash Co., NC		
Job No.: 510424-001	Sample Method: Direct Push		
AMEC Rep: Troy L. Holzschuh	Drilling Method: Direct Push		
Drilling Company: Regional Probing Services	Driller Name/Cert #: Larry Opper/3322A		
Remarks:			

Depth (ft BLS)	PID Reading (ppm)	Lab Sample ID	Soil/Lithologic Description
0-1	0.0		Orange, Silt, Moist
1-4	0.0		Tan, Clayey Sandy Silt, Moist
4-7	0.0		Tan, Clayey Silt, Moist
7-10	0.0		Orange/Tan, Marbled, Clayey Silt, Moist
-			Boring terminated at 10 feet
		WELL CONSTRUC	CTION DETAILS (If Applicable)
Well Type/Diame	ter:		Outer Casing Interval:
Total Depth:			Outer Casing Diameter:
Screen Interval:			Bentonite Interval:

WELL CONSTRUCTION DETAILS (If Applicable)				
Well Type/Diameter:			Outer Casing Interval:	
Total Depth:			Outer Casing Diameter:	
Screen Interval:			Bentonite Interval:	
Sand Interval:			Slot Size:	
Grout Interval:			Static Water Level:	



Boring/Well No.: P37-B2			Site Name: National Properties Corp (Circle K/Shell Gas)	
Date: 7-27-15			Location: Rocky Mount, Nash Co., NC	
Job No.: 510424-001 AMEC Rep: Troy L. Holzschuh Drilling Company: Regional Probing Services			Sample Method: Direct Push	
			Drilling Method: Direct Push	
			Driller Name/Cert #: Larry Opper/3322A	
Remarks:	-	_		
Depth (ft BLS)	PID Reading (ppm)	Lab Sample ID	Soil/Lithologic Description	
0-1	0.0		Orange, Silt, Moist	
1-3	0.0			
3-5	0.0		Tan, Clayey Silt, Moist	
5-7	0.0			
7-10	0.0		Tan/Gray, Marbled, Clayey Silt, Moist	
			Boring terminated at 10 feet	
		WELL CONSTRUC	CTION DETAILS (If Applicable)	
Well Type/Diame	ter:		Outer Casing Interval:	
Total Depth:			Outer Casing Diameter:	
Screen Interval:			Bentonite Interval:	
Sand Interval:			Slot Size:	
Grout Interval:			Static Water Level:	



APEX			Boring Log	
Boring/Well No	.: P37-B3		Site Name: National Properties Corp (Circle K/Shell Gas)	
Date: 7-27-15			Location: Rocky Mount, Nash Co., NC	
Job No.: 51042	24-001		Sample Method: Direct Push	
AMEC Rep: Tr	oy L. Holzschuh		Drilling Method: Direct Push	
	ny: Regional Pr		Driller Name/Cert #: Larry Opper/3322A	
Remarks: Depth (ft	PID Reading	I ah Samula ID	Sail/Lithalagia Dagarintian	
BLS)	(ppm)	Lab Sample ID	Soil/Lithologic Description	
0-3	0.0		Tan/Orange, Silt, Moist	
3-5	0.0		- Carry Craingo, One, Moiot	
5-7 0.0			Orange, Clayey Silt, Moist	
7-9 0.0				
9-10	0.0		Orange, Sand, Medium, Wet (Water @ 9 feet bgs)	
			Boring terminated at 10 feet	

WELL CONSTRUCTION DETAILS (If Applicable)

Well Type/Diameter:	Outer Casing Interval:
Total Depth:	Outer Casing Diameter:
Screen Interval:	Bentonite Interval:
Sand Interval:	Slot Size:
Grout Interval:	Static Water Level:



Boring/Well No.: P37-B4			Site Name: National Properties Corp (Circle K/Shell Gas)	
Date: 7-27-15 Job No.: 510424-001			Location: Rocky Mount, Nash Co., NC	
			Sample Method: Direct Push	
	Troy L. Holzschuh		Drilling Method: Direct Push	
	pany: Regional P	robing Services	Driller Name/Cert #: Larry Opper/3322A	
Remarks:				
Depth (1	PID Reading (ppm)	Lab Sample ID	Soil/Lithologic Description	
0-2	0.0		Top Cilt Moiet	
2-4	0.0		Tan, Silt, Moist	
4-7	0.0		Orange, Clayey Silt, Moist	
7-9	0.0			
9-10	0.0		Orange, Sand, Medium, Wet (Water @ 9 feet bgs)	
			Boring terminated at 10 feet	
		WELL CONSTRU	CTION DETAILS (If Applicable)	
Well Type/Diam	neter:		Outer Casing Interval:	
Total Depth:			Outer Casing Diameter:	
Screen Interval	:		Bentonite Interval:	
Sand Interval:			Slot Size:	
Grout Interval:			Static Water Level:	
סוטעו וווופועמו.			Static tvater Level.	



Boring/Well No.: P37-B5			Site Name: National Properties Corp (Circle K/Shell Gas)	
Date: 7-27-15 Job No.: 510424-001			Location: Rocky Mount, Nash Co., NC	
			Sample Method: Direct Push	
AMEC Rep:	Troy L. Holzschuh	1	Drilling Method: Direct Push	
	oany: Regional P	robing Services	Driller Name/Cert #: Larry Opper/3322A	
Remarks:				
Depth (f	PID Reading (ppm)	Lab Sample ID	Soil/Lithologic Description	
0-2	0.0		Ton Cilt Moint	
2-4	0.0		Tan, Silt, Moist	
4-7	0.0		Orange, Clayey Silt, Moist	
7-9	0.0			
9-10	0.0		Orange, Sand, Medium, Wet (Water @ 9 feet bgs)	
			Boring terminated at 10 feet	
		WELL CONSTRU	CTION DETAILS (If Applicable)	
Well Type/Diam	neter:		Outer Casing Interval:	
Total Depth:			Outer Casing Diameter:	
Screen Interval	:		Bentonite Interval:	
Sand Interval:			Slot Size:	
Grout Interval:			Static Water Level:	
olout iliterval.			Totatio vvatei Level.	



Site Name: National Properties Corp (Circle K/Shell Gas) Location: Rocky Mount, Nash Co., NC	
Drilling Method: Direct Push	
Driller Name/Cert #: Larry Opper/3322A	
Soil/Lithologic Description	
Tan, Silt, Moist	
Orange, Clayey Silt, Moist	
Orange, Sand, Medium, Wet (Water @ 9 feet bgs)	
Boring terminated at 10 feet	
TION DETAILS (If Applicable)	
Outer Casing Interval:	
Outer Casing Diameter:	
Bentonite Interval:	
Slot Size:	
Static Water Level:	

APPENDIX C GEOPHYSICAL REPORT



3500 Regency Parkway, Suite 260 – Cary, NC 27518 Office: (919) 297-0085 Fax: (919) 297-0090

> August 26, 2015 TWT # 70668.5002.00

Apex Companies, LLC Attn: Ms. Katie Lippard 10610 Metromont Parkway Suite 206 Charlotte, NC 28269 RE: SUE Geophysical Assessment NCDOT Project U-3330 US 301 Bypass Rocky Mount, NC (Nash County)

Ms. Lippard:

Taylor Wiseman & Taylor (**TWT**) is submitting this Subsurface Utility Engineering (SUE) Geophysical Assessment report to document services performed under Subcontracting Services Agreement number 51-315, dated 7/8/2015, for Apex Job number 510424.001. TWT was subcontracted by Apex Companies, LLC to perform a utility mark-out and underground storage tank (UST) investigation with electromagnetic designating equipment and ground penetrating radar (GPR). These services were performed at six (6) locations that are defined as follows:

- 1) Parcel 20 (Greene) 1921 Stone Rose Avenue/Drive see Figure 1
- 2) Parcel 37 (National) 770 N Wesleyan Blvd see Figure 2
- 3) Parcel 45 (Medlin) 829 Hunter Hill Road see Figure 3
- 4) Parcel 49 (Bishop Partners) 921 N. Wesleyan Blvd see Figure 4
- 5) Parcel 69 (Cliett, Inc.) 1001 N. Wesleyan Blvd see Figure 5
- 6) Parcels 22,23,24 & 25 (Tarrytown) 2320 Sunset Avenue see Figure 6

The limits and findings for each investigation are documented on the Figures attached hereto. As noted on the Figures, TWT utilized a Vivax Pro Loc 2, and Vivax Metrotech 810 for the electromagnetic designation and a Mala X3M GPR with a 250 MHz antenna. There were some areas at the sites where the GPR cart could not be pushed. Steep slopes, ditches and wooded areas presented some of these limitations. Each Figure clearly identifies the areas where GPR could not be performed.

Each Figure shows the underground utility lines that were detected by way of the electromagnetic designating. Each Figure shows any anomalies that were detected with the GPR.

Parcel 20 (refer to Figure 1) is the only parcel where the GPR detected an anomaly. The anomaly was not characteristic of a UST and has been duly noted that way on the Figure.

The conclusions for this geophysical assessment submitted herein are based upon the data obtained from non-invasive testing. As such, even within the surveyed area, the survey cannot be considered 100 percent accurate due to inherent method limitations, survey limitations, site features, and/or unforeseen site-specific conditions. Accordingly, the possibility exists that not all subsurface, manmade features have been located.

Properties of the subsurface materials (e.g., clay content, moisture, etc.) can have a significant impact on the effective depth of penetration of the GPR survey. Accordingly, non-metallic tanks, tanks at depths below about 5 feet, and tanks outside of the survey area may not have been detected using the

geophysical techniques. In addition, due to interference, there may be areas within the proposed survey area where an interpretation of subsurface features was not feasible.

Regardless of the thoroughness of a geophysical study, there is always a possibility that actual conditions may not match the interpretations. The results should be considered accurate only to the degree implied by the methods used and the method's limitations and data coverage. Accordingly, the possibility exists that not all subsurface features at a project site will be located due to either subsurface soil conditions or the occurrence of features outside the lateral limits and below the depth of penetration of the methods used. The location and/or determination (or the lack thereof) of potential USTs is based on our review of provided information and of the geophysical survey. Under no circumstances does TWT assume any responsibility for damages resulting from the presence of subsurface features that may exist but were not identified by our survey.

TWT welcomes the opportunity to assist you with future geophysical survey needs. Should you have any questions regarding this report, please call or email.

Best regards.


Chad T. Howard, PLS

Survey & SUE Division Manager

Taylor Wiseman & Taylor

(919) 215-1472

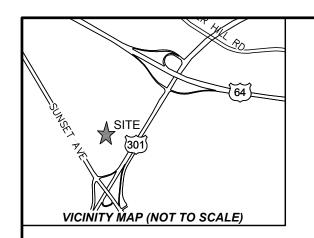
howard@taylorwiseman.com

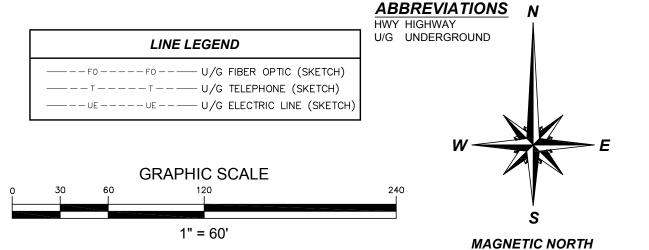




3500 REGENCY PARKWAY SUITE 260, CARY, NC 27518 PHONE (919) 297-0085 FAX (919) 297-0090 NORTH CAROLINA LICENSE NUMBER: F-0362 NCDOT PROJECT U-3330, PARCEL 20 1921 STONE ROSE DRIVE NASH COUNTY - ROCKY MOUNT, NC

INE VISIONS.	SURVEY:	07/13/2013
	SCALE:	1" = 60'
	DRAWN BY:	J.REYNOLDS
	CHECKED BY:	C. HOWARD PLS
	PROJECT:	70668.5002.00
FIGURE #: 1	SHEET:	1/1





IHOP RESTAURANT

GENERAL NOTES

1) THE PURPOSE OF THIS MAP IS TO DISPLAY UNDERGROUND UTILITIES DESIGNATED BY TAYLOR WISEMAN & TAYLOR'S SUBSURFACE UTILITY ENGINEERING DEPARTMENT, UTILIZING VIVAX PRO LOC 2. AND VIVAX METROTECH 810 FOR ELECTROMAGNETIC DESIGNATION, AND A MALA X3M GROUND PENETRATING RADAR WITH A 250 MHz

2) ALL UNDERGROUND UTILITIES SHOWN HEREON WERE LOCATED IN ACCORDANCE WITH QUALITY LEVEL "B" SUBSURFACE UTILITY ENGINEERING STANDARDS. THIS QUALITY LEVEL DOES NOT GUARANTEE THE LOCATION OF ALL UNDERGROUND UTILITIES THAT MAY EXIST WITHIN THE LIMITS OF THIS SURVEY. THIS MAP SHOULD NOT BE RELIED UPON AS A COMPLETE DEPICTION OF ALL UNDERGROUND UTILITY APPURTENANCES THAT MAY EXIST WITHIN THE LIMITS OF THIS SURVEY. NOT ALL UNDERGROUND UTILITY APPURTENANCES CAN BE DETECTED AND TRACED WITH OUR EQUIPMENT. USE OF THIS MAP DOES NOT NEGATE ANY PARTY'S RESPONSIBILITY TO CONTACT "ONE-CALL" PRIOR TO PERFORMING EXCAVATIONS INSIDE THE LIMITS OF THIS

3) THE LOCATION OF THE UTILITIES SHOWN HEREON SHOULD BE CONSIDERED APPROXIMATE. THIS DOCUMENT IS A SKETCH; IT IS NOT A SURVEY; NO FIELD SURVEYING

THE GRID PATTERN OF THE HATCH INDICATES THE APPROXIMATE PATH OF THE GPR

WAS PERFORMED. 4) NO ANOMALIES WERE FOUND BY THE GPR WITHIN THE PROJECT LIMITS. 5) AERIAL IMAGERY REFERENCED FROM NC ONE MAP, DATED 2013. 6) HATCHED AREA REPRESENTS THE AREA WHERE GPR SCANNING WAS PERFORMED. CART, THE CART WAS PUSHED ON A 5' GRID. GPR CART NOT PUSHED IN THIS AREA DUE TO OVER—GROWTH CIRCLE K GAS STATION LIMITS OF UST INVESTIGATION TOWN CENTER CCESS ROAD SMITHFIELD'S CHICKEN 'N BAR-B-Q

> THIS MAP IS NOT A CERTIFIED SURVEY AND HAS NOT BEEN REVIEWED BY A LOCAL GOVERNMENT AGENCY FOR COMPLIANCE WITH ANY APPLICABLE LAND DEVELOPMENT REGULATIONS



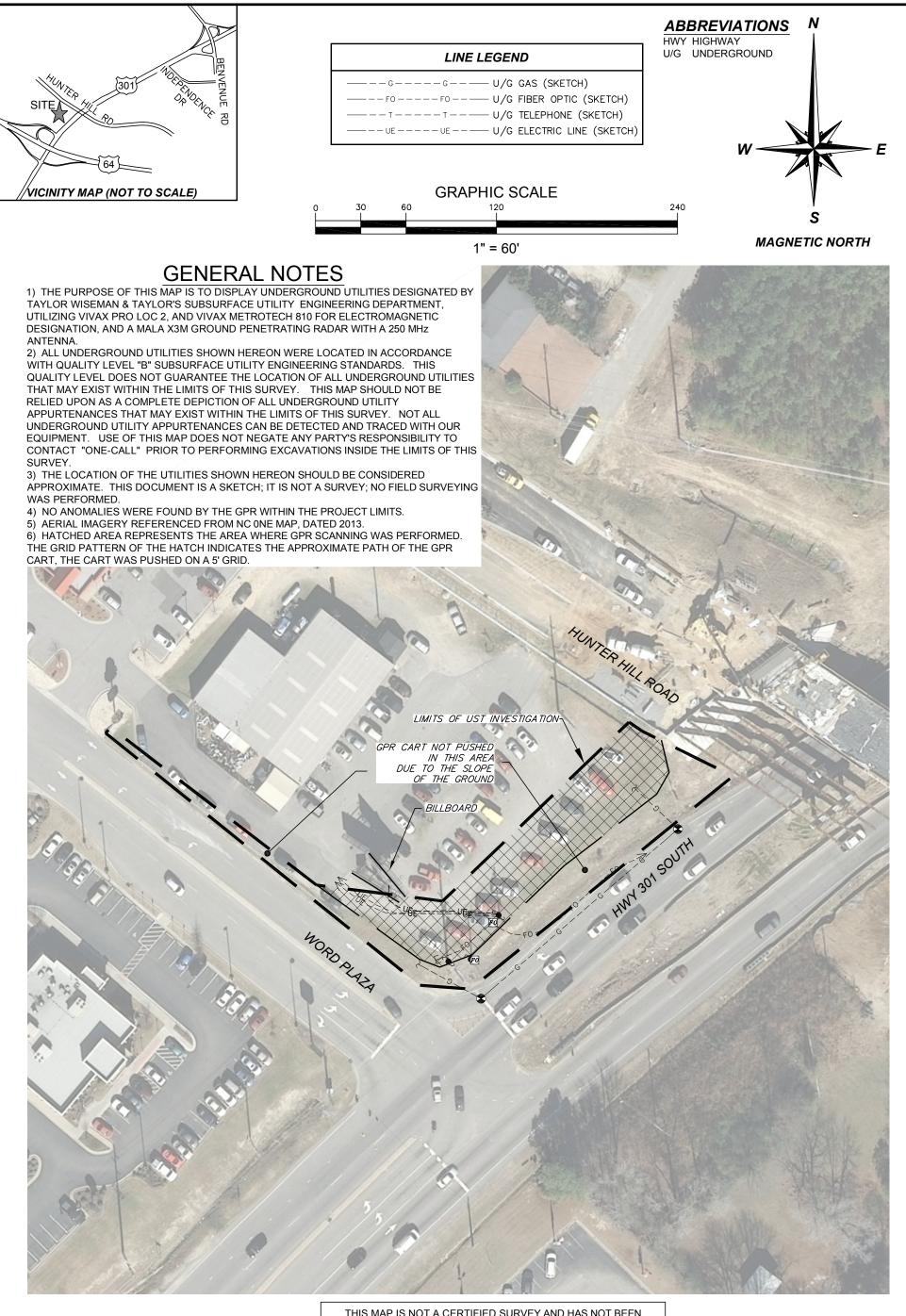
TAYLOR WISEMAN & TAYLOR

ENGINEERS | SURVEYORS | SCIENTISTS SUBSURFACE UTILITY ENGINEERS 3500 REGENCY PARKWAY SUITE 260, CARY, NC 27518 PHONE (919) 297-0085 FAX (919) 297-0090 NORTH CAROLINA LICENSE NUMBER: F-0362

GEOPHYSICAL ASSESSMENT

for APEX COMPANIES LLC. NCDOT PROJECT U-3330, PARCEL 37 770 N. WESLEYAN BLVD NASH COUNTY - ROCKY MOUNT, NC

REVISIONS:	DATE OF SURVEY:	07/13/2015
	SCALE:	1" = 60'
	DRAWN BY:	J.REYNOLDS
	CHECKED BY:	C. HOWARD PLS
	PROJECT:	70668.5002.00
FIGURE #: 2	SHEET:	1/1



THIS MAP IS NOT A CERTIFIED SURVEY AND HAS NOT BEEN REVIEWED BY A LOCAL GOVERNMENT AGENCY FOR COMPLIANCE WITH ANY APPLICABLE LAND DEVELOPMENT REGULATIONS



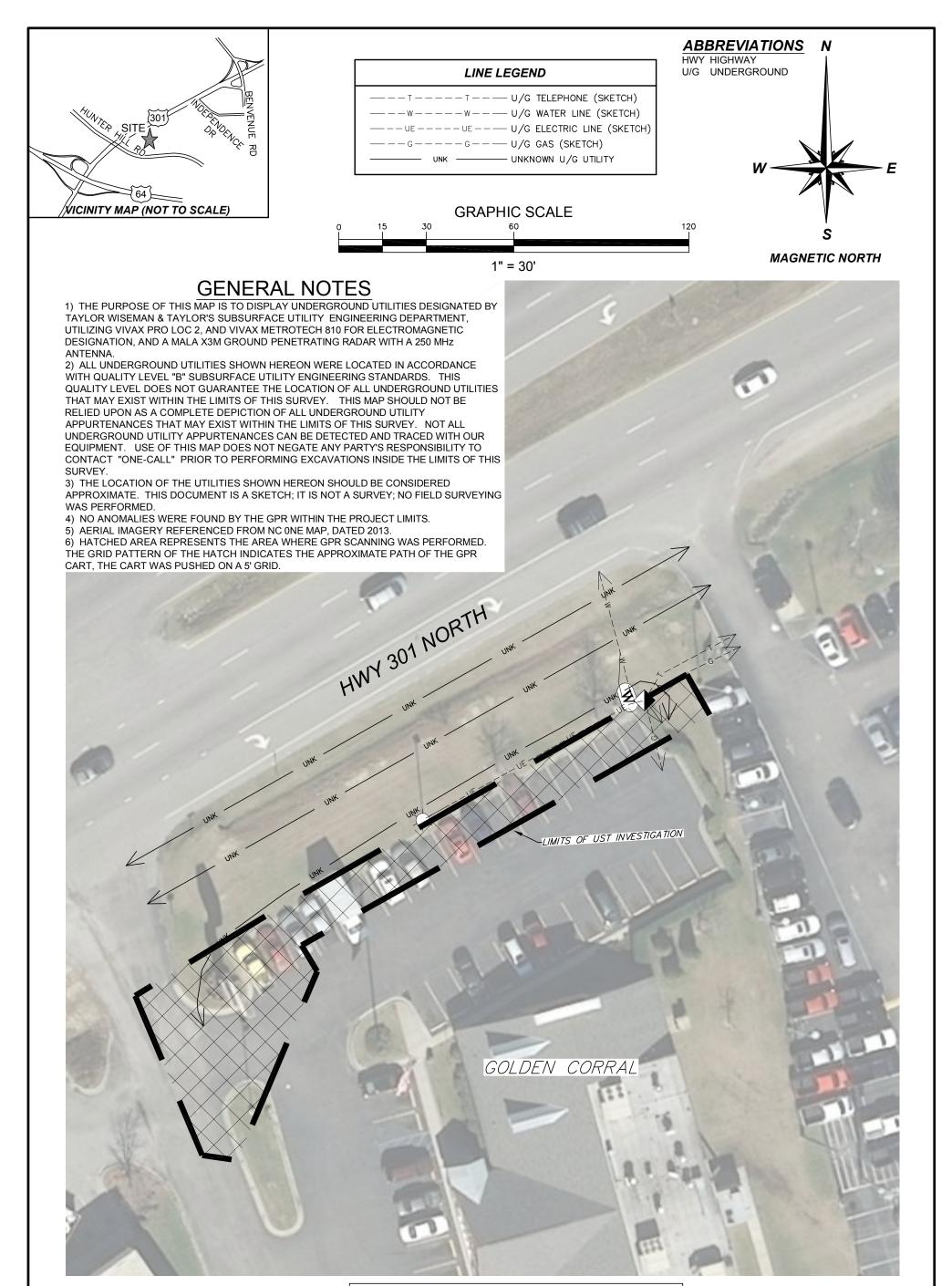
TAYLOR WISEMAN & TAYLOR

ENGINEERS SURVEYORS SCIENTISTS
SUBSURFACE UTILITY ENGINEERS
3500 REGENCY PARKWAY
SUITE 260, CARY, NC 27518
PHONE (919) 297-0085 FAX (919) 297-0090
NORTH CAROLINA LICENSE NUMBER: F-0362

GEOPHYSICAL ASSESMENT

for APEX COMPANIES LLC.
NCDOT PROJECT U-3330, PARCEL 45
829 HUNTER HILL ROAD
NASH COUNTY - ROCKY MOUNT, NC

REVISIONS:	DATE OF SURVEY:	07/13/2015
	SCALE:	1" = 60'
	DRAWN BY:	J.REYNOLDS
	CHECKED BY:	C. HOWARD PLS
	PROJECT:	70668.5002.00
FIGURE #: 3	SHEET:	1/1



THIS MAP IS NOT A CERTIFIED SURVEY AND HAS NOT BEEN REVIEWED BY A LOCAL GOVERNMENT AGENCY FOR COMPLIANCE WITH ANY APPLICABLE LAND DEVELOPMENT REGULATIONS



TAYLOR WISEMAN & TAYLOR

ENGINEERS SURVEYORS SCIENTISTS
SUBSURFACE UTILITY ENGINEERS
3500 REGENCY PARKWAY
SUITE 260, CARY, NC 27518
PHONE (919) 297-0085 FAX (919) 297-0090
NORTH CAROLINA LICENSE NUMBER: F-0362

GEOPHYSICAL ASSESMENT

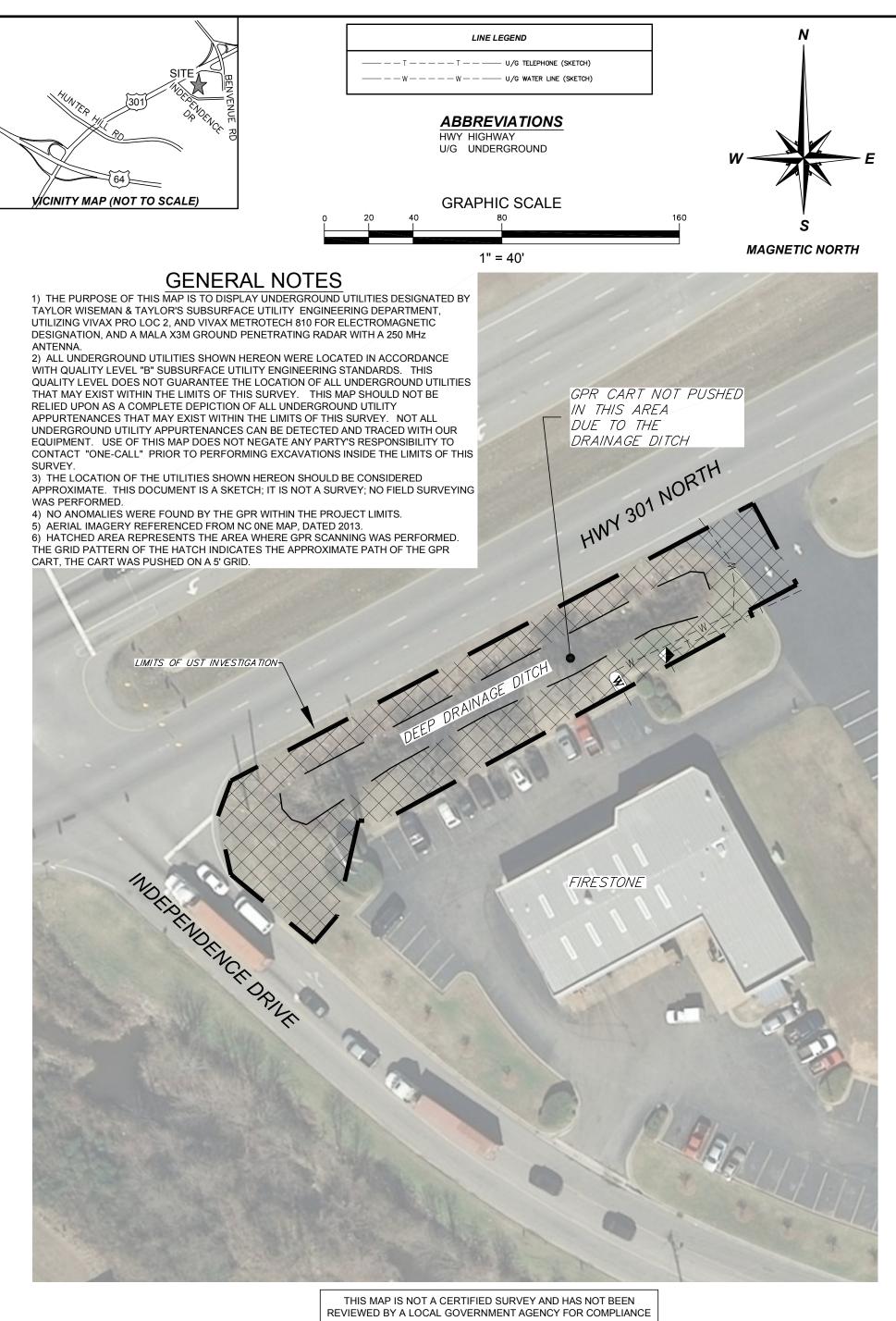
for APEX COMPANIES LLC.

NCDOT PROJECT U-3330, PARCEL 49

921 N. WESLEYAN BLVD

NASH COUNTY - ROCKY MOUNT, NC

REVISIONS:	DATE OF SURVEY:	07/13/2015
	SCALE:	1" = 30'
	DRAWN BY:	J.REYNOLDS
	CHECKED BY:	C. HOWARD PLS
	PROJECT:	70668.5002.00
FIGURE #: 4	SHEET:	1/1



WITH ANY APPLICABLE LAND DEVELOPMENT REGULATIONS



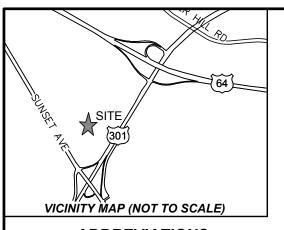
TAYLOR WISEMAN & TAYLOR

ENGINEERS | SURVEYORS | SCIENTISTS SUBSURFACE UTILITY ENGINEERS 3500 REGENCY PARKWAY SUITE 260, CARY, NC 27518 PHONE (919) 297-0085 FAX (919) 297-0090 NORTH CAROLINA LICENSE NUMBER: F-0362

GEOPHYSICAL ASSESMENT

for APEX COMPANIES LLC. NCDOT PROJECT U-3330, PARCEL 69 1001 N. WESLEYAN BLVD NASH COUNTY - ROCKY MOUNT, NC

REVISIONS:	DATE OF SURVEY:	07/13/2015
	SCALE:	1" = 40'
	DRAWN BY:	J.REYNOLDS
	CHECKED BY:	C. HOWARD PLS
	PROJECT:	70668.5002.00
FIGURE #: 5	SHEET:	1/1



LINE LEGEND T--- U/G TELEPHONE w--- U/G WATER LINE FO -- U/G FIBER OPTIC LINE) -G------ U/G GAS — UNKNOWN U/G UTILITY




ABBREVIATIONS

HWY HIGHWAY U/G UNDERGROUND



MAGNETIC NORTH



THIS MAP IS NOT A CERTIFIED SURVEY AND HAS NOT BEEN REVIEWED BY A LOCAL GOVERNMENT AGENCY FOR COMPLIANCE WITH ANY APPLICABLE LAND DEVELOPMENT REGULATIONS

APPURTENANCES THAT MAY EXIST WITHIN THE LIMITS OF THIS SURVEY. NOT ALL UNDERGROUND UTILITY APPURTENANCES CAN BE DETECTED AND TRACED WITH OUR

CONTACT "ONE-CALL" PRIOR TO PERFORMING EXCAVATIONS INSIDE THE LIMITS OF THIS SURVEY. 3) THE LOCATION OF THE UTILITIES SHOWN HEREON SHOULD BE CONSIDERED APPROXIMATE. THIS DOCUMENT IS A SKETCH; IT IS NOT A SURVEY; NO FIELD SURVEYING WAS PERFORMED.

4) NO ANOMALIES WERE FOUND BY THE GPR WITHIN THE PROJECT LIMITS.

5) AERIAL IMAGERY REFERENCED FROM NC ONE MAP, DATED 2013.

6) HATCHED AREA REPRESENTS THE AREA WHERE GPR SCANNING WAS PERFORMED. THE GRID PATTERN OF THE HATCH INDICATES THE APPROXIMATE PATH OF THE GPR CART, THE CART WAS PUSHED ON A 5' GRID.



TAYLOR WISEMAN & TAYLOR

ENGINEERS | SURVEYORS | SCIENTISTS SUBSURFACE UTILITY ENGINEERS 3500 REGENCY PARKWAY SUITE 260, CARY, NC 27518 PHONE (919) 297-0085 FAX (919) 297-0090 NORTH CAROLINA LICENSE NUMBER: F-0362

GEOPHYSICAL ASSESMENT

for APEX COMPANIES LLC. NCDOT PROJECT U-3330, PARCELS 22-25 2320 SUNSET AVENUE NASH COUNTY - ROCKY MOUNT, NC

FIGURE #: 6	PROJECT:	70668.5002.00
	CHECKED BY:	C. HOWARD PLS
	DRAWN BY:	J.REYNOLDS
	SCALE:	1" = 100'
REVISIONS:	DATE OF SURVEY:	07/13/2015

APPENDIX D HYDROCARBON ANALYSIS RESULTS







Hydrocarbon Analysis Results

Client:NCDOTSamples takenMonday, July 27, 2015Address:770 N WesleyanSamples extractedMonday, July 27, 2015

Samples analysed Monday, July 27, 2015

Contact: Gordon Box Operator Troy L. Holzschuh

Project: U-3330

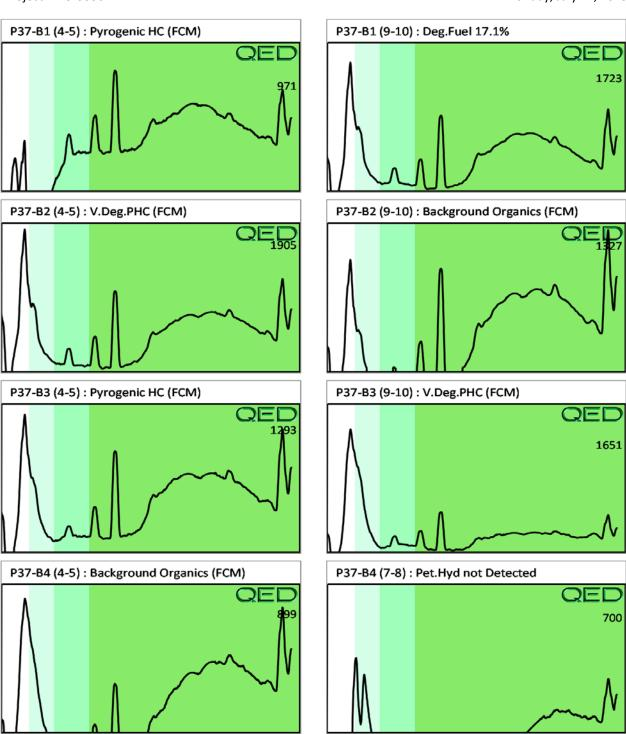
Matrix	Sample ID	Dilution used	BTEX (C6 - C9)	GRO (C5 - C10)	DRO (C10 - C35)	TPH (C5 - C35)	Total Aromatics (C10-C35)	16 EPA PAHs	ВаР	Ratios			HC Fingerprint Match	
										% light	% mid	% heavy		
S	P37-B1 (4-5)	24.8	<1.2	<0.62	0.34	0.34	0.34	0.03	<0.012	0	48	52	Pyrogenic HC (FCM)	
S	P37-B1 (9-10)	26.3	<1.3	<0.66	4.6	4.6	<0.28	< 0.03	<0.013	0	48.1	51.9	Deg.Fuel 17.1%	
S	P37-B2 (4-5)	19.3	< 0.96	<0.48	0.24	0.24	0.24	<0.02	<0.01	0	35.8	64.2	V.Deg.PHC (FCM)	
S	P37-B2 (9-10)	21.3	<1.1	<0.53	<0.21	< 0.53	<0.11	< 0.02	<0.011	0	0	100	Background Organics (FCM)	
s	P37-B3 (4-5)	26.5	<1.3	<0.66	0.34	0.34	0.34	< 0.03	<0.013	0	38.1	61.9	Pyrogenic HC (FCM)	
S	P37-B3 (9-10)	16.8	<0.84	< 0.42	0.17	0.17	<0.11	< 0.02	<0.008	0	23.9	76.1	V.Deg.PHC (FCM)	
S	P37-B4 (4-5)	20.6	<1	<0.52	<0.21	<0.52	<0.1	< 0.02	<0.01	0	0	100	Background Organics (FCM)	
S	P37-B4 (7-8)	29.9	<1.5	<0.75	<0.3	<0.75	<0.15	< 0.03	<0.015	0	0	0	Pet.Hyd not Detected	
	Initial Ca	librator (QC check	OK					Final F0	CM QC	Check	OK		91.0%

Results generated by a QED HC-1 analyser. Concentration values in mg/kg for soil samples and mg/L for water samples. Soil values are not corrected for moisture or stone content

Fingerprints provide a tentative hydrocarbon identification. The abbreviations are:- FCM = Results calculated using Fundamental Calibration Mode: % = confidence for sample fingerprint match to library

(SBS) or (LBS) = Site Specific or Library Background Subtraction applied to result: (PFM) = Poor Fingerprint Match: (T) = Turbid: (P) = Particulate present

Project: U-3330 Monday, July 27, 2015







Hydrocarbon Analysis Results

Client:NCDOTSamples takenMonday, July 27, 2015Address:770 N Wesleyan BlvdSamples extractedMonday, July 27, 2015

Samples analysed Monday, July 27, 2015

Contact: Gordon Box Operator Troy L. Holzscvhuh

Project: U-3330

Matrix	Sample ID	Dilution used	BTEX (C6 - C9)	GRO (C5 - C10)	DRO (C10 - C35)	TPH (C5 - C35)	Total Aromatics (C10-C35)	16 EPA PAHs	ВаР	Ratios			HC Fingerprint Match
										% light	% mid	% heavy	
S	P37-B5 (4-5)	25.7	<1.3	<0.64	0.45	0.45	0.45	0.07	0.012	0	86	14	Pyrogenic HC (FCM)
S	P37-B5 (7-8)	19.3	<0.96	<0.48	<0.19	<0.48	<0.1	< 0.02	<0.01	0	0	0	Pet.Hyd not Detected
S	P37-B6 (4-5)	24.8	<0.62	<0.62	<0.25	< 0.62	<0.12	< 0.02	0.005	0	66.9	33.1	V.Deg.PHC (FCM)
S	P37-B6 (7-8)	18.4	<0.92	<0.46	0.18	0.18	<0.19	0.03	0.01	0	82.8	17.2	V.Deg.PHC (FCM)
	Initial Ca	alibrator (QC check	OK					Final FO	см ос	Check	OK	102.5%

Results generated by a QED HC-1 analyser. Concentration values in mg/kg for soil samples and mg/L for water samples. Soil values are not corrected for moisture or stone content

Fingerprints provide a tentative hydrocarbon identification. The abbreviations are:- FCM = Results calculated using Fundamental Calibration Mode: % = confidence for sample fingerprint match to library

(SBS) or (LBS) = Site Specific or Library Background Subtraction applied to result: (PFM) = Poor Fingerprint Match: (T) = Turbid: (P) = Particulate present

Project: U-3330 Monday, July 27, 2015

