# ROADWAY STANDARD DRAWINGS

THE FOLLOWING ROADWAY STANDARDS AS SHOWN IN "ROADWAY STANDARD DRAWINGS" -PROJECT SERVICES UNIT - N.C. DEPARTMENT OF TRANSPORTATION - RALEIGH, N.C., DATED JANAUARY 2012 ARE APPLICABLE TO THIS PROJECT AND BY REFERENCE HEREBY ARE CONSIDERED A PART OF THESE PLANS:

## STD. NO.

## TITLE

1101.03	TEMPORARY ROAD CLOSURES
1101.05	WORK ZONE VEHICLE ACCESSES
1101.11	TRAFFIC CONTROL DESIGN TABLES
1110.01	STATIONARY WORK ZONE SIGNS
1130.01	DRUMS
1145.01	BARRICADES

# **LEGEND**

#### GENERAL

DIRECTION OF TRAFFIC FLOW



----- EXIST. PVMT.

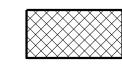
NORTH ARROW

———— PROPOSED PVMT.

TEMP. SHORING (LOCATION PURPOSES ONLY)



WORK AREA



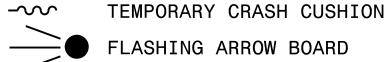
REMOVAL

# TRAFFIC CONTROL DEVICES

BARRICADE (TYPE III)

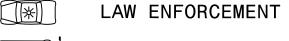


DRUM SKINNY DRUM O TUBULAR MARKER



FLASHING ARROW BOARD







TRUCK MOUNTED ATTENUATOR (TMA)

CHANGEABLE MESSAGE SIGN

#### TEMPORARY SIGNING

PORTABLE SIGN

- STATIONARY SIGN

STATIONARY OR PORTABLE SIGN

# SIGNALS







# PAVEMENT MARKINGS

——EXISTING LINES

——TEMPORARY LINES

## PAVEMENT MARKERS

CRYSTAL/CRYSTAL


CRYSTAL/RED

◆ YELLOW/YELLOW

## PAVEMENT MARKING SYMBOLS

PAVEMENT MARKING SYMBOLS







ROADWAY STANDARD DRAWINGS & LEGEND