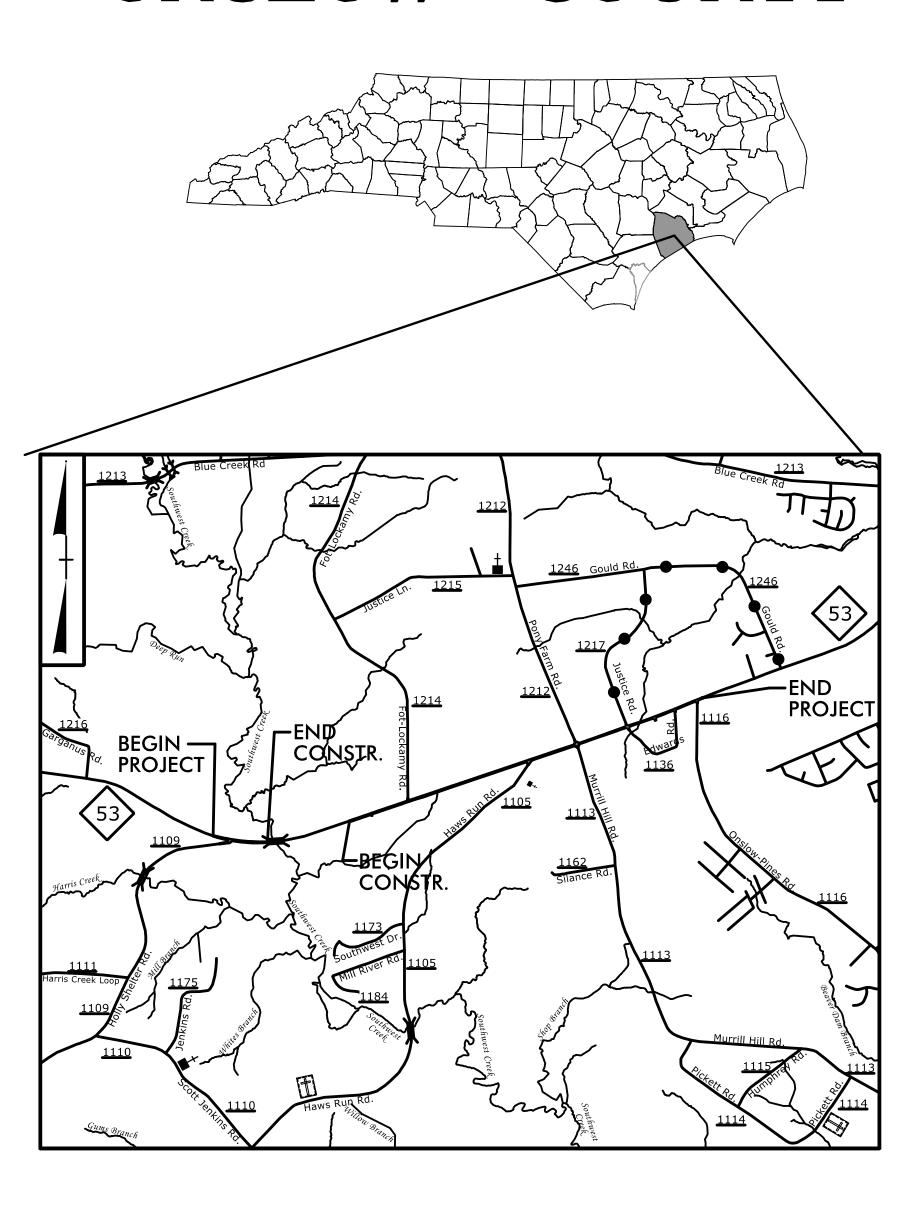
This electronic collection of documents is provided for the convenience of the user and is Not a Certified Document –

The documents contained herein were originally issued and sealed by the individuals whose names and license numbers appear on each page, on the dates appearing with their signature on that page.

This file or an individual page shall not be considered a certified document.


TRANSPORTATION MANAGEMENT PLAN

ONSLOW COUNTY



LOCATION: IMPROVEMENTS ALONG NC 53 FROM WEST OF SR 1109 (HOLLY SHELTER RD.) TO WEST OF BRIDGE OVER SOUTHWEST CREEK AND WEST OF SR 1214 (FOY-LOCKAMY RD) TO EAST OF SR 1116 (ONSLOW PINES RD.)

TYPE OF WORK: GRADING, PAVING, DRAINAGE & CULVERT



N.C.D.O.T. WORK ZONE TRAFFIC CONTROL

1561 MAIL SERVICE CENTER (MSC) RALEIGH, NC 27699-1561

750 N. GREENFIELD PARKWAY, GARNER, NC 27529 (DELIVERY)

PHONE: (919) 773-2800 FAX: (919) 771-2745

J. S. BOURNE, P.E. STATE TRAFFIC MANAGEMENT ENGINEER

J. S. KITE, P.E. _ EASTERN TRAFFIC CONTROL PROJECT ENGINEER

D. PARKER TRAFFIC CONTROL PROJECT DESIGN ENGINEER



INDEX OF SHEETS

SHEET NO.	TITLE
<u> </u>	<u> </u>
TMP - 1	TITLE SHEET, VICINITY MAP AND INDEX OF SHEETS
TMP-1A	LIST OF APPLICABLE ROADWAY STANDARD DRAWINGS, LEGEND, AND TEMPORARY PAVEMENT MARKING
TMP-1B	TRANSPORTATION OPERATIONS PLAN: GENERAL NOTES
TMP-2	-L- DETOUR DETAIL - FROM -Y1- TO -Y3-
TMP-2A	-Y2- DETOUR DETAIL
TMP-2B	-L- DETOUR DETAIL - FROM -Y6- TO GOULD RD
TMP-2C	SIGN DESIGN
TMP-3	PHASING & LOCAL NOTES
TMP - 4	AREA 1, PHASE I DETAILS
TMP-5	AREA 1, PHASE II DETAILS
TMP-6 THRU TMP-11	AREA 2, PHASE I DETAILS

HNTB NORTH CAROLINA, P.C.
343 E. Six Forks Road, Suite 200
Raleigh, North Carolina 27609
NC License No: C-1554

R. B. EARLY, PE TRAFFIC CONTROL PROJECT ENGINEER R. B. EARLY, PE TRAFFIC CONTROL PROJECT DESIGN ENGINEER J. A. PHILLIPS _ TRAFFIC CONTROL DESIGN ENGINEER

DOCUMENT NOT CONSIDERED FINAL UNLESS ALL SIGNATURES COMPLETED APPROVED: Rhonda B. Early 7/25/-240/AF6AC6BF48A... DATE:_

SEAL



SHEET NO. PROJ. REFERENCE NO. R-5023B TMP-1A

ROADWAY STANDARD DRAWINGS

THE FOLLOWING ROADWAY STANDARDS AS SHOWN IN "ROADWAY STANDARD DRAWINGS" -PROJECT SERVICES UNIT - N.C. DEPARTMENT OF TRANSPORTATION - RALEIGH, N.C., DATED JANAUARY 2012 ARE APPLICABLE TO THIS PROJECT AND BY REFERENCE HEREBY ARE CONSIDERED A PART OF THESE PLANS:

STD.	NO.			TITLE	<u>E</u>	
1101	0.1	WODL	70NF	ADVANCE	V	

1101.01	WORK ZONE ADVANCE WARNING SIGNS
1101.02	TEMPORARY LANE CLOSURES
1101.03	TEMPORARY ROAD CLOSURES
1101.04	TEMPORARY SHOULDER CLOSURES
1101.05	WORK ZONE VEHICLE ACCESSES
1101.11	TRAFFIC CONTROL DESIGN TABLES
1110.01	STATIONARY WORK ZONE SIGNS
1110.02	PORTABLE WORK ZONE SIGNS
1130.01	DRUM
1135.01	CONES
1145.01	BARRICADES
1150.01	FLAGGING DEVICES
1180.01	SKINNY-DRUM
1205.01	PAVEMENT MARKINGS - LINE TYPES AND OFFSETS
1205.02	PAVEMENT MARKINGS - TWO-LANE AND MULTI-LANE ROADWAYS
1205.04	PAVEMENT MARKINGS - INTERSECTIONS
1205.05	PAVEMENT MARKINGS - TURN LANES
1205.08	PAVEMENT MARKINGS - SYMBOLS AND WORD MESSAGES
1205.09	PAVEMENT MARKINGS - PAINTED ISLANDS
1205.10	PAVEMENT MARKINGS - SCHOOL AREAS
1250.01	RAISED PAVEMENT MARKERS - INSTALLATION SPACING
1251.01	RAISED PAVEMENT MARKERS - PERMANENT AND TEMPORARY
1261.01	GUARDRAIL AND BARRIER DELINEATORS - INSTALLATION SPACING
1261.02	GUARDRAIL AND BARRIER DELINEATORS - TYPES AND MOUNTING
1262.01	GUARDRAIL END DELINEATION

LEGEND

GENERAL

DIRECTION OF TRAFFIC FLOW

DIRECTION OF PEDESTRIAN TRAFFIC FLOW


----- EXIST. PVMT.

NORTH ARROW

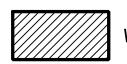
PROPOSED PVMT.

TEMP. SHORING (LOCATION PURPOSES ONLY)

WORK AREA



REMOVAL



WEDGE / WIDEN

SIGNALS







PAVEMENT MARKINGS

——EXISTING LINES ——TEMPORARY LINES

TRAFFIC CONTROL DEVICES

BARRICADE (TYPE III)

DRUM SKINNY DRUM O TUBULAR MARKER

TEMPORARY CRASH CUSHION

FLASHING ARROW BOARD

FLAGGER

LAW ENFORCEMENT

TRUCK MOUNTED ATTENUATOR (TMA)

CHANGEABLE MESSAGE SIGN

TEMPORARY SIGNING

PORTABLE SIGN

STATIONARY SIGN

STATIONARY OR PORTABLE SIGN

PAVEMENT MARKERS

CRYSTAL/CRYSTAL

CRYSTAL/RED

YELLOW/YELLOW

PAVEMENT MARKING SYMBOLS

PAVEMENT MARKING SYMBOLS

TEMPORARY PAVEMENT MARKING

SYMBOL DESCRIPTION

PAY ITEM

PAINT (4'')

2'/6' WHITE MINISKIP

WHITE EDGELINE

PAVEMENT MARKING LINES

3FT - 9FT/SP WHITE MINISKIP

WHITE LANE LINE 10' YELLOW SKIP

YELLOW SINGLE CENTER

DOUBLE YELLOW CENTERLINE

YELLOW DIAGONAL

PAINT (12")

PAINT (24") WHITE STOP BAR

HNTB NORTH CAROLINA, P.C. 343 E. Six Forks Road, Suite 200 Raleigh, North Carolina 27609 NC License No: C-1554

WHITE CROSSWALK LINE

PAVEMENT MARKERS

P2

TEMPORARY RAISED

YELLOW & YELLOW CRYSTAL & RED

LEFT TURN ARROW STRAIGHT ARROW

PAVEMENT MARKING SYMBOLS

SYMBOL DESCRIPTION

STRAIGHT/RIGHT ARROW

PAVEMENT CHARACTERS

ALPHANUMERIC CHARACTERS

PAY ITEM

DOCUMENT NOT CONSIDERED FINAL UNLESS ALL SIGNATURES COMPLETED Rhonda B. Ea F34CAF5AC6BF48A.. DATE: 10/18/2016 SEAL 023521



TRANSPORTATION MANAGEMENT PLAN

ROADWAY STANDARD DRAWINGS & LEGENDS

...\TMP\R5023BC_tc_TMP_01A.dgn

PAINT

PAINT

OJ. REFERENCE NO.	SHEET NO.
R-5023B	TMP-1B

GENERAL NOTES

CHANGES MAY BE REQUIRED WHEN PHYSICAL DIMENSIONS IN THE DETAIL DRAWINGS, STANDARD DETAILS AND ROADWAY DETAILS ARE NOT ATTAINABLE TO MEET FIELD CONDITIONS, OR RESULT IN DUPLICATE, OR UNDESIRED OVERLAPPING OF DEVICES. MODIFICATION MAY INCLUDE: MOVING, SUPPLEMENTING, COVERING OR REMOVAL OF DEVICES, AS DIRECTED BY THE ENGINEER.

THE FOLLOWING GENERAL NOTES APPLY AT ALL TIMES FOR THE DURATION OF THE CONSTRUCTION PROJECT, EXCEPT WHEN OTHERWISE NOTED IN THE PLAN, OR DIRECTED BY THE ENGINEER.

TIME RESTRICTIONS

A) DO NOT CLOSE OR NARROW TRAVEL LANES AS FOLLOWS:

ROAD NAME

DAY AND TIME RESTRICTIONS

NC 53 (BURGAW HIGHWAY)

MONDAY THRU FRIDAY 6:00 AM - 8:30 AM &

4:00 PM - 6:00 PM

B) DO NOT CLOSE OR NARROW TRAVEL LANES DURING HOLIDAYS AND SPECIAL EVENTS AS FOLLOWS:

ROAD NAME

NC 53 (BURGAW HIGHWAY)

HOLIDAY

- 1. FOR ANY UNEXPECTED OCCURRENCE THAT CREATES UNUSUALLY HIGH TRAFFIC VOLUMES, AS DIRECTED BY THE ENGINEER.
- 2. FOR NEW YEAR'S, BETWEEN THE HOURS OF 6:00 A.M. DECEMBER 31ST TO 6:00 P.M. JANUARY 2ND. IF NEW YEAR'S DAY IS ON A FRIDAY, SATURDAY, SUNDAY OR MONDAY THEN UNTIL 6:00 P.M. THE FOLLOWING TUESDAY.
- 3. FOR EASTER, BETWEEN THE HOURS OF 6:00 A.M. THURSDAY AND 6:00 P.M. MONDAY.
- 4. FOR MEMORIAL DAY, BETWEEN THE HOURS OF 6:00 A.M. FRIDAY TO 6:00 P.M. TUESDAY.
- 5. FOR INDEPENDENCE DAY, BETWEEN THE HOURS OF 6:00 A.M. THE DAY BEFORE INDEPENDENCE DAY AND 6:00 P.M. THE DAY AFTER INDEPENDENCE DAY.

IF INDEPENDENCE DAY IS ON A FRIDAY, SATURDAY, SUNDAY OR MONDAY THEN BETWEEN THE HOURS OF 6:00 A.M. THE THURSDAY BEFORE INDEPENDENCE DAY AND 6:00 P.M. THE TUESDAY AFTER INDEPENDENCE DAY.

- 6. FOR LABOR DAY, BETWEEN THE HOURS OF 6:00 A.M. FRIDAY TO 6:00 P.M. TUESDAY.
- 7. FOR THANKSGIVING DAY, BETWEEN THE HOURS OF 6:00 A.M. TUESDAY TO 6:00 P.M. MONDAY.
- 8. FOR CHRISTMAS, BETWEEN THE HOURS OF 6:00 A.M. THE FRIDAY BEFORE THE WEEK OF CHRISTMAS DAY AND 6:00 P.M. THE FOLLOWING TUESDAY AFTER THE WEEK OF CHRISTMAS.
- C) DO NOT STOP TRAFFIC AS FOLLOWS:

ROAD NAME

DAY AND TIME RESTRICTIONS

DURATION AND OPERATION

NC 53 (BURGAW HWY)

MONDAY-FRIDAY 6:00 AM - 8:30 AM & 4:00 PM - 6:00 PM 15 MINUTE INCREMENTS FOR TRAFFIC SHIFTS

LANE AND SHOULDER CLOSURE REQUIREMENTS

- D) REMOVE LANE CLOSURE DEVICES FROM THE LANE WHEN WORK IS NOT BEING PERFORMED BEHIND THE LANE CLOSURE OR WHEN A LANE CLOSURE IS NO LONGER NEEDED. OR AS DIRECTED BY THE ENGINEER.
- E) WHEN PERSONNEL AND/OR EQUIPMENT ARE WORKING WITHIN 15 FT OF AN OPEN TRAVEL LANE, CLOSE THE NEAREST OPEN SHOULDER USING ROADWAY STANDARD DRAWING NO. 1101.04 UNLESS THE WORK AREA IS PROTECTED BY BARRIER OR GUARDRAIL OR A LANE CLOSURE IS INSTALLED.
- F) WHEN PERSONNEL AND/OR EQUIPMENT ARE WORKING ON THE SHOULDER ADJACENT TO AN UNDIVIDED FACILITY AND WITHIN 5 FT OF AN OPEN TRAVEL LANE, CLOSE THE NEAREST OPEN TRAVEL LANE USING ROADWAY STANDARD DRAWING NO. 1101.02 UNLESS THE WORK AREA IS PROTECTED BY BARRIER OR GUARDRAIL.
- G) WHEN PERSONNEL AND/OR EQUIPMENT ARE WORKING WITHIN A LANE OF TRAVEL OF AN UNDIVIDED OR DIVIDED FACILITY, CLOSE THE LANE ACCORDING TO THE TRAFFIC CONTROL PLANS, ROADWAY STANDARD DRAWINGS OR AS DIRECTED BY THE ENGINEER. CONDUCT THE WORK SO THAT ALL PERSONNEL AND/OR EQUIPMENT REMAIN WITHIN THE CLOSED TRAVEL LANE.
- H) DO NOT WORK SIMULTANEOUSLY WITHIN 15 FT ON BOTH SIDES OF AN OPEN TRAVELWAY, RAMP OR LOOP WITHIN THE SAME LOCATION UNLESS PROTECTED WITH GUARDRAIL OR BARRIER.
- I) DO NOT INSTALL MORE THAN ONE LANE CLOSURE, IN ANY ONE DIRECTION, ON -L- (NC 53).

PAVEMENT EDGE DROP OFF REQUIREMENTS

J) BACKFILL AT A 6:1 SLOPE UP TO THE EDGE AND ELEVATION OF EXISTING PAVEMENT IN AREAS ADJACENT TO AN OPENED TRAVEL LANE THAT HAS AN EDGE OF PAVEMENT DROP-OFF AS FOLLOWS:

BACKFILL DROP-OFFS THAT EXCEED 2 INCHES ON ROADWAYS WITH POSTED SPEED LIMITS OF 45 MPH OR GREATER.

BACKFILL DROP-OFFS THAT EXCEED 3 INCHES ON ROADWAYS WITH POSTED SPEED LIMITS LESS THAN 45 MPH.

BACKFILL WITH SUITABLE COMPACTED MATERIAL, AS APPROVED BY THE ENGINEER. AT NO EXPENSE TO THE DEPARTMENT.

K) DO NOT EXCEED A DIFFERENCE OF 2 INCHES IN ELEVATION BETWEEN OPEN LANES OF TRAFFIC FOR NOMINAL LIFTS OF 1.5 INCHES. INSTALL ADVANCE WARNING "UNEVEN LANES" SIGNS (W8-11) 350 FT IN ADVANCE AND A MINIMUM OF EVERY HALF MILE THOUGHOUT THE UNEVEN AREA.

TRAFFIC PATTERN ALTERATIONS

L) NOTIFY THE ENGINEER TWENTY ONE (21) CALENDAR DAYS PRIOR TO ANY TRAFFIC PATTERN ALTERATION.

SIGNING

- M) INSTALL ADVANCE WORK ZONE WARNING SIGNS WHEN WORK IS WITHIN 40 FT FROM THE EDGE OF TRAVEL LANE AND NO MORE THAN THREE (3) DAYS PRIOR TO THE BEGINNING OF CONSTRUCTION.
- N) ENSURE ALL NECESSARY SIGNING IS IN PLACE PRIOR TO ALTERING ANY TRAFFIC PATTERN.
- O) INSTALL BLACK ON ORANGE "DIP" SIGNS (W8-2) AND/OR "BUMP" SIGNS (W8-1) 350 FT IN ADVANCE OF THE UNEVEN AREA, OR AS DIRECTED BY THE ENGINEER.

TRAFFIC CONTROL DEVICES

- P) WHEN LANE CLOSURES ARE NOT IN EFFECT SPACE CHANNELIZING DEVICES IN WORK AREAS NO GREATER IN FEET THAN TWICE THE POSTED SPEED LIMIT (MPH) EXCEPT, 10 FT ON-CENTER IN RADII, AND 3 FT OFF THE EDGE OF AN OPEN TRAVELWAY. REFER TO STANDARD SPECIFICATIONS FOR ROADS AND STRUCTURES SECTIONS 1130 (DRUMS), 1135 (CONES) AND 1180 (SKINNY DRUMS) FOR ADDITIONAL REQUIREMENTS.
- Q) PLACE TYPE III BARRICADES, WITH "ROAD CLOSED" SIGN R11-2 ATTACHED OF SUFFICIENT LENGTH TO CLOSE ENTIRE ROADWAY.

PAVEMENT MARKINGS AND MARKERS

R) INSTALL TEMPORARY PAVEMENT MARKINGS AND TEMPORARY PAVEMENT MARKERS ON INTERIM LAYERS OF PAVEMENT AS FOLLOWS:

ROAD NAME

MARKING

MARKER

TEMPORARY RAISED

ALL ROADS

PAINT

- S) PLACE TWO APPLICATION OF PAINT FOR TEMPORARY TRAFFIC PATTERNS. PLACE A SECOND APPLICATION OF PAINT SIX (6) MONTHS AFTER THE INITIAL APPLICATION AND EVERY SIX MONTHS AS DIRECTED BY THE ENGINEER.
- T) TIE PROPOSED PAVEMENT MARKING LINES TO EXISTING PAVEMENT MARKING LINES.
- U) REMOVE/REPLACE ANY CONFLICTING/DAMAGED PAVEMENT MARKINGS AND MARKERS BY THE END OF EACH DAY'S OPERATION.

MISCELLANEOUS

- V) LAW ENFORCEMENT MAY BE USED TO MAINTAIN TRAFFIC THROUGH THE WORK AREA AND/OR INTERSECTIONS AS DIRECTED BY THE ENGINEER.
- W) FOR THE LIFE OF THE PROJECT, KEEP TWO (2) CMS BOARDS AVAILABLE FOR USE AS DIRECTED BY THE ENGINEER.

DOCUMENT NOT CONSIDERED FINAL UNLESS ALL SIGNATURES COMPLETED

APPROVED:
Docustiffied by:

Rhonda B. Early.

F34CAF5AC6BF48A...

DATE:

9/15/2016



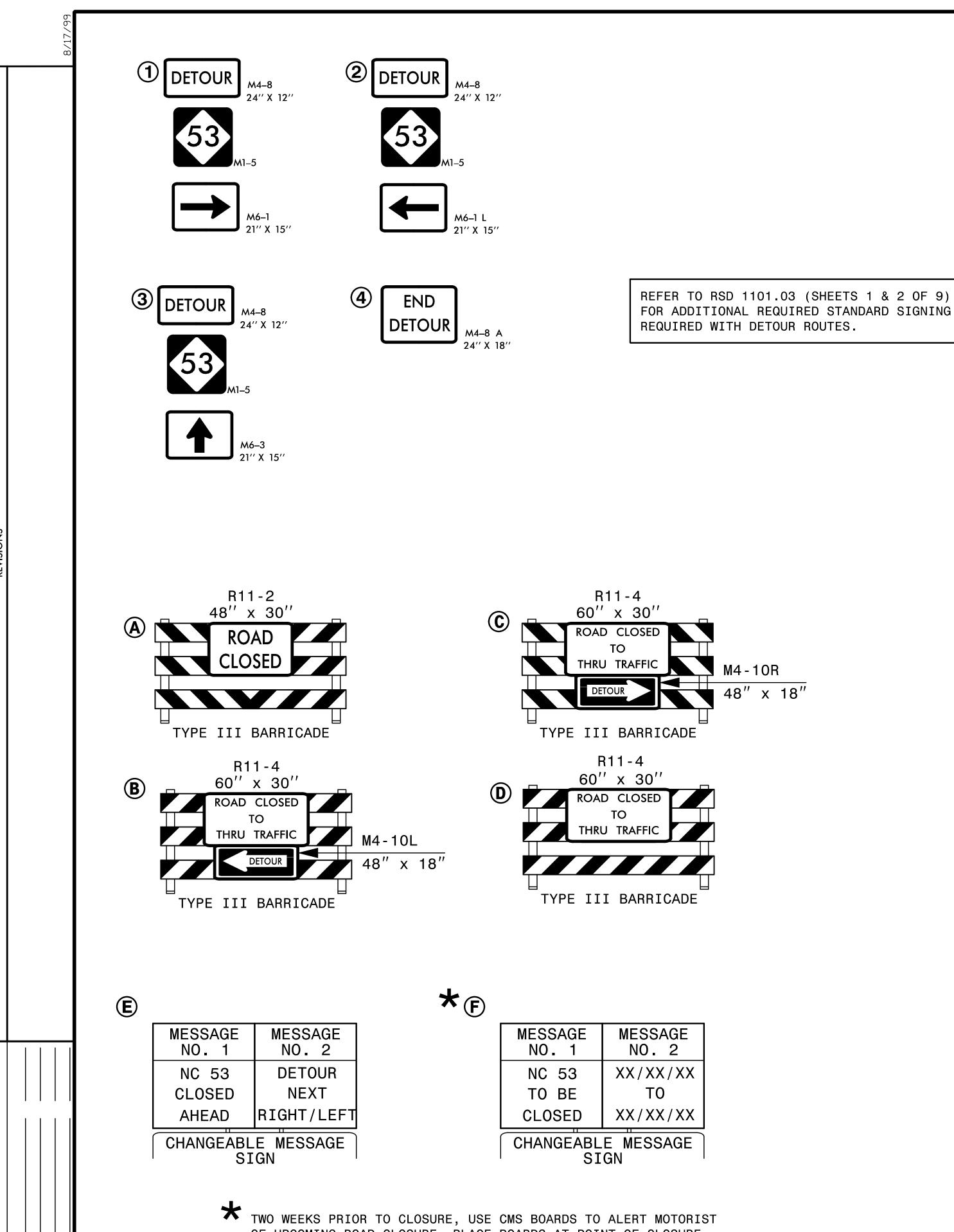


TRANSPORTATION MANAGEMENT PLAN

TRANSPORTATION OPERATIONS PLAN:

GENERAL NOTES
...\R5Ø23BC_tc_TMP_Ø1Bnotes.dgn

HNTB NORTH CAROLINA, P.C.
343 E. Six Forks Road, Suite 200
Raleigh, North Carolina 27609
NC License No: C-1554



OF UPCOMING ROAD CLOSURE. PLACE BOARDS AT POINT OF CLOSURE

RELOCATE BOARDS AS SHOWN WHEN CLOSURE IS IMPLEMENTED.


OR AS DIRECTED BY THE ENGINEER (UP TO 1/2 MILE FROM CLOSURE).

SR 1213 BLUE CREEK RD SR 1246 GOULD RD. SR 1215 GRAY TOWN RD 3-F0Y SEE NOTE

* NOTE - DETOUR ROUTE USED IN:

AREA 2, PHASE I, STEP 3: CLOSURE FOR PIPE INSTALLATION AT -L- STA 34+25+/-

AREA 2, PHASE I, STEP 4: CLOSURE FOR PIPE INSTALLATION AT -L- STA 57+60+/-



TRANSPORTATION
MANAGEMENT PLAN

DETOUR #1

-L- FROM

-Y1- TO -Y3-

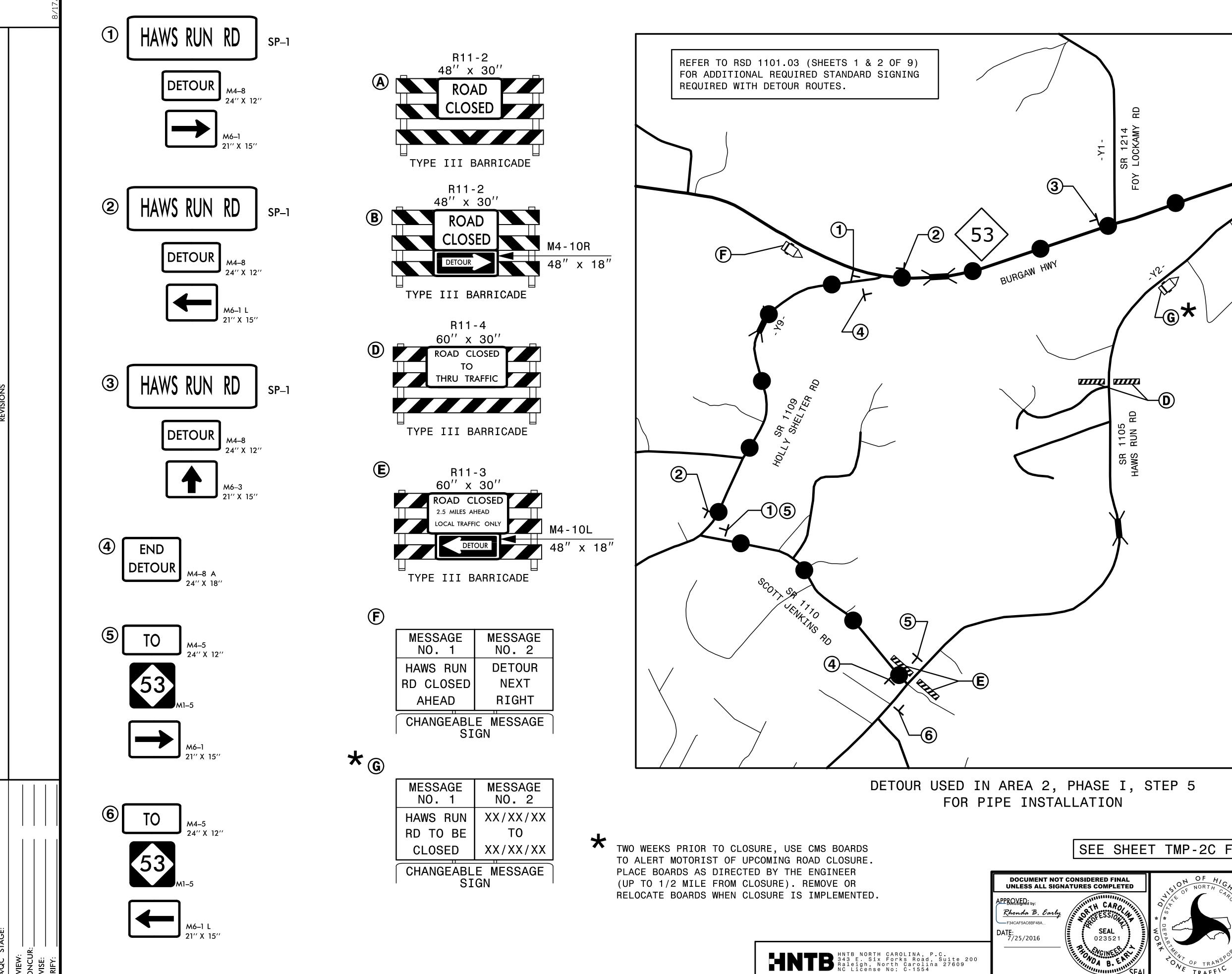
PROJ. REFERENCE NO.

R-5023B

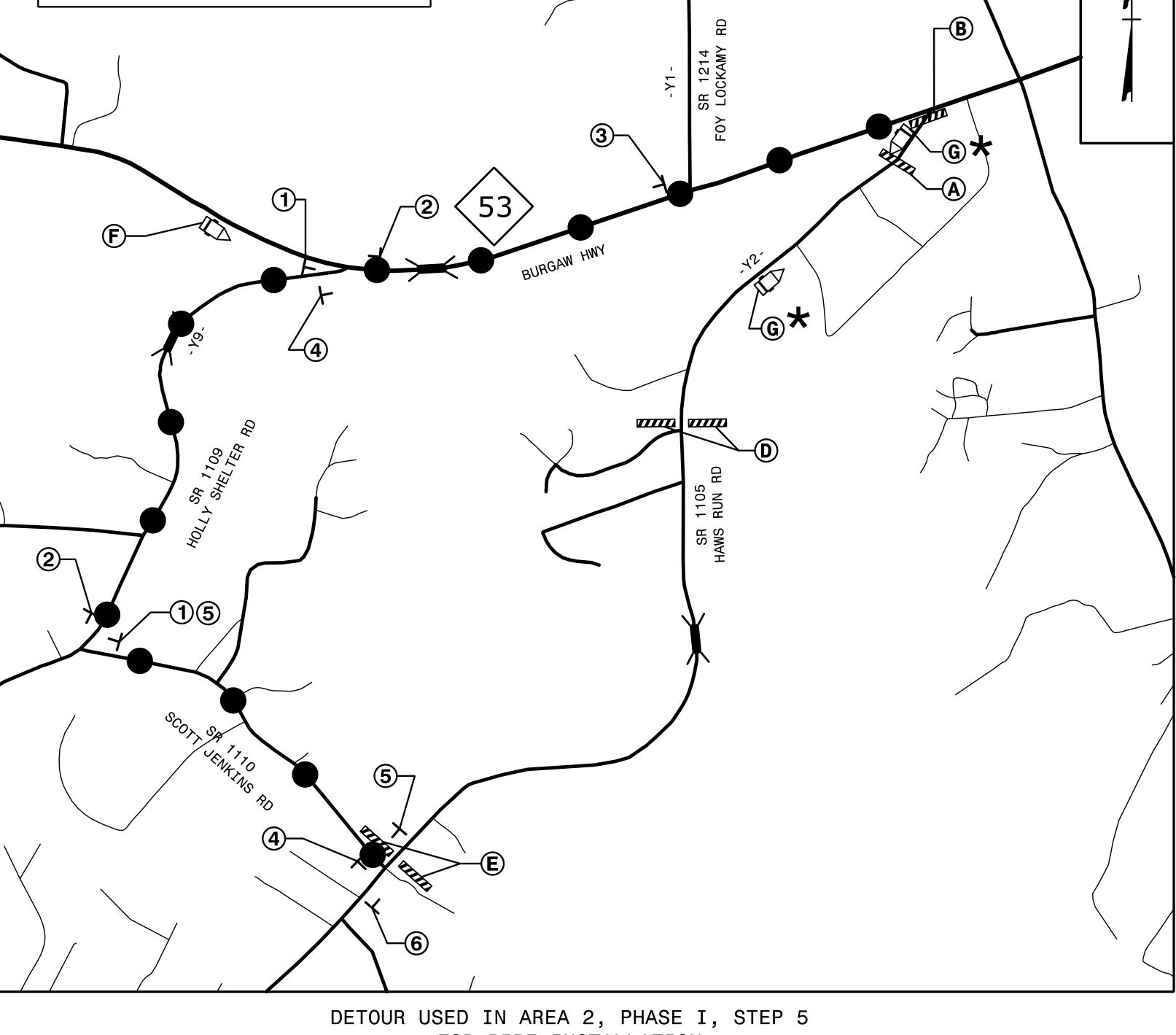
TMP-2

HNTB NORTH CAROLINA, P.C.
343 E. Six Forks Road, Suite 200
Raleigh, North Carolina 27609
NC License No: C-1554

..\R5023BC_tc_TMP_02 detour.dgn



SHEET NO. PROJ. REFERENCE NO. TMP-2A R-5023B



SEE SHEET TMP-2C FOR SP-1 SIGN DESIGN



TRANSPORTATION MANAGEMENT PLAN

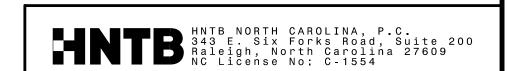
DETOUR #2 -Y2- AT -L-


PROJ. REFERENCE NO. TMP-2B R-5023B 2 DETOUR 3 DETOUR M4-8 EAST M3-2 24" X 12" **EAST EAST** REFER TO RSD 1101.03 (SHEETS 1 & 2 OF 9) FOR ADDITIONAL REQUIRED STANDARD SIGNING REQUIRED WITH DETOUR ROUTES. 6 DETOUR 4 DETOUR ⑤ DETOUR WEST M3-4 24" X 12" SR 1246 GOULD RD. WEST M3-4 24" X 12" PONY FARM R11-2 48'' x 30'' R11-2 48" x 30" 3 TYPE III BARRICADE TYPE III BARRICADE R11-4 DETOUR USED IN AREA 2, PHASE I, STEP 8 FOR BOX CULVERT REPLACEMENT NOTE: TYPE III BARRICADE TYPE III BARRICADE REFER TO ROADWAY PLANS FOR *_(F) DETOUR ROUTE IMPROVEMENT DETAILS. E MESSAGE NO. 2 MESSAGE MESSAGE MESSAGE TWO WEEKS PRIOR TO CLOSURE, USE CMS BOARDS TO ALERT MOTORIST NO. 2 NO. 1 NO. 1 DOCUMENT NOT CONSIDERED FINAL UNLESS ALL SIGNATURES COMPLETED TRANSPORTATION OF UPCOMING ROAD CLOSURE. PLACE BOARDS AT POINT OF CLOSURE DETOUR XX/XX/XXNC 53 NC 53 MANAGEMENT PLAN OR AS DIRECTED BY THE ENGINEER (UP TO 1/2 MILE FROM CLOSURE). APPROVED: NEXT RELOCATE BOARDS AS SHOWN WHEN CLOSURE IS IMPLEMENTED. CLOSED TO BE TO Rhonda B. Early DETOUR #3 ----F34CAF5AC6BF48A... RIGHT/LEFT

AHEAD CHANGEABLE MESSAGE SIGN

XX/XX/XXCLOSED

CHANGEABLE MESSAGE SIGN

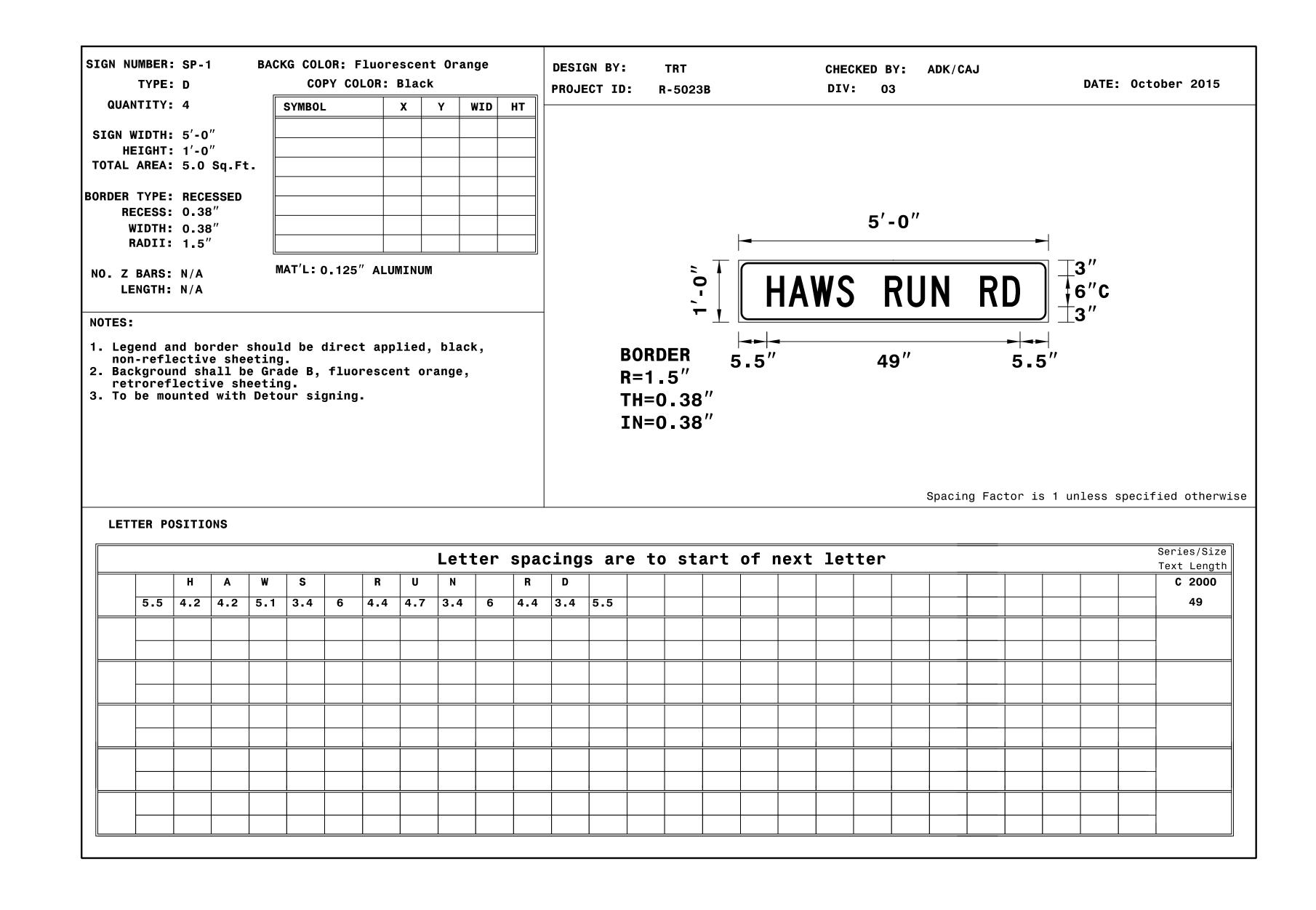






-L- FROM -Y6-TO GOULD RD


PROJ. REFERENCE NO. SHEET NO. R-5023B TMP-2C



DOCUMENT NOT CONSIDERED FINAL UNLESS ALL SIGNATURES COMPLETED

APPROVED:

APP



TRANSPORTATION MANAGEMENT PLAN

SIGN DESIGN

...\R5023BC_tc_tmp_02C sign design.dgn

NOTES:

REPLACE MARKINGS AND RETURN TRAFFIC TO THE CURRENT TRAFFIC PATTERN AT THE END OF EACH WORK PERIOD UNLESS OTHERWISE NOTED IN THE PHASING OR DIRECTED BY THE ENGINEER.

MAINTAIN VEHICULAR ACCESS TO ALL RESIDENCES AND BUSINESSES DURING THE LIFE OF THE CONTRACT UNLESS OTHERWISE NOTED IN THE PHASING OR DIRECTED BY THE ENGINEER.

COMPLETE ANY PROPOSED WIDENING IN SUCH A MANNER THAT PONDING OF WATER WILL NOT OCCUR IN THE TRAVEL LANE. THIS MAY REQUIRE A COMBINATION OF INSTALLATION OF PROPOSED PIPES, TEMPORARY PIPES, STEEL PLATES, AND TEMPORARY MEDIAN AND OUTSIDE DITCHES.

PAVE PROPOSED CONSTRUCTION, UP TO BUT NOT INCLUDING THE FINAL LAYER OF SURFACE COURSE, IN ALL PHASES UNTIL STATED TO INSTALL FINAL LAYER IN THE PHASING.

THE TERM RSD DENOTES "ROADWAY STANDARD DRAWING".

AREA 1

PHASE I

- *** REFER TO DETAIL SHEET TMP-4 ***
- STEP 1: INSTALL WORK ZONE ADVANCE WARNING SIGNS ON -L1- (NC 53) & -Y9- (SR 1109) ACCORDING TO RSD 1101.01.
- STEP 2: USING RSD 1101.02 (SHEET 1 OF 15), CONSTRUCT LEFT SIDE WIDENING ALONG -L1- FROM STA 14+40+/- TO STA 28+00+/- UP TO EXISTING EDGE AND ELEVATION. (LN-1)
- STEP 3: PLACE TEMPORARY PAVEMENT MARKING AND SIGNS ALONG -L1- AS SHOWN ON SHEET TMP-5 AND SHIFT TRAFFIC TO NEW PATTERN.

PHASE II

- *** REFER TO DETAIL SHEET TMP-5 ***
- STEP 1: USING RSD 1101.02 (SHEET 1 OF 15), WEDGE EXISTING AND CONSTRUCT RIGHT SIDE WIDENING ALONG -L1- FROM STA 14+40+/- TO STA 28+00+/-AND WEDGE & WIDEN -Y9-. PLACE TEMPORARY PAVEMENT MARKING IN FINAL PATTERN ON -Y9- FROM STA 12+75+/- TO -L1- AND SHIFT TO NEW PATTERN.
- STEP 2: USING RSD 1101.02 (SHEET 1 OF 15), PLACE FINAL LAYER OF SURFACE COURSE, FINAL MARKINGS AND MARKERS ON -L1- AND -Y9- AS SHOWN IN FINAL PAVEMENT MARKING PLANS. OPEN ALL LANES TO TRAFFIC AND REMOVE ALL TEMPORARY SIGNS AND DEVICES.

AREA 2

PHASE I

- *** REFER TO DETAIL SHEETS TMP-6 THRU TMP-11 ***
- STEP 1: INSTALL WORK ZONE ADVANCE WARNING SIGNS ON -L- (NC 53), -Y1-(SR 1214), -Y2- (SR 1105), -Y3- (SR 1113), -Y4- (SR 1212), -Y6- (SR 1217), -Y8- (SR 1116), JUSTICE ROAD, AND GOULD ROAD (DETOÙR ROUTE ÍMPROVEMENTS) ACCORDING TO RSD 1101.01.
- STEP 2: BEGIN INSTALLATION OF PROPOSED SIGNAL AT -L- AND -Y3-/-Y4-. (LN-5)

USING RSD 1101.02 (SHEET 1 OF 15), BEGIN RESURFACING AND WIDENING PROPOSED DETOUR ROUTE SHOWN ON SHEET TMP-2B AND ROADWAY PLAN SHEET

INSTALL AND COVER DETOUR SIGNS AS SHOWN ON SHEETS TMP-2 & TMP-2A.

COMPLETE THE REQUIREMENTS OF AREA 2, PHASE I, STEP 3 BETWEEN 8:00 PM FRIDAY AND 5:30 AM THE FOLLOWING MONDAY MORNING. (SEE INTERMEDIATE CONTRACT TIME AND LIQUIDATED DAMAGES.)

- STEP 3: COMPLETE THE REQUIREMENTS OF STEPS 3A THRU 3C.
 - 3A: UNCOVER DETOUR SIGNS (PLACED IN STEP 1) AND CLOSE -L- (NC 53) TO TRAFFIC AS SHOWN ON TMP-2.
 - 3B: AWAY FROM TRAFFIC, INSTALL 66"x51" CAPA (-L- STA 34+25+/-).
 - 3C: REPAIR PAVEMENT AND OPEN -L- TO ORIGINAL TRAFFIC PATTERN. (LN-1)

COMPLETE THE REQUIREMENTS OF AREA 2, PHASE I, STEP 4 BETWEEN 8:00 PM FRIDAY AND 5:30 AM THE FOLLOWING MONDAY MORNING. (SEE INTERMEDIATE CONTRACT TIME AND LIQUIDATED DAMAGES.)

- STEP 4: COMPLETE THE REQUIREMENTS OF STEPS 4A THRU 4C.
 - 4A: UNCOVER DETOUR SIGNS (PLACED IN STEP 1) AND CLOSE -L- (NC 53) TO TRAFFIC AS SHOWN ON TMP-2.
 - 4B: AWAY FROM TRAFFIC, INSTALL DBL 42"x29" CAPA (-L- STA 57+60+/-).
 - 4C: REPAIR PAVEMENT AND OPEN -L- TO ORIGINAL TRAFFIC PATTERN. (LN-1)

COMPLETE THE REQUIREMENTS OF AREA 2, PHASE I, STEP 5 BETWEEN 8:00 PM

- STEP 5: COMPLETE THE REQUIREMENTS OF STEPS 5A THRU 5C.
 - (HAWS RUN ROAD) TO TRAFFIC AS SHOWN ON TMP-2A.
 - 5B: AWAY FROM TRAFFIC, INSTALL 42"x29" CAPA (-Y2- STA 11+50+/-).
 - 5C: REPAIR PAVEMENT AND OPEN -Y2- TO ORIGINAL TRAFFIC PATTERN. (LN-1)
- STEP 6: ACTIVATE PROPOSED SIGNAL AT -L- & -Y3-/-Y4-. (LN-5)
- STEP 7: USING RSD 1101.02 (SHEET 1 OF 15) AS NEEDED, BEGIN CONSTRUCTION (WEDGE & WIDEN) OF THE FOLLOWING: -L- FROM STA 11+50+/- TO STA 85+00+/- (LN-2,4) -L- FROM STA 88+50+/- TO STA 104+25+/- (LN-2,3,4) -Y1- FROM -L- TO STA 10+80+/--Y2- FROM STA 12+75+/- TO -L--Y3- FROM STA 10+85+/- TO -L--Y4- FROM -L- TO STA 11+75+/--Y5- FROM STA 11+10+/- TO -L--Y6- FROM -L- TO STA 10+82+/--Y7A- FROM STA 11+00+/- TO -L--Y7- FROM STA 12+54+/- TO -L--Y8- FROM STA 11+50+/- TO -L-

PLACE AND COVER DETOUR SIGNS AS SHOWN ON SHEET TMP-2B.

AREA 2

PHASE I (CONTINUED)

*** REFER TO DETAIL SHEETS TMP-6 THRU TMP-11 ***

COMPLETE THE REQUIREMENTS OF AREA 2, PHASE I, STEP 8 IN 90 CONSECUTIVE DAYS (SEE INTERMEDIATE CONTRACT TIME AND LIQUIDATED DAMAGES.)

- STEP 8: COMPLETE THE REQUIREMENTS OF STEPS 8A THRU 8C. (LN-2,4)
 - 8A: UNCOVER DETOUR SIGNS (PLACED IN STEP 1) AND CLOSE -L-(NC 53) TO TRAFFIC AS SHOWN ON TMP-2B.
 - 8B: AWAY FROM TRAFFIC, CONSTRUCT PROPOSED BOX CULVERT (-L-STA 87+50+/-) AND REPAIR PAVEMENT.
 - 8C: OPEN -L- (NC 53) TO TRAFFIC AND COVER/REMOVE DETOUR SIGNING.
- STEP 9: USING RSD 1101.02 (SHEET 1 OF 15), WEDGE AND WIDEN -L- (NC 53) FROM STA 85+00+/- TO STA 88+50+/-.
 - COMPLETE WORK BEGUN IN AREA 2. PHASE I. STEP 7. (LN-1)
- STEP 10: USING RSD 1101.02 (SHEET 1 OF 15) AS NEEDED, PLACE FINAL LAYER OF SURFACE COURSE, COMPLETE ANY ISLAND CONSTRUCTION, AND PLACE FINAL PAVEMENT MARKING & MARKERS ON -L- AND ALL Y-LINES. OPEN ALL LANES TO TRAFFIC AND REMOVE ALL TEMPORARY SIGNS AND DEVICES.

LOCAL NOTES

- LN-1 RECORD LOCATION OF EXISTING PAVEMENT MARKING AND REPLACE IN ORIGINAL LOCATION UNLESS PLACING MARKINGS IN THE FINAL PATTERN.
- LN-2 DO NOT USE FLAGGING OPERATIONS ON -L- (NC 53) WHILE OFF-SITE DETOUR IS IN USE.
- LN-3 USE DRUMS, SKINNY DRUMS, TEMPORARY PIPE, TEMPORARY DRIVES AS NEEDED TO MAINTAIN ACCESS TO PROPERTIES LEFT OF -L- FROM STA 89+00+/- TO STA 94+00+/-
- LN-4 PLACE SAFETY FENCE TO DENOTE HISTORIC PROPERTY BOUNDARIES AS SHOWN IN ROADWAY PLAN SHEETS 11 THRU 13.
- LN-5 COORDINATE WITH CENTURY LINK AND NCDOT FOR INSTALLATION OF PROPOSED SIGNAL AND POLES.

DOCUMENT NOT CONSIDERED FINAL UNLESS ALL SIGNATURES COMPLETED

APPROVED: Rhonda B. Early ----F34CAF5AC6BF48A... DATE:

12/12/2016





TRANSPORTATION MANAGEMENT PLAN

> PHASING & LOCAL NOTES

..\R5023BC_tc_TMP_03phasing.dgn

2B-1.

FRIDAY AND 5:30 AM THE FOLLOWING MONDAY MORNING. (SEE INTERMEDIATE CONTRACT TIME AND LIQUIDATED DAMAGES.)

- 5A: UNCOVER DETOUR SIGNS (PLACED IN STEP 1) AND CLOSE -Y2-

COMPLETE THE WORK BEGUN IN AREA 2, PHASE I, STEP 2.

HNTB NORTH CAROLINA, P.C. 343 E. Six Forks Road, Suite 200 Raleigh, North Carolina 27609 NC License No: C-1554

HNTB NORTH CAROLINA, P.C. 343 E. Six Forks Road, Suite 200 Raleigh, North Carolina 27609 NC License No: C-1554

DETAIL