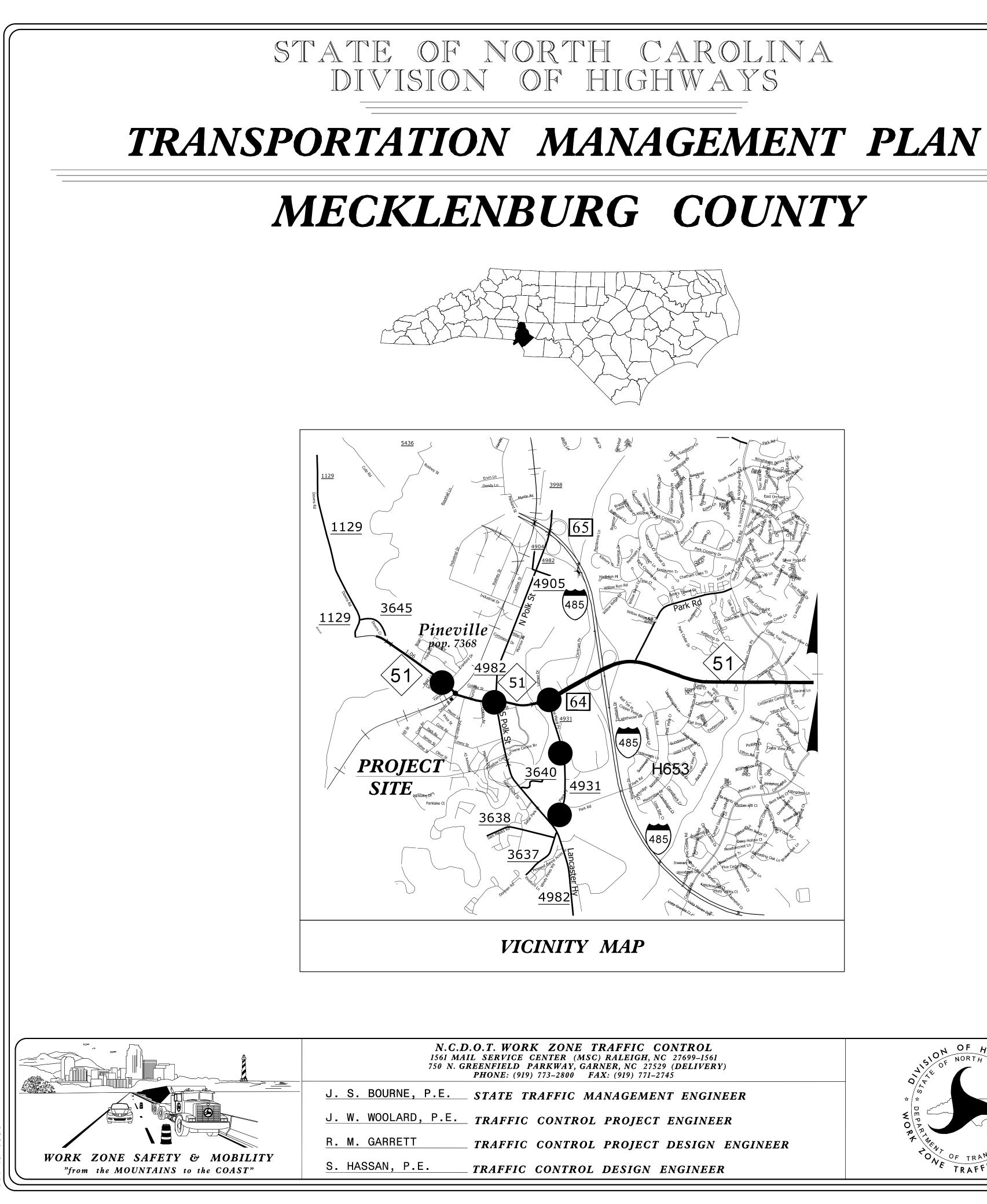

# This electronic collection of documents is provided for the convenience of the user and is Not a Certified Document -

The documents contained herein were originally issued and sealed by the individuals whose names and license numbers appear on each page, on the dates appearing with their signature on that page. This file or an individual page shall not be considered a certified document.





## SHEET NO.

- TMP 1
- TMP-1A
- TMP-1B
- TMP-2
- TMP-3
- TMP-4

# INDEX OF SHEETS

## TITLE

TITLE SHEET, VICINITY MAP AND INDEX OF SHEETS LIST OF APPLICABLE ROADWAY STANDARD DRAWINGS, AND LEGEND

TRANSPORTATION OPERATIONS PLAN: (MANAGEMENT STRATEGIES AND GENERAL NOTES)

SPECIAL SIGN DESIGN

OFF-SITE DETOUR, BARRICADE PLACEMENT, AND PHASING

TEMPORARY PAVEMENT MARKING PLAN

SHEET NO. TMP-1 5105 ľ 

APPROVED: DocuSigned by: J. W. Wooland, Jr. B79C18EBADB4427
DATE: 5/4/2015 SEAL SEAL SEAL O19862

# ROADWAY STANDARD DRAWI

THE FOLLOWING ROADWAY STANDARDS AS SHOWN IN "ROADWAY STANDARD DRAW PROJECT SERVICES UNIT - N.C. DEPARTMENT OF TRANSPORTATION - RALEI DATED JANUARY 2012 ARE APPLICABLE TO THIS PROJECT AND BY REFERENCE ARE CONSIDERED A PART OF THESE PLANS:

STD. NO.


TITLE

1101.01	WORK ZONE ADVANCE WARNING SIGNS
1101.03	TEMPORARY ROAD CLOSURES
1101.05	WORK ZONE VEHICLE ACCESSES
1101.11	TRAFFIC CONTROL DESIGN TABLES
1110.01	STATIONARY WORK ZONE SIGNS
1110.02	PORTABLE WORK ZONE SIGNS
1130.01	DRUM
1135.01	CONES
1145.01	BARRICADES
1150.01	FLAGGING DEVICES
1180.01	SKINNY-DRUM
1205.01	PAVEMENT MARKINGS - LINE TYPES AND OFFSETS
1205.02	PAVEMENT MARKINGS - TWO-LANE AND MULTI-LANE
1205.04	PAVEMENT MARKINGS - INTERSECTIONS

24/2015 TIPProjects-B\B5105\Traffic\TrafficControl\TCP\B-5105\_TC\_TMP\_0

INGS	LEGEND
AWINGS" - IGH, N.C., CE HEREBY	GENERAL DIRECTION OF TRAFFIC FLOW DIRECTION OF PEDESTRIAN TRAFFIC FLOW CONTRIBUTION DIRECTION OF PEDESTRIAN TRAFFIC FLOW CONTRIBUTION DIRECTION OF TRAFFIC FLOW DIRECTION OF PEDESTRIAN TRAFFIC FLOW CONTRICT OF PEDESTRIAN TRAFFIC FLOW CONT
ROADWAYS	SIGNALS EXISTING PROPOSED PROPOSED PROPOSED M TEMPORARY M TEMPORARY EXISTING LINES TEMPORARY LINES
	TEMPORARY PAVEMENT M P2 WHITE STOP BAR (24") P8 2FT6FT./SP WHITE MI PA WHITE EDGELINE PD 3FT9FT./SP WHITE MI PE WHITE SOLID LANE LINE PI YELLOW DOUBLE CENTER PQ WHITE CROSSWALK LINE QA LEFT TURN ARROW QB RIGHT TURN ARROW QI ALPHANUMERIC CHARACTE
	APPROVED: 9. W. Westands BYTCHEEBADB4427. DATE: 6/24/2015 SEAL SEAL

		PROJ. REFERENCE NO.	SHEET NO.
		B-5105	TMP-1A
D			
Трле	FIC CONTROL DEVICES		
	BARRICADE (TYPE III)		
	CONE DRUM () SKINNY DRUM ()	TUBUI AR MARKER	
-~~	TEMPORARY CRASH CUSHION		
	FLASHING ARROW BOARD		
	FLAGGER		
	LAW ENFORCEMENT		
	TRUCK MOUNTED ATTENUATOR (TM	IA)	
	CHANGEABLE MESSAGE SIGN		
TEMP	ORARY SIGNING		
	TABLE SIGN		
1	TIONARY SIGN		
b sta	TIONARY OR PORTABLE SIGN		
1-			
PAVE	MENT MARKERS		
	RYSTAL/CRYSTAL		
	RYSTAL/RED		
	LLOW/YELLOW		
PAVE	MENT MARKING SYMBOLS		
1 <b>h</b> f	PAVEMENT MARKING SYMBOLS		
MARKING			
')			
MINISKIP (	4″)		
MINISKIP (* [NE (4")	4″)		
ER (4") NE			
CTER			



## ROADWAY STANDARD DRAWINGS & LEGEND

CONSTRUCT	ION	
	ID REPLACE EXIS	STING STRUCTURE AND APPROACHES ALONG THE
TMP DESIG	N PARAMETERS	
THROUGH T	RAFFIC WILL B	E DETOURED OFF-SITE DURING THE CONSTRUCT
THE OFF-S	ITE DETOUR WII	L INCLUDE SR 4931 (CAROLINA PLACE PKWY)
LOCAL TRA	FFIC WILL BE M	MAINTAINED UNDER FLAGGING ON SR 4982 (S
	G	ENERAL NOTES
ARE NOT ATTAI	NABLE TO MEET FI	PHYSICAL DIMENSIONS IN THE DETAIL DRAWINGS, S ELD CONDITIONS OR RESULT IN DUPLICATE OR UNDES ING, SUPPLEMENTING, COVERING, OR REMOVAL OF DI
		PPLY AT ALL TIMES FOR THE DURATION OF THE CONS BY THE ENGINEER.
TIME RESTRICT	IONS	
A) DO NOT CLO	SE OR NARROW TRA	VEL LANES AS FOLLOWS:
ROAD NAME		DAY AND TIME RESTRICTIONS
ANY ROAD O FULL ROAD	UTSIDE OF CLOSURE	MONDAY THROUGH FRIDAY
		6:00 A.M 9:00 A.M. 2:30 P.M 8:00 P.M.
B) DO NOT CLO	SE OR NARROW TRA	VEL LANES DURING HOLIDAYS AND SPECIAL EVENTS A
ROAD NAME		
ANY ROAD O	UTSIDE OF FULL R	OAD CLOSURE
HOLIDAY		
1. FOR	ANY UNEXPECTED C	CCURRENCE THAT CREATES UNUSUALLY HIGH TRAFFIC
	,	EEN THE HOURS OF 6:00 A.M. DECEMBER 31st, TO 8 SATURDAY, SUNDAY, OR MONDAY THEN UNTIL 8:00 P
3. FOR	EASTER, BETWEEN	THE HOURS OF 6:00 A.M. THURSDAY AND 8:00 P.M.
4. FOR	MEMORIAL DAY, BE	TWEEN THE HOURS OF 6:00 A.M. FRIDAY TO 8:00 P.
	INDEPENDENCE DAY AFTER INDEPENDEN	, BETWEEN THE HOURS OF 6:00 A.M. THE DAY BEFOR ICE DAY.
		IS ON A FRIDAY, SATURDAY, SUNDAY OR MONDAY THE PENDENCE DAY AND 8:00 P.M. THE TUESDAY AFTER
6. FOR	LABOR DAY, BETWE	EN THE HOURS OF 6:00 A.M. FRIDAY AND 8:00 P.M
7. FOR	THANKSGIVING DAY	, BETWEEN THE HOURS OF 6:00 A.M. TUESDAY TO 8
	•	EN THE HOURS OF 6:00 A.M. THE FRIDAY BEFORE THE YEEK OF CHRISTMAS.
	I DER CLOSURE REC	UIREMENTS
THE LANE AND SHOU C) REMOVE L	ANE CLOSURE DEVI	CES FROM THE LANE WHEN WORK IS NOT BEING PERFORM REEDED OR AS DIRECTED BY THE ENGINEER.
THE LANE AND SHOU C) REMOVE L LANE CLO D) WHEN PER CLOSE TH	ANE CLOSURE DEVI SURE IS NO LONGE SONNEL AND/OR EG E LANE ACCORDING	

## **GENERAL NOTES** (

PAVEMENT EDGE DROP OFF REQUIREMENTS

F) BACKFILL AT A 6:1 SLOPE UP TO THE EDGE AND ELEVATION OF EX HAS AN EDGE OF PAVEMENT DROP-OFF AS FOLLOWS: BACKFILL DROP-OFFS THAT EXCEED 2 INCHES ON ROADWAYS WITH PO

BACKFILL DROP-OFFS THAT EXCEED 3 INCHES ON ROADWAYS WITH P BACKFILL WITH SUITABLE COMPACTED MATERIAL, AS APPROVED BY

G) DO NOT EXCEED A DIFFERENCE OF 2 INCHES IN ELEVATION BETWEEN OPEN LANES OF TRAFFIC FOR NOMINAL LIFTS OF 1.5 INCHES. INSTALL

TRAFFIC PATTERN ALTERATIONS

H) NOTIFY THE ENGINEER TWENTY ONE (21) CALENDAR DAYS PRIOR TO ANY TRAFFIC PATTERN ALTERATION.

SIGNING

- DAYS PRIOR TO THE BEGINNING OF CONSTRUCTION.
- K) COVER OR REMOVE ALL SIGNS AND DEVICES REQUIRED TO CLOSE THE ROAD WHEN ROAD CLOSURE IS NOT IN OPERATION.
- L) ENSURE ALL NECESSARY SIGNING IS IN PLACE PRIOR TO ALTERING ANY TRAFFIC PATTERN.

TRAFFIC CONTROL DEVICES

PAVEMENT MARKINGS AND MARKERS

0) INSTALL TEMPORARY PAVEMENT MARKINGS AND TEMPORARY PAVEMENT MARKERS ON INTERIM LAYERS OF PAVEMENT AS FOLLOWS:

ROAD NAME	MARKING
S POLK ST	PAINT
CAROLINA PLACE PWKY	PAINT

- INITIAL APPLICATION AND EVERY SIX MONTHS AS DIRECTED BY THE ENGINEER.
- Q) REMOVE/REPLACE ANY CONFLICTING/DAMAGED PAVEMENT MARKINGS AND MARKERS BY THE END OF EACH DAY'S OPERATION.
- OPEN PEDESTRIAN TRAVELWAY HAS BEEN REMOVED FOR CONSTRUCTION OPERATIONS (UTILITIES, DRAINAGE, ETC.).

LOCAL NOTES

- A) CONTACT MECKLENBURG COUNTY SCHOOLS AT (704)343-6715 AT LEAST ONE MONTH PRIOR TO ROAD CLOSURE.
- B) CONTACT MECKLENBURG COUNTY EMERGENCY SERVICES AT (704)336-2412 AT LEAST ONE MONTH PRIOR TO ROAD CLOSURE.

		- Dama	an Qiron a		
APPROV	′ED:	9.		Wо	
		—B79	C18EB	ADB442	27
DATE:	6/8/20	)15			1111
			,		50,
					9
			/		
					in h

EXISTING ROADWAY ALIGNMENT

ION PERIOD.

AND NC 51 (PINEVILLE-MATHEWS RD).

POLK ST).

ANDARD DETAILS, AND ROADWAY DETAILS IRED OVERLAPPING OF DEVICES. VICES AS DIRECTED BY THE ENGINEER.

TRUCTION PROJECT EXCEPT WHEN OTHERWISE

S FOLLOWS:

VOLUMES, AS DIRECTED BY THE ENGINEER.

:00 P.M. JANUARY 2ND. IF NEW YEAR'S M.THE FOLLOWING TUESDAY.

MONDAY.

.M. TUESDAY.

E INDEPENDENCE DAY AND 8:00 P.M. THE

N BETWEEN THE HOURS OF 6:00 A.M. THE NDEPENDENCE DAY.

TUESDAY.

00 P.M. MONDAY.

WEEK OF CHRISTMAS DAY AND 8:00 P.M.

RMED BEHIND THE LANE CLOSURE OR WHEN A

AN UNDIVIDED OR DIVIDED FACILITY, D DRAWINGS, OR AS DIRECTED BY THE AIN WITHIN THE CLOSED TRAVEL LANE.

LWAY, RAMP, OR LOOP WITHIN THE SAME

	PROJ. REFERENCE NO.	SHEET NO
	B-5105	TMP-1B
(CONTINUED)		
XISTING PAVEMENT IN AREAS ADJACENT TO AN OPE	NED TRAVEL LANE THA	Т
POSTED SPEED LIMITS OF 45 MPH OR GREATER.		
POSTED SPEED LIMITS LESS THAN 45 MPH.		
THE ENGINEER, AT NO EXPENSE TO THE DEPARTME	NT.	
EN ADEN LANEA AE TRAEETA EAR NAMINAL LIETA A		

ADVANCE WARNING "UNEVEN LANES" SIGNS (W8-11) 200 FT IN ADVANCE AND A MINIMUM OF EVERY HALF MILE THROUGHOUT THE UNEVEN AREA.

I) INSTALL ADVANCE WORK ZONE WARNING SIGNS WHEN WORK IS WITHIN 40 FT FROM THE EDGE OF TRAVEL LANE AND NO MORE THAN THREE (3)

J) PROVIDE SIGNING AND DEVICES REQUIRED TO CLOSE THE ROAD ACCORDING TO THE ROADWAY STANDARD DRAWINGS AND TRAFFIC CONTROL PLANS.

PROVIDE SIGNING REQUIRED FOR THE OFF-SITE DETOUR ROUTE AS SHOWN IN THE TRAFFIC CONTROL PLANS.

COVER OR REMOVE ALL SIGNS REQUIRED FOR THE OFF-SITE DETOUR WHEN THE DETOUR IS NOT IN OPERATION.

M) WHEN LANE CLOSURES ARE NOT IN EFFECT SPACE CHANNELIZING DEVICES IN WORK AREAS NO GREATER IN FEET THAN TWICE THE POSTED SPEED LIMIT (MPH) EXCEPT, 10 FT ON-CENTER IN RADII, AND 3 FT OFF THE EDGE OF AN OPEN TRAVELWAY. REFER TO STANDARD SPECIFICATIONS FOR ROADS AND STRUCTURES SECTIONS 1130 (DRUMS), 1135 (CONES), AND 1180 (SKINNY DRUMS) FOR ADDITIONAL REQUIREMENTS.


N) PLACE TYPE III BARRICADES, WITH "ROAD CLOSED" SIGN R11-2 ATTACHED, OF SUFFICIENT LENGTH TO CLOSE ENTIRE ROADWAY.

MARKER

N/A N/A

P) PLACE ONE APPLICATION OF PAINT FOR TEMPORARY TRAFFIC PATTERNS. PLACE A SECOND APPLICATION OF PAINT SIX (6) MONTHS AFTER THE

R) CONTRACTOR SHALL MAINTAIN SIDEWALK ACCESS AT ALL TIMES AS STATED IN THE PHASING. CONTRACTOR SHALL BE RESPONSIBLE TO PROVIDE TEMPORARY SIDEWALKS (CONCRETE, ASPHALT, OR OTHER SUITABLE MATERIAL AS APPROVED BY THE ENGINEER) AT ALL LOCATIONS WHERE THE



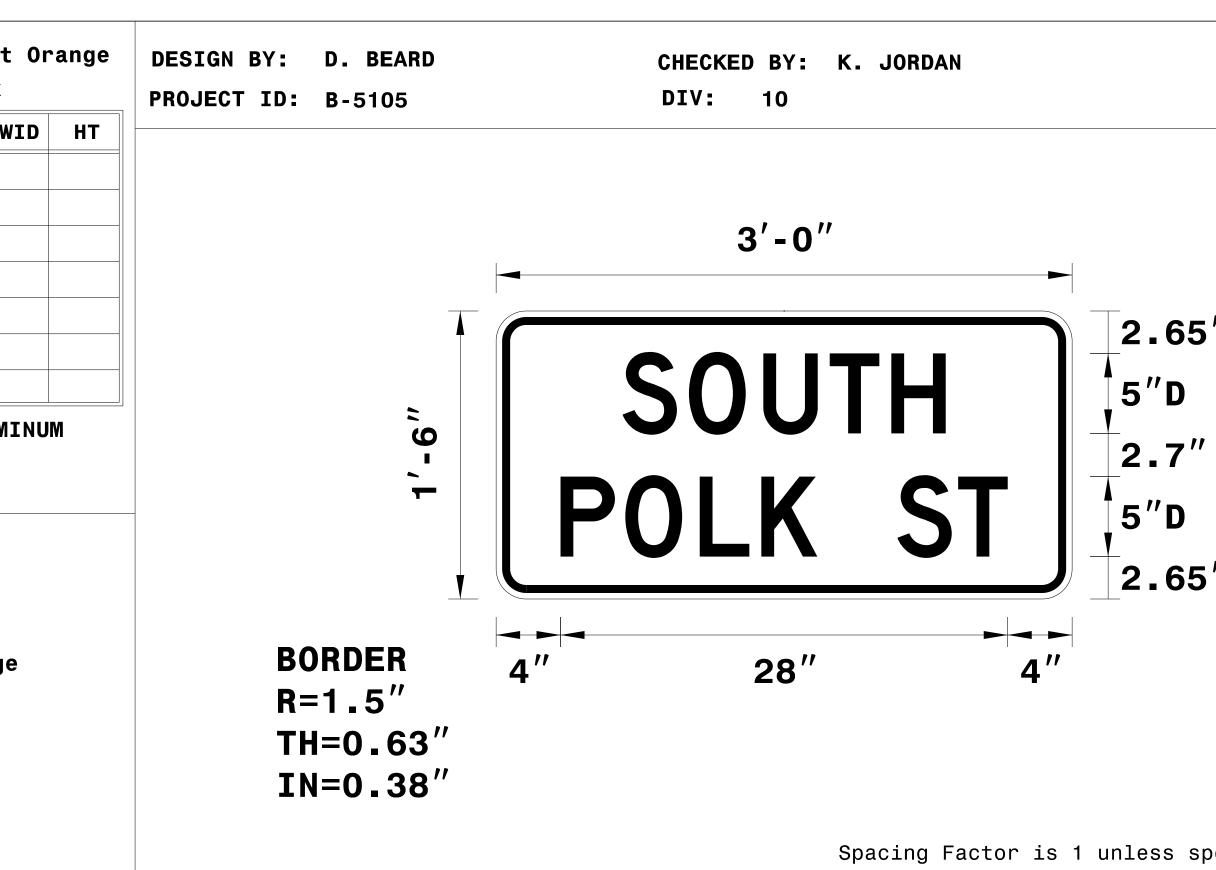



SIGN NUMBER: WORKZONE	BACKG COLO				
TYPE: STATIONARY	COPY COLOR	:	Bla	.ck	
QUANTITY: SEE PLANS	SYMBOL	X	Y	W	
SIGN WIDTH: 3'-0"					
HEIGHT: 1'-6" TOTAL AREA: 4.5 Sq.Ft.					
BORDER TYPE: INSET					
RECESS: 0.38" WIDTH: 0.63"					
<b>RADII:</b> 1.5"					
NO. Z BARS: Length:	MAT'L: 0.080″ (2.0 mm) A				
USE NOTES:	1.2				

## LETTER POSITIONS

	S	0	U	T	Н							
7.9	4.2	4.6	4.2	3.8	3.4	7.9						
	Р	0	L	K		S	T					
4	4.1	4.7	3.8	3.5	5	3.8	3.1	4				

5/4/2015 P:\TIPProjects-B\B5|05\Traffic\TrafficControl\TCP\B-5|05\_TC\_TMP\_03\_da

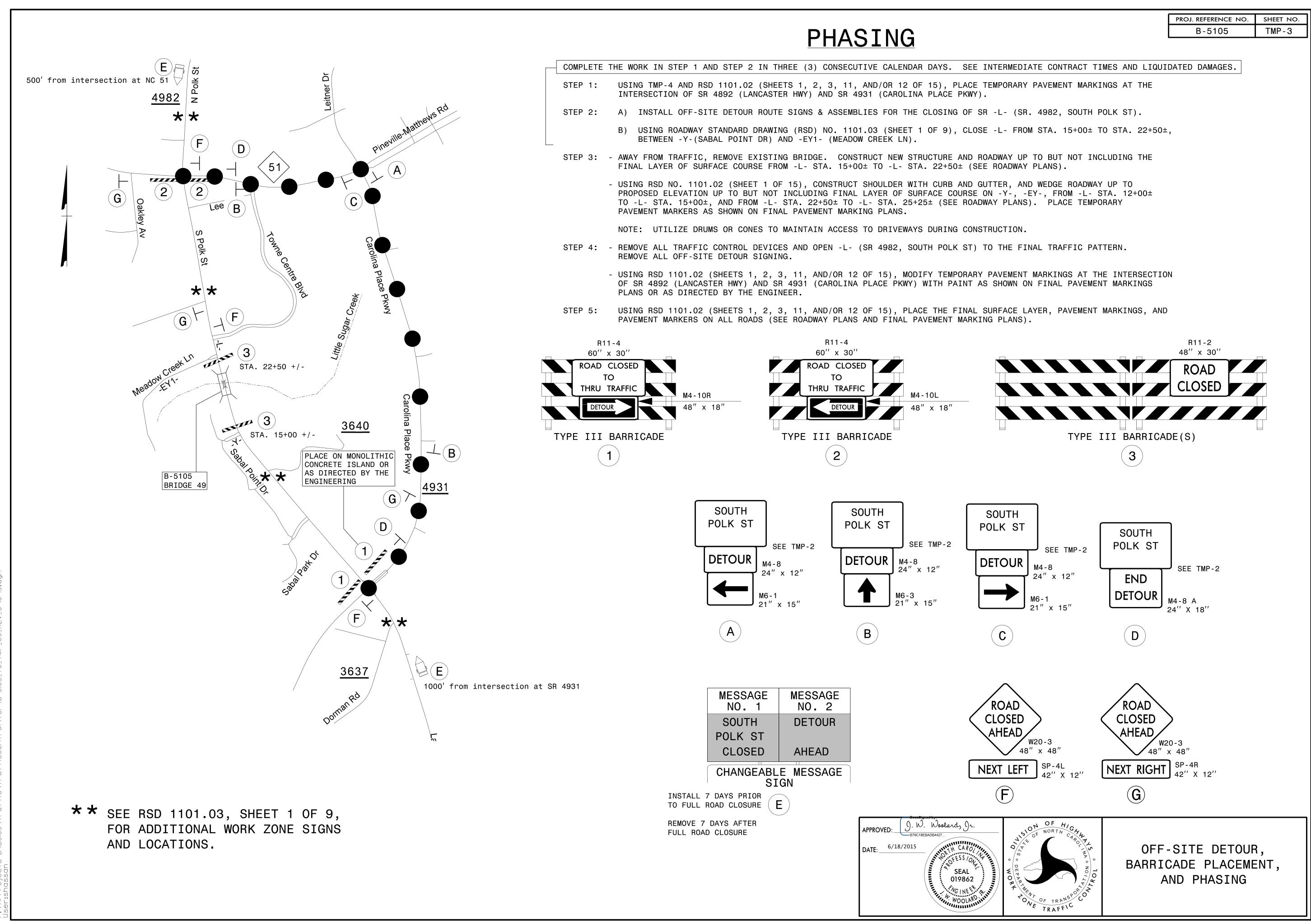


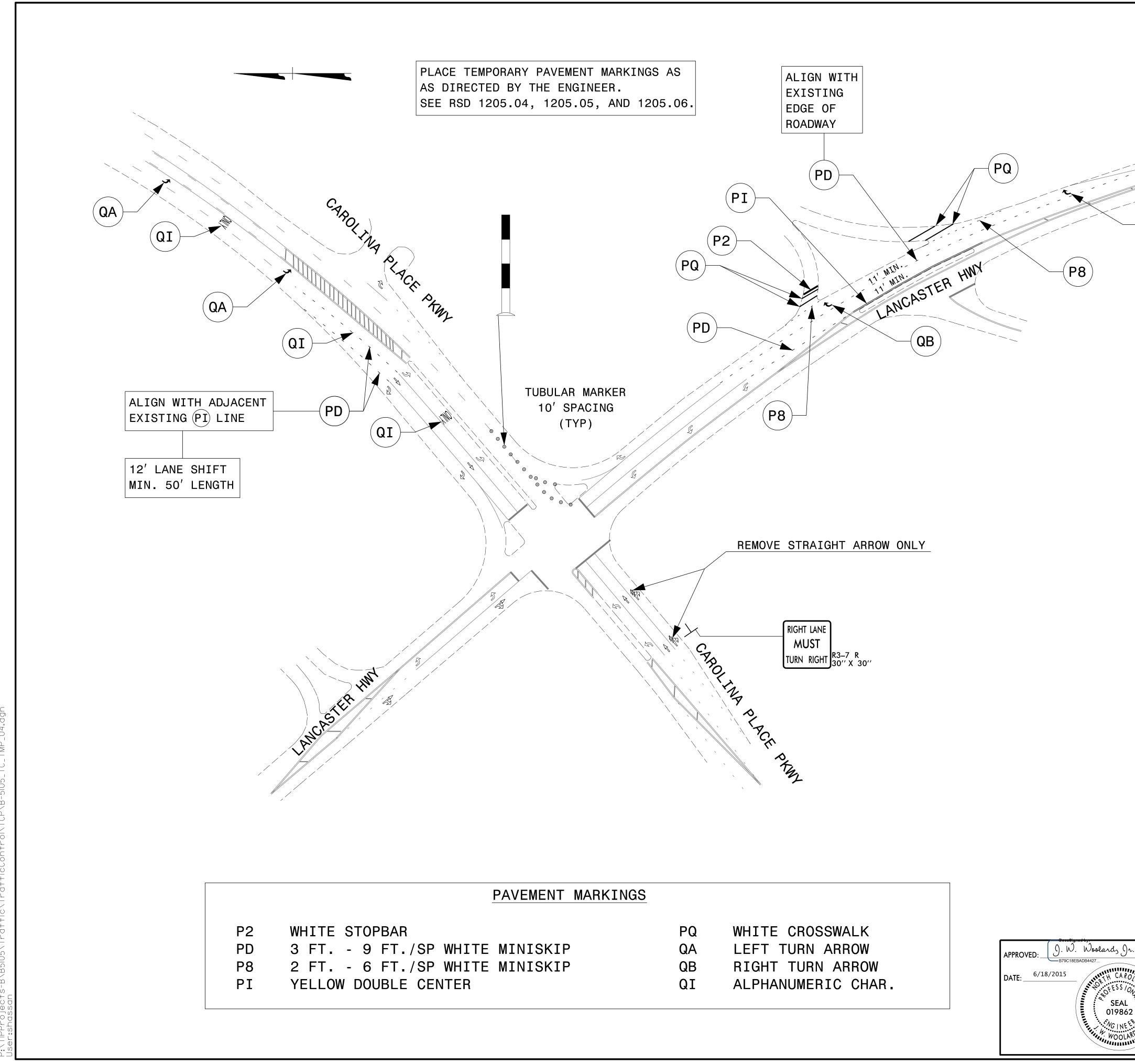


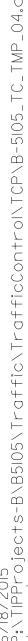
		PROJ. REFERENCE NO.	SHEET NO.
		<u>_B-5105</u>	<u>_TMP-2</u>
lar 04, 2015			
1			
/			
Series/Size Text Length D 2000 20.2			
D 2000			
28			
N DETAIL			
H CAROLINA SFESSION * *	HICHHARAS TOUL		
H CAROL H CAROL SEAL 022959	S A OOK	SPECIAL	
H CAROLINA SEAL	$ \begin{array}{c} \overline{P} \\ \dot{x} \\ z \end{array} $	SPECIAL	
		DESIGN	

DESIGN

NE TRAFFIC







PAVEMENT MARKINGS		
	PQ	WHITE CROSSWALK
TE MINISKIP	QA	LEFT TURN ARROW
TE MINISKIP	QB	RIGHT TURN ARROW
2	QI	ALPHANUMERIC CHAR.

		PROJ. REFERENCE NO.	SHEET NO.
		B-5105	TMP-4
QB			
-			
ards Jr.	DE NORTH CARL		
TH CAROL AND	A A A A A A A A A A A A A A A A A A A	TEMPORARY	

TEMPORARY PAVEMENT MARKING PLAN

ONE TRANSI