problem solved

PRELIMINARY SITE ASSESSMENT REPORT

SR 1406 (Piney Green Road) from NC 24 to US 17 465 Piney Green Road, Parcel #057 Jacksonville, North Carolina State Project U-3810 WBS Element # 35801.1.1 Onslow County

North Carolina Department of Transportation Geotechnical Engineering Unit 1589 Mail Service Center Raleigh, North Carolina 27699-1589

April 16, 2010

SR 1406 (Piney Green Road) from NC 24 to US 17 465 Piney Green Road, Parcel #057 Jacksonville, North Carolina State Project U-3810 WBS Element # 35801.1.1 Onslow County

TABLE OF CONTENTS

| Section | Subject | Page | | | | | | |
|-----------|--|---------|--|--|--|--|--|--|
| Signatur | re Page | ii | | | | | | |
| _ | ve Summary | | | | | | | |
| 1.0 | Introduction | 1 | | | | | | |
| 2.0 | Background | | | | | | | |
| 3.0 | Local Geology and Surroundings | | | | | | | |
| 4.0 | Subsurface Investigation | 2 | | | | | | |
| | 4.1 Geophysical Evaluation at Parcel #057 | 2 | | | | | | |
| | 4.1.1 Ground Penetrating Radar Methodology | 3 | | | | | | |
| | 4.1.2 Time Domain Electromagnetic Methodology | | | | | | | |
| | 4.1.3 Field Procedures | | | | | | | |
| | 4.2 Subsurface Soil Investigation at Parcel #057 | | | | | | | |
| 5.0 | Conclusions and Recommendations | 7 | | | | | | |
| Figures 1 | USGS Topographic Location Map | | | | | | | |
| • | Coco Topograpine Zotanon Map | | | | | | | |
| 2 | Site Sketch Showing Soil Boring Locations | | | | | | | |
| 3 | Key Map Showing Parcel Location | | | | | | | |
| 4 | Site Map Showing Results of Geophysical Survey Investigation, Par | cel 057 | | | | | | |
| Append | ices | | | | | | | |
| I | Soil Boring Lithologic Logs | | | | | | | |
| II | Certificates of Analysis and Chain of Custody Record for Soil Samp | les | | | | | | |
| III | Photographs Showing Soil Boring Locations | | | | | | | |

GEL Engineering of NC, Inc. an Affiliate of The GEL Group, Inc.

fc: ncdt00110

Signature Page

This document, entitled "Preliminary Site Assessment Report," has been prepared for Parcel #057, located at 465 Piney Green Road in Jacksonville, North Carolina (State Project U-3810, WBS Element #35801.1.1, Onslow County). It has been prepared by GEL Engineering of NC, Inc. in accordance with the Notice to Proceed provided by the North Carolina Department of Transportation-GeoEnvironmental Section, Geotechnical Engineering Unit for the exclusive use of the North Carolina Department of Transportation. It has been prepared in accordance with accepted quality control practices and has been reviewed by the undersigned.

Andrew D. Eyer, L.G.

GEL ENGINEERING OF NG an Affiliate of The GEL Group

Senior Project Manager

Keith D. McCullock, P.E. Senior Staff Engineer

04-16-10

Date

SR 1406 (Piney Green Road) from NC 24 to US 17
465 Piney Green Road, Parcel #057
Jacksonville, North Carolina
State Project U-3810
WBS Element # 35801.1.1
Onslow County

Executive Summary

The subject site is Parcel #057, located at 465 Piney Green Road in Jacksonville, North Carolina. The primary purpose of this investigation was to determine the presence or absence of underground storage tanks (USTs) and constituents of concern in soil within the North Carolina Department of Transportation (NCDOT) proposed Rights-of-Way (ROWs) adjacent to Parcel #057. Currently, Parcel #057 contains an active florist operation.

GEL Engineering of NC, Inc. (GEL) performed a preliminary site assessment within the NCDOT proposed ROWs of Piney Green Road and Wolf Swamp Road adjacent to Parcel #057 that included a geophysical survey, and the collection and analysis of soil samples. No subsurface anomalies were identified during the geophysical investigation, and it has been concluded that there are no known, probable, or possible USTs present within the NCDOT proposed ROWs of Piney Green Road and Wolf Swamp Road adjacent to the site.

Soil samples were collected for analysis from six borings constructed within the NCDOT proposed northeasterly ROW of Piney Green Road and proposed westerly ROW of Wolf Swamp Road adjacent to Parcel #057. The soil samples were analyzed for diesl range organics (DRO) and gasoline range organics (GRO). Analytical results for a soil sample collected from one soil boring, S16-1, indicated that the detected DRO concentration slightly exceeded the North Carolina Department of Environment and Natural Resources (NCDENR) recommended DRO action level of 10 mg/kg. Therefore, this analytical result is indicative of soil impact. However, analysis of the soil for petroleum hydrocarbon constituents such as volatile organic compounds (VOCs) and polynuclear aromatic hydrocarbons (PAHs) would be needed to confirm the soil impact. The total estimated quantity of impacted soil (DRO >10 mg/kg) at the subject site is approximately 21 cubic yards in a localized area encompassing soil boring S16-1.

iii

GEL Engineering of NC, Inc. an Affiliate of The GEL Group, Inc.

SR 1406 (Piney Green Road) from NC 24 to US 17
465 Piney Green Road, Parcel #057
Jacksonville, North Carolina
State Project U-3810
WBS Element # 35801.1.1
Onslow County

Executive Summary (continued)

Based on the data generated from this investigation, there is no evidence that a significant release(s) of constituents of concern has occurred within the NCDOT proposed ROW at the subject site. No additional environmental investigation of the site soil is recommended at this time. However, it is recommended that confirmation soil samples be collected and analyzed for petroleum hydrocarbon constituents (including VOCs and PAHs) following any planned excavation in the vicinity of boring S16-1 in order to confirm the presence or absence of soil impact from petroleum hydrocarbons.

iv

SR 1406 (Piney Green Road) from NC 24 to US 17
465 Piney Green Road, Parcel #057
Jacksonville, North Carolina
State Project U-3810
WBS Element # 35801.1.1
Onslow County

1.0 Introduction

This document presents the details of a preliminary site assessment performed within the proposed North Carolina Department of Transportation (NCDOT) Rights-of-Way (ROWs) at Parcel #057 located at 465 Piney Green Road in Jacksonville, North Carolina. Parcel #057 contains an active florist operation. Two petroleum underground storage tanks were reportedly removed from this site in 1989. The site location is shown on Figure 1, an excerpt from the United States Geological Survey (USGS) 7.5-minute quadrangle map of Camp Lejeune, North Carolina. The preliminary site assessment, which included a geophysical survey, was conducted by GEL Engineering of NC, Inc. (GEL) in accordance with the Notice to Proceed issued by NCDOT on February 9, 2010.

The primary purpose of this investigation was to determine the presence or absence of USTs and onsite constituents of concern in soil within the NCDOT proposed ROWs at the subject site as a result of current and/or former operations.

2.0 Background

NCDOT is planning road improvements to SR 1406 (Piney Green Road) between NC 24 and US 17 in Onslow County, North Carolina. NCDOT wanted to assess the proposed ROWs adjacent to the site to evaluate the presence or absence of USTs and soil contamination related to the current and/or former onsite operations, and the impact (if any) of these operations on the proposed road improvements. Figures 2 and 3 show the general site layout for Parcel #057 and its location on Piney Green Road, respectively.

3.0 Local Geology and Surroundings

Parcel #057 is in a developed area of Jacksonville in Onslow County, North Carolina. Surrounding land uses include residential and commercial activities.

The site is located approximately 4.5 miles northeast of the center of Jacksonville, North Carolina. This area is located in the Coastal Plain physiographic province of North Carolina. The land surface of the area is characterized by nearly level, and gently sloping, well drained soils. Coastal Plain geology in the vicinity of the site is characterized by

GEL Engineering of NC, Inc. an Affiliate of The GEL Group, Inc.

fc: ncdt00110

undifferentiated post-Miocene interbedded sand and clay terrace deposits overlain by aqueous and aeolian deposits of marine and non-marine origin (USGS, 1955).

The United States Department of Agriculture's *Soil Survey of Onslow County*, *North Carolina* (1992) maps the area as Craven Fine Sandy Loam (CrC), typically composed of fine sandy loam interstratified with clay. The soils encountered at the site during the preliminary site assessment consisted predominantly of tan/brown/gray silty sand and sandy clay to depths of 8 feet below land surface (bls).

Based on the moisture content of the soil encountered during the preliminary site assessment the water table is located at approximately 7 to 8 feet bls. Based on the USGS topographic map presented as Figure 1, the site is located approximately 27 feet above mean sea level. The topography in Figure 1 indicates that groundwater in the vicinity of Parcel #057 most likely flows in a northwesterly direction towards an unnamed tributary of Northeast Creek.

4.0 Subsurface Investigation

To determine the presence or absence of USTs and impact to subsurface soil within the NCDOT ROWs at Parcel #071, GEL performed a limited site assessment that consisted of the following tasks:

- Performance of a geophysical investigation to identify the presence or absence of USTs and associated appurtenances within the proposed northeasterly ROW of Piney Green Road and the proposed westerly ROW of Wolf Swamp Road adjacent to Parcel #057.
- Soil vapor screening of soil samples collected from subsurface soil borings at Parcel #057 within the proposed ROWs of Piney Green Road and Wolf Swamp Road to determine the potential presence or absence of soil impact from petroleum constituents of concern.
- Collection and laboratory analysis of soil samples from the proposed ROWs of Piney Green Road and Wolf Swamp Road at Parcel #057.

The details of these tasks are discussed in the following sections.

4.1 Geophysical Evaluation at Parcel #057

The geophysical investigation included the deployment of ground penetrating radar (GPR) technology and time domain electromagnetic technology (TDEM) to the site. These technologies were used in concert with one another in order to identify subsurface metallic anomalies and, more specifically, to identify the potential presence of USTs on

GEL Engineering of NC, Inc. an Affiliate of The GEL Group, Inc.

site. A brief description of each technology is presented in the following paragraphs followed by a discussion of the results of the geophysical investigation.

4.1.1 Ground Penetrating Radar Methodology

A RAMAC digital radar control system configured with a 250 Megahertz (MHz) antenna array was used in this investigation. GPR is an electromagnetic geophysical method that detects interfaces between subsurface materials with differing dielectric constants. The GPR system consists of an antenna that houses the transmitter and receiver, a digital control unit that both generates and digitally records the GPR data, and a color video monitor to view data as they are collected in the field.

The transmitter radiates repetitive short-duration electromagnetic waves (at radar frequencies) into the earth from an antenna moving across the ground surface. These radar waves are reflected back to the receiver from the interface of materials with different dielectric constants. The intensity of the reflected signal is a function of the contrast in the dielectric constant between the materials, the conductivity of the material through which the wave is traveling, and the frequency of the signal. Subsurface features that commonly cause such reflections are: 1) natural geologic conditions, such as changes in sediment composition, bedding, and cementation horizons and voids; or 2) unnatural changes to the subsurface, such as disturbed soils, soil backfill, buried debris, tanks, pipelines, and utilities. The digital control unit processes the signal from the receiver and produces a continuous cross-section of the subsurface interface reflection events.

GPR data profiles are collected along transects, which are measured paths along which the GPR antenna is moved. During a survey, marks are placed in the data by the operator at designated points along the GPR transects or with a survey wheel odometer. These marks allow for a correlation between the GPR data and the position of the GPR antenna on the ground.

Depth of investigation of the GPR signal is highly site-specific and is limited by signal attenuation (absorption) in the subsurface materials. Signal attenuation is dependent on the electrical conductivity of the subsurface materials. Signal attenuation is greatest in materials with relatively high electrical conductivities, such as clays, brackish groundwater, or groundwater with a high dissolved solid content from natural or manmade sources. Signal attenuation is lowest in relatively low-conductivity materials, such as dry sand or rock. Depth of investigation is also dependent on the antenna's transmitting frequency. Depth of investigation generally increases as transmitting

GEL Engineering of NC, Inc. an Affiliate of The GEL Group, Inc.

fc: ncdt00110

frequency decreases; however, the ability to resolve smaller subsurface features is diminished as frequency is decreased.

The GPR antenna used at this site is internally shielded from aboveground interference sources. Accordingly, the GPR response is not affected by overhead power lines, metallic buildings, or nearby objects.

4.1.2 Time Domain Electromagnetic Methodology

The TDEM methods measure the electrical conductivity of subsurface materials. The conductivity is determined by inducing (from a transmitter) a time or frequency-varying magnetic field and measuring (with a receiver) the amplitude and phase shift of an induced secondary magnetic field. The secondary magnetic field is created by subsurface conductive materials behaving as an inductor as the primary magnetic field is passed through them.

The Geonics EM-61 system used in this investigation operates within these principles. However, the EM-61 TDEM system can discriminate between moderately conductive earth materials and very conductive metallic targets. The EM-61 consists of a portable coincident loop time domain transmitter and receiver with a 0.5-meter by 1.0-meter coil system. The EM-61 generates 150 pulses per second and measures the response from the ground after transmission or between pulses. The secondary EM responses from metallic targets are of longer duration than those created by conductive earth materials. By recording the later time EM arrivals, only the response from metallic targets is measured, rather than the field generated by the earth material.

4.1.3 Field Procedures

The GPR and TDEM field investigation was performed at Parcel #057 on March 17, 2010. The extent of the investigation covers only the proposed ROW indicated by NCDOT. A GPR system time range setting of 90 nanoseconds (ns) was used during the entire investigation. This range was determined after a series of test lines were conducted to evaluate the GPR response in the local geologic section. A preliminary interpretation of the GPR data was conducted in the field and potential USTs were marked on the ground. Following the completion of the fieldwork, the data were post-processed and analyzed in more detail. GPR data processing typically included band pass filtering, background removal, horizontal smoothing, and gain adjustments.

TDEM was also used to scan the project site. Electromagnetic anomalies indicative of buried metallic objects were marked in the field.

GEL Engineering of NC, Inc. an Affiliate of The GEL Group, Inc.

fc: ncdt00110

It should be noted that "One Call" underground utility locations had been performed within the northeasterly ROW of Piney Green Road and the westerly ROW of Wolf Swamp Road at Parcel #057 prior to the initiation of the preliminary site assessment field activities at the site. Underground utilities were marked by "One Call" within both ROWs at Parcel #057.

As shown on Figure 4, no EM or GPR anomalies indicating the potential presence of USTs were identified; therefore, no USTs are suspected to be present in the subsurface of the investigation area.

4.2 Subsurface Soil Investigation at Parcel #057

To determine the presence or absence of impact to subsurface soil by constituents of concern, GEL collected soil samples from six subsurface soil borings, S16-1 through S16-6, at Parcel #057 on March 23, 2010, for analysis of total petroleum hydrocarbon indicator parameters. The soil borings were constructed within the NCDOT proposed ROWs of Piney Green Road and Wolf Swamp Road, as shown on Figure 2 and in the photographs in Appendix III. The longitude and latitude coordinates for the boring locations are listed in the table below.

All borings were advanced to a total depth of 8 feet bls. Soil samples were collected at 3-4 feet and 7-8 feet bls from each borehole. All soil samples were inspected for indications of impact by constituents of concern, including petroleum hydrocarbons, such as odors, discoloration, or visible sheen. This sampling was accomplished using direct push technology (DPT) provided by Regional Probing Services of Wake Forest, North Carolina (Regional Probing). Soil boring lithologic logs are attached as Appendix I of this document.

The soil samples were screened for the presence of organic vapors using a portable photoionization detector (PID). The PID measures the concentration of organic compounds in the vapor space above a soil sample resulting from volatilization of organic compounds contained in the soil. To screen the soils, each sample was placed in a clean, resealable polyethylene bag. The bag was sealed, and the sample was allowed to equilibrate for approximately 5 minutes, after which time a small opening was made in the bag. The probe of the PID was then inserted into the bag, and the airspace above the soil was screened for organic vapors.

To assess the subsurface soil quality, one soil sample was collected from each soil boring at the sampled depth interval with the highest PID reading and submitted for laboratory analysis. The depth intervals and PID measurements of the collected soil samples submitted to the laboratory for analysis are listed below.

Summary of Location Data and PID Measurements for Soil Samples Collected for Analysis at Parcel No. 057

| Soil Boring | Depth Interval of Soil Sample Collected for Analysis (feet bls) | PID Reading (ppm) | Latitude/Longitude (NAD83) |
|----------------|---|-------------------------|-------------------------------|
| S16-1 | 3-4 | 0.0 | 34°46'39.54"N / 77°22'08.52"W |
| S16-2 | 7-8 | 0.0 | 34°46'39.00"N / 77°22'07.80"W |
| S16-3 | 3-4 | 0.0 | 34°46'38.70"N / 77°22'07.32"W |
| S16-4 | 7-8 | 0.0 | 34°46'38.28"N / 77°22'06.90"W |
| S16-5 | 7-8 | 0.3 | 34°46'38.52"N / 77°22'06.48"W |
| S16-6 | 7-8 | 0.0 | 34°46'38.88"N / 77°22'06.66"W |

Notes:

- 1) Coordinates are based on North American Datum of 1983 (NAD83)
- 2) bls = below land surface
- 3) PID = photoionization detector
- 4) ppm = parts per million

Following completion of the soil sampling activities, all borings were abandoned by filling the boreholes with soil cuttings and hydrated bentonite. Soil samples were submitted to SGS Laboratories, Inc. in Wilmington, North Carolina (North Carolina Certification No. 481) for analysis of diesel range organics (DRO) by EPA Method 8015 with EPA Method 3545 sample preparation, and gasoline range organics (GRO) by EPA Method 8015 with EPA Method 5035A/5030B sample preparation. The analytical results are summarized in the following table and are included on the Certificates of Analysis provided in Appendix II.

Summary of Analytical Results for Soil Samples

| Soil Sample | Depth Interval of Soil Sample Collected for Analysis (feet bls) | DRO | GRO |
|---------------------|---|------|-----|
| S16-1-4 | 3-4 | 11.4 | BQL |
| S16-2-8 | 7-8 | BQL | BQL |
| S16-3-4 | 3-4 | BQL | BQL |
| S16-4-8 | 7-8 | BQL | BQL |
| S16-5-8 | 7-8 | BQL | BQL |
| S16-6-8 | 7-8 | BQL | BQL |
| NCDENR Action Level | | 10* | 10 |

Notes:

- 1) BQL = Below Quantitation Limit
- 2) Concentrations shown are in milligram per kilogram (mg/kg).
- 3) **Bold** = detected concentration above the NCDENR action level
- 4) * = Recommended action level for DRO. Currently the enforced NCDENR action level is 40 mg/kg.

GRO was not detected in any of the seven soil samples collected at the site, and DRO was detected in only one sample, S16-1-4, at a concentration of 11.4 milligrams per kilogram (mg/kg), which exceeds the recommended North Carolina Department of Environment and Natural Resources (NCDENR) action level for DRO (10 mg/kg). The DRO exceedance in boring S16-1 was for a soil sample collected in the uppermost 3 to 4 feet below land surface, and is most likely the result of incidental minor spills adjacent to boring S16-1 from vehicular traffic on Piney Green Road. Analysis of the soil for petroleum hydrocarbon constituents, including volatile organic compounds (VOCs) and polynuclear aromatic hydrocarbons (PAHs), would be needed to confirm the presence or absence of soil impact.

It is estimated that there is an approximate total volume of 21 cubic yards of impacted soil (DRO >10 mg/kg) in the vicinity of boring S16-1, based on the following assumed area (as shown on Figure 2) and depth of impacted soil:

• S16-1: 70 sq. feet x 8 feet (assumed depth to the water table) = 560 cubic feet = 21 cubic yards

5.0 Conclusions and Recommendations

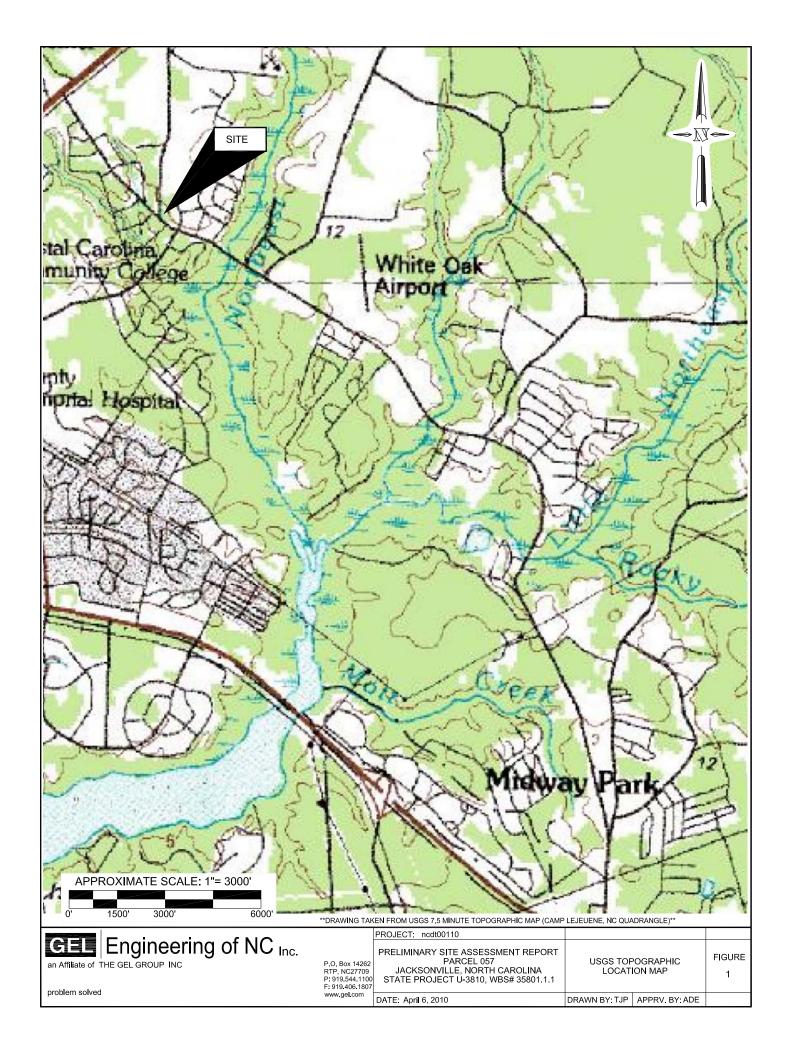
GEL performed a preliminary site assessment within the NCDOT proposed ROWs of Piney Green Road and Wolf Swamp Road adjacent to Parcel #057 that included a geophysical survey, and the collection and analysis of soil samples. No subsurface anomalies were identified during the geophysical investigation, and it has been concluded GEL Engineering of NC, Inc. an Affiliate of The GEL Group, Inc.

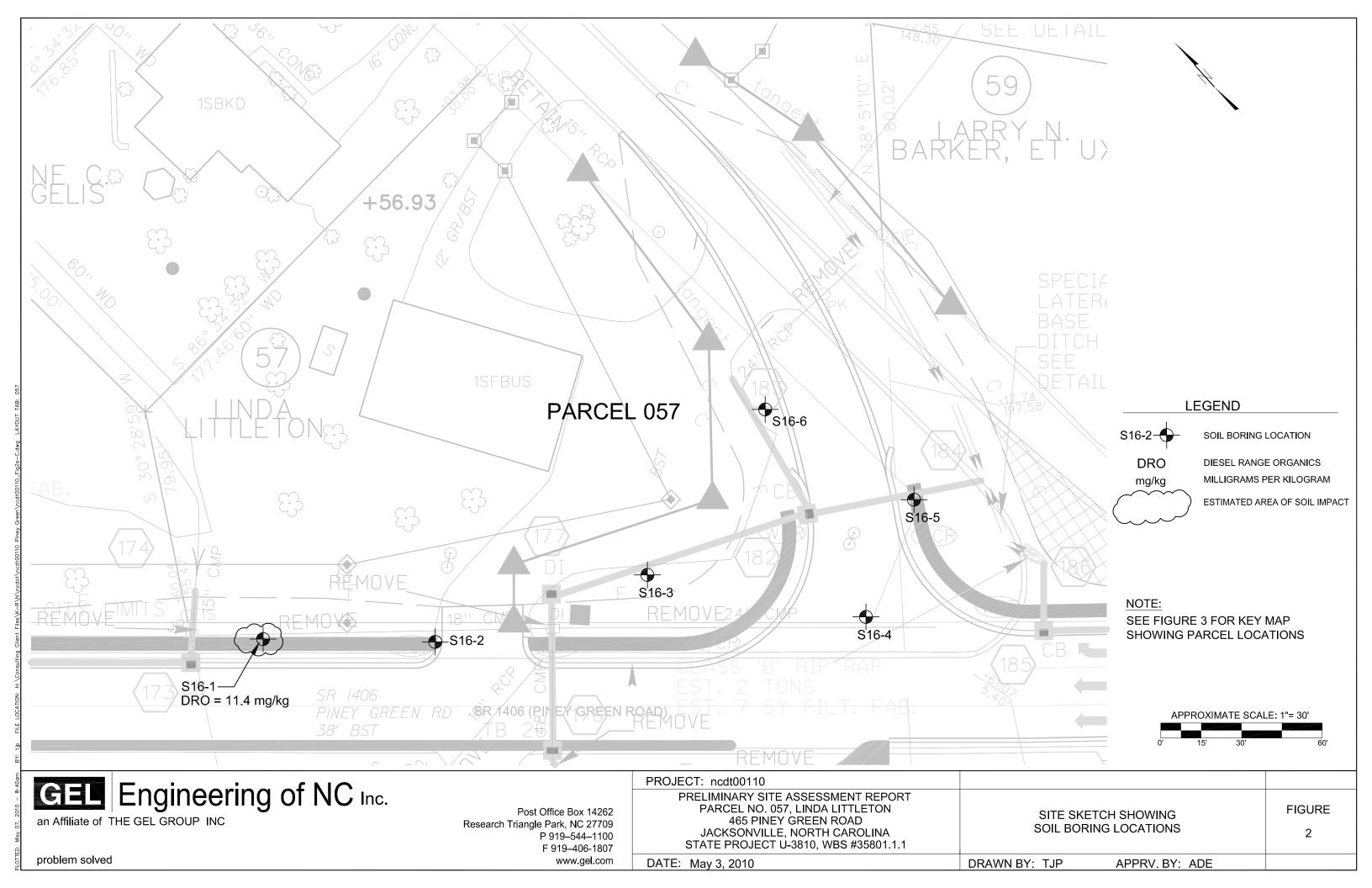
fc: ncdt00110

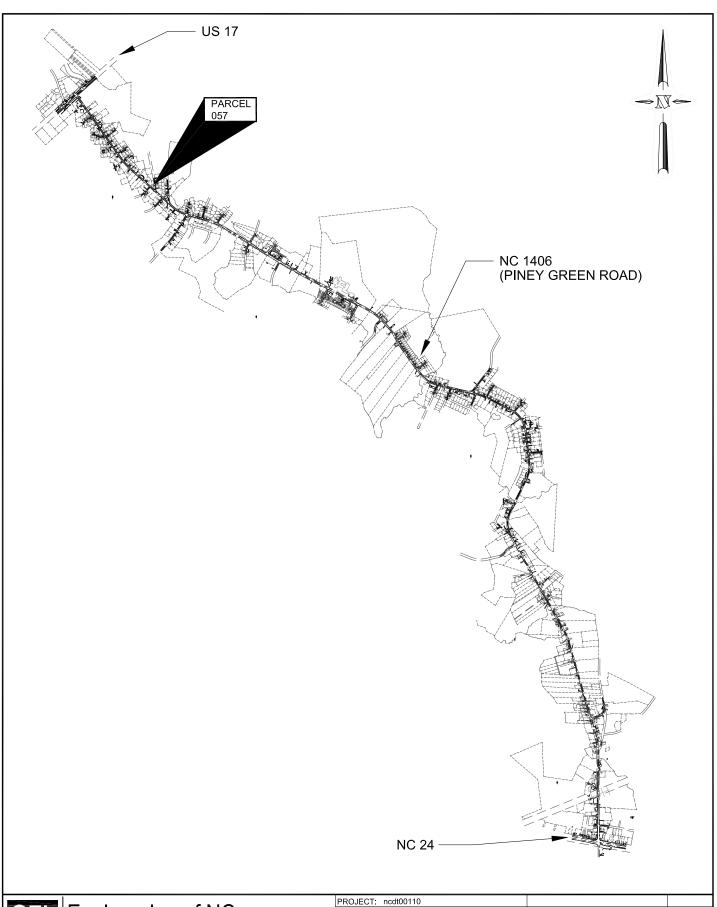
that there are no known, probable, or possible USTs present within the NCDOT proposed ROWs of Piney Green Road and Wolf Swamp Road adjacent to the site.

Soil samples were collected for analysis from six borings constructed within the NCDOT proposed northeasterly ROW of Piney Green Road and proposed westerly ROW of Wolf Swamp Road adjacent to Parcel #057. The soil samples were analyzed for DRO and GRO. Analytical results for a soil sample collected from one soil boring, S16-1, indicated that the detected DRO concentration slightly exceeded the NCDENR recommended DRO action level of 10 mg/kg. Therefore, this analytical result is indicative of soil impact. However, analysis of the soil for petroleum hydrocarbon constituents such as VOCs and PAHs would be needed to confirm the soil impact. The total estimated quantity of impacted soil (DRO >10 mg/kg) at the subject site is approximately 21 cubic yards in a localized area encompassing soil boring S16-1.

Based on the data generated from this investigation, there is no evidence that a significant release(s) of constituents of concern has occurred within the NCDOT proposed ROW at the subject site. No additional environmental investigation of the site soil is recommended at this time. However, it is recommended that confirmation soil samples be collected and analyzed for petroleum hydrocarbon constituents (including VOCs and PAHs) following any planned excavation in the vicinity of boring S16-1 in order to confirm the presence or absence of soil impact from petroleum hydrocarbons.







Engineering of NC Inc.

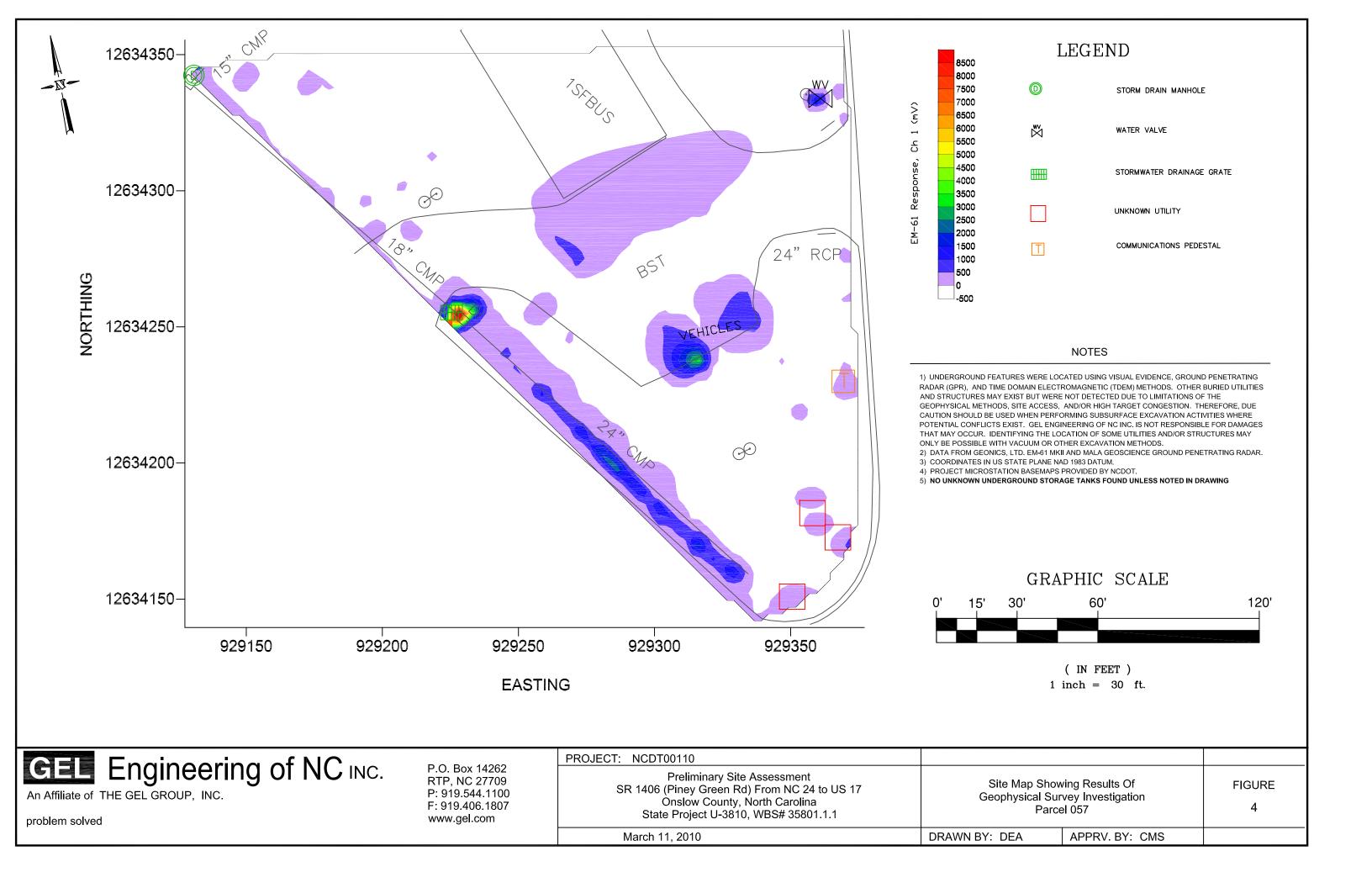
P.O. Box 14262 RTP, NC 27709 P: 919.544.1100 F: 919.406.1807 www.gel.com

PRELIMINARY SITE ASSESSMENT REPORT PARCEL 057 JACKSONVILLE, NORTH CAROLINA STATE PROJECT U-3810, WBS# 35801.1.1

KEY MAP SHOWING PARCEL LOCATION

FIGURE 3

DRAWN BY: TJP | APPRV. BY: ADE DATE: April 6, 2010



APPENDIX I SOIL BORING LITHOLOGIC LOGS

Boring/Well No.: 516-1 Date Started: 3/23/10 Date Completed: 3/23/10

| No. | Depth Interval | Blow Counts | PID (ppm) | Soil Description | Soil Type |
|-----|-------------------|----------------|-----------|---|-----------|
| 1 | 0-4 | ~ | 0.0 | Grass Mat, Brown Silly Sand, Moist - Wet | |
| 2 | ય-વ | - | 0.0 | " Brn - Lt. Gray Silty Fine Sand, West | |
| 3 | | | | | |
| 4 | | | | | |
| 5 | | | | | |
| 6 | | | | | |
| 7 | | | | | |
| 8 | | | | | |
| 9 | | | | | |
| 10 | | | | | |
| 11 | | | | | |
| 12 | | | | | |

Notes:

1) 4-foot continuous cores using DPT..

340 46.656 N 770 22.442 W 143 142



Boring/Well No.: 516-2
Date Started: 3/23/10
Date Completed: 3/23/10

| | No. | Depth Interval | Blow Counts | PID (ppm) | Soil Description | Soil Type |
|----------|-----|-------------------|----------------|--------------|--|-----------|
| | 1 | 0.4 | _ | 0.0 | Guess Mat, Bon Tom Organic Sity Sand, Mai Ben Sandy Clay, Moist | st |
| 1755 | 2 | 4-8 | - | 0.0 | Gray Clayey Sand Wet | |
| | 3 | | | | l (' | |
| 1 | 4 | | | | | |
| | 5 | | | | 3 | |
| | 6 | | | | | |
| <u>.</u> | 7 | | | | | |
| | 8 | | | | | |
| | 9 | | | | | |
| | 10 | | | | | |
| | 11 | | | | | |
| | 12 | | | | | |

Notes:

1) 4-foot continuous cores using DPT..

34° 46. 650 N 77° 22. 128 W 130

Boring/Well No.: 516-3
Date Started: 3/23/10
Date Completed: 3/23/10

| | No. | Depth Interval | Blow Counts | PID (ppm) | Soil Description | Soil Type |
|------|-----|-------------------|----------------|--------------|---|-----------|
| * | 1 | 0.4 | <u>L</u> | 0.0 | Grass Mat, Branie Silty Sand, Moist Tan Sandy Clay | |
| 1410 | 2 | 4-8 | | 0.0 | Tom Brown Sandy Clay, Mist | |
| | 3 | | | | | |
| | 4 | | | | | |
| | 5 | | | | | |
| | 6 | | | | | |
| | 7 | | | | | |
| | 8 | | | | | |
| | 9 | | | | | |
| | 10 | | | | | |
| | 11 | | | | | |
| ju- | 12 | | | | | |

Notes:

1) 4-foot continuous cores using DPT..

34° 46.645 N 77° 22. 122W

Boring/Well No.: 516-11 Date Started: 3/22

3/23 10 3/23/10

Date Completed:

| | No. | Depth Interval | Blow Counts | PID (ppm) | Soil Description | Soil Type |
|------|-----|-------------------|----------------|--------------|---|-----------|
| 1620 | 1 | 0-4 | _ | 0.0 | Organic, DK Bin 5: ity Sand & Town Sandy Clay, Maist Drk Bin Clayey Sand, Krist- | Wet |
| 102 | 2 | 4-9 | | 0.0 | Brn Tan Clayey Sand, Tan Sandy Clay, Maist | |
| | 3 | | | | | |
| | 4 | | | | | |
| | 5 | | | | | |
| | 6 | | | | | |
| | 7 | | | | | |
| | 8 | | | | | |
| | 9 | | | | | |
| | 10 | | | | | |
| - 1 | 11 | | | | | |

Notes:

12

1) 4-foot continuous cores using DPT..

340 46.638 N 77° 22.115 W

Boring/Well No.: \$16-5 Date Started: 3/23/10 Date Completed: 3/23/10

| | No. | Depth Interval | Blow Counts | PID (ppm) | Soil Description | Soil Type |
|-----|-----|-------------------|----------------|--------------|--|-----------|
| P30 | 1 | 0-4 | _ | 0.0 | Bin Organic Silty Sand, Moret - Bin Clayer Sand, Orange Bin, Tan Sandy Clay | Most |
| × | 2 | 4-8 | - | 0.3 | 11, Lt. Gray, Tan Sandy Clay, Moist-in | et |
| | 3 | | | | | |
| | 4 | | | | | |
| | 5 | | | | | |
| | 6 | | | | | |
| | 7 | | | | | |
| | 8 | | | | | |
| | 9 | | | | | |
| | 10 | | | | | |
| | 11 | | | | | |
| | 12 | | | | | |

Notes:

1) 4-foot continuous cores using DPT..

34°46.642 N 77° 22.105 W

Boring/Well No.: 516-6
Date Started: 3/23/10
Date Completed: 3/23/10

1540

| No. | Depth Interval | Blow Counts | PID (ppm) | Soil Description | Soil Type |
|-----|-------------------|----------------|--------------|---|-----------|
| 1 | 0-4 | _ | 0.0 | Grassmat, Organics Silty Sand, Brn, | |
| 2 | 4-8 | 1 | 0.0 | Brn Sandy Silt, Wet Tan Clayey Sand, Wet | |
| 3 | | | | () | |
| 4 | | | | | |
| 5 | | | | | |
| 6 | | | | | |
| 7 | | | | | |
| 8 | | | | | |
| 9 | | | | | |
| 10 | | | | | |
| 11 | | | | | |
| 12 | | | | | |

Notes:

1) 4-foot continuous cores using DPT..

340 46.648 N 770 22.111 W

APPENDIX II

CERTIFICATES OF ANALYSIS AND CHAIN OF CUSTODY RECORD FOR SOIL SAMPLES



Mr. Andrew Eyer GEL Engineering of NC, Inc. PO Box 14262 RTP NC 27709

Report Number: G341-617

Client Project: U-3810/NCDOT 001100

Dear Mr. Eyer:

Enclosed are the results of the analytical services performed under the referenced project. The samples are certified to meet the requirements of the National Environmental Laboratory Accreditation Conference Standards. Copies of this report and supporting data will be retained in our files for a period of five years in the event they are required for future reference. Any samples submitted to our laboratory will will be retained for a maximum of thirty (30) days from the date of this report unless other arrangements are requested.

If there are any questions about the report or the services performed during this project, please call SGS at (910) 350-1903. We will be happy to answer any questions or concerns which you may have.

Thank you for using SGS Environmental Services for your analytical services. We look forward to working with you again on any additional analytical needs which you may have.

Sincerely,

SGS Environmental Services, Inc.

Project-Manager

Lori Lockamy

List of Reporting Abbreviations And Data Qualifiers

B = Compound also detected in batch blank

BQL = Below Quantification Limit (RL or MDL)

DF = Dilution Factor

Dup = Duplicate

D = Detected, but RPD is > 40% between results in dual column method.

E = Estimated concentration, exceeds calibration range.

J = Estimated concentration, below calibration range and above MDL

LCS(D) = Laboratory Control Spike (Duplicate)

MDL = Method Detection Limit

MS(D) = Matrix Spike (Duplicate)

PQL = Practical Quantitation Limit

RL/CL = Reporting Limit / Control Limit

RPD = Relative Percent Difference

UJ = Target analytes with recoveries that are 10% < %R < LCL; # of MEs are allowable and compounds are not detected in the sample.

mg/Kg = milligram per kilogram, ppm, parts per million

μg/kg = micrograms per kilogram, ppb, parts per billion

mg/L = milligram per liter, ppm, parts per million

 μ g/L = micrograms per liter, ppb, parts per billion

% Rec = Percent Recovery

% Soilds = Percent Solids

Special Notes:

- 1) Metals and mercury samples are digested with a hot block; see the standard operating procedure document for details.
- 2) Uncertainty for all reported data is less than or equal to 30 percent.

MI34.021808.4

Results for Total Petroleum Hydrocarbons by GC/FID 8015

Client Sample ID: S16-1-4

Client Project ID: U-3810/NCDOT 001100

Lab Sample ID: G341-617-36A

Lab Project ID: G341-617 Report Basis: Dry Weight Analyzed By: BAO

Date Collected: 3/23/2010 17:45

Date Received: 3/24/2010

Matrix: Soil Solids 76.78

| Analyte | Result | RL | | Units | Dilution Factor | Date Analyzed |
|-------------------------|--------|--------------|----------------|------------------|--------------------|----------------------|
| Gasoline Range Organics | BQL | 5.27 | | mg/Kg | 1 | 03/30/10 14:50 |
| Surrogate Spike Results | | Added 100 | Result 94.5 | Recovery 94.5 | Flag | Limits 70-130 |
| BFB | | 100 | 54.5 | 0 -1.0 | | |

Comments:

Batch Information

Analytical Batch: VP033010
Analytical Method: 8015
Instrument ID: GC4

Analyst: BAO

Prep Method: 5035 Initial Wt/Vol: 7.42 g Final Volume: 5 mL

Analyst: BHO

Reviewed By: GRO.XLS

NC Certification #481

Results for Total Petroleum Hydrocarbons by GC/FID 8015

Client Sample ID: S16-1-4

Client Project ID: U-3810/NCDOT 001100

Lab Sample ID: G341-617-36D

Lab Project ID: G341-617

Date Collected: 3/23/2010 17:45

Date Received: 3/24/2010

Matrix: Soil Solids 76.78

Report Basis: Dry Weight

| Parameter | Result | RL | Units | Dilution Factor | Date Analyzed |
|-------------------------|--------|----------------|-----------------------------|-------------------------|-----------------------------|
| Diesel Range Organics | 11.4 | 7.62 | mg/Kg | 1 | 03/26/10 14:27 |
| Surrogate Spike Results | | Spike Added | Control Limits 40-140 | Spike Result 27.5 | Percent Recovery 68.7 |
| OTP | | 40 | 40-140 | 21.0 | 00.1 |

Comments:

Batch Information

Analytical Batch: EP032610 Analytical Method: 8015 Instrument: GC6

Analyst: DTF

Prep batch: 16276 Prep Method: 3541 Prep Date: 03/25/10 Initial Prep Wt/Vol: 34.18 G Prep Final Vol: 10 mL



Page 150 of 177

NC Certification #481

N.C. Cortification #481

Results for Total Petroleum Hydrocarbons by GC/FID 8015

Client Sample ID: S16-2-8

Client Project ID: U-3810/NCDOT 001100

Lab Sample ID: G341-617-37A

Lab Project ID: G341-617 Report Basis: Dry Weight Analyzed By: BAO

Date Collected: 3/23/2010 17:55

Date Received: 3/24/2010

Matrix: Soil Solids 82.78

| Analyte | Result | RL | | Units | Dilution Factor | Date Analyzed |
|-------------------------|--------|-------|--------|----------|--------------------|------------------|
| Gasoline Range Organics | BQL | 5.03 | | mg/Kg | 1 | 03/30/10 15:17 |
| Surrogate Spike Results | | Added | Result | Recovery | Flag | Limits |
| BFB | | 100 | 94.8 | 94.8 | | 70-130 |
| Comments: | | | | | | |

Batch Information

Analytical Batch: VP033010 Analytical Method: 8015 Instrument ID: GC4

Analyst: BAO

Prep Method: 5035 Initial Wt/Vol: 7.21 g Final Volume: 5 mL

Analyst: BAO

Reviewed By:

NC Certification #481

Page 111 of 177

Results for Total Petroleum Hydrocarbons by GC/FID 8015

Client Sample ID: S16-2-8

Client Project ID: U-3810/NCDOT 001100

Lab Sample ID: G341-617-37D

Lab Project ID: G341-617

Date Collected: 3/23/2010 17:55

Date Received: 3/24/2010

Matrix: Soil

Solids 82.78

Report Basis: Dry Weight

| Parameter | Result | RL | Units | Dilution Factor | Date Analyzed |
|-------------------------|--------|----------------|-------------------|--------------------|---------------------|
| Diesel Range Organics | BQL | 7.06 | mg/Kg | 1 | 03/26/10 14:55 |
| Surrogate Spike Results | | Spike Added | Control Limits | Spike Result | Percent Recovery |
| OTP | | 40 | 40-140 | 36.7 | 91.7 |

Comments:

Batch Information

Analytical Batch: EP032610 Analytical Method: 8015

Instrument: GC6

Analyst: DTF

Prep batch: 16276 Prep Method: 3541 Prep Date: 03/25/10 Initial Prep Wt/Vol: 34.23 G

Prep Final Vol: 10 mL

Analyst:

Page 160 of 177

NC Certification #481

N.C. Cartification #481

Results for Total Petroleum Hydrocarbons by GC/FID 8015

Client Sample ID: S16-3-4

Client Project ID: U-3810/NCDOT 001100

Lab Sample ID: G341-617-38A Lab Project ID: G341-617

Report Basis: Dry Weight

Analyzed By: BAO

Date Collected: 3/23/2010 18:10

Date Received: 3/24/2010

Matrix: Soil

Solids 78.63

| Analyte | Result | RL | | Units | Dilution Factor | Date Analyzed |
|-------------------------|--------|-------|--------|----------|--------------------|------------------|
| Gasoline Range Organics | BQL | 5.90 | | mg/Kg | 1 | 03/30/10 15:43 |
| Surrogate Spike Results | | Added | Result | Recovery | Flag | Limits |
| BFB | | 100 | 97.5 | 97.5 | | 70-130 |

Comments:

Batch Information

Analytical Batch: VP033010 Analytical Method: 8015 Instrument ID: GC4 Analyst: BAO Prep Method: 5035 Initial Wt/Vol: 6.47 g Final Volume: 5 mL

Analyst: BAO

Reviewed By:

NC Certification #481

Results for Total Petroleum Hydrocarbons by GC/FID 8015

Client Sample ID: S16-3-4

Client Project ID: U-3810/NCDOT 001100

Lab Sample ID: G341-617-38E

Lab Project ID: G341-617

Date Collected: 3/23/2010 18:10

Date Received: 3/24/2010

Matrix: Soil

Solids 78.63

Report Basis: Dry Weight

| Parameter | Result | RL | Units | Dilution Factor | Date Analyzed |
|-----------------------------|--------|----------------------|-----------------------------|-------------------------|-----------------------------|
| Diesel Range Organics | BQL | 7.81 | mg/Kg | 1 | 03/30/10 17:05 |
| Surrogate Spike Results OTP | | Spike Added 40 | Control Limits 40-140 | Spike Result 27.9 | Percent Recovery 69.9 |

Comments:

Batch Information

Analytical Batch: EP033010 Analytical Method: 8015 Instrument: GC6

Analyst: DTF

Prep batch: 16288 Prep Method: 3541 Prep Date: 03/26/10 Initial Prep Wt/Vol: 32.55 G Prep Final Vol: 10 mL

Analyst: FX

Reviewed By: DRO.XLS

Results for Total Petroleum Hydrocarbons by GC/FID 8015

Client Sample ID: S16-4-8

Client Project ID: U-3810/NCDOT 001100

Lab Sample ID: G341-617-39A

Lab Project ID: G341-617 Report Basis: Dry Weight Analyzed By: BAO

Date Collected: 3/23/2010 18:20

Date Received: 3/24/2010

Matrix: Soil Solids 83.52

| Analyte | Result | RL | | Units | Dilution Factor | Date Analyzed |
|-------------------------|--------|-------|--------|----------|--------------------|------------------|
| Gasoline Range Organics | BQL | 4.66 | | mg/Kg | 1 | 03/30/10 16:10 |
| Surrogate Spike Results | | Added | Result | Recovery | Flag | Limits |
| BFB | | 100 | 98.8 | 98.8 | | 70-130 |

Comments:

Batch Information

Analytical Batch: VP033010 Analytical Method: 8015 Instrument ID: GC4 Analyst: BAO Prep Method: 5035 Initial Wt/Vol: 7.71 g Final Volume: 5 mL

Analyst: BAO

Reviewed By: GROXLS

NC Certification #481

N.C. Cartification #481

Results for Total Petroleum Hydrocarbons by GC/FID 8015

Client Sample ID: S16-4-8

Client Project ID: U-3810/NCDOT 001100

Lab Sample ID: G341-617-39E

Lab Project ID: G341-617

Date Collected: 3/23/2010 18:20

Date Received: 3/24/2010

Matrix: Soil

Solids 83.52

Report Basis: Dry Weight

| Parameter | Result | RL | Units | Dilution Factor | Date Analyzed |
|-----------------------------|--------|----------------------|-----------------------------|-------------------------|-----------------------------|
| Diesel Range Organics | BQL | 7.02 | mg/Kg | 1 | 03/26/10 15:23 |
| Surrogate Spike Results OTP | | Spike Added 40 | Control Limits 40-140 | Spike Result 36.5 | Percent Recovery 91.2 |

Comments:

Batch Information

Analytical Batch: EP032610 Analytical Method: 8015

Instrument: GC6 Analyst: DTF Prep batch: 16276 Prep Method: 3541 Prep Date: 03/25/10 Initial Prep Wt/Vol: 34.12 G

Prep Final Vol: 10 mL

Analyst: FX

Reviewed By: DRO.XL

Results for Total Petroleum Hydrocarbons by GC/FID 8015

Client Sample ID: S16-5-8

Client Project ID: U-3810/NCDOT 001100

Lab Sample ID: G341-617-40A

Lab Project ID: G341-617 Report Basis: Dry Weight Analyzed By: BAO

Date Collected: 3/23/2010 18:30

Date Received: 3/24/2010

Matrix: Soil Solids 82.29

| Analyte | Result | RL | | Units | Dilution Factor | Date Analyzed |
|-------------------------|--------|-------|--------|----------|--------------------|------------------|
| Gasoline Range Organics | BQL | 5.11 | | mg/Kg | 1 | 03/30/10 16:37 |
| Surrogate Spike Results | | Added | Result | Recovery | Flag | Limits |
| BFB | | 100 | 98.4 | 98.4 | | 70-130 |

Comments:

Batch Information

Analytical Batch: VP033010 Analytical Method: 8015 Instrument ID: GC4

Analyst: BAO

Prep Method: 5035 Initial Wt/Vol: 7.14 g Final Volume: 5 mL

Analyst: BAO

Reviewed By: GRO.XLS

NC Certification #481

Results for Total Petroleum Hydrocarbons by GC/FID 8015

Client Sample ID: S16-5-8

Client Project ID: U-3810/NCDOT 001100

Lab Sample ID: G341-617-40G Lab Project ID: G341-617 Date Collected: 3/23/2010 18:30

Date Received: 3/24/2010

Matrix: Soil Solids 82.29

Report Basis: Dry Weight

| Parameter | Result | RL | Units | Dilution Factor | Date Analyzed |
|-----------------------------|--------|----------------------|-----------------------------|-------------------------|-----------------------------|
| Diesel Range Organics | BQL | 7.31 | mg/Kg | 1 | 03/26/10 15:52 |
| Surrogate Spike Results OTP | | Spike Added 40 | Control Limits 40-140 | Spike Result 35.1 | Percent Recovery 87.8 |

Comments:

Batch Information

Analytical Batch: EP032610 Analytical Method: 8015 Instrument: GC6 Analyst: DTF Prep batch: 16276 Prep Method: 3541 Prep Date: 03/25/10 Initial Prep Wt/Vol: 33.26 G Prep Final Vol: 10 mL



Reviewed By: DRO.XLS

Results for Total Petroleum Hydrocarbons by GC/FID 8015

Client Sample ID: S16-6-8

Client Project ID: U-3810/NCDOT 001100

Lab Sample ID: G341-617-41A

Lab Project ID: G341-617 Report Basis: Dry Weight Analyzed By: BAO

Date Collected: 3/23/2010 18:40

Date Received: 3/24/2010

Matrix: Soil

Solids 82.94

| Analyte | Result | RL | | Units | Dilution Factor | Date Analyzed |
|-------------------------|--------|-------|--------|----------|--------------------|------------------|
| Gasoline Range Organics | BQL | 5.23 | | mg/Kg | 1 | 03/30/10 17:04 |
| Surrogate Spike Results | | Added | Result | Recovery | Flag | Limits |
| BFB | | 100 | 97.4 | 97.4 | | 70-130 |

Comments:

Batch Information

Analytical Batch: VP033010
Analytical Method: 8015
Instrument ID: GC4

Analyst: BAO

Prep Method: 5035 Initial Wt/Vol: 6.91 g Final Volume: 5 mL

Analyst: BAO

Reviewed By: GRO.XLS

Results for Total Petroleum Hydrocarbons by GC/FID 8015

Client Sample ID: S16-6-8

Client Project ID: U-3810/NCDOT 001100

Lab Sample ID: G341-617-41D

Lab Project ID: G341-617

Date Collected: 3/23/2010 18:40

Date Received: 3/24/2010

Matrix: Soil

Solids 82.94

Report Basis: Dry Weight

| Parameter | Result | RL | Units | Dilution Factor | Date Analyzed |
|-----------------------------|--------|----------------------|-----------------------------|-------------------------|-----------------------------|
| Diesel Range Organics | BQL | 7.08 | mg/Kg | 1 | 03/29/10 18:50 |
| Surrogate Spike Results OTP | | Spike Added 40 | Control Limits 40-140 | Spike Result 35.9 | Percent Recovery 89.7 |

Comments:

Batch Information

Analytical Batch: EP032910 Analytical Method: 8015

Instrument: GC6

Analyst: DTF

Prep batch: 16288 Prep Method: 3541 Prep Date: 03/26/10 Initial Prep Wt/Vol: 34.06 G Prep Final Vol: 10 mL

Analyst: FX

Page 164 of 177

NC Certification #481



SGS Environmental Services Inc. **CHAIN OF CUSTODY RECORD**

Locations Nationwide

Alaska
New Jersey
North Carolina
West Virginia

Maryland
 New York
 Ohio

www.us.sgs.com

| | 0.000 | GEL Engineering . | of NC, lac | M.C. | | | SGS R | SGS Reference #: | | 19-1he5 | (1)-1 | | | bage | h | 5 |
|------------|----------------------|-------------------------------|------------|------------------------|--------------|-----------------------------|--------|------------------|----------------------|------------------------|---------------|--|--------------|-----------------------------------|------------|--------------------|
| | CONTACT: | Andrew Ever | PHONE N | PHONE NO: 111-323-4828 | 5-4823 | | | ď | Preservatives | \ \ | \ _ _ | | | | - | - |
| | PROJECT: | | | SITE/PWSID#: 025 62 | , N | | | SAMPLE US | Used | _ | McOK | 7 | \uparrow | 7 | \uparrow | _ |
| | REPORTS TO: | | | | | | 00 | | Analysis Required | \ | \ | <u></u> | <u> </u> | <u></u> | \ | _ |
| | 7 | Audres Exer | रु | ade Ogel.com | Com | |)ZH | _ | <u>(E</u> | \ | \ | <u></u> | \ | <u></u> | \ | _ |
| | INVOICE TO: NCDOT | 11. | QUOTE #: | | | | ∢- | =W | _ | \ | _ | \ | _ | _ | _ | _ |
| — (| | w35 # 35801.1.1 | P.O. #: | | | | | Multi | 0 | 0 | <u> </u> | \ | <u></u> | _ | <u> </u> | |
| 7 | LAB NO. | SAMPLE IDENTIFICATION | ATION | DATE | TIME | MATRIX/ MATRIX CODE | | Samples | છેડ | 25 | \ | _ | \ | <u></u> | _ | REMARKS/ LOC ID |
| > | | 515-2-4 | | 3/23/10 | 1455 | 90 | 3 | G | × | × | | | | | | |
| NC | | 515-3-8 | | 1 - | 1505 | 50 | 2 | G | × | × | | | | | | |
| Certi | | 8-4-8 | | × | اكدي | 50 | 2 | Ø | × | · × | | | | | | |
| fication | | 515-5-8 | | | 1525 | 20 | 2 | Ġ | × | × | | | | | | |
| nn #4 | | 8-9-515 | | | 1600 | જ | M | Ğ | × | بح | | | | | | |
| <u>ρ</u> 1 | | 1-1-915 | | | 1745 | 50 | 3 | G | × | × | | | | | | |
| > | | 216-2-8 | | | 1755 | 80 | 3 | Ġ | × | × | | | | | 15.0 | |
| > | | 7-2-915 | | | 1810 | 8 | ~ | G | × | | | | | | | |
| > | | 1516-4-8 | | | 1420 | Sa | 3 | Ğ | × | × | | | | | \dashv | |
| 2 | , s | 8-5-915 | | Ņ | 1830 | 50 | 3 | G A | ٧. | ر پر | | | | | | |
| | | Collected/Relinquished By:(1) | Date / | Time | Received By: | 34: | 502 | | DOD Project? | ject? | YES N | ON | Special D | Special Deliverable Requirements: | quirements | ï |
| | MOST X | Mar | 3/24/10 | 12:40 | July | 2/h | 7 | , | Cooler ID | | | 1 | | | | |
| P | Relinquished By: (2) | By: (2) | Date • | Time / | Received By | 39. | | | Requeste | ed Turnar | round Tim | Requested Turnaround Time and-or Special Instructions: | cial Instruc | tions: | | |
| ana 1 | Relinquished By: (3) | By: (3) | Date | Time | Received By: | 3y: | | | | | | 6 | | | | |
| 76 of | | | | | | | | | Samples | Samples Received Cold? | d Cold? | YES NO | | Chain of Custody Seal: (Circle) | stody Seal | : (Circle) |
| 177 | Relinquished By: (4) | By: (4) | Date | Пте | Received F | Received For Laboratory By: | ry By: | | Temperature °C: | ture C: | Cooler 3,2 | 4.2¢ | | INTACT | BROKEN | ABSENT |
| | in the second second | 1. T. O. S. O. T | | | | | | 1 | | | | | l | | | o lead beginning |

□ 200 W. Potter Drive Anchorage, AK 99518 Tel: (907) 562-2343 Fax: (907) 561-5301 □ 550 Business Drive Wilmington, NC 28405 Tel: (910) 350-1903 Fax: (910) 350-1557

White - Rotained by Lab Pink - Rotained by Client

http://www.sgs.com/terms and conditions.htm



SGS Environmental Services Inc. CHAIN OF CUSTODY RECORD

Locations Nationwide

Alaska
New Jersey
North Carolina
West Virginia

Maryland
 New York
 Ohio

www.us.sgs.com

| | GEL Engineering of NC, Inc. | NC, 10 | , , | | | SGS Re | SGS Reference #: | | 119-1hes | 219- | | page | S 10 C | I |
|----------|-------------------------------|-------------------|---|--------------|-----------------------------|--------|------------------|-----------------------|------------------------|--|-------------|-----------------------------------|---------------------------------|-------------------------|
| 9 | 2 | PHONE N | | 13-8828 | | * | | Preservatives Used | MeoH | = | | | | |
| ~ | U-3818/NCDTO | NCOT 00110 EMAIL: | onstanting of the | Onslow Co | | ± UOZ | COMP Req | Analysis Required | | | | | | |
| | HANNEW EYER INVOICE TO: NEDOT | QUOTE #: | 17 | | | :⊢∢- | | (m) | <u> </u> | _ | <u>_</u> | <u></u> | <u></u> | |
| to | WBS # 35-201.1.1 | P.O. #: | | | | | Multi | | _ | <u></u> | \ | <i>'</i> | _ | |
| | SAMPLE IDENTIFICATION | CATION | DATE | TIME | MATRIX/ MATRIX CODE | - | Samples | P.C. | त्र ह | / / | / | /// | REMARKS/ LOC ID | |
| 1 | 516-6-4 | | 3/23/10 | 0181 | 95 | n | Ĝ | , × | × | | | | | ЗS |
| | \$17-1-4 | | 3/24/10 | _ | 50 | છ | | x x | × | | | | | 1401 |
| | 517-2-4 | | 3/24/10 | 0945 | 50 | 3 | | X | | | | | | tn r |
| | 8-2-215 | | , , | 0955 | 50 | 27 | G | メ | | | | | | Ame |
| | 8-11-116 | | | 5001 | 0\$ | r | g | × | | | | | | eriq |
| | h-5-L15 | | | 10:12 | 50 | М | ত | x x | _ | | | | | a, ir |
| 1 | 8-5-45 | | | 10:25 | 50 | м | b | × | | | | | | 1C. |
| | 8-1-7-8 | | | 10:35 | 50 | ٦ | g | x x | | | | | | |
| 1 1 | h-8-215 | | 7 | 2F:01 | 8 | 2 | 5 | R K | | | | | | |
| e e | Collected/Relinquished By:(1) | Date / | Time | Received By: | By: | 1 | ⊕ | DOD Project? | lot? YES | ON S | Speci | Special Deliverable Requirements: | uirements: | |
| 1 | 00 | 3/240 | 0h:21 | The | - 16 | { | 1 | Cooler ID | | | | | | |
| 8 | Relinquished By: (2) | Date | Time | Received By: | By: ` | | Œ | Requested | Tumarour | Requested Turnaround Time and-or Special Instructions: | Special Ins | tructions: | | |
| be | Relinquished By: (3) | Date | Time | Received By: | By: | | | | | | | | | |
| | | | | | | | 0 | samples F | Samples Received Cold? | old? KES | ON. | Chain of Cus | Chain of Custody Seal: (Circle) | 1 |
| D | Relinquished By: (4) | Date | Time | Received | Received For Laboratory By: | ry By: | - | Temperature °C:_ | $ \mathcal{M} $ | Cooler 2, 4, 2 "C | B | INTACT | BROKEN ABSENT | NT. |
| 1 | | 200 000 1200 | 7 | 1000 | | | 1 | ١ | | | | | White | White - Rotained by Lab |

□ 200 W. Potter Drive Anchorage, AK 99518 Tel: (907) 562-2343 Fax: (907) 561-5301 □ 550 Business Drive Wilmington, NC 28405 Tel: (910) 350-1903 Fax: (910) 350-1557

http://www.sgs.com/terms and conditions.htm

White - Retained by Lab Pink - Retained by Client

APPENDIX III PHOTOGRAPHS SHOWING SOIL BORING LOCATIONS





