

The North Carolina Department of Transportation

Welcomes You to Tonight's Public Hearing!

Open House: 4:00 -6:30 p.m.

Hearing: 7:00 p.m.



BUNCOMBE COUNTY



The North Carolina Department of Transportation

Thanks You for Your Attendance and Input!



NATIONAL ENVIRONMENTAL POLICY ACT (NEPA) STUDY PROCESS

Identify Purpose of and Need for Project

Collect Data on Project Study Area

Analyze Preliminary Alternatives

Select Detailed Study Alternatives

Evaluate Impacts of Detailed StudyAlternatives

Publish Draft Environmental Impact
Statement (EIS)¹

Confirm or Select Preferred Alternative

Publish Final EIS & Record of Decision (ROD)¹


Purchase Right of Way²

Construct Project²

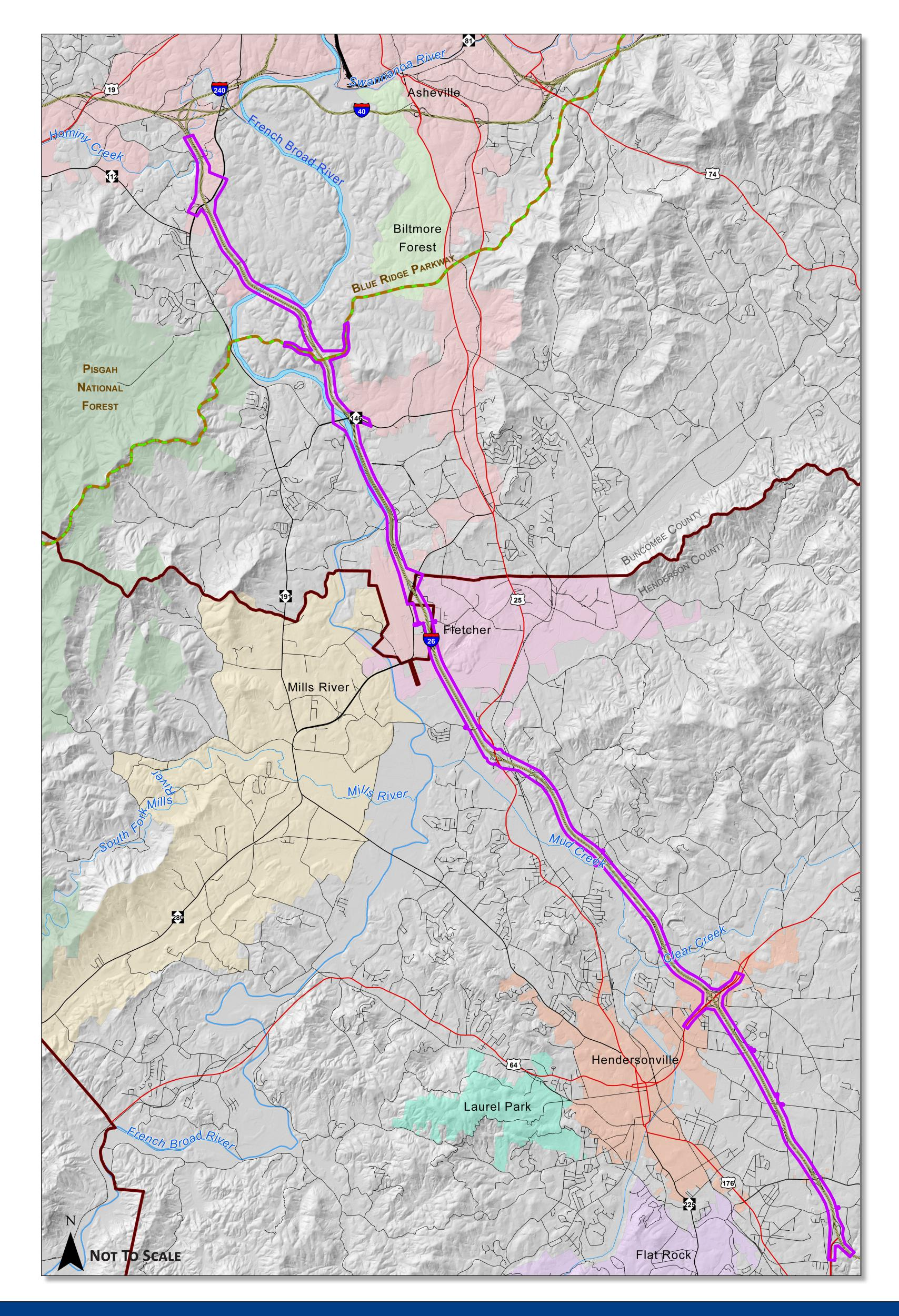
¹Requires Federal Highway Administration approval ²Assuming project approval and availability of funding




Opportunity for Public Input Throughout the Process




PROJECT STUDY AREA







PROJECT STUDY AREA







STIP PROJECT NOS. I-4400/I-4700
I-26 WIDENING
HENDERSON COUNTY
BUNCOMBE COUNTY


VISUALIZATION

PROPOSED BLUE RIDGE PARKWAY BRIDGE (EASTBOUND)









STIP PROJECT NOS. I-4400/I-4700
I-26 WIDENING
HENDERSON COUNTY
BUNCOMBE COUNTY

VISUALIZATION

PROPOSED BLUE RIDGE PARKWAY BRIDGE (WESTBOUND)

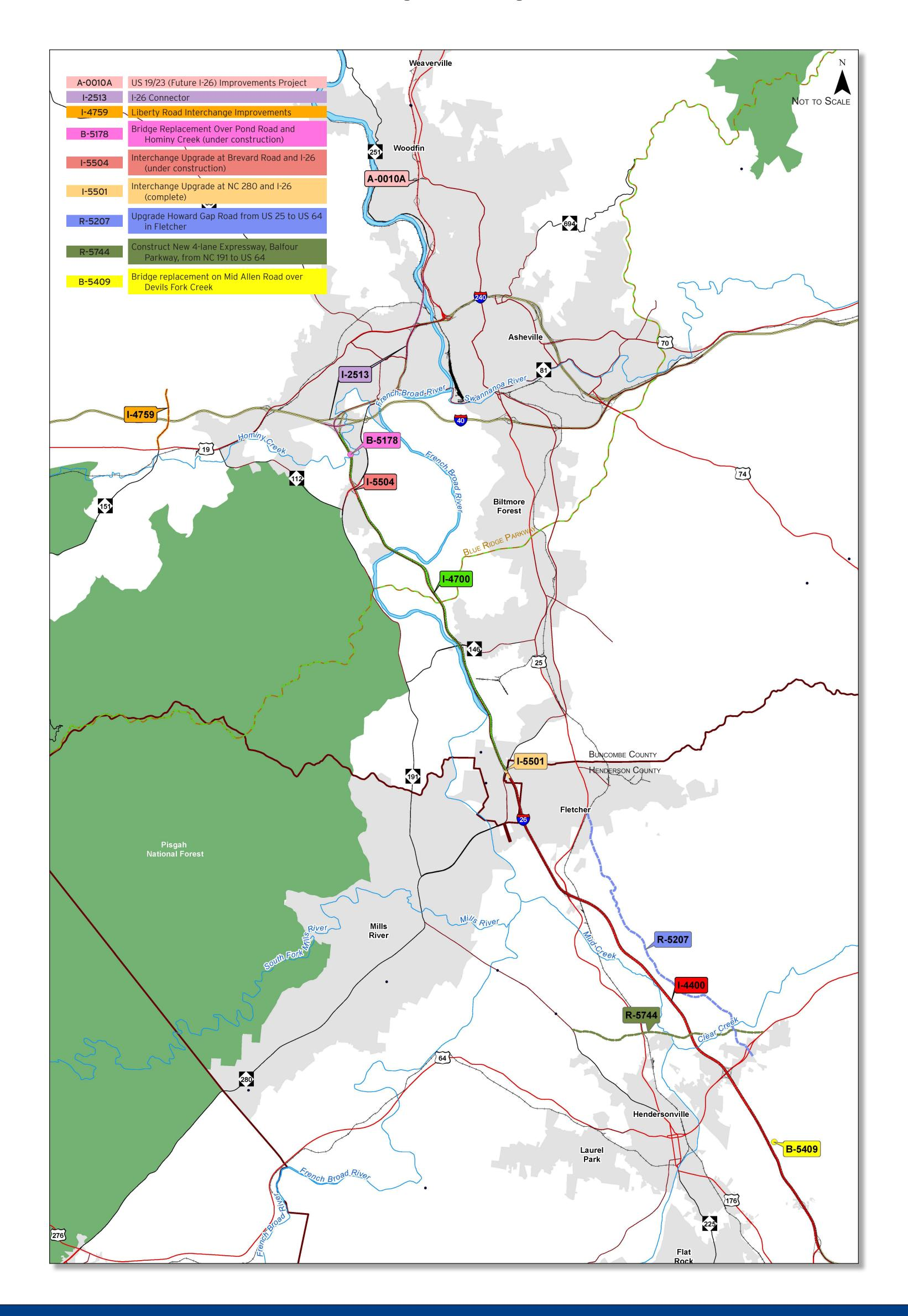








OTHER STATE TRANSPORTATION IMPROVEMENT PROGRAM (STIP) PROJECTS







INTERSTATE

STIP PROJECT NOS. I-4400/I-4700 I-26 WIDENING HENDERSON COUNTY

BUNCOMBE COUNTY



BLUE RIDGE PARKWAY


STIP PROJECTS NOS. I-4400/I-4700 I-26 WIDENING HENDERSON COUNTY BUNCOMBE COUNTY

VISUALIZATION

PROPOSED BLUE RIDGE PARKWAY BRIDGE (SOUTHBOUND FROM I-26)







VISUALIZATION

PROPOSED US 25 (ASHEVILLE HIGHWAY) INTERCHANGE PARTIAL CLOVERLEAF DESIGN



