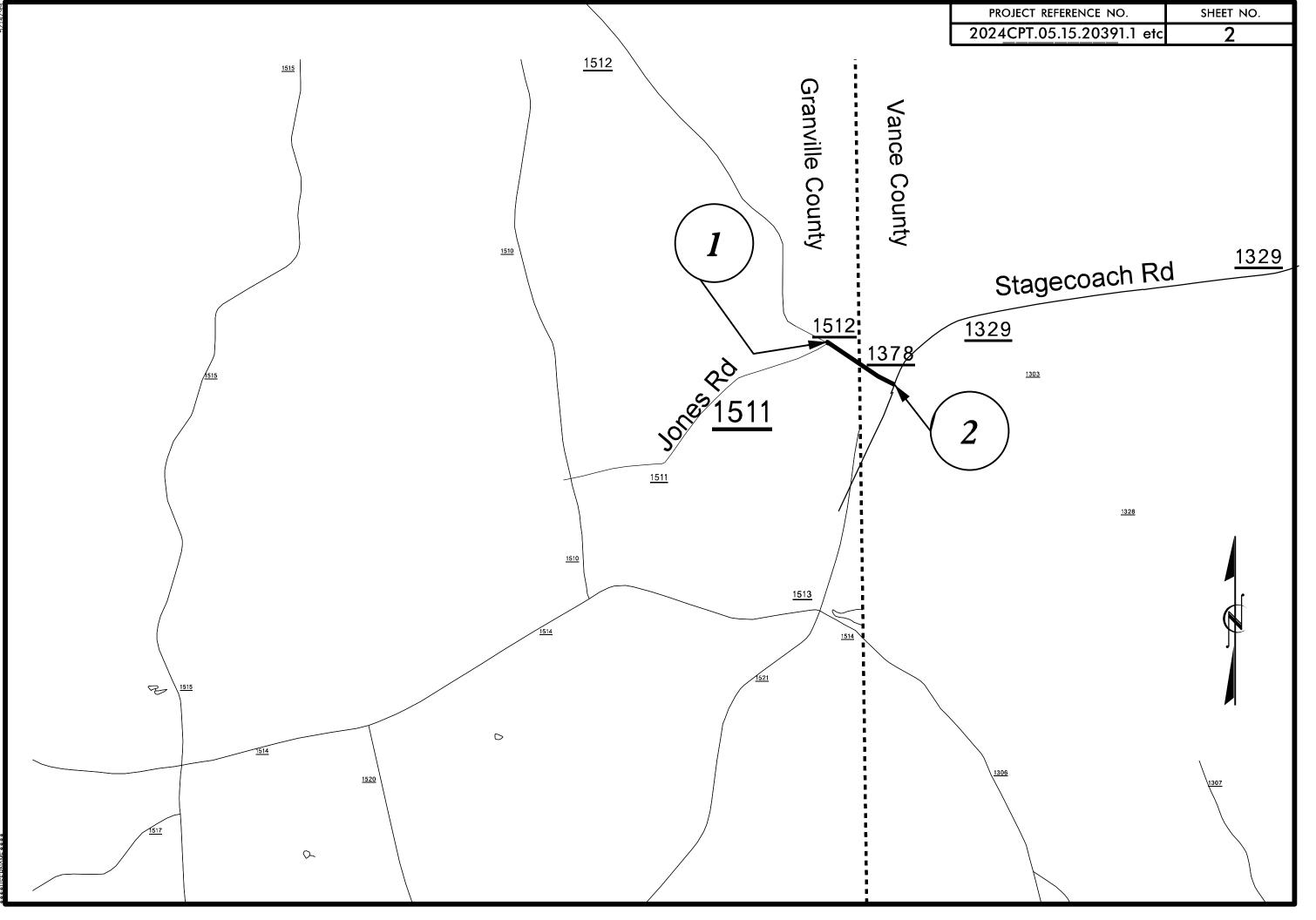
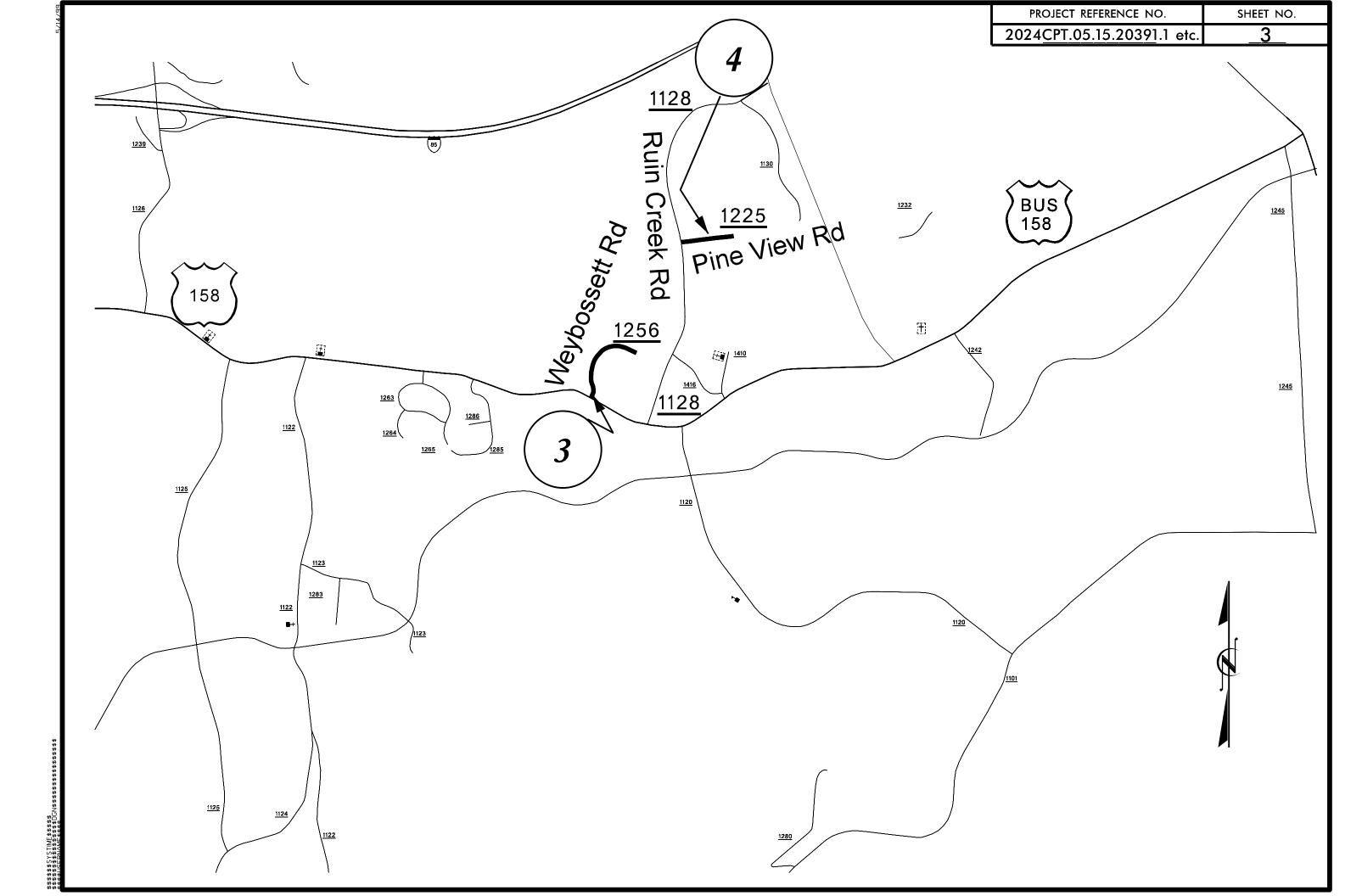


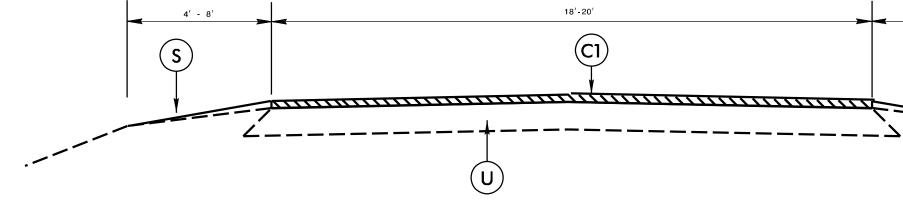
\$\$\$\$\$\$\$YSTIME\$\$\$\$ \$\$\$\$\$\$\$\$\$\$\$\$0GN\$\$\$\$\$\$\$\$\$\$\$\$\$\$\$\$\$\$ ****!!CEDMAME &***



ଌଌଌୡଌୢୠଽ୰୵୵TIMEଌୡୡଽଌ ଽଌୢଽଌୢଽଌଽଌଽଌଽଌଽଌୢ୰୲୰୲୵ଽୡଽୡଽୡଽୡଽୡଽୡଽୡ ଽୡୡ୷୲୲୵୲୵୷୷୷ୡ୶ୡ



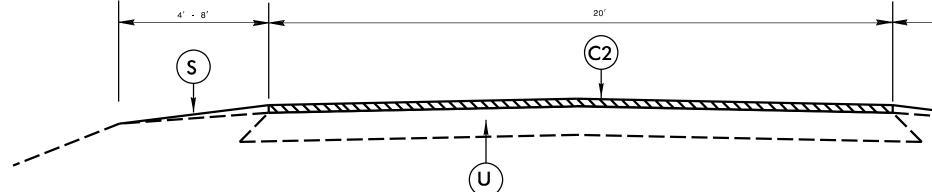
	PAVEMENT SCHEDULE								
C1	1¼" ASPHALT CONCRETE SURFACE COURSE, TYPE S9.5B AT AN AVERAGE RATE OF 137.5 LBS. PER SQ. YD.								
C2	1 $\frac{1}{2}''$ ASPHALT CONCRETE SURFACE COURSE, TYPE S9.5B AT AN AVERAGE RATE OF 165 LBS. PER SQ. YD.								
S	SHOULDER RECONSTRUCTION, ASB REQUIRED								
U	EXISTING PAVEMENT								

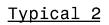


<u>Typical 1</u>

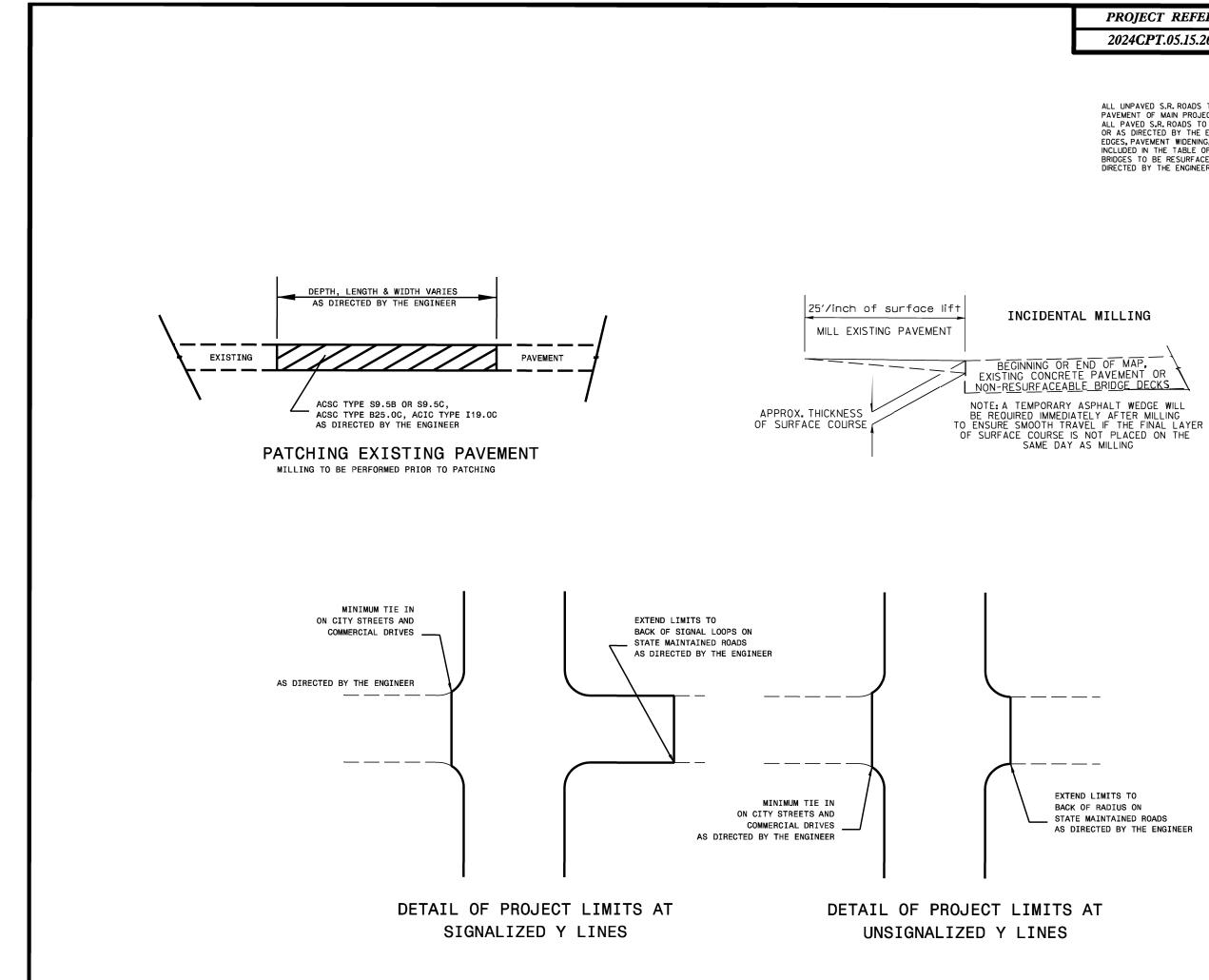
PROJECT REFERENCE NO.	SHEET NO.
2024CPT.05.15.20911.1 etc.	4
4' - 8'	
(s)	
\uparrow	
· · · ·	

	PAVEMENT SCHEDULE								
C1	1¼" ASPHALT CONCRETE SURFACE COURSE, TYPE S9.5B AT AN AVERAGE RATE OF 137.5 LBS. PER SQ. YD.								
C2	1 $\frac{1}{2}''$ ASPHALT CONCRETE SURFACE COURSE, TYPE S9.5B AT AN AVERAGE RATE OF 165 LBS. PER SQ. YD.								
S	SHOULDER RECONSTRUCTION, ASB REQUIRED								
U	EXISTING PAVEMENT								





PROJECT REFERENCE NO.	SHEET NO.
2024CPT.05.15.20911.1 etc.	5
1	
4' - 8'	
(S)	



BACK OF RADIUS ON STATE MAINTAINED ROADS AS DIRECTED BY THE ENGINEER

EXTEND LIMITS TO

BEGINNING OR END OF MAP, EXISTING CONCRETE PAVEMENT OR NON-RESURFACEABLE BRIDGE DECKS

ALL UNPAVED S.R. ROADS TO BE RESURFACED 50' FROM EDGE OF PAVEMENT OF MAIN PROJECT ALL PAVED S.R. ROADS TO BE RESURFACED TO THE ENDS OF THE RADII, OR AS DIRECTED BY THE ENGINEER. EDGES, PAVEMENT WIDENING, INTERSECTIONS AND BRIDGE FLARES ARE INCLUDED IN THE TABLE OF OUANTITIES. BRIDGES TO BE RESURFACED AT LOCATIONS AND TO DEPTH AS DIRECTED BY THE ENGINEER. DIRECTED BY THE ENGINEER.

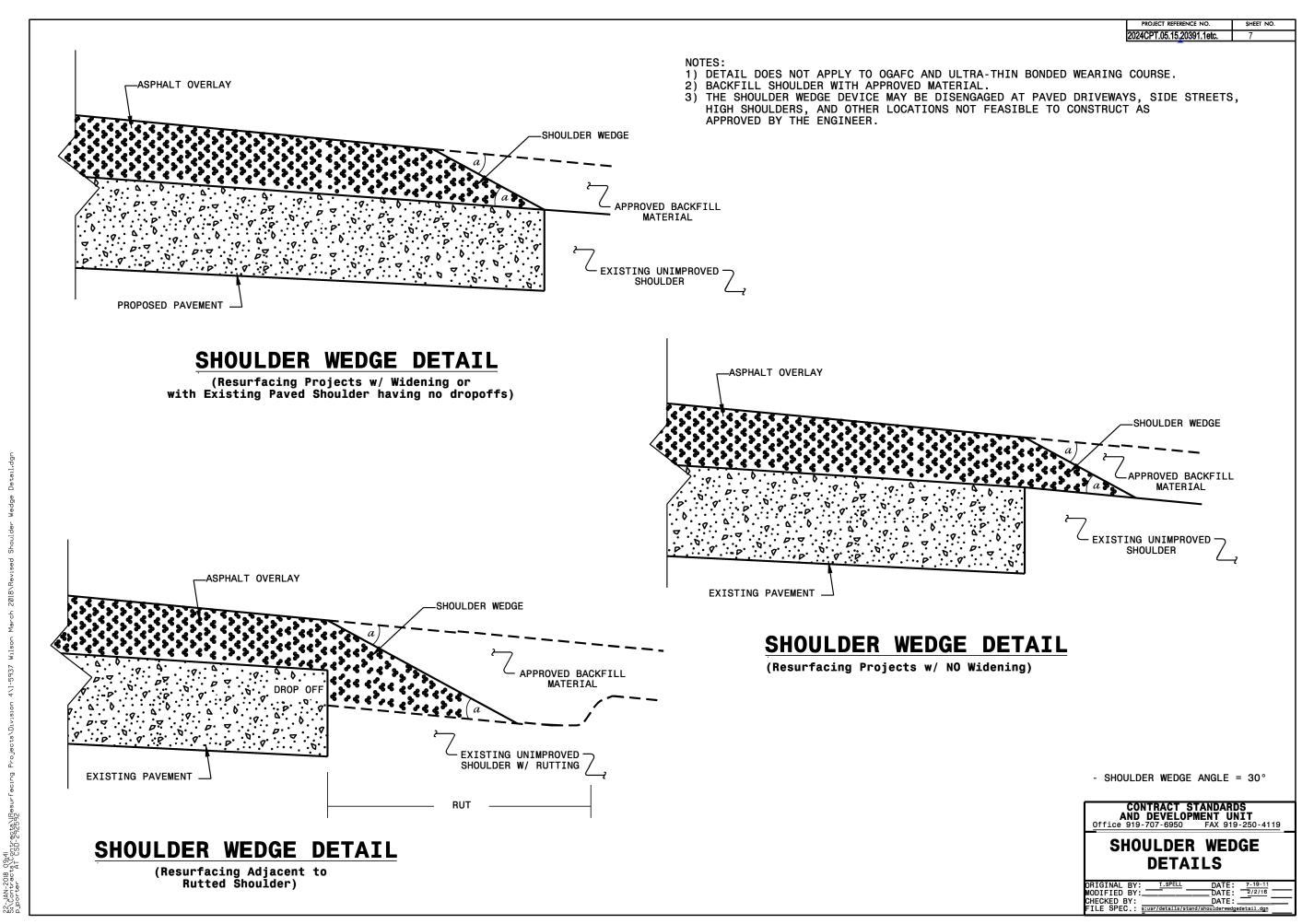
NOTES

PROJECT REFERENCE NO.

2024CPT.05.15.20391.1 etc.

SHEET NO.

6



_

	-	
	-	
	L	

SUMMARY OF QUANTITIES

											1	1	1	1		
								1220000000-E	1245000000-E	126000000-E	133000000-Е	151900000-Е	157500000-Е	1704000000-Е		
COUNTY	MAP	ROUTE	DESCRIPTION	TYP	LANES	FINAL	WARM MIX	LENGTH	WIDTH	INCIDENTAL	SHOULDER	AGGREGATE	INCIDENTAL	SURFACE	ASPHALT	PATCHING
	NO			NO		SURFACE	ASPHALT			STONE BASE	RECONSTRUCTION	SHOULDER	MILLING	COURSE, S9.5B	BINDER FOR	EXISTING
						TESTING	REQUIRED					BORROW			PLANT MIX	PAVEMENT
						REQUIRED		MI	FT	TONS	SMI	TON	SY	TONS	TON	TONS
Granville	1	SR-1512 / JONES RD	FROM VANCE COUNTY TO SR 1511	2	2	NO	NO	0.064	20	3	0.13	12		65	5	10
PROJ NO. 2	024CP	T.05.15.20391.1						0.064		3	0.13	12		65	5	10
			FROM SR 1329 TO GRANVILLE													
Vance	2	SR-1378 / JONES RD	COUNTY	2	2	NO	NO	0.101	20	5	0.20	19	132	103	7	10
Vance	3	SR-1256 / WEYBOSSETT RD	FROM US 158 BUS TO DEAD END	1	2	NO	NO	0.329	20	16	0.66	61	194	298	26	134
Vance	4	SR-1225 / PINE VIEW RD	FROM SR 1128 TO DEAD END	1	2	NO	NO	0.191	20	10	0.38	36	106	163	14	69
Vance	5	SR-1303 / HICKSBORO RD	FROM SR 1326 TO SR 1342	1	2	NO	NO	10.389	20	520	20.78	1,920	2,054	8,900	586	156
PROJ NO. 2	024CP	T.05.15.20911.1						11.01		551	22.02	2,036	2,486	9,464	633	369
GRAND	•						11.074		554	22.15	2,048	2,486	9,529	638	379	
	Granville PROJ NO. 2 Vance Vance Vance Vance PROJ NO. 2	Granville 1 PROJ NO. 2024CP Vance 2 Vance 3 Vance 3 Vance 4 Vance 5 PROJ NO. 2024CP	NOGranville1SR-1512 / JONES RDPROJ NO. 2024CPT.05.15.20391.1PROJ NO. 2024CPT.05.15.20391.1Vance2SR-1378 / JONES RDVance3SR-1256 / WEYBOSSETT RDVance4SR-1225 / PINE VIEW RDImage: State of the state	NONOGranville1SR-1512 / JONES RDFROM VANCE COUNTY TO SR 1511PROJ NO. 2024CPT.05.15.20391.1FROM VANCE COUNTY TO SR 1511Vance2SR-1378 / JONES RDFROM SR 1329 TO GRANVILLE COUNTYVance3SR-1256 / WEYBOSSETT RDFROM US 158 BUS TO DEAD ENDVance4SR-1225 / PINE VIEW RDFROM SR 1128 TO DEAD ENDVance5SR-1303 / HICKSBORO RDFROM SR 1326 TO SR 1342Vance5SR-1303 / HICKSBORO RDFROM SR 1326 TO SR 1342VANCEVANCEVANCEVANCEVANCEVANCEVANCEVANCEVANCE5SR-1303 / HICKSBORO RDFROM SR 1326 TO SR 1342	NONOGranville1SR-1512 / JONES RDFROM VANCE COUNTY TO SR 15112PROJ NO. 2024CPT.05.15.20391.177Vance2SR-1378 / JONES RDFROM SR 1329 TO GRANVILLE COUNTY2Vance3SR-1256 / WEYBOSSETT RDFROM US 158 BUS TO DEAD END1Vance4SR-1225 / PINE VIEW RDFROM SR 1128 TO DEAD END1Vance5SR-1303 / HICKSBORO RDFROM SR 1326 TO SR 13421PROJ NO. 2024CPT.05.15.20911.1777	NO NO NO Granville 1 SR-1512 / JONES RD FROM VANCE COUNTY TO SR 1511 2 2 PROJ NO. 2024CPT 05.15.20391.1 7 7 7 7 Vance 2 SR-1378 / JONES RD FROM SR 1329 TO GRANVILLE COUNTY 2 2 Vance 3 SR-1256 / WEYBOSSETT RD FROM US 158 BUS TO DEAD END 1 2 Vance 4 SR-1225 / PINE VIEW RD FROM SR 1128 TO DEAD END 1 2 Vance 5 SR-1303 / HICKSBORO RD FROM SR 1326 TO SR 1342 1 2 Vance 5 SR-1303 / HICKSBORO RD FROM SR 1326 TO SR 1342 1 2 Vance 5 SR-1303 / HICKSBORO RD FROM SR 1326 TO SR 1342 1 2	NONOSURFACE TESTING REQUIREDGranville1SR-1512 / JONES RDFROM VANCE COUNTY TO SR 151122NOPROJ NO. 2240 F.05.15.20391.1122NOPROJ NO. 2240 F.05.15.20391.11111Vance2SR-1378 / JONES RDFROM SR 1329 TO GRANVILLE COUNTY22NOVance3SR-1256 / WEYBOSSETT RDFROM US 158 BUS TO DEAD END12NOVance4SR-1225 / PINE VIEW RDFROM SR 1128 TO DEAD END12NOVance5SR-1303 / HICKSBORO RDFROM SR 1326 TO SR 134212NOPROJ NO. 2240 F.05.15.2091.112NO12NO	NONOSURFACE REQUIREDASPHALT REQUIREDGranville1SR-1512 / JONES RDFROM VANCE COUNTY TO SR 151122NONOPROJ NO. $\rightarrow \rightarrow \rightarrow$	NONONOSURFACE TESTING REQUIREDASPHALT REQUIREDASPHALT REQUIREDASPHALT REQUIREDGranville1SR-1512 / JONES RDFROM VANCE COUNTY TO SR 151122NONO0.064PROJ NO. 2024 CPT.05.15.20391.1FROM VANCE COUNTY TO SR 151122NONO0.064Vance2SR-1378 / JONES RDFROM SR 1329 TO GRANVILLE COUNTY22NONO0.101Vance3SR-1256 / WEYBOSSETT RDFROM US 158 BUS TO DEAD END12NONO0.329Vance4SR-1225 / PINE VIEW RDFROM SR 1326 TO SR 134212NONO0.191Vance5SR-1303 / HICKSBORO RDFROM SR 1326 TO SR 134212NONO10.389PROJ NO. 2024 CPT.05.15.2091.1FROM SR 1326 TO SR 134212NONO10.389Vance5SR-1303 / HICKSBORO RDFROM SR 1326 TO SR 134212NONO10.389PROJ NO. 2024 CPT.05.15.2091.1FROM SR 1326 TO SR 134212NONO10.389	COUNTY NOMAP NOROUTEDESCRIPTIONTYP NOLANES 	COUNTY NOMAP NOROUTEDESCRIPTIONTYP NOLANES NOFINAL SURFACE TESTING REQUIREDWARM MIX ASPHALT REQUIREDLENGTH NOWITH STONE BASEGranville1SR-1512 / JONES RDFROM VANCE COUNTY TO SR 151122NONO0.064203Granville1SR-1512 / JONES RDFROM VANCE COUNTY TO SR 151122NONO0.064203PROJ NO. 2024CPT.05.15.20391.10.064203Vance2SR-1378 / JONES RDFROM SR 1329 TO GRANVILLE COUNTY22NONO0.101205Vance3SR-1256 / WEYBOSSETT RDFROM US 158 BUS TO DEAD END12NONO0.1912016Vance4SR-1225 / PINE VIEW RDFROM SR 1128 TO DEAD END12NONO0.1912010Vance5SR-1303 / HICKSBOR OR DFROM SR 1326 TO SR 134212NONO10.38920520Vance5SR-1303 / HICKSBOR OR DFROM SR 1326 TO SR 134212NONO10.38920520PROJ NO. 2024CPT.05.15.20911.1551	NO requiredNO requiredNO requiredSURFACE resting REQUIREDSURFACE requiredSURFACE requiredSURFACE requiredSTORE BASE requiredRECONSTRUCTIONGranville1SR-1512 / JONES RDFROM VANCE COUNTY DS R151122NONO0.0642030.13PROI NO. 20041SR-1512 / JONES RDFROM VANCE COUNTY DS R151122NONO0.0642030.13PROI NO. 20041IIIIIIIIIIIVance2SR-1378 / JONES RDFROM SR 1329 TO GRANVILLE COUNTY22NONO0.064IIIIVance2SR-1378 / JONES RDFROM SR 1329 TO GRANVILLE COUNTY22NONO0.10120II0.20Vance3SR-1256 / WEYBOSSETT RDFROM US 158 BUS TO DEAD END12NONO0.19120160.66Vance4SR-1225 / PINE VIEW RDFROM SR 1128 TO DEAD END12NONO0.19120100.38Vance5SR-1303 / HICKSBORO RDFROM SR 1326 TO SR 134212NONO10.382052020.78Vance5SR-1303 / HICKSBORO RDFROM SR 1326 TO SR 134212NONO10.382052020.78PROJ NO. ZUNCVVVVV	COUNTY NOMAP NOROUTE NODESCRIPTION A POTYP NOLANES NOFINAL SURFACE TESTING REQUIREDWARM MIX ASPHALT REQUIREDLENGTH NOINCIDENTAL STONE BASESHOULDER RECONSTRUCTIONAGGREGATE SHOULDER BORROWGranville1SR-1512/JONES RDFROM VANCE COUNTY TO SR 151122NONO0.0642030.1312OFAD VO.2024CPT.05.15.20391.1FROM VANCE COUNTY TO SR 151122NONO0.0642030.1312Vance2SR-1378 / JONES RDFROM VANCE COUNTY TO SR 151122NONO0.0642030.1312Vance2SR-1378 / JONES RDFROM VANCE COUNTY TO SR 151122NONO0.0642030.1312Vance2SR-1378 / JONES RDFROM VSR 1329 TO GRANVILLE COUNTY22NONO0.1012050.2019Vance3SR-1256 / WEYBOSSETT RDFROM US 158 BUS TO DEAD END12NONO0.10120160.66661Vance4SR-1225 / PINE VIEW RDFROM SR 1128 TO DEAD END12NONO0.19120100.38836Vance5SR-1303 / HICKSBORORDFROM SR 1128 TO DEAD END12NONO10.3882052020.781.920Vance5SR-1303 / HICKSBORORDFROM SR	COUNTY MAP ROUTE DESCRIPTION TYP LANES FINAL SURFACE LENGTH WIDTH INCIDENTAL SHOULDER AGGREGATE INCIDENTAL Granville 1 SR-1512 / JONES RD FROM VANCE COUNTY TO SR 1511 2 2 NO NO 0.064 20 3 0.13 12 Granville 1 SR-1512 / JONES RD FROM VANCE COUNTY TO SR 1511 2 2 NO NO 0.064 20 3 0.13 12 Yance 2 SR-1378 / JONES RD FROM SR 1329 TO GRANVILLE COUNTY 2 NO NO 0.064 20 3 0.13 12 Vance 2 SR-1378 / JONES RD FROM SR 1329 TO GRANVILLE COUNTY 2 2 NO NO 0.011 20 5 0.20 19 132 Vance 3 SR-1256 / WEYBOSSETT RD FROM SR 1128 TO DEAD END 1 2 NO NO 0.19 100 0.38 36 106 Va	COUNTY NO ROUTE DESCRIPTION TYP LANES FINAL SURFACE VICT INCIDENTAL SHOULDER AGGREGATE INCIDENTAL SURFACE Granville 1 SR-1512/JONES RD FROM VANCE COUNTY TO SR 1511 2 2 NO NO 0.064 20 3 0.13 12 05 Granville 1 SR-1512/JONES RD FROM VANCE COUNTY TO SR 1511 2 2 NO NO 0.064 20 3 0.13 12 065 PRO NO SR-1378/JONES RD FROM SR 1329 TO GRANVILLE 2 2 NO NO 0.064 20 3 0.13 12 065 Vance 2 SR-1378/JONES RD FROM SR 1329 TO GRANVILLE 2 2 NO NO 0.064 10 0.066 611 194 298 Vance 3 SR-1256 / WEYBOSSETT RD FROM US 158 BUS TO DEAD END 1 2 NO NO 0.191 2.0 100 0.38	COUNTY NOMAP NOROUTEDESCRIPTIONTYP NOLANES NOFINAL SURFACE TESTING

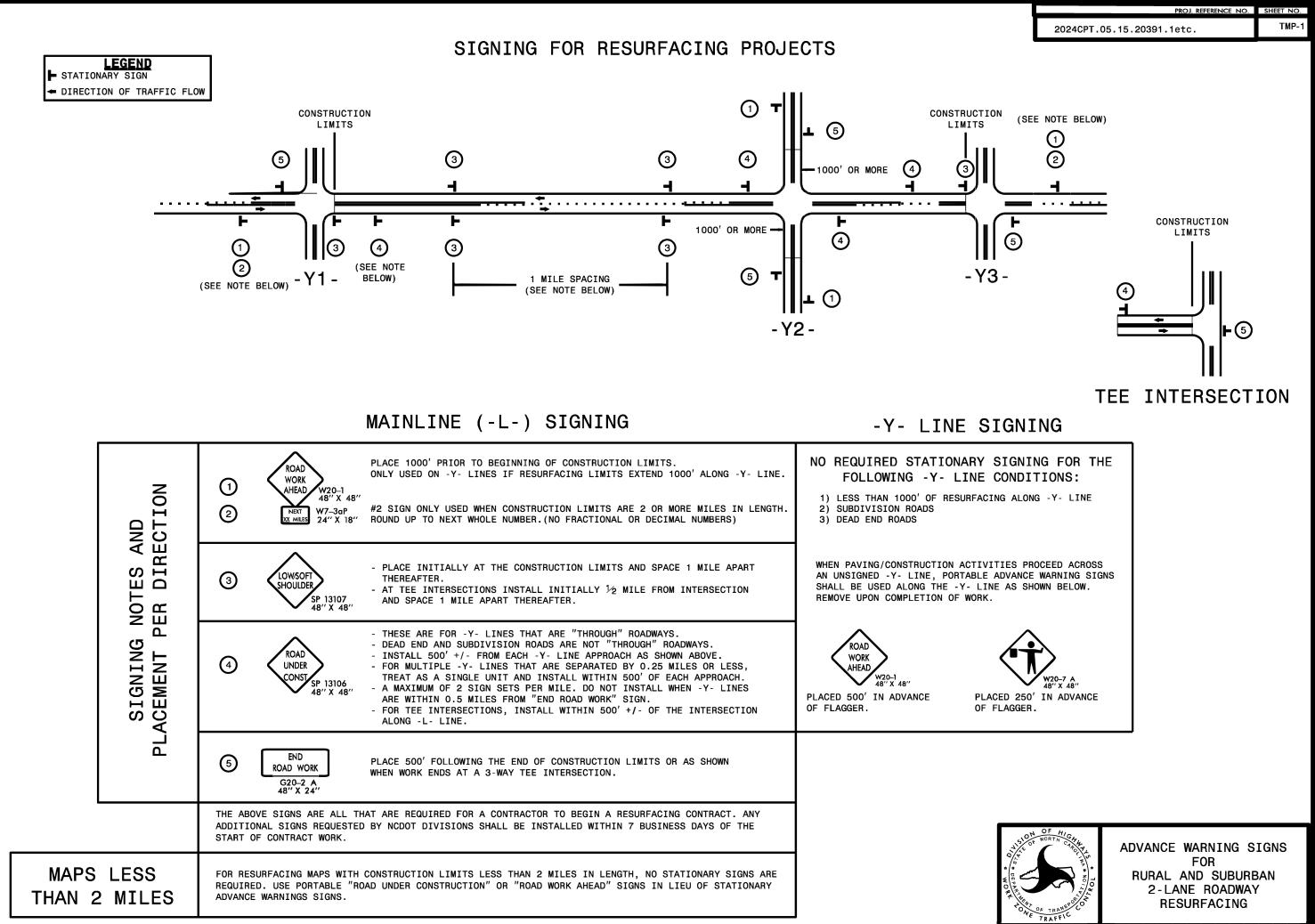
PROJECT NO.	SHEET NO.	TOTAL NO.
2024CPT.05.15.20391.1,etc	8	

PROJECT NC 2024CPT.05.15.203

THERMOPLASTIC AND PAINT QUANTITIES

									4413000000-E 4457000000-N 4685000000-E 4709000000-E 472					472000	0000-Е
PROJECT NO	COUNTY	MAP NO	ROUTE	DESCRIPTION	TYP NO	LANES	LENGTH	WIDTH	WORK ZONE	TEMPORARY	4" X 90 M	4" X 90 M	24" X 90 M		THERMO MSG
									ADVANCE/GE	TRAFFIC	WHITE	YELLOW	WHITE	STOP 90 M	AHEAD 90 M
									NERAL	CONTROL	THERMO	THERMO	THERMO		
									WARNING						
									SIGNING						
							MI	FT	SF	LS	LF	LF	LF	EA	EA
2024CPT.05.15.20391.1	Granville	1	SR-1512 / JONES RD	FROM VANCE COUNTY TO SR 1511	2	2	0.064	20	7	*					
	TOTAL FOR PROJ NO. 2024CPT.05.15.20391.1						0.064		7	1.00					
TOTALTO	TROJNO.	2024071.	03.13.20331.1												
				FROM SR 1329 TO GRANVILLE											
2024CPT.05.15.20911.1	Vance	2	SR-1378 / JONES RD	COUNTY	2	2	0.101	20	126						
2024CPT.05.15.20911.1	Vance	3	SR-1256 / WEYBOSSETT RD	FROM US 158 BUS TO DEAD END	1	2	0.329	20	37	*					
2024CPT.05.15.20911.1	Vance	4	SR-1225 / PINE VIEW RD	FROM SR 1128 TO DEAD END	1	2	0.191	20	21						
2024CPT.05.15.20911.1	Vance	5	SR-1303 / HICKSBORO RD	FROM SR 1326 TO SR 1342	1	2	10.389	20	1,164		111,786	109,708	42	16	10
		00040DT	05 45 00044 4				11.01		1,348	1.000	111,786	109,708	42	16	10
TOTAL FOR PROJ NO. 2024CPT.05.15.20911.1											221,494		26		
					•	•							•	•	
		DTOTA					11.074		1,355	1.000	111,786	109,708	42	16	10
GRAND TOTAL											221	,494		2	6

0.	SHEET NO.	TOTAL NO.
391.1, etc	9	



CN\$\$\$\$\$\$\$\$\$