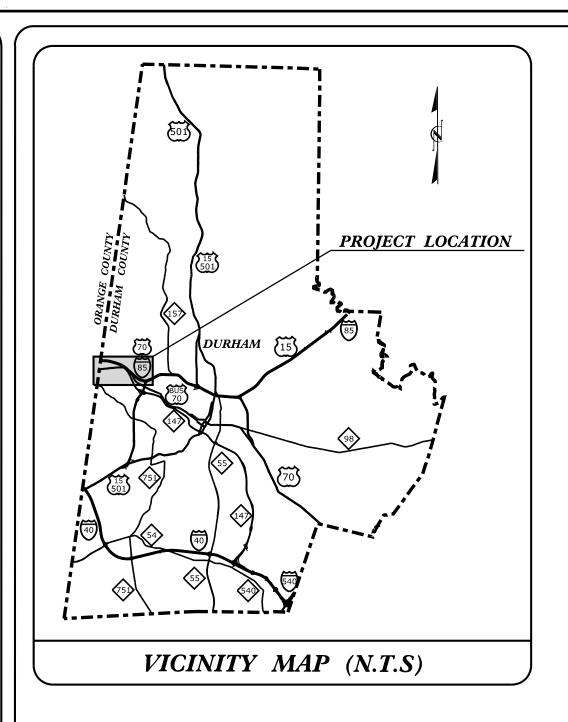
IP PROJECT: 1-5941

VTRACT: C204885



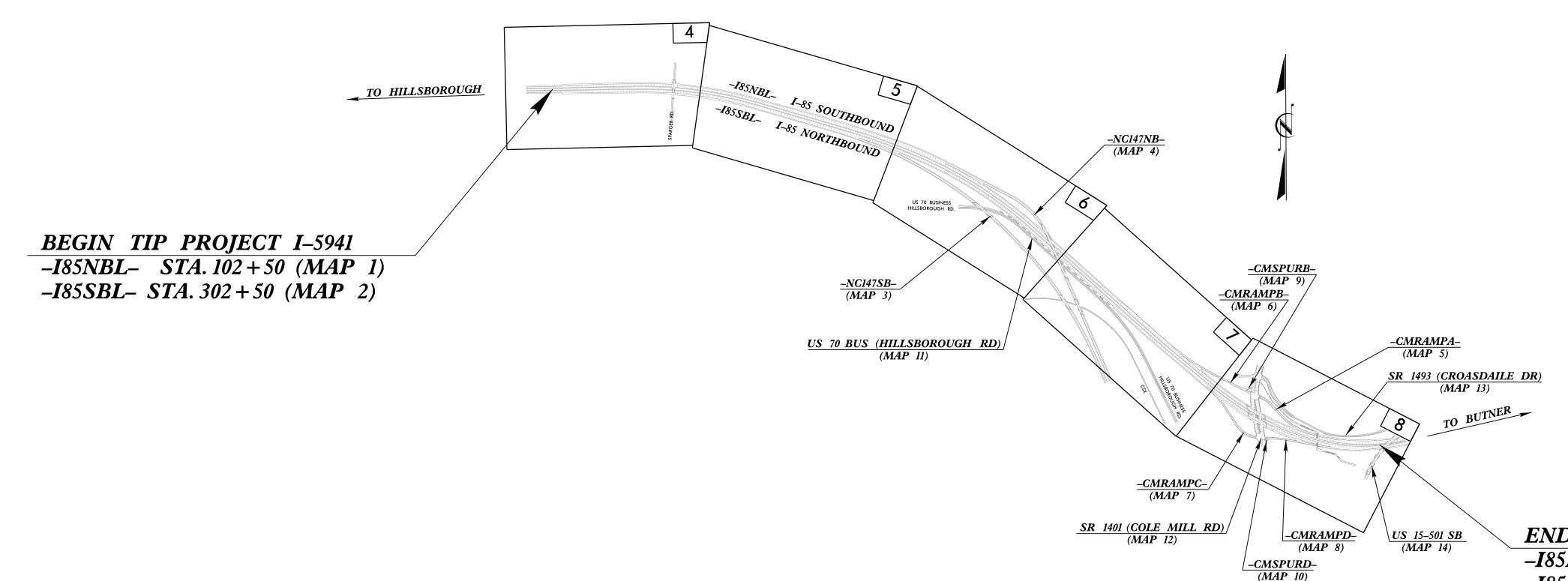
STATE OF NORTH CAROLINA DIVISION OF HIGHWAYS

PLAN FOR PROPOSED
HIGHWAY EROSION CONTROL

DURHAM COUNTY

LOCATION: I-85 FROM THE ORANGE COUNTY LINE TO US 15/US 501

TYPE OF WORK: PAVEMENT REHABILITATION, BRIDGE PRESERVATION, SIGNING, AND SIGNALS



THIS PROJECT HAS

BEEN DESIGNED TO

SENSITIVE WATERSHED

STANDARDS.

EC-1

P.E.

CONST

I=5941

N/A

4588401

45884.1.1

45884.3.1

303(d) IMPAIRED WATER(S) EXIST ON THIS PROJECT

303(d) Impaired Water Zone(s) Exist

From ___I85SBL__ Sta. 410 + 00 (LT)

to ___I85NBL__ Sta. 232 + 00 (RT)

Refer To E. C. Special Provisions
for Special Considerations.

ENVIRONMENTALLY SENSITIVE AREA(S) EXIST ON THIS PROJECT

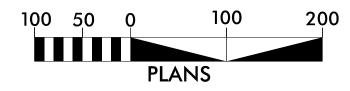
Refer To E. C. Special Provisions for Special Considerations.

END TIP PROJECT I-5941

-I85NBL- STA. 232+07 (MAP 1)

-I85SBL- STA. 432+09 (MAP 2)

GRAPHIC SCALE



THESE EROSION AND SEDIMENT CONTROL PLANS COMPLY WITH THE APPLICABLE REGULATIONS SET FORTH BY THE NCG-010000 GENERAL CONSTRUCTION PERMIT EFFECTIVE APRIL 1, 2019 AND ISSUED BY THE NORTH CAROLINA DEPARTMENT OF ENVIRONMENTAL QUALITY DIVISION OF WATER RESOURCES.



Prepared in the Office of:

VHB ENGINEERING NC, P.C.

940 MAIN CAMPUS DRIVE, SUITE 500 RALEIGH, NORTH CAROLINA 27606 NC LICENSE NO. C-3705

FOR NORTH CAROLINA DEPARTMENT OF TRANSPORTATION
2024 STANDARD SPECIFICATIONS

Designed by:

BRANDON BARHAM, PE

3368

LEVEL III CERTIFICATION NO.

Roadway Standard Drawings

The "Roadway Standard Drawings"— Roadway Design Unit — N. C. Department of Transportation — Raleigh, N. C., dated January 2024 and the latest revision thereto are applicable to this project and by reference hereby are considered a part of these plans.

J:\Roadway\rroj\!-3741_EL_tsnWi jason.breda