PROJ. REFERENCE NO. SHEET NO. I-5941 TMP-1A

LEGEND

ROADWAY STANDARD DRAWINGS

THE FOLLOWING ROADWAY STANDARDS AS APPEAR IN "ROADWAY STANDARD DRAWINGS" - PROJECT SERVICES UNIT - N.C. DEPARTMENT OF TRANSPORTATION - RALEIGH, N.C., DATED JANUARY 2024 ARE APPLICABLE TO THIS PROJECT AND BY REFERENCE HEREBY ARE CONSIDERED A PART OF THESE PLANS:

STD. NO. TITLE

1101.01

1205.01

DIVISION 11 - WORK ZONE TRAFFIC CONTROL

WORK ZONE ADVANCE WARNING SIGNS

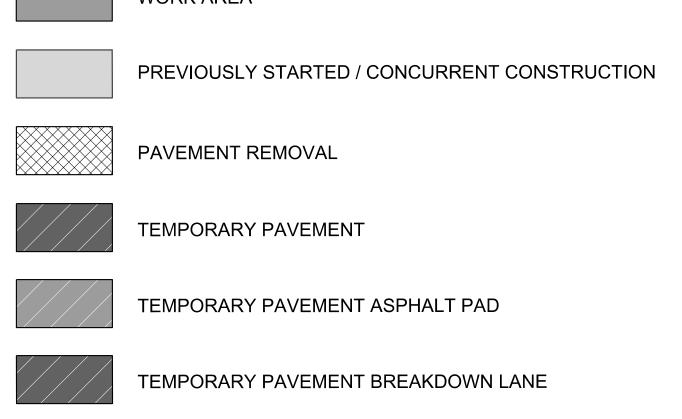
| 1101.02 | TEMPORARY LANE CLOSURES |
|---------|-------------------------------|
| 1101.03 | TEMPORARY ROAD CLOSURES |
| 1101.04 | TEMPORARY SHOULDER CLOSURES |
| 1101.05 | WORK ZONE VEHICLE ACCESSES |
| 1101.11 | TRAFFIC CONTROL DESIGN TABLES |
| 1110.01 | STATIONARY WORK ZONE SIGNS |
| 1110.02 | PORTABLE WORK ZONE SIGNS |
| 1115.01 | FLASHING ARROW BOARDS |
| 1130.01 | DRUMS |
| 1135.01 | CONES |
| 1145.01 | BARRICADES |
| 1165.01 | TRUCK MOUNTED ATTENUATOR |
| | |

DIVISION 12 - PAVEMENT MARKINGS, MARKERS AND DELINEATORS

| 1205.02 | PAVEMENT MARKINGS - TWO-LANE AND MULTI-LANE ROADWAYS |
|---------|--|
| 1205.03 | PAVEMENT MARKINGS - EXIT AND ENTRANCE RAMPS |
| 1205.04 | PAVEMENT MARKINGS - INTERSECTIONS |
| 1205.05 | PAVEMENT MARKINGS - TURN LANES |
| 1205.06 | PAVEMENT MARKINGS - LANE DROPS |
| 1205.07 | PAVEMENT MARKINGS - PEDESTRIAN CROSSWALKS |
| 1205.12 | PAVEMENT MARKINGS - BRIDGES |
| 1250.01 | PAVEMENT MARKER INSTALLATION SPACING |
| 1251.01 | RAISED PAVEMENT MARKERS - PERMANENT AND TEMPORARY |
| 1261.01 | GUARDRAIL AND BARRIER DELINEATORS - INSTALLATION SPACING |
| 1261.02 | GUARDRAIL AND BARRIER DELINEATORS - TYPES AND MOUNTING |
| 1262.01 | GUARDRAIL END DELINEATION |
| 1264.01 | OBJECT MARKERS - TYPES |
| 1264.02 | OBJECT MARKERS - INSTALLATION |
| 1266.01 | RAISED PAVEMENT MARKERS - TUBULAR MARKERS |
| | |
| | |

PAVEMENT MARKINGS - LINE TYPES AND OFFSETS

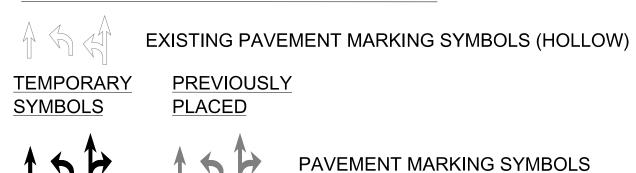
| GENERA | <u>L</u> |
|----------|---|
| — | DIRECTION OF TRAFFIC FLOW |
| | EXIST. PVMT. |
| | PROPOSED PVMT. |
| | NORTH ARROW |
| ~~~ | TEMP. SHORING (LOCATION PURPOSES ONLY) |
| | WORK AREA |
| | PREVIOUSLY STARTED / CONCURRENT CONSTRU |



PAVEMENT MARKINGS

| EXISTING LINES | | | |
|-----------------------|----------------------|---------------------|--|
| TEMPORARY MARKINGS | PREVIOUSLY PLACED | | |
| | | WHITE EDGE LINE | |
| | | YELLOW EDGE LINE | |
| | | BROKEN LANE LINES | |
| | | MINISKIP LANE LINES | |
| | | DOUBLE YELLOW LINES | |
| | | GORELINE | |
| | | STOP BAR | |
| | | | |

PAVEMENT MARKING SYMBOLS





PAVEMENT MARKING ALPHANUMERIC CHARACTERS

TRAFFIC CONTROL DEVICES

| TEMPORARY DEVICES | PREVIOUS PLACED | <u>SLY</u> |
|----------------------|--------------------|-----------------------------------|
| | | BARRICADE (TYPE III) |
| | | CONE |
| | | DRUM |
| | | FLASHING ARROW BOARD |
| | | FLAGGER |
| * | | LAW ENFORCEMENT |
| | | TRUCK MOUNTED ATTENUATOR (TMA) |
| | | CHANGEABLE MESSAGE SIGN |
| | | TEMPORARY CRASH CUSHION |
| -~~ | | TEMPORARY CRASH CUSHION RESET |
| | | PORTABLE CONCRETE BARRIER |
| | | PORTABLE CONCRETE BARRIER (RESET) |
| | | ANCHORED CONCRETE BARRIER |

ANCHORED CONCRETE BARRIER (RESET)

SIGNALS

| SIGNALS | | TEMPORAR |
|----------|--|------------------|
| EXISTING | ⊗PROPOSED⊗ | T E M P |
| | | |

TEMPORARY SIGNING

| TEMPORARY SIGNS | PREVIOUS PLACED | <u>SLY</u> |
|--------------------|--------------------|-----------------------------|
| | | PORTABLE SIGN |
| <u> </u> | <u> </u> | STATIONARY SIGN |
| \bigcirc | | STATIONARY OR PORTABLE SIGN |


PAVEMENT MARKERS






Stantec Consulting Services Inc. 801 Jones Franklin Road Suite 300 Raleigh, NC 27606 Tel. 919.851.6866 Fax. 919.851.7024 www.stantec.com

License No. F-0672



UNLESS ALL SIGNATURES COMPLETED



ROADWAY STANDARD DRAWINGS, AND LEGEND