DocuSign Envelope ID: 258CDE9E-0DDB-4293-8F43-56BC7759614F

5808

REFERENCE

CONTENTS

SHEET NO. **DESCRIPTION** TITLE SHEET LEGEND (SOIL & ROCK) SITE PLAN PROFILE(S) CROSS SECTION(S) BORE LOG(S) & CORE REPORT(S) 6-14 CORE PHOTOGRAPH(S) 15-17

SITE PHOTOGRAPH(S)

STATE OF NORTH CAROLINA

DEPARTMENT OF TRANSPORTATION **DIVISION OF HIGHWAYS** GEOTECHNICAL ENGINEERING UNIT

STRUCTURE SUBSURFACE INVESTIGATION

COUNTY _UNION

PROJECT DESCRIPTION CHESTNUT LANE CONNECTOR (SR 1362) FROM MATTHEWS INDIAN TRAIL ROAD (SR 1367) TO GRIBBLE ROAD (SR 1368) SITE DESCRIPTION BRIDGE NO. 576 ON SR 1362 (CHESTNUT LANE CONNECTOR) OVER CSX **RAILROAD**

STATE PROJECT REFERENCE NO. U-5808

CAUTION NOTICE

THE SUBSURFACE INFORMATION AND THE SUBSURFACE INVESTIGATION ON WHICH IT IS BASED WERE MADE FOR THE PURPOSE OF STUDY, PLANNING AND DESIGN, AND NOT FOR CONSTRUCTION OR PAY PURPOSES, THE VARIOUS FIELD BORING LOGS, ROCK CORES AND SOIL TEST DATA AVAILABLE MAY BE REVIEWED OR INSPECTED IN RALEIGH BY CONTACTING THE N. C. DEPARTMENT OF TRANSPORTATION, GEOTECHNICAL ENGINEERING UNIT AT 1999 707-6550. THE SUBSURFACE PLANS AND REPORTS, FIELD BORING LOGS, ROCK CORES AND SOIL TEST DATA ARE NOT PART OF THE CONTRACT.

GENERAL SOIL AND ROCK STRATA DESCRIPTIONS AND INDICATED BOUNDARIES ARE BASED ON A GEOTECHNICAL INTERPRETATION OF ALL AVAILABLE SUBSURFACE DATA AND MAY NOT NECESSARILY REFLECT THE ACTUAL SUBSURFACE CONDITIONS BETWEEN SOME BORRINGS OR BETWEEN SAMPLED STRATA WITHIN THE BOREHOLE. THE LABORATORY SAMPLE DATA AND THE IN SITU (IN-PLACE) TEST DATA CAN BE RELIED ON ONLY TO THE DEGREE OF RELIABILITY INHERENT IN THE STANDARD TEST METHOD. THE DBSERVED WATER LEVELS OR SOIL MOISTURE CONDITIONS INDICATED IN THE SUBSURFACE INVESTICATIONS ARE AS RECORDED AT THE TIME OF THE INVESTICATION. THESE WATER LEVELS OR SOIL MOISTURE CONDITIONS MOY LOWER CONDITIONS INCLUDING CONDITIONS MAY VARY CONSIDERABLY WITH TIME ACCORDING TO CLIMATIC CONDITIONS INCLUDING TEMPERATURES, PRECIPITATION AND WIND, AS WELL AS OTHER NON-CLIMATIC FACTORS.

THE BIDDER OR CONTRACTOR IS CAUTIONED THAT DETAILS SHOWN ON THE SUBSURFACE PLANS ARE PRELIMINARY ONLY AND IN MANY CASES THE FINAL DESIGN DETAILS ARE DIFFERENT. FOR BIDDING AND CONSTRUCTION PURPOSES, REFER TO THE CONSTRUCTION PLANS AND DOCUMENTS FOR FINAL DESIGN INFORMATION ON THIS PROJECT. THE DEPARTMENT DOES NOT WARRANT OR GUARANTEE THE SUFFICIENCY OR ACCURACY OF THE INVESTIGATION MADE, NOR THE INTERRETATIONS MADE, OR OPINION OF THE DEPARTMENT AS TO THE TYPE OF MATERIALS, AND CONDITIONS TO BE ENCOUNTERED. THE BIDDER OR CONTRACTOR IS CAUTIONED TO MAKE SUCH INDEPENDENT SUBSURFACE INVESTIGATIONS AS HE DEEMS NECESSARY TO SATISFY HINSELF AS TO CONDITIONS TO BE ENCOUNTERED OF PROJECT. THE CONTRACTOR SHALL HAVE NO CLAIM FOR ADDITIONAL COMPENSATION OR FOR AN EXTENSION OF TIME FOR ANY REASON RESULTING FROM THE ACTUAL CONDITIONS ENCOUNTERED AT THE SITE DIFFERING FROM THOSE INDICATED IN THE SUBSURFACE INFORMATION.

- NOTES:


 1. THE INFORMATION CONTAINED HEREIN IS NOT IMPLIED OR GUARANTEED BY THE N. C. DEPARTMENT OF TRANSPORTATION AS ACCURATE NOR IS IT CONSIDERED PART OF THE PLANS, SPECIFICATIONS OR CONTRACT FOR THE PROJECT.

 2. BY HAVING REQUESTED THIS INFORMATION, THE CONTRACTOR SPECIFICALLY WAIVES ANY CLAIMS FOR INCREASED COMPENSATION OR EXTENSION OF TIME BASED ON DIFFERENCES BETWEEN THE CONDITIONS INDICATED HEREIN AND THE ACTUAL CONDITIONS AT THE PROJECT SITE.

C. MEATYARD C. TREMBLAY INVESTIGATED BY WOOD E&IS, INC. DRAWN BY P. ZHANG CHECKED BY S. JOHNSON SUBMITTED BY P. ZHANG DATE OCTOBER, 2018

P. ZHANG

PERSONNEL



44381

U-5808

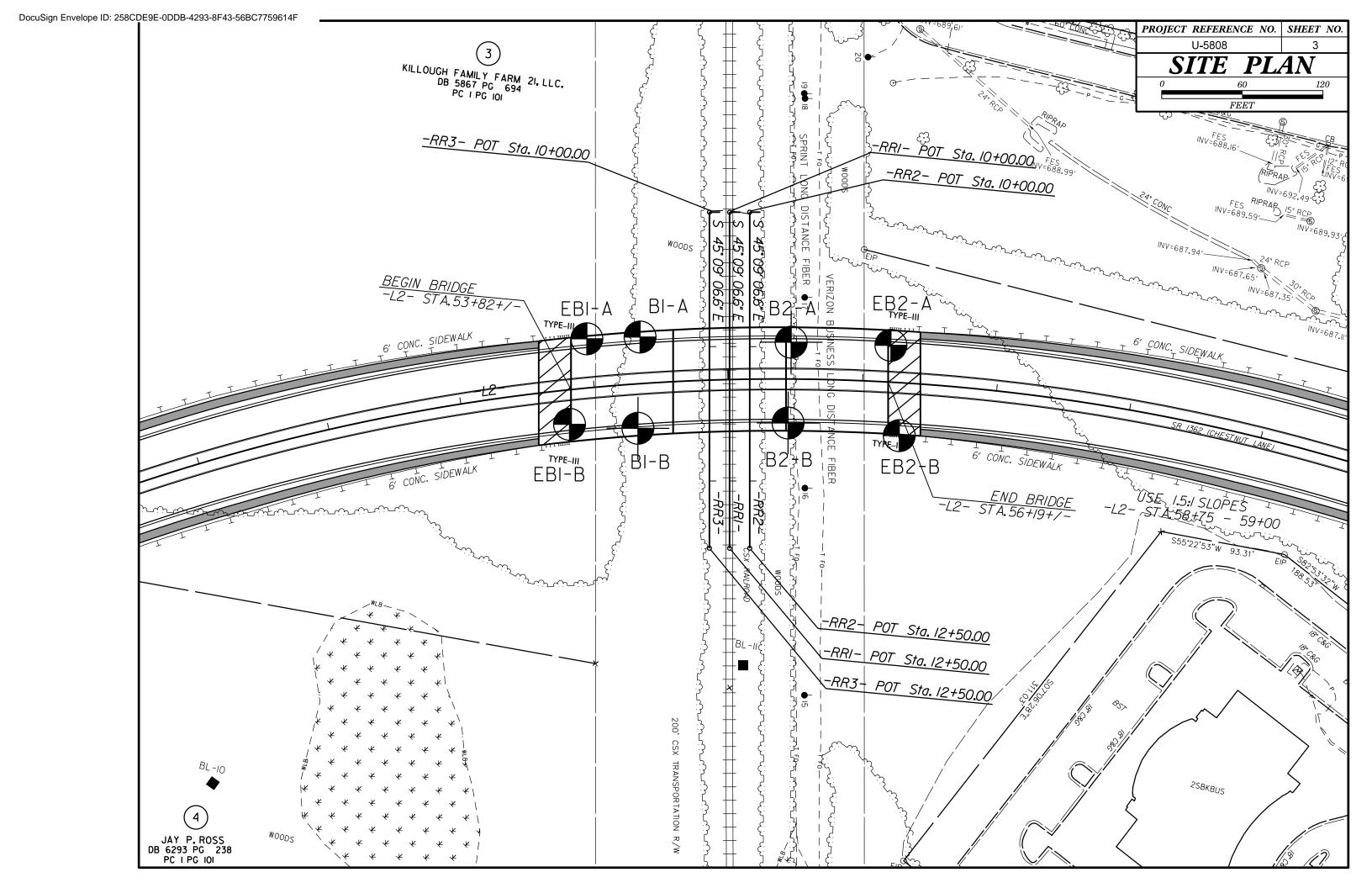
SHEET NO.

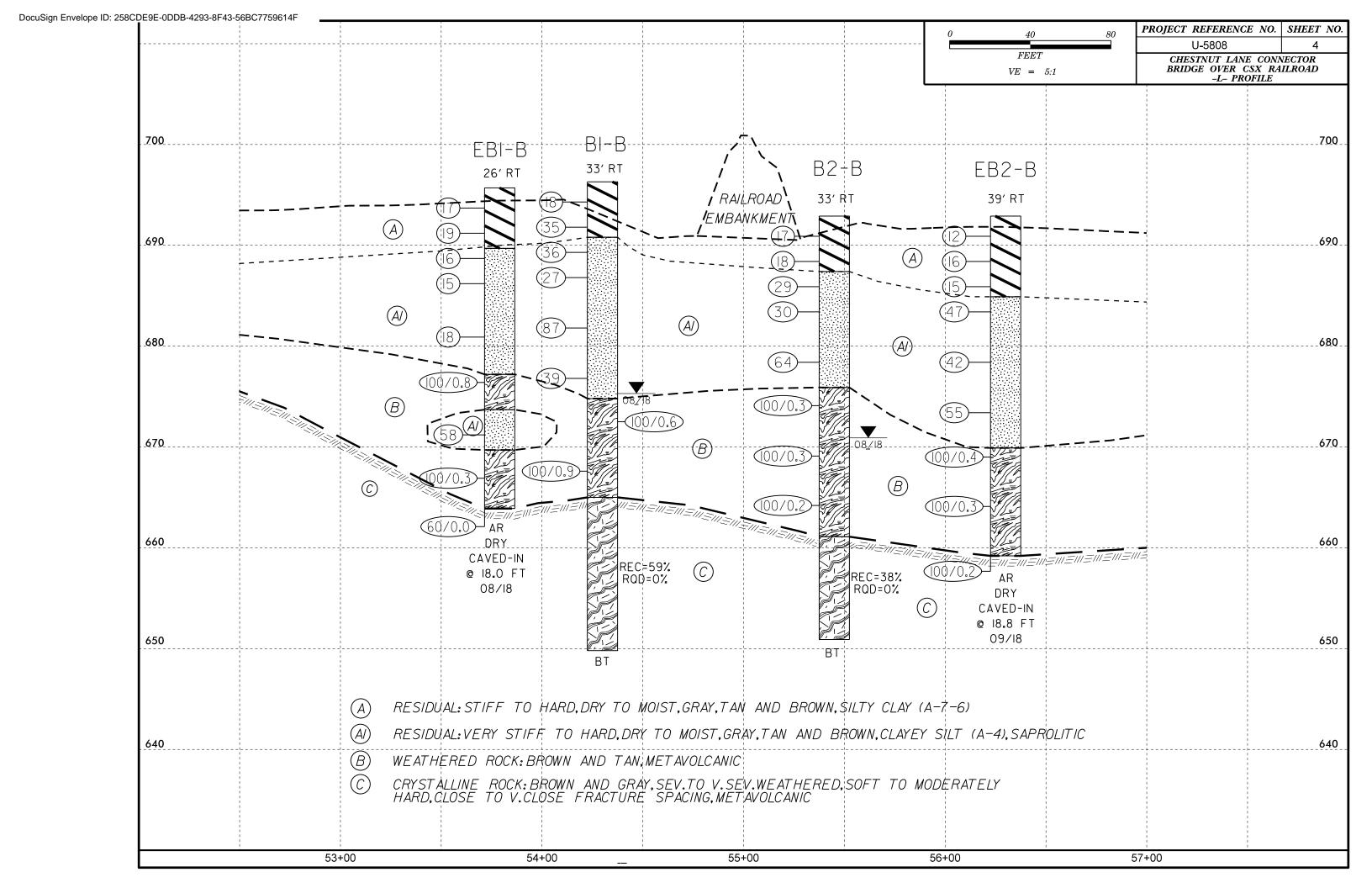
NORTH CAROLINA DEPARTMENT OF TRANSPORTATION DIVISION OF HIGHWAYS GEOTECHNICAL ENGINEERING UNIT

SUBSURFACE INVESTIGATION

SOIL AND ROCK LEGEND, TERMS, SYMBOLS, AND ABBREVIATIONS

SOIL DESCRIPTION	GRADATION	ROCK DESCRIPTION	TERMS AND DEFINITIONS
SOIL IS CONSIDERED UNCONSOLIDATED, SEMI-CONSOLIDATED, OR WEATHERED EARTH MATERIALS THAT CAN BE PENETRATED WITH A CONTINUOUS FLIGHT POWER AUGER AND YIELD LESS THAN 100 BLOWS PER FOOT	WELL GRADED - INDICATES A GOOD REPRESENTATION OF PARTICLE SIZES FROM FINE TO COARSE.	HARD ROCK IS NON-COASTAL PLAIN MATERIAL THAT WOULD YIELD SPT REFUSAL IF TESTED, AN INFERRED ROCK LINE INDICATES THE LEVEL AT WHICH NON-COASTAL PLAIN MATERIAL WOULD YIELD SPT REFUSAL.	ALLUVIUM (ALLUV.) - SOILS THAT HAVE BEEN TRANSPORTED BY WATER.
ACCORDING TO THE STANDARD PENETRATION TEST (AASHTO T 206, ASTM D1586). SOIL CLASSIFICATION	<u>UNIFORMLY GRADED</u> - INDICATES THAT SOIL PARTICLES ARE ALL APPROXIMATELY THE SAME SIZE. <u>GAP-GRADED</u> - INDICATES A MIXTURE OF UNIFORM PARTICLE SIZES OF TWO OR MORE SIZES.	SPT REFUSAL IS PENETRATION BY A SPLIT SPOON SAMPLER EQUAL TO OR LESS THAN 0.1 FOOT PER 60	AQUIFER - A WATER BEARING FORMATION OR STRATA.
IS BASED ON THE AASHTO SYSTEM, BASIC DESCRIPTIONS GENERALLY INCLUDE THE FOLLOWING: CONSISTENCY, COLOR, TEXTURE, MOISTURE, AASHTO CLASSIFICATION, AND OTHER PERTINENT FACTORS SUCH	ANGULARITY OF GRAINS	BLOWS IN NON-COASTAL PLAIN MATERIAL, THE TRANSITION BETWEEN SOIL AND ROCK IS OFTEN REPRESENTED BY A ZONE OF WEATHERED ROCK.	ARENACEOUS - APPLIED TO ROCKS THAT HAVE BEEN DERIVED FROM SAND OR THAT CONTAIN SAND.
AS MINERALOGICAL COMPOSITION, ANGULARITY, STRUCTURE, PLASTICITY, ETC. FOR EXAMPLE, VERY STIFF, GRAY, SULTY CLAY, MOIST WITH INTERBEDDED FINE SAND LAYERS, HIGHLY PLASTIC, A-7-6	THE ANGULARITY OR ROUNDNESS OF SOIL GRAINS IS DESIGNATED BY THE TERMS:	ROCK MATERIALS ARE TYPICALLY DIVIDED AS FOLLOWS:	ARGILLACEOUS - APPLIED TO ALL ROCKS OR SUBSTANCES COMPOSED OF CLAY MINERALS, OR HAVING
SOIL LEGEND AND AASHTO CLASSIFICATION	ANGULAR, SUBANGULAR, SUBROUNDED, OR ROUNDED.	WEATHERED NON-COASTAL PLAIN MATERIAL THAT WOULD YIELD SPT N VALUES > 100 BLOWS PER FOOT IF TESTED.	A NOTABLE PROPORTION OF CLAY IN THEIR COMPOSITION, SUCH AS SHALE, SLATE, ETC. ARTESIAN - GROUND WATER THAT IS UNDER SUFFICIENT PRESSURE TO RISE ABOVE THE LEVEL AT
CEMEDAL CRAMIII AD MATERIAL C CILTCLAY MATERIAL C	MINERALOGICAL COMPOSITION	FINE TO COARSE CRAIN ICNEOUS AND METAMORPHIC ROCK THAT	WHICH IT IS ENCOUNTERED, BUT WHICH DOES NOT NECESSARILY RISE TO OR ABOVE THE GROUND
CLASS. (≤ 35% PASSING "200) CRGANIC MATERIALS ORGANIC MATERIALS ORGANIC MATERIALS	MINERAL NAMES SUCH AS QUARTZ, FELDSPAR, MICA, TALC, KAOLIN, ETC.	CRYSTALLINE ROCK (CR) WOULD YIELD SPT REFUSAL IF TESTED. ROCK TYPE INCLUDES GRANITE, GNEISS, GABBRO, SCHIST, ETC.	SURFACE.
GROUP A-1 A-3 A-2 A-4 A-5 A-6 A-7 A-1, A-2 A-4, A-5	ARE USED IN DESCRIPTIONS WHEN THEY ARE CONSIDERED OF SIGNIFICANCE. COMPRESSIBILITY	NON CONSTALLING FINE TO COARSE GRAIN METAMORPHIC AND NON-COASTAL PLAIN	CALCAREOUS (CALC.) - SOILS THAT CONTAIN APPRECIABLE AMOUNTS OF CALCIUM CARBONATE.
00000000000000000000000000000000000000	SLIGHTLY COMPRESSIBLE LL < 31	ROCK (NCR) SEDIMENTARY ROCK THAT WOULD YEILD SPT REFUSAL IF TESTED. ROCK TYPE INCLUDES PHYLLITE, SLATE, SANDSTONE, ETC.	COLLUVIUM - ROCK FRAGMENTS MIXED WITH SOIL DEPOSITED BY GRAVITY ON SLOPE OR AT BOTTOM OF SLOPE.
SYMBOL 000000000000000000000000000000000000	MODERATELY COMPRESSIBLE LL = 31 - 50 HIGHLY COMPRESSIBLE LL > 50	COASTAL PLAIN COASTAL PLAIN SEDIMENTS CEMENTED INTO ROCK, BUT MAY NOT YIELD SEDIMENTARY ROCK SPT REFUSAL. ROCK TYPE INCLUDES LIMESTONE, SANDSTONE, CEMENTED	CORE RECOVERY (REC.) - TOTAL LENGTH OF ALL MATERIAL RECOVERED IN THE CORE BARREL DIVIDED
7. PASSING SILT- SILT- MUCK,	PERCENTAGE OF MATERIAL	(CP) SHELL BEDS, ETC.	BY TOTAL LENGTH OF CORE RUN AND EXPRESSED AS A PERCENTAGE.
*40 30 MX 50 MX 51 MN S0ILS COILS COILS PEAT	GRANULAR SILT - CLAY	WEATHERING WEATHERING	DIKE - A TABULAR BODY OF IGNEOUS ROCK THAT CUTS ACROSS THE STRUCTURE OF ADJACENT ROCKS OR CUTS MASSIVE ROCK.
13 M 2 S M 15 M 2 S M 2 S M 2 S M 2 S M 2 S M 2 S M 2 S M 3 S M 3 S M 1	ORGANIC MATERIAL SOILS SOILS OTHER MATERIAL TRACE OF ORGANIC MATTER 2 - 3% 3 - 5% TRACE 1 - 10%	FRESH ROCK FRESH, CRYSTALS BRIGHT, FEW JOINTS MAY SHOW SLIGHT STAINING, ROCK RINGS UNDER HAMMER IF CRYSTALLINE.	<u>DIP</u> - THE ANGLE AT WHICH A STRATUM OR ANY PLANAR FEATURE IS INCLINED FROM THE
MATERIAL PASSING *40 SOILS WITH	LITTLE ORGANIC MATTER 3 - 5% 5 - 12% LITTLE 10 - 20%	VERY SLIGHT ROCK GENERALLY FRESH, JOINTS STAINED, SOME JOINTS MAY SHOW THIN CLAY COATINGS IF OPEN,	HORIZONTAL.
LL 48 MX 41 MN LITTLE OR PI 6 MX NP 10 MX 10 MX 11 MN 11 MN 10 MX 10 MX 11 MN 11 MN 11 MN 11 MN 10 MX 10 MX 11 MN 11	MODERATELY ORGANIC 5 - 10% 12 - 20% SOME 20 - 35% HIGHLY ORGANIC > 10% > 20% HIGHLY 35% AND ABOVE	(V SLI.) CRYSTALS ON A BROKEN SPECIMEN FACE SHINE BRIGHTLY. ROCK RINGS UNDER HAMMER BLOWS IF	DIP DIRECTION (DIP AZIMUTH) - THE DIRECTION OR BEARING OF THE HORIZONTAL TRACE OF THE LINE OF DIP, MEASURED CLOCKWISE FROM NORTH.
CROIDE INDEX A A A AMY S.MY 12 MY 16 MY NO MY AMOUNTS DE	GROUND WATER	OF A CRYSTALLINE NATURE. SLIGHT ROCK GENERALLY FRESH, JOINTS STAINED AND DISCOLORATION EXTENDS INTO ROCK UP TO	FAULT - A FRACTURE OR FRACTURE ZONE ALONG WHICH THERE HAS BEEN DISPLACEMENT OF THE
USIAL TYPES STONE FRACS ORGANIC SUILS	✓ WATER LEVEL IN BORE HOLE IMMEDIATELY AFTER DRILLING	(SLI.) 1 INCH. OPEN JOINTS MAY CONTAIN CLAY. IN GRANITOID ROCKS SOME OCCASIONAL FELDSPAR	SIDES RELATIVE TO ONE ANOTHER PARALLEL TO THE FRACTURE.
OF MAJOR GRAVEL, AND SAND GRAVEL AND SAND SOULS SOULS	STATIC WATER LEVEL AFTER 24 HOURS	CRYSTALS ARE DULL AND DISCOLORED. CRYSTALLINE ROCKS RING UNDER HAMMER BLOWS.	FISSILE - A PROPERTY OF SPLITTING ALONG CLOSELY SPACED PARALLEL PLANES.
MATERIALS SANU	✓ PERCHED WATER, SATURATED ZONE, OR WATER BEARING STRATA	MODERATE SIGNIFICANT PORTIONS OF ROCK SHOW DISCOLORATION AND WEATHERING EFFECTS. IN GRANITOID ROCKS, MOST FELDSPARS ARE DULL AND DISCOLORED, SOME SHOW CLAY. ROCK HAS	FLOAT - ROCK FRAGMENTS ON SURFACE NEAR THEIR ORIGINAL POSITION AND DISLODGED FROM PARENT MATERIAL.
GEN. RATING AS SUBGRADE EXCELLENT TO GOOD FAIR TO POOR POOR POOR UNSUITABLE	_	DULL SOUND UNDER HAMMER BLOWS AND SHOWS SIGNIFICANT LOSS OF STRENGTH AS COMPARED WITH FRESH ROCK.	FLOOD PLAIN (FP) - LAND BORDERING A STREAM, BUILT OF SEDIMENTS DEPOSITED BY THE STREAM.
PI OF A-7-5 SUBGROUP IS ≤ LL - 30 ; PI OF A-7-6 SUBGROUP IS > LL - 30	— ○- MI► SPRING OR SEEP	MODERATELY ALL ROCK EXCEPT QUARTZ DISCOLORED OR STAINED. IN GRANITOID ROCKS, ALL FELDSPARS DULL	FORMATION (FM.) - A MAPPABLE GEOLOGIC UNIT THAT CAN BE RECOGNIZED AND TRACED IN THE
CONSISTENCY OR DENSENESS	MISCELLANEOUS SYMBOLS	SEVERE AND DISCOLORED AND A MAJORITY SHOW KAOLINIZATION, ROCK SHOWS SEVERE LOSS OF STRENGTH	FIELD.
PRIMARY SOIL TYPE COMPACTNESS OR RANGE OF STANDARD RANGE OF UNCONFINED PENETRATION RESISTENCE COMPRESSIVE STRENGTH	ROADWAY EMBANKMENT (RE) 25/025 DIP & DIP DIRECTION	(MOD. SEV.) AND CAN BE EXCAVATED WITH A GEOLOGIST'S PICK. ROCK GIVES 'CLUNK' SOUND WHEN STRUCK. IF TESTED, WOULD YIELD SPT REFUSAL	JOINT - FRACTURE IN ROCK ALONG WHICH NO APPRECIABLE MOVEMENT HAS OCCURRED. LEDGE - A SHELF-LIKE RIDGE OR PROJECTION OF ROCK WHOSE THICKNESS IS SMALL COMPARED TO
CONSISTENCY (N-VALUE) (TONS/FT ²)	WITH SOIL DESCRIPTION OF ROCK STRUCTURES	SEVERE ALL ROCK EXCEPT QUARTZ DISCOLORED OR STAINED. ROCK FABRIC CLEAR AND EVIDENT BUT	ITS LATERAL EXTENT.
GENERALLY VERY LOOSE (4	SOIL SYMBOL SOIL SYMBOL SPT DAT TEST BORING SLOPE INDICATOR INSTALLATION	(SEV.) REDUCED IN STRENGTH TO STRONG SOIL. IN GRANITOID ROCKS ALL FELDSPARS ARE KAOLINIZED TO SOME EXTENT. SOME FRAGMENTS OF STRONG ROCK USUALLY REMAIN.	LENS - A BODY OF SOIL OR ROCK THAT THINS OUT IN ONE OR MORE DIRECTIONS.
GRANULAR LOOSE 4 TO 10 GRANULAR MEDIUM DENSE 10 TO 30 N/A	지	IF TESTED, WOULD YIELD SPT N VALUES > 100 BPF	MOTTLED (MOT.) - IRREGULARLY MARKED WITH SPOTS OF DIFFERENT COLORS. MOTTLING IN SOILS
(NON-COHESIVE)	ARTIFICIAL FILL (AF) OTHER THAN ROADWAY EMBANKMENT AUGER BORING CONE PENETROMETER TEST	VERY ALL ROCK EXCEPT QUARTZ DISCOLORED OR STAINED. ROCK FABRIC ELEMENTS ARE DISCERNIBLE SEVERE BUT MASS IS EFFECTIVELY REDUCED TO SOIL STATUS, WITH ONLY FRAGMENTS OF STRONG ROCK	USUALLY INDICATES POOR AERATION AND LACK OF GOOD DRAINAGE. PERCHED WATER - WATER MAINTAINED ABOVE THE NORMAL GROUND WATER LEVEL BY THE PRESENCE
VERY SOFT < 2 < 0.25	INFERRED SOIL BOUNDARY CORE BORING SOUNDING ROD	(V SEV.) REMAINING, SAPROLITE IS AN EXAMPLE OF ROCK WEATHERED TO A DEGREE THAT ONLY MINOR	OF AN INTERVENING IMPERVIOUS STRATUM.
GENERALLY SOFT 2 TO 4 0.25 TO 0.5	MWC MOUNTAINS US.	VESTIGES OF ORIGINAL ROCK FABRIC REMAIN. <u>IF TESTED, WOULD YIELD SPT N VALUES < 100 BPF</u>	RESIDUAL (RES.) SOIL - SOIL FORMED IN PLACE BY THE WEATHERING OF ROCK.
SILT-CLAY MEDIUM STIFF 4 TO 8 0.5 TO 1.0 MATERIAL STIFF 8 TO 15 1 TO 2	INFERRED ROCK LINE MONITORING WELL WITH CORE	COMPLETE ROCK REDUCED TO SOIL. ROCK FABRIC NOT DISCERNIBLE, OR DISCERNIBLE ONLY IN SMALL AND SCATTERED CONCENTRATIONS, QUARTZ MAY BE PRESENT AS DIKES OR STRINGERS, SAPROLITE IS	ROCK QUALITY DESIGNATION (ROD) - A MEASURE OF ROCK QUALITY DESCRIBED BY TOTAL LENGTH OF ROCK SEGMENTS EQUAL TO OR GREATER THAN 4 INCHES DIVIDED BY THE TOTAL LENGTH OF CORE
(COHESIVE) VERY STIFF 15 TO 30 2 TO 4 HARD > 30 > 4	***** ALLUVIAL SOIL BOUNDARY A PIEZUMETER SPT N-VALUE	ALSO AN EXAMPLE.	RUN AND EXPRESSED AS A PERCENTAGE.
TEXTURE OR GRAIN SIZE	RECOMMENDATION SYMBOLS	ROCK HARDNESS	SAPROLITE (SAP.) - RESIDUAL SOIL THAT RETAINS THE RELIC STRUCTURE OR FABRIC OF THE PARENT
U.S. STD. SIEVE SIZE 4 10 40 60 200 270	XX INDEPCTITE	VERY HARD CANNOT BE SCRATCHED BY KNIFE OR SHARP PICK, BREAKING OF HAND SPECIMENS REQUIRES SEVERAL HARD BLOWS OF THE GEOLOGIST'S PICK,	ROCK. SILL - AN INTRUSIVE BODY OF IGNEOUS ROCK OF APPROXIMATELY UNIFORM THICKNESS AND
OPENING (MM) 4.76 2.00 0.42 0.25 0.075 0.053	UNDERCUT UNDERCUT UNSUITABLE WASTE USED IN THE TOP 3 FEET OF	HARD CAN BE SCRATCHED BY KNIFE OR PICK ONLY WITH DIFFICULTY, HARD HAMMER BLOWS REQUIRED	RELATIVELY THIN COMPARED WITH ITS LATERAL EXTENT, THAT HAS BEEN EMPLACED PARALLEL TO
BOULDER COBBLE GRAVEL COARSE FINE SILT CLAY	SHALLOW UNDERCUT UNCLASSIFIED EXCAVATION - OSED IN THE TOP 3 FEET OF ACCEPTABLE DEGRADABLE ROCK EMBANKMENT OR BACKFILL	TO DETACH HAND SPECIMEN.	THE BEDDING OR SCHISTOSITY OF THE INTRUDED ROCKS.
(BLDR.) (COB.) (GR.) (CSE. SD.) (F SD.) (SL.) (CL.)	ABBREVIATIONS	MODERATELY CAN BE SCRATCHED BY KNIFE OR PICK. GOUGES OR GROOVES TO 0.25 INCHES DEEP CAN BE HARD EXCAVATED BY HARD BLOW OF A GEOLOGIST'S PICK, HAND SPECIMENS CAN BE DETACHED	SLICKENSIDE - POLISHED AND STRIATED SURFACE THAT RESULTS FROM FRICTION ALONG A FAULT OR SLIP PLANE.
GRAIN MM 305 75 2.0 0.25 0.05 0.005	AR - AUGER REFUSAL MED MEDIUM VST - VANE SHEAR TEST	BY MODERATE BLOWS.	STANDARD PENETRATION TEST (PENETRATION RESISTANCE) (SPT) - NUMBER OF BLOWS (N OR BPF) OF
SIZE IN. 12 3	BT - BORING TERMINATED MICA MICACEOUS WEA WEATHERED CL CLAY MOD MODERATELY 7 - UNIT WEIGHT	MEDIUM CAN BE GROOVED OR GOUGED 0.05 INCHES DEEP BY FIRM PRESSURE OF KNIFE OR PICK POINT. CAN BE EXCAVATED IN SMALL CHIPS TO PEICES I INCH MAXIMUM SIZE BY HARD BLOWS OF THE	A 140 LB. HAMMER FALLING 30 INCHES REQUIRED TO PRODUCE A PENETRATION OF 1 FOOT INTO SOIL WITH A 2 INCH OUTSIDE DIAMETER SPLIT SPOON SAMPLER, SPT REFUSAL IS PENETRATION EQUAL
SOIL MOISTURE - CORRELATION OF TERMS	$oldsymbol{\bot}$ CPT - CONE PENETRATION TEST NP - NON PLASTIC $oldsymbol{\gamma}_{ m d}$ - DRY UNIT WEIGHT	POINT OF A GEOLOGIST'S PICK.	TO OR LESS THAN 0.1 FOOT PER 60 BLOWS.
SOIL MOISTURE SCALE FIELD MOISTURE GUIDE FOR FIELD MOISTURE DESCRIPTION	CSE COARSE ORG ORGANIC DMT - DILATOMETER TEST PMT - PRESSUREMETER TEST SAMPLE ABBREVIATIONS	SOFT CAN BE GROVED OR GOUGED READILY BY KNIFE OR PICK, CAN BE EXCAVATED IN FRAGMENTS FROM CHIPS TO SEVERAL INCHES IN SIZE BY MODERATE BLOWS OF A PICK POINT, SMALL, THIN	STRATA CORE RECOVERY (SREC.) - TOTAL LENGTH OF STRATA MATERIAL RECOVERED DIVIDED BY TOTAL LENGTH OF STRATUM AND EXPRESSED AS A PERCENTAGE.
	DPT - DYNAMIC PENETRATION TEST SAP SAPROLITIC S - BULK	PIECES CAN BE BROKEN BY FINGER PRESSURE.	STRATA ROCK QUALITY DESIGNATION (SRQD) - A MEASURE OF ROCK QUALITY DESCRIBED BY TOTAL
(SAT.) FROM BELOW THE GROUND WATER TABLE	e - VOID RATIO SD SAND, SANDY SS - SPLIT SPOON F - FINE SL SILT, SILTY ST - SHELBY TUBE	VERY CAN BE CARVED WITH KNIFE, CAN BE EXCAVATED READILY WITH POINT OF PICK, PIECES I INCH SOFT OR MORE IN THICKNESS CAN BE BROKEN BY FINGER PRESSURE. CAN BE SCRATCHED READILY BY	LENGTH OF ROCK SEGMENTS WITHIN A STRATUM EQUAL TO OR GREATER THAN 4 INCHES DIVIDED BY THE TOTAL LENGTH OF STRATA AND EXPRESSED AS A PERCENTAGE.
PLASTIC LIQUID LIMIT	FOSS FOSSILIFEROUS SLI SLIGHTLY RS - ROCK FRAC FRACTURED, FRACTURES TCR - TRICONE REFUSAL RT - RECOMPACTED TRIAXIAL	FINGERNALL.	TOPSOIL (TS.) - SURFACE SOILS USUALLY CONTAINING ORGANIC MATTER.
RANGE - WET - (W) SEMISULIDI REUDIRES DRYING TU	FRAGS FRAGMENTS	FRACTURE SPACING BEDDING	BENCH MARK: BM 52, -BYI- STA 6+96.08, 32.09' RT, BENCHTIE SET
(PI) PL PLASTIC LIMIT	HI HIGHLY V - VERY RATIO	TERM SPACING TERM THICKNESS	IN 20 INCH PINE
OM OPTIMUM MOISTURE - MOIST - (M) SOLID; AT OR NEAR OPTIMUM MOISTURE	EQUIPMENT USED ON SUBJECT PROJECT	VERY WIDE MORE THAN 10 FEET VERY THICKLY BEDDED 4 FEET WIDE 3 TO 10 FEET THICKLY BEDDED 1.5 - 4 FEET	ELEVATION: 707.68 FEET
SL SHRINKAGE LIMIT	DRILL UNITS: ADVANCING TOOLS: HAMMER TYPE: CME-45C CLAY BITS X AUTOMATIC MANUAL	MODERATELY CLOSE	NOTES:
- DRY - (D) REQUIRES ADDITIONAL WATER TO ATTAIN OPTIMUM MOISTURE	CI CONTINUOUS ELICUT AUSED	VERY CLOSE LESS THAN 0.16 FEET THICKLY LAMINATED 0.008 - 0.03 FEET	C.I CAVED-IN
	CME-55 == CONE 3/25	THINLY LAMINATED < 0.008 FEET INDURATION	Sin Careb iii
PLASTICITY		FOR SEDIMENTARY ROCKS, INDURATION IS THE HARDENING OF MATERIAL BY CEMENTING, HEAT, PRESSURE, ETC.	1
PLASTICITY INDEX (PI) NON PLASTIC 0-5 VERY LOW	L_ CME-550 L_ HARD FACED FINGER BITS X-N Q X-N Q	RUBBING WITH FINGER FREES NUMEROUS GRAINS;	
SLIGHTLY PLASTIC 6-15 SLIGHT MODERATELY PLASTIC 16-25 MEDIUM	VANE SHEAR TEST CASING WY ADVANCER HAND TOOLS:	GENILE BLUW BY HAMMER DISINTEGRATES SAMPLE.	
HIGHLY PLASTIC 26 OR MORE HIGH	POSTABLE HOLET TRICONE CETEL TEETH POST HOLE DIGGER	MODERATELY INDURATED GRAINS CAN BE SEPARATED FROM SAMPLE WITH STEEL PROBE: BREAKS EASILY WHEN HIT WITH HAMMER.	
COLOR	TRICONE TUNGCARB.	GRAINS ARE DIFFICULT TO SEPARATE WITH STEEL PROBE;	
DESCRIPTIONS MAY INCLUDE COLOR OR COLOR COMBINATIONS (TAN, RED, YELLOW-BROWN, BLUE-GRAY).	X CME-550X X CORE BIT	INDURATED DIFFICULT TO BREAK WITH HAMMER.	
MODIFIERS SUCH AS LIGHT, DARK, STREAKED, ETC. ARE USED TO DESCRIBE APPEARANCE.		EXTREMELY INDURATED SHARP HAMMER BLOWS REQUIRED TO BREAK SAMPLE; SAMPLE BREAKS ACROSS GRAINS.	DATE: 8-15-14
		SHIFTLE BREHAS HURUSS URHINS.	DATE: 8-10-14





GEOTECHNICAL BORING REPORT BORE LOG

		BORE LOG									
WBS 44381.1.1		ITY UNION	GEOLOGIST C. Tremblay		WBS 44381.1.1			TY UNION	V 5 11 ·	GEOLOGIST C. Tremblay	
	o. 576 on SR 1362 (Chestnut Lane		ALIONINE :	GROUND WTR (ft)			76 on SR 1362 (Chestnut Lane			ALIONIE :-	GROUND WTR
BORING NO. EB1-A	STATION 53+98	OFFSET 36 ft LT	ALIGNMENT -L2-	0 HR. 16.8 Caved	BORING NO. EB1-B		STATION 53+79	OFFSET 26 ft R		ALIGNMENT -L2-	0 HR. 18.1 Cave
		1	<u> </u>						<u> </u>	<u> </u>	
			, 								
-			SURFACE WATER DEPTH	N/A						SURFACE WATER DEPTH	I N/A
BORING NO. EB1-A COLLAR ELEV. 696.1 ft DRILL RIG/HAMMER EFF./DATE AND	TOTAL DEPTH 26.4 ft ME9553 CME-550X 80% 12/15/2017 START DATE 08/20/18 UNT 0.5ft 0 25 50 5 10	NORTHING	S. Augers HAMI SURFACE WATER DEPTH N SOIL AND ROCK DESELEV. (ft) GROUND SURFACE RESIDUAL Gray and brown, silty C Note: 0-0.5' Agricu 690.1 Tan and brown, clayer	24 HR. 16.5 Caved MER TYPE Automatic N/A SCRIPTION DEPTH (ft) FACE 0.0 CLAY (A-7-6) Itural Till 6.0 V SILT (A-4) POCK VOLCANIC 17.0 ROCK NIC 23.0 ROCK NIC 26.4 Igger Refusal at stalline Rock:	COLLAR ELEV. 695.7 ft DRILL RIG/HAMMER EFF./DA DRILLER C. Meatyard ELEV College College G95 G94.7 1.0 7 G92.2 3.5 6 G80 G89.7 6.0 5 G87.2 8.5 6 G85 G82.2 13.5 6 G87.2 18.5 65 G75 G87.2 23.5 65	TE AME95 OW COUNT 0.5ft 0.5 7 10 7 12 8 8 6 9 10 8 35/0.3	TOTAL DEPTH 31.8 ft 553 CME-550X 80% 12/15/2017 START DATE 08/20/18 BLOWS PER FOC 0 25 50 117	NORTHING 488 DRILL COMP. DATE 0: SAMI NO. 75	D D M D D	EASTING 1,499,585 I.S. Augers HA SURFACE WATER DEPTH SOIL AND ROCK I Gray, tan, and brown, and brown, classes and tan, ME 673.7 RESIDU Gray and brown, classes and tan, ME Gray and brown, classes and tan, ME	24 HR. 18.0 Cave MMER TYPE Automatic I N/A DESCRIPTION DESCRIPTION 1 DES
			•							-	
			• •							-	
			- -							- -	
			•							-	
			- -		‡					<u>-</u>	
			•							[
			• •		‡					-	
			-							E	
			· •							[
			- - -								
			• •							ţ	
			- -							<u>L</u>	
			- -							‡	
			• •							-	
			- ·							-	
			•							‡	
<u> </u>			-							†	

DocuSign Envelope ID: 258CDE9E-0DDB-4293-8F43-56BC7759614F

GEOTECHNICAL BORING REPORT

SHEET 7

MDC	11201	1 1				D 115909		ORE L	UG			GEOLOGIST C Trombley	
	44381		N D=!-	lac NI-		P U-5808			or CCV	Della	, o.d	GEOLOGIST C. Tremblay	CROUND WITE "
				ige inc		on SR 1362 (Chestnu	it Lane Co			Railro	aa	ALIGNIENE LO	GROUND WTR (f
	NG NO				-	TATION 54+37		OFFSET 3				ALIGNMENT -L2-	0 HR. 21.1 Caved
	AR ELI					OTAL DEPTH 36.0 f		NORTHING				EASTING 1,499,576	24 HR. 21.1 Caved
DRILL	RIG/HAN	MER E	FF./DA	TE A	ME9553	3 CME-550X 80% 12/15	2017		DRILL N	ЛЕТНО	D H.	S. Augers HA	MMER TYPE Automatic
DRIL	LER C	. Meaty	yard		S	TART DATE 08/27/1	8	COMP. DA	TE 08/	27/18		SURFACE WATER DEPTH	I N/A
LEV	DRIVE ELEV	DEPTH	BLC	w co	UNT	!	PER FOOT		SAMP.	lacksquare	1 L	SOIL AND ROCK D	ESCRIPTION
(ft)	(ft)	(ft)	0.5ft	0.5ft	0.5ft	0 25	50	75 100	NO.	МОІ		ELEV. (ft)	DEPTH (
695												695.0 GROUND SU	
-	694.0	1.0	6	9	11					D		RESIDU Gray, tan, and brown, s	
	691.5	3.5	8	10	12					_			
690	689.0	6.0	°	10	12	22				D		-	
Ī	003.0	-	12	18	25		3			D		. 687.0	8
685	686.5	- 8.5 -	20	31	33					D		Gray and brown, cla	
363		-										684.0	11
	681.5 -	- 12 5				:::: ::::		: : : :				WEATHEREI Brown, METAV	
80	001.5	- 13.5	29	43	57/0.3			100/0.8	,			•	
	7	-						T]				-	
	676.5	- - 18.5										•	
75		-	100/0.4	1				100/0.4	'			-	
	1	-								┡┻		• •	
	671.5	23.5	100/0.3					100/0.3	,				
70	+	-	100/0.0	1				100/0.3				_	
		-										•	
65	666.5	- 28.5 -	100/0.2					100/0.2	,			•	
,03	1	-										- •	
	661.5	- 22 5										662.0	33
660	001.5	_	60/0.1					60/0.1	'			CRYSTALLIN Brown, METAV	
-	659.0	36.0	60/0.0					60/0.0	+			659.0	36
	1	-									F	Boring Terminated by Elevation 659.0 ft in C METAVOLO	Crystalline Rock:
	1	_										- WETAVOLC	DANIC
	1	-											
	1	_									1 1		
	+	-									1 H	_	
	1	-									1 F	•	
	1	-									F	•	
	1	-										- ,	
	1	_									1		
	+	-									H		
	7	-									l F	- ·	
	1	-										•	
		_										-	
	1	_									1 1		
	-	_									F	•	
	4	-									F	-	
	‡	-											
	}	-									1 E		
	4	<u> </u>									F	=	
	‡	-										•	
	1	-										•	
- 1			1	I	1	l					. 1		
	+	Ī										-	
	† 	- -										_	

SHEET 8


GEOTECHNICAL BORING REPORT BORE LOG

							B	ORE L	.OG						
WBS	44381	1.1.1			TI	IP U-5808	COUNT	Y UNION				GEOLOGIST C. Trem	blay		
SITE	DESC	RIPTIO	N Bri	dge No	576	on SR 1362 (C	hestnut Lane Co	onnector) ov	er CSX I	Railro	ad		GRO	OUND WTR	≀ (ft
BOR	ING NO). B1-E	3		S.	TATION 54+3	0	OFFSET :	33 ft RT			ALIGNMENT -L2-	0 H	R. 1	N/A
COL	LAR EL	.EV. 69	96.3 ft		T	OTAL DEPTH	46.5 ft	NORTHING	3 488,6	13		EASTING 1,499,623	24 H	R. 2	1.0
DRILL	RIG/HAI	MMER E	FF./DA	TE A	ME9553	3 CME-550X 80%	12/15/2017		DRILL M	ETHO) Н.	S. Augers	HAMMER TY	PE Automa	tic
DRIL	LER C	. Meaty	yard		S.	TART DATE 0	8/22/18	COMP. DA	TE 08/2	24/18		SURFACE WATER DE	PTH N/A		
ELEV (ft)	DRIVE ELEV (ft)	DEPTH (ft)	0.5ft	OW CO		0 25	OWS PER FOOT	7 5 100	SAMP. NO.	MOI	L O G	SOIL AND RO	CK DESCRIPT	TION DEPT	¯H (fi
700											-	-			
695	695.3	1.0	8	8	10					D			D SURFACE SIDUAL	(Δ-7-6)	0.
	692.8	3.5	12	14	21					М		Gray, tari, and bio	WII, SIIIY CLAT	(A-7-0)	
690	690.3	6.0	8	18	18		•35 · · · · · ·	: : : :		M		690.8 Gray and brown		(A-4),	5.
	687.8	8.5	7	11	16	بز انتنا إ	∮ 36				-	sa	prolitic		
685		Ī	'	''		6 27				М		_			
	682.8 ·	13.5	27	33	54			↓ <u>:</u> : : :							
680		‡	21	33	54			87 :		М	F				
	677.8	18.5									E	-			
675		‡	26	18	21		. 1 39			D	-	0740			
075	672.8 -	† 					· 			•			ERED ROCK		21.
.=.	072.0	23.3	86	14/0.1				. 100/0.6	'			DIOWII, INL	TAVOLOANIC	•	
670	<u>-</u>	‡										-			
	667.8	+ 28.5 +	41	59/0.4				. 100/0.9	•						
665	_	Ŧ						1				_664.8 CRYSTA	LLINE ROCK		31.
		‡										Brown and gray	, METAVOLC	ANIC	
660	_	‡				-						-			
		<u> </u>													
655		‡										_			
		‡													
650		Ī										_649.8			46.
		‡] [Boring Terminated Crystalline Roc	at Elevation 6- k: METAVOLC	49.8 ft in ANIC	
		‡										·			
	-	ŧ										_			
		Ŧ													
	-	‡										_			
		‡													
	-	ŧ									E	_			
		Ŧ													
	-	‡										_			
		‡													
	:	Ī										_			
	<u> </u>	Ī													
i.		‡													

GEOTECHNICAL BORING REPORT CORE LOG

WBS	VBS 44381.1.1 TIP U-5808 C GITE DESCRIPTION Bridge No. 576 on SR 1362 (Chestnut L								TNUC	ΥU	NION		GEOLOGIST C. Tremblay			
SITE	DESCR	IPTION	I Brid	ge No. 57	76 on S	SR 136	32 (Ches	tnut La	ane Co	onne	ctor) ov	er CSX Railroad			GROUN	ND WTR (ft)
BORI	NG NO.	. B1-B			STAT	ION	54+30			OF	FSET 3	33 ft RT	ALIGNMENT -L2-		0 HR.	N/A
COLL	AR ELI	EV. 69	6.3 ft		TOTA	AL DE	PTH 46.	5 ft		NO	RTHING	4 88,613	EASTING 1,499,623		24 HR.	21.0
DRILL	RIG/HAN	MER EF	F./DA	TE AME9	553 CN	ΛΕ-550)	< 80% 12A	/15/201	7	•		DRILL METHOD H.S	S. Augers	HAMME	R TYPE	Automatic
DRIL	LER C.	Meaty	ard		STAF	RT DA	TE 08/2	2/18		СО	MP. DA	TE 08/24/18	SURFACE WATER DE	PTH N/	4	
COR	SIZE	NQ Co	re				N 15.0 ft									
ELEV (ft)	RUN ELEV (ft)	DEPTH (ft)	RUN (ft)	DRILL RATE (Min/ft)	REC. (ft) %	RQD (ft) %	SAMP. NO.	STR REC. (ft) %	ATA RQD (ft) %	L O G	ELEV. (f		ESCRIPTION AND REMARK	S		DEPTH (ft)
664.8	664.0												Begin Coring @ 31.5 ft			
660	659.8	31.5 - - - 36.5	5.0	4:00/1.0 4:00/1.0 4:00/1.0 8:00/1.0 9:00/1.0	(2.3) 46%	(0.0) 0%		(8.9) 59%	(0.0) 0%		- 664.8 - -		CRYSTALLINE ROCK to v. sev. weathered, soft to se fracture spacing, METAVO			31.5 close
655		-	5.0	18:00/1.0 10:00/1.0 16:00/1.0 6:00/1.0	(3.6) 72%	(0.0) 0%					- - -					
	654.8	<u>41.5</u> - -	5.0	8:00/1.0 13:00/1.0 13:00/1.0 5:00/1.0 6:00/1.0	(3.0) 60%	(0.0)					- - -					
650	649.8	46.5		8:00/1.0							649.8	Borina Termir	ated at Elevation 649.8 ft in C	Crystallin	e Rock:	46.5
													METAVOLCANIC			

SHEET NO. 9



B1-B, Box 1 of 1, 31.5 feet to 46.5 feet.

SCALE 1:40 (1"=4")

ROCK CORE PHOTOGRAPHS

CHESTNUT LANE CONNECTOR (SR1362)
BRIDGE OVER CSX RR
UNION COUNTY, NORTH CAROLINA
WBS NO.: 44381.1.1, TIP NO.: U-5808



GEOTECHNICAL BORING REPORT BORE LOG


								<u>B</u>	ORE I		į		1			
	44381					IP U-5808		l	Y UNION				GEOLOGIST C. Tremb			
				lge No		on SR 1362		ut Lane Co				oad				ID WTR (f
	ING NO					TATION 5			OFFSET				ALIGNMENT -L2-		0 HR.	N/A
	LAR EL					OTAL DEP			NORTHIN				EASTING 1,499,658			7.2 Caved
				TE A		3 CME-550X			.				S. Augers			Automatic
DRIL	LER C		1			TART DAT			COMP. D.			/ 	SURFACE WATER DE	PTH N/A	١	
ELEV (ft)	DRIVE ELEV (ft)	DEPTH (ft)	0.5ft	0.5ft	0.5ft	0 :		PER FOOT 50	75 100	NO.	17	O I G	SOIL AND ROO	CK DESCI	RIPTION	DEPTH (
695							ı							D SURFAC	CE	(
	693.6 691.1	3.5	6	6	5	111					D		Gray, tan, and bro	SIDUAL wn, silty C	CLAY (A-7	7-6)
690	- 688.6 ·	6.0	6	5 9	7	12-				-	M		Gray and brown		ILT (A-4)	5),
685 686.1 8.5 9 15 681.1 13.5 8 13				18		33-			-	М		sa _l -	prolitic			
				15		1										
680	-	+	0	13	15		28			-	M		- 070.0			46
675	676.1 . -	18.5	35	39	61/0.3			 	100/0.8	•			676.6 WEATHI - Brown, ME	ERED RO	CK ANIC	18
670	671.1 _	23.5	100/0.3	ļ					100/0.3	ļ			_			
	668.6	26.0	60/0.0						60/0.0	 			668.6 CRYSTA	LLINE RC	OCK	26
005		‡											Brown and gray			
665	-	‡								1			-			
		‡														
660	=	ŧ							+	 			-			
		<u> </u>														
655	- -	<u> </u>											-			
	· ·									1			651.6 Boring Terminated Crystalline Rock			
													-			

GEOTECHNICAL BORING REPORT CORE LOG

SHEET 10

					_						RE LUG	1	
-	44381				L	U-580					NION	GEOLOGIST C. Tremblay	1
SITE	DESCR	RIPTIO	N Bric	lge No. 5	76 on	SR 13	62 (Ches	tnut L	ane C	onne	ctor) over CSX Railroad		GROUND WTR (ft)
BOR	ING NO	. B2-A			STA	TION	55+47			OFI	FSET 27 ft LT	ALIGNMENT -L2-	0 HR. N/A
COLI	LAR EL	EV . 69	94.6 ft		тот	AL DE	PTH 43	.0 ft		NO	RTHING 488,739	EASTING 1,499,658	24 HR. 17.2 Caved
DRILL	RIG/HAN	MMER E	FF./DA	TE AMES	9553 CI	ME-550	X 80% 12	/15/201	7		DRILL METHOD H.S	S. Augers HAMI	MER TYPE Automatic
DRIL	LER C	. Meaty	/ard		STA	RT DA	TE 08/3	0/18		СО	MP. DATE 08/30/18	SURFACE WATER DEPTH	N/A
	E SIZE				-		N 17.0 f					L	
ELEV	RUN ELEV	DEPTH		DRILL		JN RQD	SAMP.		ATA RQD	L			
(ft)	ELEV (ft)	(ft)	(ft)	RATE (Min/ft)	(ft) %	(ft) %	NO.	(ft) %	(ft) %	O G	D ELEV. (ft)	ESCRIPTION AND REMARKS	DEPTH (ft)
668.6	(1-7)			()	/6	70		/0	/0		LLLV. (II)	Begin Coring @ 26.0 ft	DEI III (II)
000.0	668.6 -	26.0	5.0	N=60/0.0	(1.8)	(0.0)		(7.2)	(1.8) 11%		- 668.6	CRYSTALLINE ROCK	26.0
665	-	ļ.		N=60/0.0 4:00/1.0 6:00/1.0 4:00/1.0 4:00/1.0	36%	0%		42%	11%		- Brown and gray, v - moderately	v. sev. weathered to fresh, soft to have close fracture spacing, METAVOLO	rd, v. close to CANIC
000	663.6 -	31.0		4:00/1.0 4:00/1.0							<u>-</u> •		
		_	5.0	3:00/1.0 5:00/1.0	[(1.6)	(0.0) 0%					• •		
660	-	<u> </u>		5:00/1.0	1	•,•					-		
	658.6 -	36.0	5.0	4:00/1.0 3:00/1.0 6:00/1.0	(1.9)	(0.0)					•		
	-	Ī	3.0	1 8:00/1.0	38%	0%					· -		
655		ļ.,,		5:00/1.0 6:00/1.0							· -		
	653.6 -	-	2.0	6:00/1.0 8:00/1.0 3:00/1.0	(1.9)	(1.8)					•		
	651.6 -	43.0		4:00/0.0	95%	90%					- 651.6 - Boring Termin	ated at Elevation 651.6 ft in Crystall	ine Rock:
	-	<u> </u>									-	METAVOLCANIC	
	-	t								l			
	-	-									-		
	-	F									_		
	-	ļ									•		
	-	<u> </u>									-		
	-	‡									• •		
	-	<u> </u>									•		
	_	-									_		
	-	F									•		
	-	ļ									• •		
	-	‡									- ·		
	-	<u> </u>									• •		
	-	<u> </u>									- -		
	-	ŀ									•		
	-	F									•		
	_	ļ.									· -		
	-	ţ									•		
	-	<u> </u>									• •		
	-	ŀ									-		
	-	}								H	•		
	-	F									• •		
	-	F									- ·		
	-	‡									•		
	_	‡									<u>.</u>		
	-	ţ								<u> </u>	•		
	-	Ł											
	_	<u> </u>									_		
	-	ļ.									• •		
	-	‡									• •		
	-	ţ									-		
	-	ŀ											
	-	<u> </u>									-		
	_	Ţ									-		

SHEET NO. 11



B2-A, Box 1 of 1, 26.0 feet to 43.0 feet.

SCALE 1:40 (1"=4")

ROCK CORE PHOTOGRAPHS

CHESTNUT LANE CONNECTOR (SR1362)
BRIDGE OVER CSX RR
UNION COUNTY, NORTH CAROLINA
WBS NO.: 44381.1.1, TIP NO.: U-5808



GEOTECHNICAL BORING REPORT BORF LOG


												I	B	JK	EL	_O	G								
WBS	44381	1.1.1			TI	IP	U-5	5808			С	OU	NTY	' UN	ION					GEOLO	GIST C. T	reml	olay		
SITE	DESCR	RIPTIO	N Brid	lge No	576	on	SR	1362	(Cł	nestr	ut L	.ane	Cor	nnec	or) o	ver C	SX	Railro	oad	_				GROUI	ND WTR (1
BOR	ING NO	. B2-E	3		S.	TA	ΓΙΟΙ	N 5	5+45	5			-	OFF	SET	33 ft	RT			ALIGNM	IENT -L2-			0 HR.	22.3
COL	LAR EL	EV. 69	92.9 ft		T	ОТ	AL I	DEP.	тн	42.0	ft			NOR	THIN	G 4	88,69	95		EASTIN	G 1,499,6	99		24 HR.	22.0
DRILL	. RIG/HAI	MMER E	FF./DA	TE A	ME9553	3 CI	ME-5	550X	80%	12/1	5/20	17				DR	LL M	ETHC	DD H	.S. Augers			HAMN	IER TYPE	Automatic
DRIL	LER C	. Meat	yard		S ⁻	TAI	RTI	DAT	E 0	8/28/	/18			COM	P. DA	ATE	08/2	9/18		SURFAC	E WATER	R DE	PTH N	/A	
ELEV (ft)	DRIVE ELEV (ft)	DEPTH (ft)	0.5ft	0.5ft		0	1	2	BL 25	ows	50	R FC		75 	100		MP.	МО	L O II G	ELEV. (ft)	SOIL AND) RO	CK DES	CRIPTION	DEPTH (
695	-																			-	CD	OLIN	D SURF	-ACE	
690	691.9 - 689.4	3.5	7	8	9			17							::			D		692.9 - - -	Gray, tan, an	RE	SIDUAL		7-6)
	- 686.9	6.0	"	0	10			18	3									D		687.4	0			OU T /A 4	
685	85 9 13 684.4 8.5 8 14				16 16		· ·		2 29			 	· · · · · · · · · · · · · · · · · · ·		· ·			M M		- - - -	Gray and b	orowr sa	i, clayey prolitic	/ SILT (A-4),
880	679.4	13.5	16	17	47				-			: :	 		::			М		• - -					
675	- - - 674.4	185					: :	: :			:	¶	 		· ·			IVI	T.	675.9			ERED F		1
670		10.0	100/0.3	3				· · · · · · · · · · · · · · · · · · ·			- - -	 	 	· 1	00/0.3			abla		- - -	Brown	n, ME	TAVOL	CANIC	
70	669.4	23.5	100/0.3	3					:			 	 	: 1	00/0.3					- - -					
65	-664.4 -	28.5	100/0.2	2				: :	-		· ·	· ·	· ·	. 1	00/0.2					- - - -					
60	- - -							: :	-		-	· ·	· ·		· ·	: :				660.9	CRY Brown and		LLINE I		3: C
55	- -						 	: : 	: :			. : . : 	 		: : 					· - -					
	-						· ·						 							650.9	oring Termir	nated	at Eleva	ation 650.9	4:) ft in
	- - - - -	- - - - - -																		- - - - -	Crystalline	Roc	∢: MET <i>₽</i>	VOLCANI	С
	- - - -																			- - - -					
	- - -	 - -																		- - -					
	- -																			· - - -					
	- - -	 -																		- - - -					
	- - -	 																		- - -					
	- - -																			- - -					

GEOTECHNICAL BORING REPORT **CORE LOG**

											E LUG		
WBS 44381.1.1 TIP U-5808 C SITE DESCRIPTION Bridge No. 576 on SR 1362 (Chestnut Lateral Control of the Co									OUNT	ΥU	ION	GEOLOGIST C. Tremblay	
SITE	DESCR	IPTION	I Brid	ge No. 5	76 on	SR 13	62 (Ches	tnut La	ane C	onne	or) over CSX Railroad		GROUND WTR (ft)
BORI	NG NO.	B2-B			STA	TION	55+45			OFI	SET 33 ft RT	ALIGNMENT -L2-	0 HR. 22.3
COLI	AR ELE	EV. 69	2.9 ft		тот	AL DE	PTH 42	.0 ft		NO	THING 488,695	EASTING 1,499,699	24 HR. 22.0
				TE AME9					7		DRILL METHOD H.	<u> </u>	ER TYPE Automatic
	LER C.						TE 08/2		-	CO	P. DATE 08/29/18	SURFACE WATER DEPTH N/	
	E SIZE						N 10.0 f				1. DATE 00/20/10	OOKI AGE WATER DEI 1111/	
	DUN			DRILL	Rl	JN		STR REC.	ATA	L			
ELEV (ft)	ELEV	DEPTH (ft)	(ft)	RATE (Min/ft)	REC. (ft) %	RQD (ft) %	SAMP. NO.	REC. (ft) %	RQD (ft) %	Ö G		ESCRIPTION AND REMARKS	
	(ft)			(IVIIII/IL)	%	%		%	%		ELEV. (ft)	D 1 0 1 0 000 f	DEPTH (ft)
660.9 660	660.9	32.0	5.0	4:00/1.0	(1.6)	(0.0)		(3.8)	(0.0)		660.9	Begin Coring @ 32.0 ft CRYSTALLINE ROCK	32.0
	Ŧ	.		6:00/1.0 5:00/1.0	32%	0%		38%	0%		Brown and gray, sev	v. to v. sev. weathered, soft to modera ose fracture spacing, METAVOLCANI	tely hard, close
	655.9	37.0		6:00/1.0							lo v. ci	ose fracture spacing, METAVOLCAIN	
655	000.9	. 37.0	5.0	7:00/1.0 6:00/1.0	(2.2)	(0.0)							
	1	.		7:00/1.0 5:00/1.0	44%	0%							
	650.9	42.0		8:00/1.0 7:00/1.0							650.9		42.0
Ī	+			7.00/1.0							Boring Termi	nated at Elevation 650.9 ft in Crystallin	ne Rock:
	‡	.										METAVOLCANIC	
	1	.											
	+	-											
	1	.											
	1	.											
	+	-											
	Ŧ	.								F			
	- ‡	.											
	1	-											
	+	.											
	1	.											
	†	-											
	+	.											
	Ŧ	.											
	1	.											
	<u> </u>	.								1 -			
	+	.											
	7	.											
	1	.											
	Ţ	.								1 1			
	Ŧ	.											
	- ‡	.											
		.											
	+	.								H			
	Ŧ	.											
	- ‡	-											
	1	.								l			
	+	.								-			
	4	-								F			
	‡	.											
	1	.											
	7	-											
	‡	.											
	1												
	7	-											
	‡												
	‡	:											
	+	.											
	Ŧ	.											

SHEET 12

SHEET NO. 13



B2-B, Box 1 of 1, 32.0 feet to 42.0 feet.

SCALE 1:40 (1"=4")

ROCK CORE PHOTOGRAPHS

CHESTNUT LANE CONNECTOR (SR1362)
BRIDGE OVER CSX RR
UNION COUNTY, NORTH CAROLINA
WBS NO.: 44381.1.1, TIP NO.: U-5808



GEOTECHNICAL BORING REPORT BORE LOG

	BORE LOG								
	UNION	GEOLOGIST C. Tremblay	_	WBS 44381.1.1			ITY UNION	GEOLOGIST C. Tremblay	
SITE DESCRIPTION Bridge No. 576 on SR 1362 (Chestnut La			GROUND WTR (ft)			576 on SR 1362 (Chestnut Lane			GROUND WTR (ft
BORING NO. EB2-A STATION 56+20	OFFSET 27 ft LT	ALIGNMENT -L2-	0 HR. 19.0 Caved	BORING NO. EB2		STATION 56+30	OFFSET 39 ft RT	ALIGNMENT -L2-	0 HR. 26.1 Caved
COLLAR ELEV. 694.3 ft TOTAL DEPTH 23.5 ft	NORTHING 488,790	EASTING 1,499,712	24 HR. 18.8 Caved	COLLAR ELEV. 6		TOTAL DEPTH 33.7 ft	NORTHING 488,747	EASTING 1,499,764	24 HR. 21.4 Caved
DRILL RIG/HAMMER EFF./DATE AME9553 CME-550X 80% 12/15/2017			MER TYPE Automatic			9553 CME-550X 80% 12/15/2017	DRILL METHOD		MMER TYPE Automatic
DRILLER C. Meatyard START DATE 08/31/18	COMP. DATE 08/31/18	SURFACE WATER DEPTH N	I/A	DRILLER C. Mea	yard	START DATE 08/31/18	COMP. DATE 08/31/18	SURFACE WATER DEPTH	N/A
ELEV (ft)		SOIL AND ROCK DES	SCRIPTION DEPTH (ft)	ELEV DRIVE ELEV (ft) DEPTI	0.5ft 0.5ft 0.		75 100 NO. MOI G	1	ESCRIPTION
695		-694.3 GROUND SURF		695				CROUND CH	DEACE
4 8 12		Tan, gray, and reddish bro CLAY (A-7-6		691.9 1.0	5 6	6		692.9 GROUND SU RESIDU Top and brown silbu	AL
690 690.8 3.5 13 13 13		_	•	690 689.4 3.5		121 111		Tan and brown, silty	CLAY (A-7-6)
688.3 † 6.0 5 7 13	::: :::: M	-		686.9 1 6.0	7 7 9	9 • 16		+	
685 685.8 + 8.5 16 24 30	: : : : : : : : : :	F 686.3 Gray and brown, clayey	8.0 SILT (A-4),	685	5 6	9 15	· · · · · · M	684.9	8.
<u> </u>	4	saprolitic		684.4 8.5	11 16 3	31	: :::: M	Gray and brown, clay saprolit	yey SILT (A-4), ic
680.8 + 13.5		_		1 1					
680 7 21 27 48	D	 - -		680 679.4 13.5	10 20 2	22	· · · · · · D	-	
‡ _ :::: ::: ::	```\`\	-		‡				- -	
675 675.8 18.5 28 51 35		 -		675 674.4 18.5				_	
		-		‡	20 28 2	27	D D		
670.8 23.5	60/0.0	670.8 Boring Terminated by Au	23.5 Iner Refusal at	670				669.9	23.0
		Boring Terminated by Au Elevation 670.8 ft on Cry METAVOLCAN	stalline Rock:	669.4 23.5	100/0.4		100/0.4	WEATHEREI Brown, METAV	D ROCK OLCANIC
			0						
		_		665 664.4 28.5	100/0.3		· · 100/0.3	_	
		-		‡	100/0.0				
		-		660 659.4 33.5				650 2	33.7
		-		- 0.03.4 30.0	100/0.2		100/0.2	Boring Terminated at El Weathered Rock: ME	evation 659.2 ft in
		-		‡				- Weathered Nock. IVIL	TAVOLOANIO
		- -		‡				-	
		-		‡				-	
		-		‡				<u></u>	
		-		‡				-	
53/18		-		‡				-	
		- -		‡				F	
9:		-		‡				F	
		F		1 1 ‡				F	
회		F						-	
N. N.		F						-	
		F						-	
		[[
		[$\frac{1}{1}$				-	
		E							
<u> </u>		E						_	
		E						-	
		E						E	
		-						-	
6 		-							
$ar{\mathbb{Q}} ig ig ig ig $		-		 				-	







PROFILE (-L2-), LOOKING DOWNSTATION FROM END BENT 2.

SITE PHOTOGRAPHS

CHESTNUT LANE CONNECTOR (SR1362)
BRIDGE OVER CSX RR
UNION COUNTY, NORTH CAROLINA
WBS NO.: 44381.1.1, TIP NO.: U-5808





END BENT 1, LOOKING FROM RT TO LT.

END BENT 2, LOOKING FROM RT TO LT.

SITE PHOTOGRAPHS

CHESTNUT LANE CONNECTOR (SR1362)
BRIDGE OVER CSX RR
UNION COUNTY, NORTH CAROLINA
WBS NO.: 44381.1.1, TIP NO.: U-5808







BENT 1, LOOKING FROM RT TO LT.

BENT 2, LOOKING FROM RT TO LT.

SITE PHOTOGRAPHS

CHESTNUT LANE CONNECTOR (SR1362)
BRIDGE OVER CSX RR
UNION COUNTY, NORTH CAROLINA
WBS NO.: 44381.1.1, TIP NO.: U-5808

