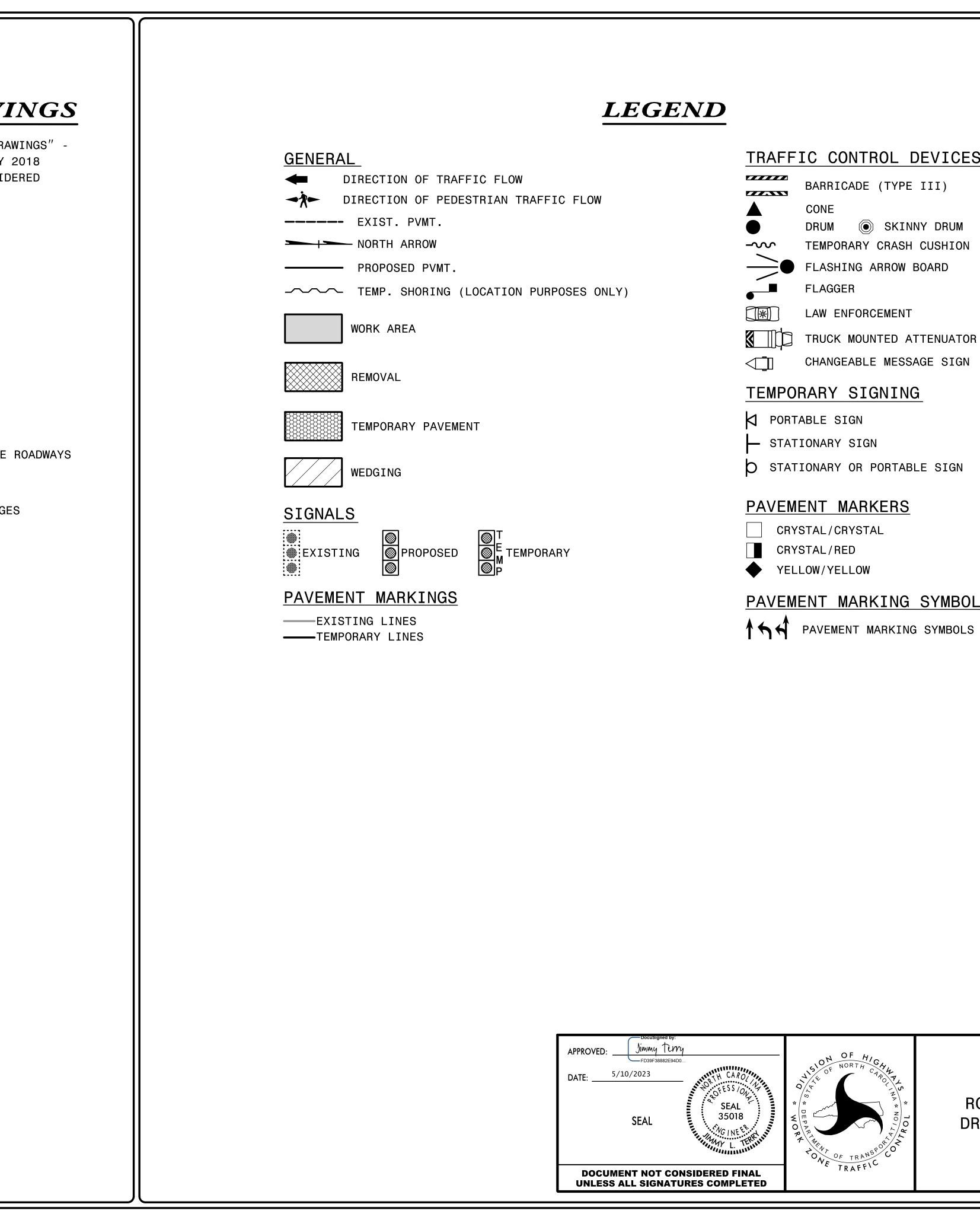
\_\_\_\_\_

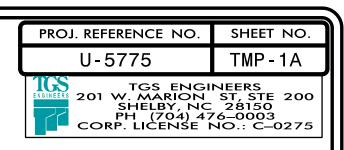
# ROADWAY STANDARD DRAWINGS

THE FOLLOWING ROADWAY STANDARDS AS SHOWN IN "ROADWAY STANDARD DRAWINGS" N.C. DEPARTMENT OF TRANSPORTATION - RALEIGH, N.C., DATED JANUARY 2018 ARE APPLICABLE TO THIS PROJECT AND BY REFERENCE HEREBY ARE CONSIDERED A PART OF THESE PLANS:

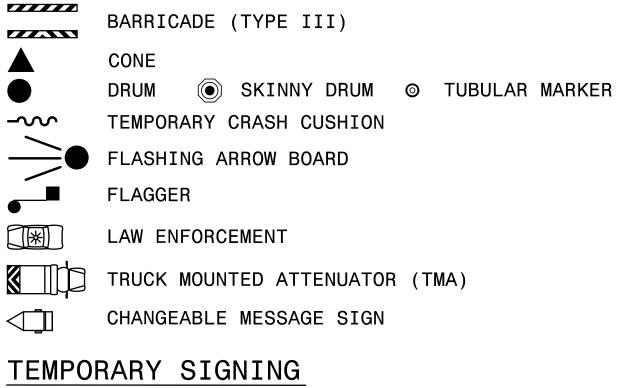
TITLE

| STD. NO. | TITLE  |
|----------|--|
|          |  |
| 1101.01  | WORK ZONE ADVANCE WARNING SIGNS              |
| 1101.02  | TEMPORARY LANE CLOSURES                      |
| 1101.03  | TEMPORARY ROAD CLOSURES                      |
| 1101.04  | TEMPORARY SHOULDER CLOSURES                  |
| 1101.11  | TRAFFIC CONTROL DESIGN TABLES                |
| 1110.01  | STATIONARY WORK ZONE SIGNS                   |
| 1110.02  | PORTABLE WORK ZONE SIGNS                     |
| 1130.01  | DRUM   |
| 1135.01  | CONES  |
| 1145.01  | BARRICADES                                   |
| 1150.01  | FLAGGING DEVICES                             |
| 1180.01  | SKINNY-DRUM                                  |
| 1205.01  | PAVEMENT MARKINGS - LINE TYPES AND OFFSETS   |
| 1205.02  | PAVEMENT MARKINGS - TWO-LANE AND MULTI-LANE  |
| 1205.04  | PAVEMENT MARKINGS - INTERSECTIONS            |
| 1205.05  | PAVEMENT MARKINGS - TURN LANES               |
| 1205.07  | PAVEMENT MARKINGS - PEDESTRIAN CROSSWALKS    |
| 1205.08  | PAVEMENT MARKINGS - SYMBOLS AND WORD MESSAGE |
| 1205.09  | PAVEMENT MARKINGS - PAINTED ISLANDS          |





## TRAFFIC CONTROL DEVICES



- O STATIONARY OR PORTABLE SIGN

### PAVEMENT MARKERS

### PAVEMENT MARKING SYMBOLS

#### ROADWAY STANDARD DRAWINGS & LEGEND