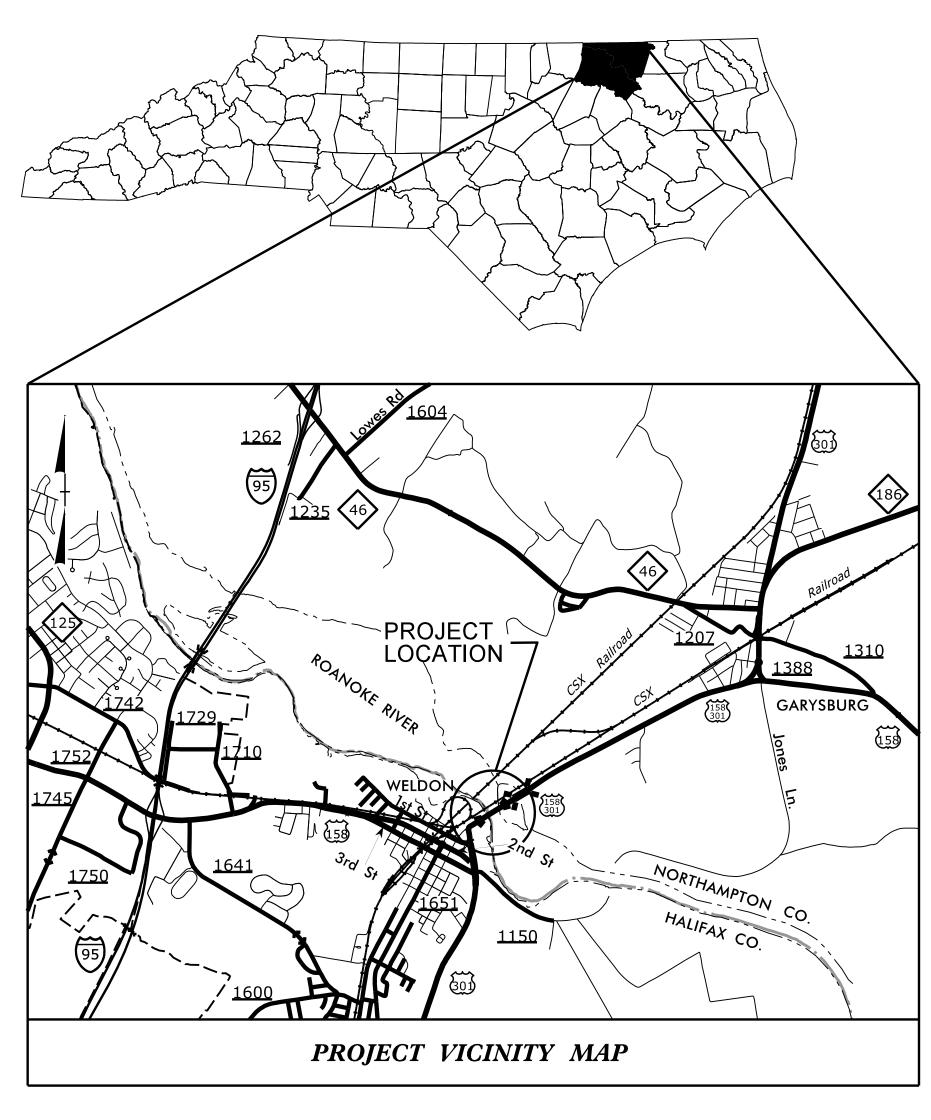
HALIFAX /NORTHAMPTON COUNTIES



LOCATION: BRIDGE #63 - US 158/US 301 OVER ROANOKE RIVER

TYPE OF WORK: LATEX MODIFIED CONCRETE OVERLAY, JOINT REPLACEMENTS, SUBSTRUCTURE REPAIRS AND PAINTING OF STEEL

WORK ZONE SAFETY & MOBILITY "from the MOUNTAINS to the COAST"

PLANS PREPARED BY:

MIKE RZEPKA, P.E. PROJECT ENGINEER

YVETTE MARIOTTE PROJECT DESIGN ENGINEER

T. M. SHERRILL, P.E. PRESERVATION AND REPAIR STAFF ENGINEER

NCDOT CONTACTS:



INDEX OF SHEETS

SHEET NO.

<u>TITLE</u>

TMP - 1 INDEX OF SHEETS

LIST OF APPLICABLE ROADWAY STANDARD DRAWINGS

TRAFFIC MANAGEMENT STRATEGY, GENERAL NOTES,

PHASING AND LOCAL NOTES

TMP-3 & 4 RIGHT HALF WORK AREA DETAILS

LEFT HALF WORK AREA DETAILS

DOCUMENT NOT CONSIDERED FINAL UNLESS ALL SIGNATURES COMPLETED



555 Fayetteville St, Suite 900 Raleigh, NC 27601

APPROVED: Michael T. Rzepka

DATE: 01BC3480C26049D... 10/19/2018 SEAL

SBP

TMP-1

ROADWAY STANDARD DRAWINGS

THE FOLLOWING ROADWAY STANDARDS AS APPEAR IN "ROADWAY STANDARD DRAWINGS" -PROJECT SERVICES UNIT - N.C. DEPARTMENT OF TRANSPORTATION - RALEIGH, N.C., DATED JANUARY 2018 ARE APPLICABLE TO THIS PROJECT AND BY REFERENCE HEREBY ARE CONSIDERED A PART OF THESE PLANS:

STD. NO.

TITLE

1101.01 WORK ZONE ADVANCE WARNING SIGNS

1101.02	TEMPORARY LANE CLOSURES
1101.04	TEMPORARY SHOULDER CLOSURES
1101.11	TRAFFIC CONTROL DESIGN TABLES
1110.01	STATIONARY WORK ZONE SIGNS
1110.02	PORTABLE WORK ZONE SIGNS
1130.01	DRUMS
1135.01	CONES
1145.01	BARRICADES
1165.01	TRUCK MOUNTED ATTENUATOR
1205.01	PAVEMENT MARKINGS - LINE TYPES AND OFFSETS
1205.02	PAVEMENT MARKINGS - TWO-LANE AND MULTI-LANE ROADWAYS
1205.12	PAVEMENT MARKINGS - BRIDGES
1251.01	RAISED PAVEMENT MARKERS - (PERMANENT)

LEGEND

GENERAL

DIRECTION OF TRAFFIC FLOW

DIRECTION OF PEDESTRIAN TRAFFIC FLOW

----- EXIST. PVMT.

NORTH ARROW

PROPOSED PVMT.

WORK AREA

TRAFFIC CONTROL DEVICES

BARRICADE (TYPE III)

DRUM SKINNY DRUM O TUBULAR MARKER

TEMPORARY CRASH CUSHION

FLASHING ARROW PANEL (TYPE C) **FLAGGER**

LAW ENFORCEMENT

TRUCK MOUNTED IMPACT ATTENUATOR (TMIA)

CHANGEABLE MESSAGE SIGN

TEMPORARY SIGNING

PORTABLE SIGN

STATIONARY SIGN

STATIONARY OR PORTABLE SIGN

SIGNALS

© EXISTING PROPOSED



PAVEMENT MARKINGS

——EXISTING LINES ----TEMPORARY LINES

PAVEMENT MARKERS


CRYSTAL/CRYSTAL

CRYSTAL/RED

◆ YELLOW/YELLOW

PAVEMENT MARKING SYMBOLS

PAVEMENT MARKING SYMBOLS





ROADWAY STANDARD DRAWINGS AND LEGEND

PROPOSED REPAIRS TO BRIDGE #63 WILL BE PERFORMED USING LANE CLOSURES. REFER TO THIS SHEET FOR PHASING.

GENERAL NOTES

CHANGES MAY BE REQUIRED WHEN PHYSICAL DIMENSIONS IN THE DETAIL DRAWINGS, STANDARD DETAILS, AND ROADWAY DETAILS ARE NOT ATTAINABLE TO MEET FIELD CONDITIONS OR RESULT IN DUPLICATE OR UNDESIRED OVERLAPPING OF DEVICES. MODIFICATION MAY INCLUDE: MOVING, SUPPLEMENTING, COVERING, OR REMOVAL OF DEVICES AS DIRECTED BY THE ENGINEER.

THE FOLLOWING GENERAL NOTES APPLY AT ALL TIMES FOR THE DURATION OF THE CONSTRUCTION PROJECT EXCEPT WHEN OTHERWISE NOTED IN THE PLAN OR DIRECTED BY THE ENGINEER.

TIME RESTRICTIONS

A) DO NOT CLOSE OR NARROW TRAVEL LANES DURING HOLIDAYS AND SPECIAL EVENTS AS FOLLOWS:

ROAD NAME

US 158

HOLIDAY

- 1. FOR ANY UNEXPECTED OCCURRENCE THAT CREATES UNUSUALLY HIGH TRAFFIC VOLUMES, AS DIRECTED BY THE ENGINEER.
- 2. FOR NEW YEAR'S, BETWEEN THE HOURS OF 12:00 A.M. DECEMBER 31st TO 11:59 P.M. JANUARY 2ND. IF NEW YEAR'S DAY IS ON A FRIDAY, SATURDAY, SUNDAY, OR MONDAY THEN UNTIL 11:59 P.M. THE FOLLOWING TUESDAY.
- 3. FOR EASTER, BETWEEN THE HOURS OF 12:00 A.M. THURSDAY AND 11:59 P.M. MONDAY.
- 4. FOR MEMORIAL DAY, BETWEEN THE HOURS OF 12:00 A.M. FRIDAY TO 11:59 P.M. TUESDAY.
- 5. FOR INDEPENDENCE DAY, BETWEEN THE HOURS OF 12:00 A.M. THE DAY BEFORE INDEPENDENCE DAY AND 11:59 P.M. THE DAY AFTER INDEPENDENCE DAY.
 - IF INDEPENDENCE DAY IS ON A FRIDAY, SATURDAY, SUNDAY OR MONDAY THEN BETWEEN THE HOURS OF 12:00 A.M. THE THURSDAY BEFORE INDEPENDENCE DAY AND 11:59 P.M. THE TUESDAY AFTER INDEPENDENCE DAY.
- 6. FOR LABOR DAY, BETWEEN THE HOURS OF 12:00 A.M. FRIDAY AND 11:59 P.M. TUESDAY.
- 7. FOR THANKSGIVING DAY, BETWEEN THE HOURS OF 12:00 A.M. TUESDAY TO 11:59 P.M. MONDAY.
- 8. FOR CHRISTMAS, BETWEEN THE HOURS OF 12:00 A.M. THE FRIDAY BEFORE THE WEEK OF CHRISTMAS DAY AND 11:59 P.M. THE FOLLOWING TUESDAY AFTER THE WEEK OF CHRISTMAS.
- B) DO NOT CONDUCT ANY HAULING OPERATIONS AGAINST THE FLOW OF TRAFFIC OF AN OPEN TRAVELWAY UNLESS THE HAULING OPERATION IS PROTECTED BY BARRIER OR GUARDRAIL OR AS DIRECTED BY THE ENGINEER.

LANE AND SHOULDER CLOSURE REQUIREMENTS

- C) REMOVE LANE CLOSURE DEVICES FROM THE LANE WHEN WORK IS NOT BEING PERFORMED BEHIND THE LANE CLOSURE OR WHEN A LANE CLOSURE IS NO LONGER NEEDED OR AS DIRECTED BY THE ENGINEER.
- D) WHEN PERSONNEL AND/OR EQUIPMENT ARE WORKING WITHIN 15 FT OF AN OPEN TRAVEL LANE, CLOSE THE NEAREST OPEN SHOULDER USING ROADWAY STANDARD DRAWING NO. 1101.04 UNLESS THE WORK AREA IS PROTECTED BY BARRIER OR GUARDRAIL OR A LANE CLOSURE IS INSTALLED.

E) WHEN PERSONNEL AND/OR EQUIPMENT ARE WORKING ON THE SHOULDER ADJACENT TO AN UNDIVIDED FACILITY AND WITHIN 5 FT OF AN OPEN TRAVEL LANE, CLOSE THE NEAREST OPEN TRAVEL LANE USING ROADWAY STANDARD DRAWING NO. 1101.02 UNLESS THE WORK AREA IS PROTECTED BY BARRIER OR GUARDRAIL.

WHEN PERSONNEL AND/OR EQUIPMENT ARE WORKING ON THE SHOULDER ADJACENT TO A DIVIDED FACILITY AND WITHIN 10 FT OF AN OPEN TRAVEL LANE, CLOSE THE NEAREST OPEN TRAVEL LANE USING ROADWAY STANDARD DRAWING NO. 1101.02 UNLESS THE WORK AREA IS PROTECTED BY BARRIER OR GUARDRAIL.

- F) WHEN PERSONNEL AND/OR EQUIPMENT ARE WORKING WITHIN A LANE OF TRAVEL OF AN UNDIVIDED OR DIVIDED FACILITY, CLOSE THE LANE ACCORDING TO THE TRAFFIC CONTROL PLANS, ROADWAY STANDARD DRAWINGS, OR AS DIRECTED BY THE ENGINEER. CONDUCT THE WORK SO THAT ALL PERSONNEL AND/OR EQUIPMENT REMAIN WITHIN THE CLOSED TRAVEL LANE.
- DO NOT WORK SIMULTANEOUSLY WITHIN 15 FT ON BOTH SIDES OF AN OPEN TRAVELWAY, RAMP, OR LOOP WITHIN THE SAME LOCATION UNLESS PROTECTED WITH GUARDRAIL OR BARRIER.
- H) DO NOT INSTALL MORE THAN ONE LANE CLOSURE IN ANY ONE DIRECTION ON US 158.
- I) INSTALL ADVANCE WORK ZONE WARNING SIGNS WHEN WORK IS WITHIN 40 FT FROM THE EDGE OF TRAVEL LANE AND NO MORE THAN THREE (3) DAYS PRIOR TO THE BEGINNING OF CONSTRUCTION.

TRAFFIC PATTERN ALTERATIONS

J) NOTIFY THE ENGINEER THIRTY (30) CALENDAR DAYS PRIOR TO ANY TRAFFIC PATTERN ALTERATION.

SIGNING

- K) INSTALL ADVANCE WORK ZONE WARNING SIGNS WHEN WORK IS WITHIN 40 FT FROM THE EDGE OF TRAVEL LANE AND NO MORE THAN THREE (3) DAYS PRIOR TO THE BEGINNING OF CONSTRUCTION.
- L) ENSURE ALL NECESSARY SIGNING IS IN PLACE PRIOR TO ALTERING ANY TRAFFIC PATTERN.

TRAFFIC CONTROL DEVICES

M) WHEN LANE CLOSURES ARE NOT IN EFFECT SPACE CHANNELIZING DEVICES IN WORK AREAS NO GREATER IN FEET THAN TWICE THE POSTED SPEED LIMIT (MPH) EXCEPT 10 FT ON-CENTER IN RADII, AND 3 FT OFF THE EDGE OF AN OPEN TRAVELWAY. REFER TO STANDARD SPECIFICATIONS FOR ROADS AND STRUCTURES SECTIONS 1130 (DRUMS) AND 1135 (CONES) FOR ADDITIONAL REQUIREMENTS.

PAVEMENT MARKINGS AND MARKERS

N) UPON COMPLETION OF ALL CONSTRUCTION OPERATIONS, INSTALL FINAL PAVEMENT MARKINGS AND PAVEMENT MARKERS IN ORIGINAL LOCATIONS AS FOLLOWS:

ROAD NAME	MARKING	MARKER
US 158	POLYUREA W/ STANDARD GLASS BEADS	PERMANENT RAISED

O) INSTALL TEMPORARY PAVEMENT MARKINGS IN ORIGINAL LOCATIONS AS FOLLOWS UNTIL FINAL MARKINGS ARE PLACED:

MARKER

		•			
US 158	PAINT				NONE
TIE PROPOSED MARKING LINES	MARKING	LINES	ТО	EXISTING	PAVEMENT

MARKING

- Q) REMOVE/REPLACE ANY CONFLICTING/DAMAGED PAVEMENT MARKINGS AND MARKERS BY THE END OF EACH DAY'S OPERATION.
- R) PASSING ZONES WILL BE DETERMINED IN THE FIELD AND MUST BE APPROVED BY THE ENGINEER.

MISCELLANEOUS

ROAD NAME

P)

S) LAW ENFORCEMENT MAY BE USED TO MAINTAIN TRAFFIC THROUGH THE WORK AREA AND/OR INTERSECTIONS AS DIRECTED BY THE ENGINEER.



555 Fayetteville St, Suite 900 Raleigh, NC 27601 NC License No: F–0258 PROJ. REFERENCE NO. SHEET NO. 15BPR.17 TMP-2

PHASING

PERFORM BRIDGE RESTORATION WORK (SEE STRUCTURE PLANS). WHEN WORK REQUIRES DAILY LANE CLOSURES, USE ROADWAY STANDARD DRAWINGS 1101.02, SHEET 1 OF 14. WHEN WORK REQUIRES EXTENDED LANE CLOSURES (LONGER THAN DAILY), SEE SHEETS TMP-3 THRU 6, AND USE WITH ROADWAY STANDARD DRAWINGS 1101.02, SHEET 14 OF 14.

REPLACE PAVEMENT MARKINGS OBLITERATED DURING DECK WORK WITH TEMPORARY PAVEMENT MARKINGS IN THEIR ORIGINAL LOCATIONS UNTIL FINAL MARKINGS ARE INSTALLED.

AT THE COMPLETION OF ALL BRIDGE WORK, USE ROADWAY STANDARD DRAWINGS 1101.02, SHEET 1 OF 14 AND PLACE FINAL PAVEMENT MARKINGS AND MARKERS IN THEIR ORIGINAL LOCATIONS.

DOCUMENT NOT CONSIDERED FINAL

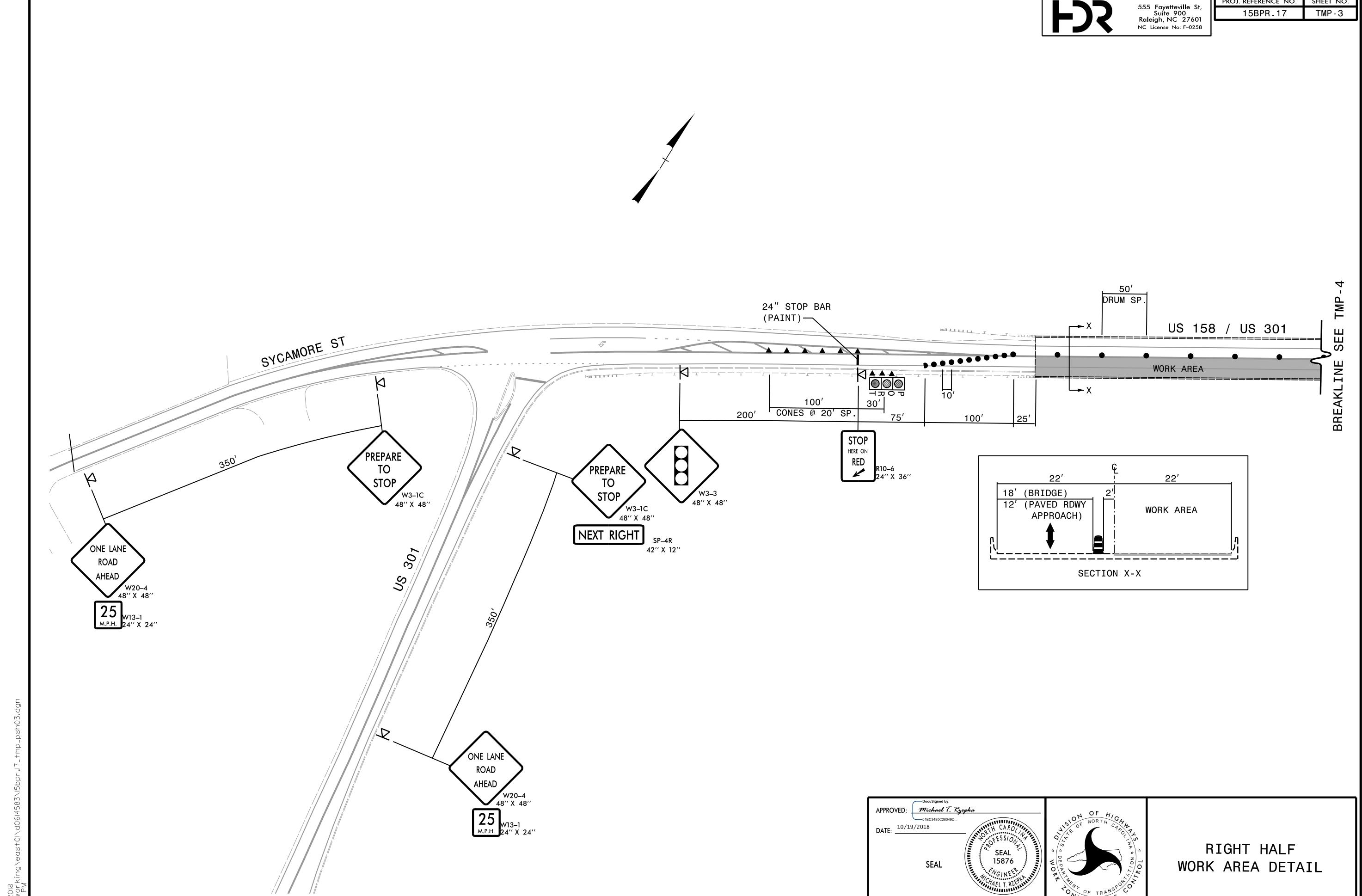
UNLESS ALL SIGNATURES COMPLETED



TRAFFIC MANAGEMENT STRATEGY,
GENERAL NOTES, PHASING
AND LOCAL NOTES

DOCUMENT NOT CONSIDERED FINAL UNLESS ALL SIGNATURES COMPLETED

PROJ. REFERENCE NO. SHEET NO. 15BPR.17 TMP-3

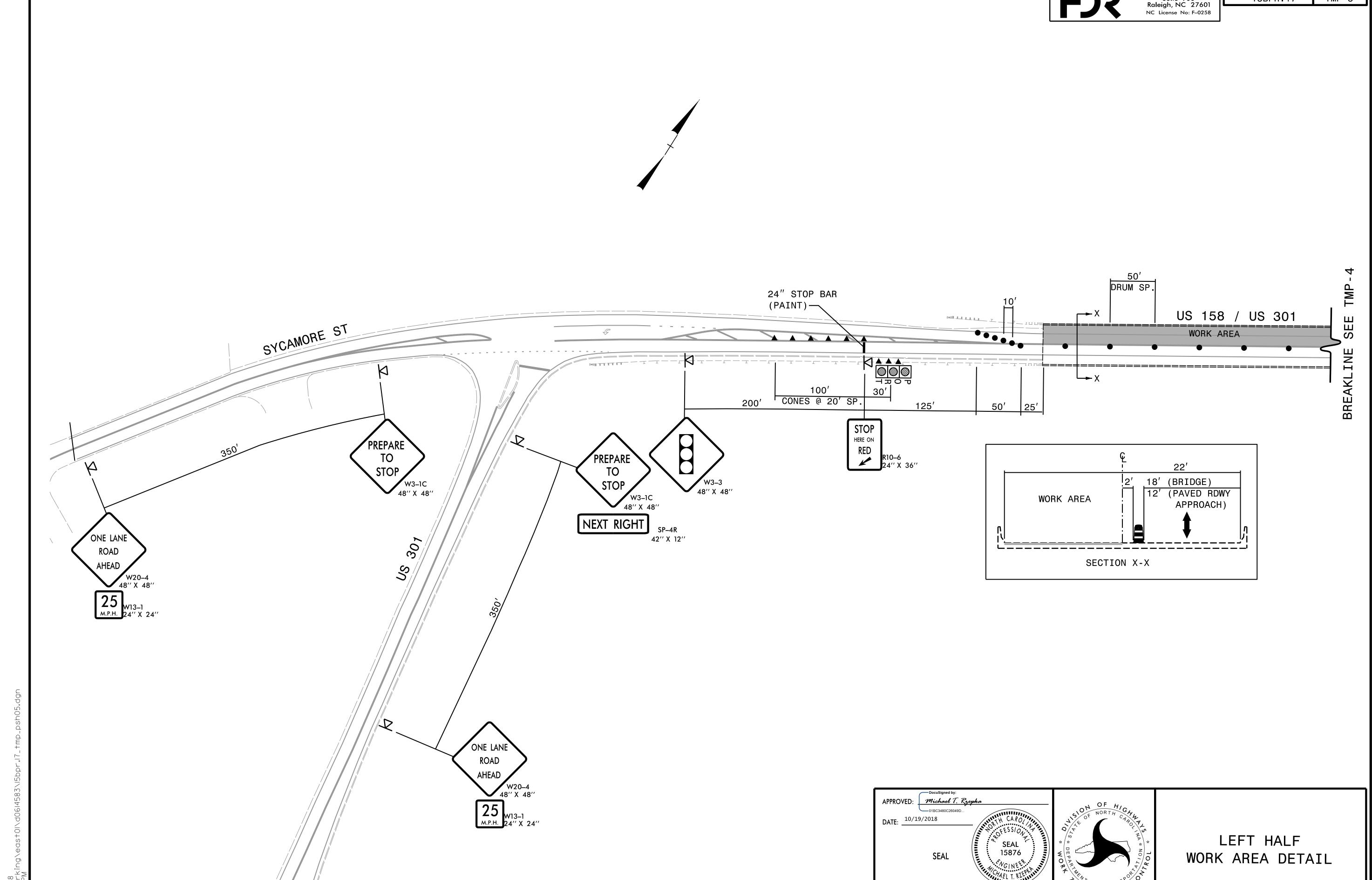


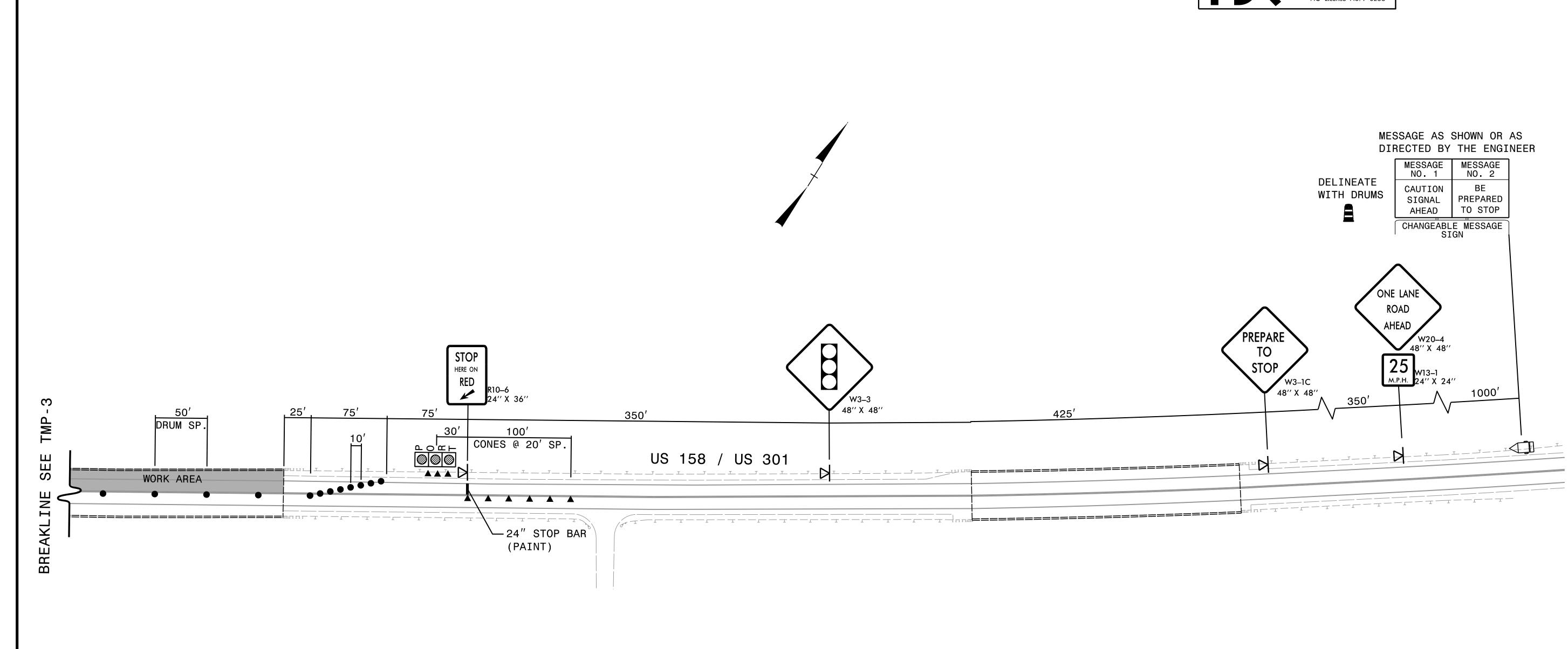
PROJ. REFERENCE NO. SHEET NO. 555 Fayetteville St, Suite 900 Raleigh, NC 27601 NC License No: F–0258 15BPR.17 TMP-4 MESSAGE AS SHOWN OR AS DIRECTED BY THE ENGINEER MESSAGE NO. 1 MESSAGE NO. 2 DELINEATE WITH DRUMS PREPARED SIGNAL TO STOP AHEAD CHANGEABLE MESSAGE SIGN 25 M.P.H. 24" X 24" HERE ON RED 1000′ 50' DRUM SP 100' 350' TMP 100′ CONES @ 20' SP. SEE -------•••• BREAKLINE WORK AREA V—24″ STOP BAR[©] (PAINT) DATE: 10/19/2018 RIGHT HALF WORK AREA DETAIL DOCUMENT NOT CONSIDERED FINAL UNLESS ALL SIGNATURES COMPLETED

555 Fayetteville St, Suite 900 Raleigh, NC 27601 NC License No: F-0258

DOCUMENT NOT CONSIDERED FINAL UNLESS ALL SIGNATURES COMPLETED

PROJ. REFERENCE NO. SHEET NO. 15BPR.17 TMP-5





DATE:

Docusigned by:

Michael T. Ruepka

01BC3480C26049D...

SEAL

SEAL

15876

DOCUMENT NOT CONSIDERED FINAL
UNLESS ALL SIGNATURES COMPLETED

LEFT HALF WORK AREA DETAIL