

December 5, 2016

Mr. Terry Fox, L.G.
North Carolina Department of Transportation
Geotechnical Engineering Unit
1589 Mail Service Center
Raleigh, North Carolina 27699-1589

Reference: **Preliminary Site Assessment**

Bill and Maria Pappas Property (Parcel #124)

6261 Raeford Road

Fayetteville, Cumberland County, North Carolina

State Project: U-4405 WBS Element 39049.1.1

SIES Project No. 2016.0054.NDOT

Dear Mr. Fox:

Solutions-IES, Inc., (SIES) has completed the Preliminary Site Assessment conducted at the above-referenced property. The work was performed in accordance with the Technical and Cost proposal dated September 26, 2016, and the North Carolina Department of Transportation's (NCDOT's) Notice to Proceed dated September 26, 2016. Activities associated with the assessment consisted of conducting a geophysical investigation, collecting soil samples for analysis, and reviewing applicable North Carolina Department of Environmental Quality (NCDEQ) records. The purpose of this report is to document the field activities, present the laboratory analytical results, and provide recommendations regarding the property.

Location and Description

The Bill and Maria Pappas Property (Parcel #124) is located at 6261 Raeford Road in Fayetteville, Cumberland County, North Carolina. The property is situated on the south side of Raeford Road in the southeast quadrant of the intersection of Raeford Road and Bingham Drive (**Figure 1**). The site was a gas station and convenience store (Scotchman 38), and as of the date of the field work, Baldino's restaurant and sandwich shop occupied the building. Based on a review of on-line UST registry information, one underground storage tank (UST) was reportedly removed in 1984 and four USTs in 2002.

An asphalt parking area occupies the area in front of and to the west of the building and extends almost to the property boundaries. A concrete former dispenser island is located in the north-central area of the property and an asphalt patch immediately south of the former island suggests the area in which the

former USTs were located (**Figure 2**). The proposed easement has not been marked at the site, but NCDOT plan sheets show that the easement will not affect these areas or the building.

The NCDOT requested a Preliminary Site Assessment for the right-of-way and proposed easement because the site had been a gas station. The scope of work as defined in the Request for Technical and Cost Proposal was to evaluate the site with respect to the presence of known and unknown USTs and assess where contamination exists on the right-of-way/proposed easement. An estimate of the quantity of impacted soil was to be provided, should impacted soils be encountered.

SIES reviewed the on-line NCDENR Incident Management database and Incident Number 29017 was assigned to the site. A further review of files regarding the incident from the NCDEQ Fayetteville Regional Office indicated that in October 2002, four USTs were closed at the site. A UST Closure Report, dated November 18, 2002, described the closure of three 6,000-gallon gasoline USTs and one 4,000-gallon kerosene UST. The report also stated that a 550-gallon waste oil tank was removed in 1984, but no other information about that tank removal was given. The UST tank pit locations shown in the closure report are consistent with the site asphalt patching and confirm the USTs were south of the concrete pad. Confirmation soil samples were collected from below the dispensers, product lines, excavation sidewalls, and excavation bottom and analyzed for total petroleum hydrocarbons diesel and gasoline range organics (TPH DRO/GRO). Samples from below the dispensers, a product line, two sidewall samples, and five bottom samples contained DRO and GRO concentrations above the 2002 action level of 10 milligrams per kilogram (mg/kg). None of the soil samples collected were at locations within the proposed right-of-way or easement.

A Limited Site Assessment (LSA) was conducted at the site because the closure samples exceeded the action level. According to the March 18, 2003 LSA report, benzene was detected above the soil-to-groundwater Maximum Soil Contaminant Concentration (MSCC) in one soil sample. No other compounds were detected above applicable MSCCs in the other soil samples. Two groundwater monitoring wells were installed for the LSA; groundwater was encountered at 44 feet below ground surface (ft bgs). Analysis of the groundwater samples indicated that no volatile organic compounds were detected in either groundwater sample, but lead was detected slightly above the 15A NCA 2L Standards (NC 2L Standards). As a result of the LSA findings, the site was assigned a low risk classification with a residential land use. A No Further Action letter was not included in the file documents. As a convenience to the reader, relevant excerpts from the file documents are presented in **Attachment A** and the file reports are added to the end of this report.

SIES also examined the UST registration database to obtain UST ownership information. According to the database, the USTs on the property were operated under Facility Number 00-0-0000011379. The owner and operator of record for the tanks are listed as follows:

Owner
Worsley Companies, Inc.
PO Box 3227/10 S. Cardinal Dr.
Wilmington, NC 28406

Operator Scotchman 38 6261 Raeford Road Fayetteville, NC 28304

Geophysical Survey

Prior to SIES' mobilization to the site, Pyramid Environmental & Engineering of Greensboro, NC (Pyramid) conducted a geophysical survey to confirm the absence of known USTs in the right-of-way/proposed easement and determine if unknown USTs were present in that area. The geophysical survey consisted of an electromagnetic survey using a Geonics EM61 time-domain electromagnetic induction meter to locate buried metallic objects, and specifically looking for USTs.

A survey grid was laid out along the right-of-way/proposed easement with the X-axis oriented approximately parallel to Raeford Road and the Y-axis oriented approximately perpendicular to Raeford Road. The grid was positioned to cover the entire right-of-way/proposed easement.

The survey lines were spaced five feet apart and magnetic data were collected continuously along each survey line with a data logger. After collection, the data were reviewed in the field with graphical computer software.

Access was available to all areas of the property and several anomalies were detected with the geophysical survey. The anomalies were attributed to visible cultural features, metallic debris, underground utilities, or signage. No metallic USTs were detected within the geophysical survey area. Pyramid's detailed report of findings and interpretations is presented in **Attachment B**.

Site Assessment Activities

On October 25, 2016, SIES mobilized to the site to conduct a Geoprobe® direct-push investigation to evaluate subsurface soil conditions on the property. Five direct-push holes (124-SB-1 through 124-SB-5) were advanced throughout the right-of-way/proposed easement to a depth of 10 ft bgs. Boring locations are shown on the site map on **Figure 2.** The soil boring logs are included as **Attachment C**. Borings 124-SB-1 and 124-SB-2 were located to evaluate the subsurface conditions at drop inlet locations on the west side of the right-of-way/proposed easement. Borings 124-SB-3 through 124-SB-5 were located to assess the soil conditions on the northern right-of-way/easement (see photos in **Attachment D**).

Continuous sampling using a Geoprobe® resulted in generally good recovery of soil samples from the direct-push borings. Soil samples were collected and contained in four-foot long acetate sleeves inside the direct-push Macro-Core® sampler. Each of these sleeves was divided into two-foot long sections for soil sample screening. Soil from each two-foot interval was placed in a resealable plastic bag and the bag was set aside for volatilization of organic compounds from the soil to the bag headspace. A photoionization detector (PID) probe was inserted into the bag and the reading was recorded (**Table 1**).

If the PID concentrations in a boring were consistently low, one sample from the bottom interval was selected for analysis. If the PID concentrations were elevated, samples at the elevated and bottom intervals were selected for analyses. The PID results are summarized in Table 1.

The selected soil samples were submitted to an on-site mobile laboratory for analysis of total petroleum hydrocarbons (TPH) in the diesel range organics (DRO) and gasoline range organics (GRO) using ultraviolet fluorescence (UVF) methodology. Each boring was backfilled with bentonite and drill cuttings to the ground surface after completion.

The lithology encountered by the direct-push samples was generally consistent throughout the site. The ground surface was covered with about 0.5 feet of asphalt or topsoil. Below this surface cover was an light brown silty, fine-grained sand to a depth of about three ft bgs. Below this sand was a dark brown silty, fine-grained sand to a depth of about seven ft bgs. A dark brown clayey sand was observed at the bottom of most of the borings. No bedrock or groundwater was encountered in any of the borings.

According to the 1985 Geologic Map of North Carolina, the site is within of Coastal Plain Physiographic Province in North Carolina near the contact between the Cretaceous Black Creek and Middendorf Formations. The strata of the Black Creek Formation consist of gray to black clay, thin lenses of fine-grained sand and thick lenses of cross-bedded sand. The lithology may also include glauconite and fossils. In comparison, the Middendorf Formation consists of sand, sandstone, and mudstone that are laterally discontinuous. The soils observed at the site are consistent with the Middendorf Formation as the parent material.

Analytical Results

The laboratory data are summarized in **Table 1** and the complete report is presented in **Attachment E**. Five soil samples were submitted for analysis. Two of these samples contained detectable GRO compounds at 0.7 and 1 mg/kg. Four of the samples contained detectable DRO compounds ranging from

0.15 to 12.7 mg/kg. The action levels are 50 mg/kg for GRO and 100 mg/kg for DRO1. None of the soil samples analyzed for this site contained DRO or GRO concentrations above their respective action levels.

Conclusions and Recommendations

A Preliminary Site Assessment was conducted to evaluate the Bill and Maria Pappas Property (Parcel #124) located at 6261 Raeford Road in Fayetteville, Cumberland County, North Carolina. Documents within the NCDEQ UST Section files indicated that a release had occurred at the site. Soil contamination was detected as part of a UST closure, but subsequent assessments determined only benzene was at a concentration above the soil-to-groundwater MSCC but below the residential MSCC, and one constituent, lead, was reported in groundwater samples at concentrations above the NC 2L Standard. Based upon the analytical results and the lack of receptors, the site was assigned a low risk classification and a residential land use. A No Further Action letter apparently has not been issued.

A geophysical survey conducted at the site indicated that no metallic USTs were present within the geophysical survey area of the site. Five soil borings were advanced to evaluate the subsurface soil conditions along the right-of-way/proposed easement. Two of the five soil samples analyzed had a GRO concentration above the detection limit, and DRO concentrations were present above the detection limit in four of the five soil samples. However, none of the DRO or GRO concentrations were above their respective action limit.

The UVF analytical results (Table 1) of the soil samples collected on October 25, 2016 indicate that none of the soil samples contained DRO or GRO concentrations above the action level. Therefore, no estimate of the volume of soil requiring possible remediation was made.

¹ NCDEQ, Guidelines for North Carolina Action Limits for Total Petroleum Hydrocarbons (TPH), July 26, 2016,

SIES appreciates the opportunity to work with the NCDOT on this project. Because compounds were detected above the method detection limit in the soil samples, SIES recommends that a copy of this report be submitted to the Division of Waste Management, UST Section, in the Fayetteville Regional Office. If you have any questions, please contact us at (919) 873-1060.

SF SF

Sincerely,

Michael W. Branson, P.G. Project Manager

Michael W. Brusan

Attachments

John Palmer, P.G. Senior Hydrogeologist

TABLE 1

SOIL FIELD SCREENING AND ANALYTICAL RESULTS PAPPAS PROPERTY (PARCEL #124)

FAYETTEVILLE, CUMBERLAND COUNTY, NORTH CAROLINA


STATE PROJECT: U-4405 WBS ELEMENT 39049.1.1

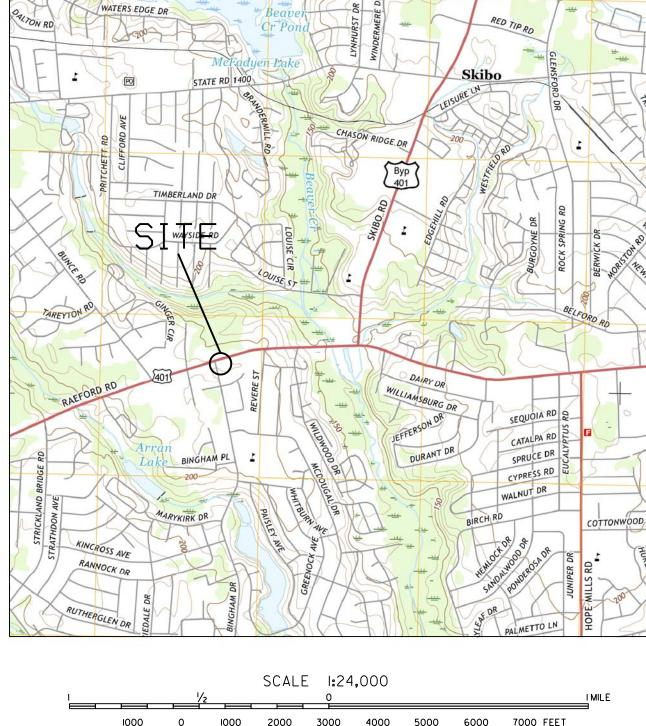
SIES PROJECT NO. 2016.0054.NDOT

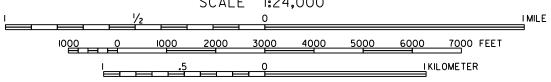
				ANALYTICA	L RESULTS
SAMPLE ID	DEPTH (ft)	PID READING (ppm)	SAMPLE ID	(mg	/kg)
		(ррііі)		UVF GRO	UVF DRO
	A	Action Level (mg/k	g)	50	100
	0 - 2	0			
124-SB-1	2 - 4	0			
124-30-1	4 - 6	0			
	6 - 8	1.2			
	8 - 10	1.6	124-SB-1-8-10	< 0.63	12.7
	0 - 2	0			
	2 - 4	0			
124-SB-2	4 - 6	0			
	6 - 8	0.3			
	8 - 10	0.3	124-SB-2-8-10	<0.15	<0.15
	0 - 2	0			
	2 - 4	0.1			
124-SB-3	4 - 6	0			
	6 - 8	0.3			
	8 - 10	0.1	124-SB-3-8-10	< 0.63	1.4
	0 - 2	0.2			
	2 - 4	1.0			
124-SB-4	4 - 6	0.3			
	6 - 8	0.6			
	8 - 10	0.6	124-SB-4-8-10	1	0.15
	0 - 2	0			
	2 - 4	0			
124-SB-5	4 - 6	0.1			
	6 - 8	0			
	8 - 10	0.2	124-SB-5-8-10	0.7	1.8

- 1) ft feet
- 2) ppm parts per million.
- 3) PID photoionization ionization detector
- 4) mg/kg milligrams per kilogram.
- 5) UVF DRO Diesel range organics by UVF.
- 6) UVF GRO Gasoline range organics by UVF.
- 7) Action level based upon NCDEQ memo *Guidelines for North Carolina Action Limits for Total Petroleum Hydrocarbons* July 29, 2016.
- 8) Soil samples were collected on October 25, 2016.
- 9) **Bold** values are above the detection level.







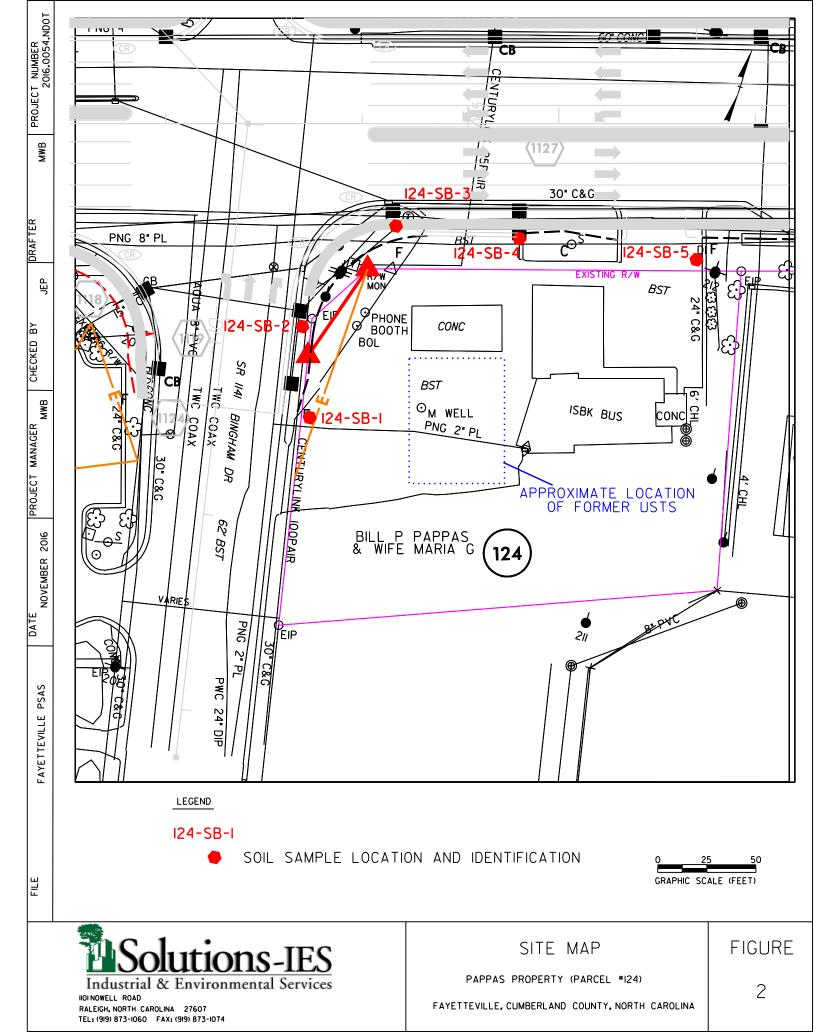



SOURCE: U.S. GEOLOGICAL SURVEY 7.5 MIN QUADRANGLE: FAYETTEVILLE, NC (2016)



VICINITY MAP

PAPPAS PROPERTY (PARCEL #124) FAYETTEVILLE, CUMBERLAND COUNTY NORTH CAROLINA **FIGURE**





UNDERGROUND STORAGE TANK CLOSURE REPORT SCOTCHMAN #38 6261 RAEFORD ROAD FAYETTEVILLE, NORTH CAROLINA NOVEMBER 18, 2002

Facility ID:

0-011379

Property Owner:

Worsley Companies, Inc.

P.O. Box 3227

Wilmington, NC 28406

(910) 395-5300

UST Owner:

Worsley Companies, Inc

P.O. Box 3227

Wilmington, NC 28406

(910) 395-5300

Release Information:

Discovery date: October 24, 2002

Cause of release: UST System

Source: UST System consisting of 1-4,000 gallon kerosene and

3-6,000 gallon gasoline USTs.

Latitude:

35° 04' 27" N

Longitude:

79° 28' 53" W

Prepared for: Worsley Companies, Inc. P.O. Box 3227 Wilmington, NC 28406 (910) 395-5300

Prepared By:

Delta Environmental Consultants, Inc.

3205 Randall Parkway, Suite 104 Wilmington, NC 28406 (910) 772-6492

Bryan K. Lievre, P.E.

North Carolina Professional Engineer

No. 026979

TABLE 1 SOIL ANALYTICAL RESULTS

UST CLOSURE

SCOTCHMAN #38 FAYETTEVILLE, NORTH CAROLINA DELTA PROJECT NO. X0NC-057

erfore with the state of			TPH-GRO	TPH-DRO
Sample ID	Sample Date	Sample Depth	(EPA 5030)	(EPA 3550)
4 C 3 C 6 A		(ft. bgs)	(mg/kg)	(mg/kg)
D-1	10/23/2002	1.5	1,800	3,010
D-2	10/23/2002	1.5	4,000	4,220
PL-1	10/23/2002	2	<6.7	26
SW-1	10/23/2002	4	<6.6	<6.8
SW-2	10/23/2002	4	<6.9	<7.2
SW-3	10/23/2002	4	<7.1	<7.4
SW-4	10/23/2002	4	<6.6	<6.5
SW-5	10/23/2002	4	<6.3	<6.2
SW-6	10/24/2002	4	<6.9	<7.2
SW-7	10/24/2002	4	<6.5	<6.3
SW-8	10/24/2002	3.5	<6.4	7.0
SW-9	10/24/2002	3.5	<6.6	<6.9
SW-10	10/24/2002	3.5	<6.5	<6.7
SW-11	10/24/2002	4	51	567
SW-12	10/24/2002	4	10	51
SW-13	10/24/2002	3.5	<6.7	<6.9
SW-14	10/24/2002	3.5	<6.7	<7.0
SW-15	10/24/2002	4	<6.7	<7.0
B-1	10/23/2002	9	<6.6	<6.6
B-2	10/23/2002	9	<6.7	<7.3
B-3	10/23/2002	9	<6.7	<6.8
B-4	10/24/2002	7	<7.0	<7.6
B-5	10/24/2002	7	<7.0	<6.5
B-6	10/24/2002	7	<7.0	<7.1
B-7	10/24/2002	7	<6.9	<7.0
B-8	10/24/2002	7	700	2,380
B-9	10/24/2002	7	1,900	1,620
B-10	10/24/2002	7	210	840
B-11	10/24/2002	7	850	1,000
B-12	10/24/2002	7	1,200	1,990
	NC Action Levels		10	10

Notes:

- 1) ft. bgs. denotes feet below ground surface
- 2) mg/kg denotes milligrams per kilogram
- 3) All results in BOLD exceed Action Levels
- 4) TPH-GRO denotes Total Petroleum Hydrocarbons-Gasoline Range Organic
- 5) TPH-DRO denotes Total Petroleum Hydrocarbons-Diesel Range Organics

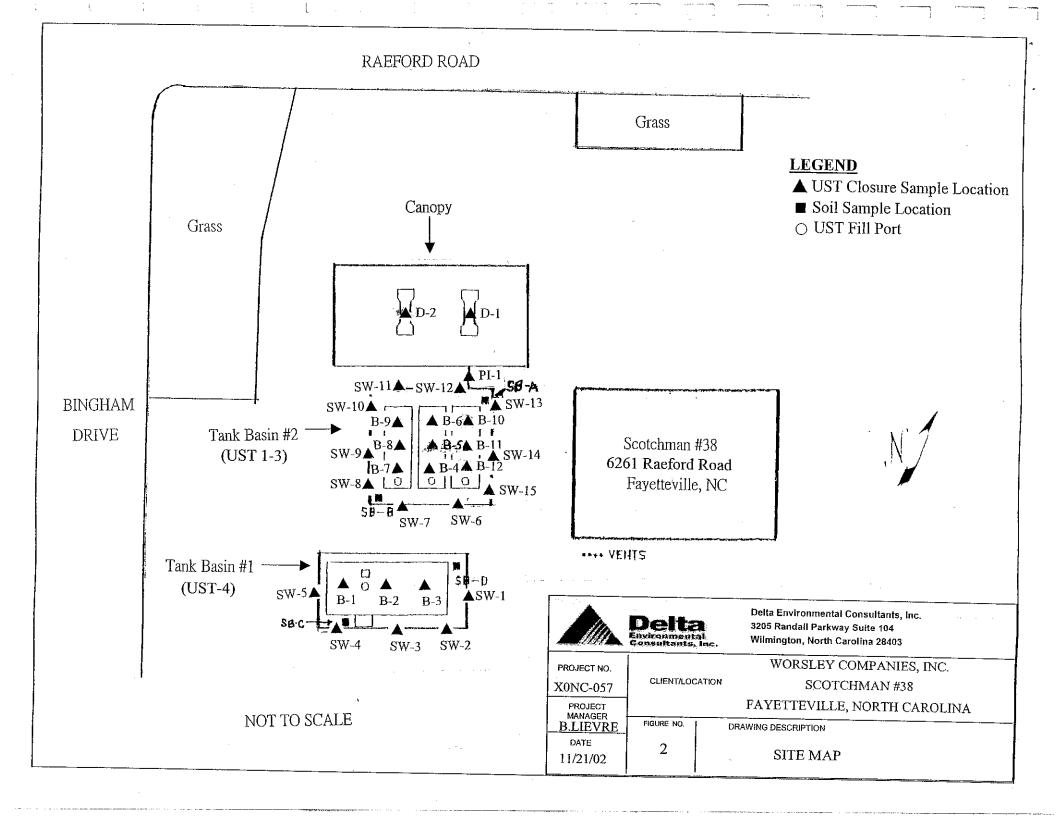


FAYETTEVILLE QUADRANGLE NORTH CAROLINA 7.5 MINUTE TOPOGRAPHIC SERIES



3205 Randall Parkway Suite 104 Wilmington, North Carolina 28403

ļ	Consumants	, inc.			
PROJECT NO.	CLIENT/LOCATION WORSLEY COMPANIES, INC.				
X0NC-057 PROJECT		SCOTCHMAN #38			
Manager B. Lievre	FIGURE NO.	FAYETTEVILLE, NORTH CAROLINA DRAWING DESCRIPTION			
DATE 11/21/02	1	SITE VICINITY MAP'			



PHASE II LIMITED SITE ASSESSMENT SCOTCHMAN #38 6261 RAEFORD ROAD FAYETTEVILLE, NORTH CAROLINA MARCH 2003

Facility ID:

0-011379

Property Owner:

Worsley Companies, Inc.

P.O. Box 3227

10 S. Cardinal Drive Wilmington, NC 2840

UST Owner (at time of release):

Worsley Companies, Inc.

P.O. Box 3227

10 S. Cardinal Drive Wilmington, NC 28406

(910) 395-5300

Release Information:

Discovery Date: October 24, 2002, estimated quantity

unknown.

Cause of Release: UST system consisting of 1-4,000 gallon

kerosene and 3-6,000 gallon gasoline USTs.

Latitude:

35° 04' 27" N

Longitude:

79° 28' 53" W

Prepared for:

Worsley Companies, Inc.

P.O. Box 3227

Wilmington, NC 28406

Prepared by:

Delta Environmental Consultants, Inc.

3205 Randall Parkway

Suite 104

Wilmington, NC 28403

03/18/03

SEAL 1658

Stephen R. Libbey, L.G.

North Carolina Professional Geologist No. 1658

TABLE 1 SOIL ANALYTICAL RESULTS UST CLOSURE

SCOTCHMAN #38 FAYETTEVILLE, NORTH CAROLINA DELTA PROJECT NO. X0NC-057

			TPH-GRO	TPHEDRO
Sample ID	Sample Date	Sample Depth	(EPA 5030)	(EPA 3550)
APRICATION		(ft, bgs)	(mg/kg)	(mg/kg)
D-1	10/23/2002	1.5	1,800	3,010
D-2	10/23/2002	1.5	4,000	4,220
PL-1	10/23/2002	2	<6.7	26
SW-1	10/23/2002	4	<6.6	<6.8
SW-2	10/23/2002	4	<6.9	<7.2
SW-3	10/23/2002	4	<7.1	<7.4
SW-4	10/23/2002	4	<6.6	<6.5
SW-5	10/23/2002	4	<6.3	<6.2
SW-6	10/24/2002	4	<6.9	<7.2
SW-7	10/24/2002	4	<6.5	<6.3
SW-8	10/24/2002	3.5	<6.4	7.0
SW-9	10/24/2002	3.5	<6.6	<6.9
SW-10	10/24/2002	3.5	<6.5	<6.7
SW-11	10/24/2002	4	51	567
SW-12	10/24/2002	4	10	51
SW-13	10/24/2002	3.5	<6.7	<6.9
SW-14	10/24/2002	3.5	<6.7	<7.0
SW-15	10/24/2002	4	<6.7	<7.0
B-1	10/23/2002	9	<6.6	<6.6
B-2	10/23/2002	9	<6.7	<7.3
B-3	10/23/2002	9	<6.7	<6.8
B-4	10/24/2002	7	<7.0	<7.6
B-5	10/24/2002	7	<7.0	<6.5
B-6	10/24/2002	7	<7.0	<7.1
B-7	10/24/2002	7	<6.9	<7.0
B-8	10/24/2002	7	700	2,380
B-9	10/24/2002	7	1,900	1,620
B-10	10/24/2002	7	210	840
B-11	10/24/2002	7	850	1,000
B-12	10/24/2002	7	1,200	1,990
	NC Action Leve	ls	10	10

Notes:

- 1) ft. bgs. denotes feet below ground surface
- 2) mg/kg denotes milligrams per kilogram
- 3) All results in BOLD exceed Action Levels
- 4) TPH-GRO denotes Total Petroleum Hydrocarbons-Gasoline Range Organic
- 5) TPH-DRO denotes Total Petroleum Hydrocarbons-Diesel Range Organics

TABLE 2 SOIL ANALYTICAL RESULTS

Scotchman #3

Fayetteville, North Carolina Delta Project No. X0NC-057

Satuple ID	MW-1 (2.5-3.0')	MW-1 (8,0-8,5')	MW-1 (13.0-13.5')	MW-1 (17.0-17.5')	MW-1 (25.0-25.5')	MW-1 (35.0-35.5')	1
Sample Bate	1/9/2003	1/9/2003	1/9/2003	1/9/2003	1/9/2003	1/9/2003	1
Sample Depth (feet)	2.5-3.0	8.0-8.5	13.0-13.5	17.0-17.5	25.0-25.5	35.0-35.5	1
PID (ppm)	NA	NA	NA	NA	NA	NA	
. Landania	EPA Methods 8260 and	EPA Methods 8260	EPA Methods 8260	EPA Methods 8260	EPA Methods 8260	EPA Methods 8260	
Analyses	MADEP-VPH	and MADEP-VPH	and MADEP-VPH	and MADEP-VPH	and MADEP-VPH	and MADEP-VPH	Soil-to-Water MSCC
Target Compounds	Compound Concentrations ug/kg	Compound Concentrations ug/Kg	Compound Concentrations	Compound Concentrations	Compound Concentrations	Compound Concentrations	ия/Ка
BENZENE	20	<5.8	ug/Kg	ug/Kg	ug/Kg	ug/Kg	
			<5.5	<5.2	<5.6	<5.6	5.6
TOLUENE	12	<5.8	<5.5	<5.2	<5.6	<5.6	7,000
ETHYLBENZENE	16	<5.8	<5.5	<5.2	<5.6	<5.6	240
XYLENES	52.5	<17.8	<17.5	<15.2	<16.6	<16.6	5,000
1,2,3-TRICHLOROPROPANE	24	<5.8	<5.5	<5.2	<5.6	<5.6	NG
1,3,5-TRIMETHYLBENZENE	<5.7	<5.8	<5.5	<5.2	<5.6	<5.6	7,000
1,2,4-TRIMETHYLBENZENE	15	<5.8	<5.5	<5.2	<5.6	<5.6	8,000
DIISOPROPYL ETHER (DIPB)	<5.7	<5.8	<5.5	<5.2	<5,6	<5.6	370
1.2-DIBROMETHANE (EDB)	<5.7	<5.8	<5.5	<5.2	<5.6	<5.6	0.00197
METHYL-TERT-BUTYL ETHER (MTBE)	16	<5.8	<5.5	<5.2	<5.6	<5.6	920
NAPHTHALENE	<5.7	<5.8	<5.5	<5.2	<5.6	<5,6	580
C5-C8 ALIPHATICS	<10	<10	<10	<10	<10	<10	72,000
C9-C12 ALIPHATICS	<10	<10	<10	<10	<10	<10	3,255,000
C9-C10 AROMATICS	<10	<10	<10	<10	<10	<10	34,000

Notes:

PID -Photo-Ionization Detector

PPM - Parts Per Million

ug/Kg - Micrograms per Kilogram (or approximatly parts per billion)

Bold Numbers indicate values exceeding the soil-to-groundwater maximum contaminant concentrations

NG - No value given

No other compounds were detected above quantification limits,

TABLE 2 SOIL ANALYTICAL RESULTS

Scotchman #3

Fayetteville, North Carolina Delta Project No. X0NC-057

Sample ID	MW-1 (43.5-44.0')	MW-2 (11.5-12.0°)	MW-2 (14.5-15.0')	MW-2 (21.0-21.5')	MW-2 (27.0-27.5')	MW-2 (38.0-38.5')	1
Sample Date	1/9/2003	1/9/2003	1/9/2003	1/9/2003	1/9/2003	1/9/2003	1
Sample Depth (feet)	43.5-44.0	11.5-12.0	14.5-15.0	21.0-21.5	27.0-27.5	38.0-38.5	1
PD (ppm)	NA	NA	NA	NA	NA	NA	
Analyses	EPA Methods \$260 and MADEP-VPH	EPA Methods 8260 and MADEP VPH	EPA Methods \$260 and MADEF-VPH	EPA Methods 8260 and MADEP-VPH	EPA Methods 8260 and MADEP-VPH	EPA Methods 8260 and MADEP-VPH	Soil-to-Water MSCC
Earget Compounds	Compound Concentrations ug/Kg	Compound Concentrations ug/Kg	Compound Concentrations ug/kg	Compound Concentrations ug/kg	Compound Concentrations ug/kg	Compound Concentrations ug/Kg	ugKg
BENZENE	<5.5	<5.7	<5.3	<5.6	<5.7	<5.5	5.6
TOLUENE	<5.5_	<5.7	<5.3	<5.6	<5.7	<5.5	7,000
ETHYLBENZENE	<5.5	_<5.7	<5,3	<5.6	<5.7	<5.5	240
XYLENES	<16.5	<16.7	<16.3	<16.6	<16.7	<16.5	5,000
1,2,3-TRICHLOROPROPANE	<5.5	<5.7	<5.3	<5.6	<5.7	<5.5	NG
1,3,5-TRIMETHYLBENZENB	<5.5	<5.7	<5.3	<5.6	<5.7	<5.5	7,000
1,2,4-TRIMETHYLBENZENE	<5.5	<5.7	<5.3	<5.6	<5.7	<5.5	8,000
DIISOPROPYL ETHER (DIPE)	<5.5	<5.7	<5.3	<5.6	<5.7	<5.5	370
1.2-DIBROMETHANE (EDB)	<5.5	<5.7	<5.3	<5.6	<5.7	<5.5	0.00197
METHYL-TERT-BUTYL ETHER (MTBE)	<5.5	<5.7	<5.3	<5.6	<5.7	<5.5	920
NAPHTHALENE	<5.5	<5.7	<5.3	<5.6	<5.7	<5.5	580
C5-C8 ALIPHATICS	<10	<10	<10	<10	<10	<10	72,000
C9-C12 ALIPHATICS	<10	<10	<10	<10	<10	<10	3,255,000
C9-C10 AROMATICS	<10	<10	<10	<10	<10	<10	34,000

Notes

PID -Photo-Ionization Detector

PPM - Parts Per Million

ug/Kg - Micrograms per Kilogram (or approximatly parts per billion)

Bold Numbers indicate values exceeding the soil-to-groundwater maximum contaminant concentrations

NG - No value given

No other compounds were detected above quantification limits.

TABLE 3 WATER LEVEL DATA

Scotchman #38 Fayetteville, North Carolina Delta Project No. X0NC-057

WELLID	SCREENED INTBRVAL (ft bgs)	TOC ELEVATION (ft)	DATE MEASURED	DEPITH TO WATER (ft)
MW-1	35-55	NA	2/10/2003	44.71
MW-2	35-55	NA	2/10/2003	44.48

Notes:

ft bgs-feet below ground surface.

Depth to water is measured from top of well casing TOC.

NA - Not Applicable

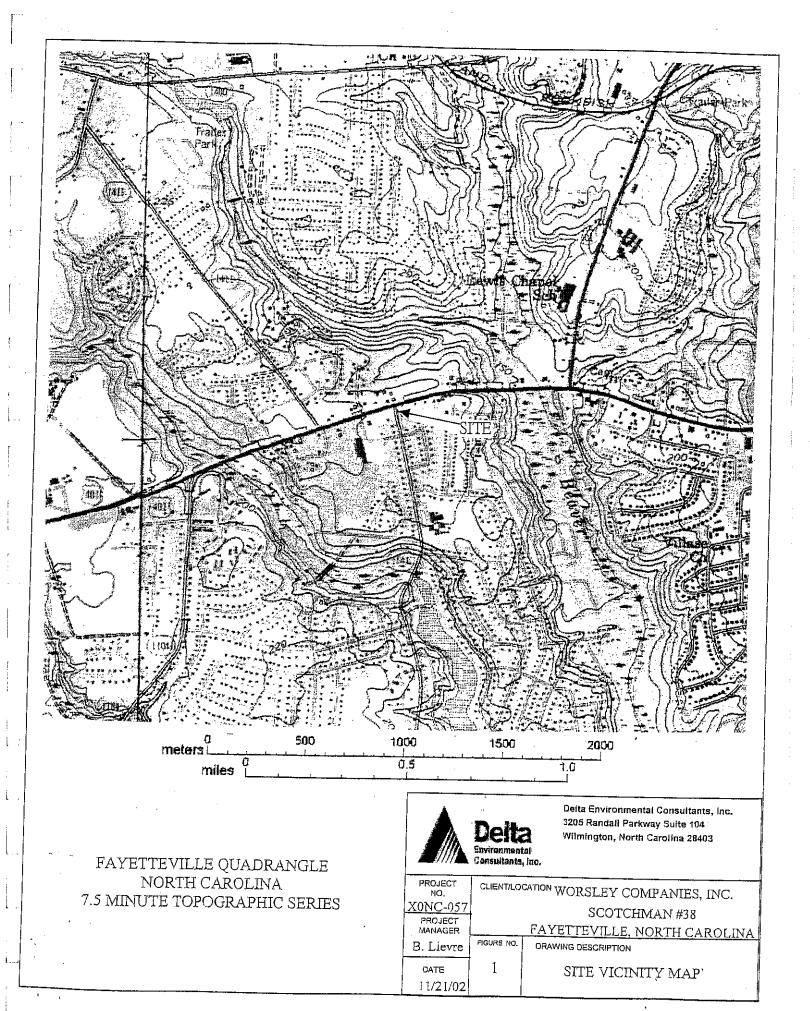
TABLE 4 GROUNDWATER ANALYTICAL RESULTS

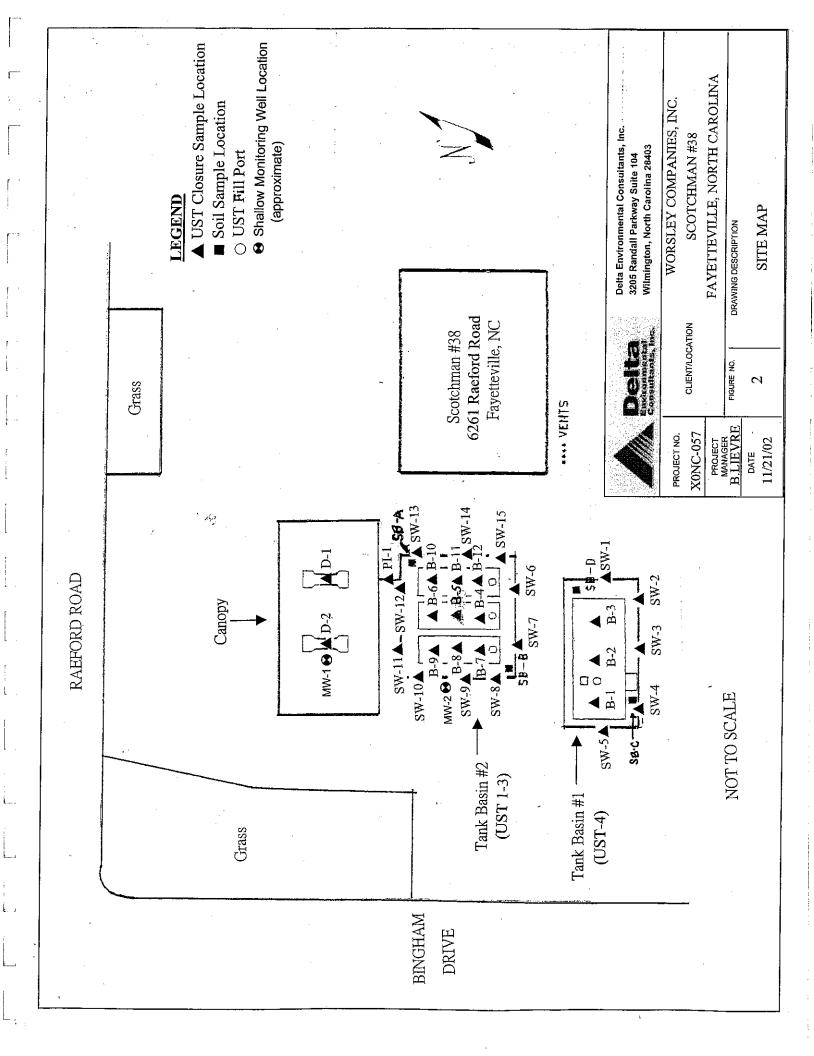
SCOTCHMAN #38 FAYETTEVILLE, NORTH CAROLINA DELTA PROJECT NO. X0NC-057

Sample ID Sample Date	MW-1 2/10/2003	MW-2 2/10/2003	
Analyses	EPA Methods 601/602, 504.1, 3030C, & MADEP-VPH.	EPA Methods 601/602, 504.1, 3030C, & MADEP-VPH.	2L Groundwater
Target Compounds	Compound Concentrations (ug/L)	Compound Concentrations (ug/L)	Quality Standards
Benzene	<1	<1	
Toluene	<1	<1	1,000
Ethylbenzene	<1	<1	29
Xylenes	<4	<4	530
Methyl-tert-btyl-ether	3.6	3.7	200
Diisopropyl ether	<1	<1	70
Ethylene Dibromide	< 0.02	<0.02	0.0004
Lead	44.0	24.1	15
C5-C8 Aliphatics	<100	<100	420
C9-C12 Aliphatics	<100	<100	4,200
C9-C10 Aromatics	<100	<100	210

Notes:

- 1) Bold Numbers indicate values exceeding 2L groundwater standards.
- 2) ug/L denotes micrograms per liter (or approximatly parts per billion).





! ! !

North Carolina
Department of Environment and Natural Resources
Division of Waste Management
Underground Storage Tank Section
Fayetteville Regional Office



Michael F. Easley, Governor William G. Ross Jr, Secretary Dexter R. Matthews, Director

May 28, 2003

Mr. Don Quinn Worsley Companies, Inc. P.O. Box 3227 Wilmington, NC 28406

Re: Notice of Regulatory Requirements

5A NCAC 2L .0115(d)

Risk-based Assessment and Corrective Action for Petroleum Underground Storage Tanks

Scotchman #38
6261 Raeford Road
Fayetteville, Cumberland County
Incident # 29017

Low Risk Classification / Residential Land Use

Dear Mr. Quinn:

Information received by this office on March 24, 2003 confirmed a release or discharge from a petroleum underground storage tank (UST) system at the above-referenced site. Records indicate that Worsley Companies, Inc., is the responsible party for this release or discharge. This letter is a standard notice explaining the actions you must take as a result of the release or discharge in accordance with North Carolina statutes and rules. The UST Section of the Division of Waste Management administers the state's rules for USTs and the required response for petroleum releases. Those rules are located in Title 15A, Subchapter 2L and Title 15A, Subchapter 2N of the North Carolina Administrative Code (NCAC).

The risk-based rule for petroleum USTs, 15A NCAC 2L .0115(d), states that the Department shall classify the risk of each known discharge or release from the UST system. A review of the Limited Site Assessment prepared for the referenced incident and received on March 24, 2003, indicates that:

- (1) The risk posed does not fall within the high or intermediate risk categories; and
- (2) After review of site-specific information, limited assessment, or interim corrective action, the discharge or release poses no significant risk to human health or the environment.

225 Green Street, Suite 714, Fayetteville, North Carolina 28301-5043

Phone: 910-486-1541 / FAX: 910-486-0707 / Internet: http://wastenot.enr.state.nc.us

AN EQUAL OPPORTUNITY / AFFIRMATIVE ACTION EMPLOYER / 30% POST CONSUMER PAPER

If you have any questions regarding the actions that must be taken or the rules mentioned in this letter, please contact me at the letterhead address or at (910) 486-1541. If you have any questions regarding trust fund eligibility or reimbursement, please contact the UST Section Trust Fund Branch at (919) 733-8486.


Sincerely,

Kenneth E. Currie

UST Section

FRO Incident Management Files

c:





PYRAMID GEOPHYSICAL SERVICES (PROJECT 2016-265)

GEOPHYSICAL SURVEY

METALLIC UST INVESTIGATION: PARCEL 124 – BILL AND MARIA PAPPAS **NCDOT PROJECT U-4405**

6261 RAEFORD RD., FAYETTEVILLE, CUMBERLAND COUNTY, NC **NOVEMBER 4, 2016**

Report prepared for: Mike Branson

Solutions, IES 1101 Nowell Road

Raleigh, North Carolina 27607

Prepared by:

Eric C. Cross, P.G. NC License #2181

Reviewed by:

Douglas A. Canavello, P.G. NC License #1066

GEOPHYSICAL INVESTIGATION REPORT

Parcel 124 – 6261 Raeford Road Fayetteville, Cumberland County, North Carolina

Table of Contents

Executive Summary	1
Introduction	
Field Methodology	
Discussion of Results	
Summary and Conclusions	
Limitations	

Figures

Figure 1 – Parcel 124 Geophysical Survey Boundaries and Site Photographs

Figure 2 – Parcel 124 EM61 Results Contour Map

LIST OF ACRONYMS

CADD	Computer Assisted Drafting and Design
DF	Dual Frequency
EM	Electromagnetic
GPR	Ground Penetrating Radar
GPS	Global Positioning System
NCDOT	North Carolina Department of Transportation
ROW	Right-of-Way
SVE	Soil Vapor Extraction
UST	Underground Storage Tank

Project Description: Pyramid Environmental conducted a geophysical investigation for Solutions, IES (Solutions) at Parcel 124, located at 6261 Raeford Road, Fayetteville, NC. The survey was part of a North Carolina Department of Transportation (NCDOT) Right-of-Way (ROW) investigation (NCDOT Project U-4405). Solutions directed Pyramid as to the geophysical survey boundaries at the project site, which were designed to extend from the existing edge of pavement to the proposed ROW lines and/or easement lines within the property, whichever distance was greater. Conducted from October 12-17, 2016, the geophysical investigation was performed to determine if unknown, metallic underground storage tanks (USTs) were present beneath the survey area.

Geophysical Results: All EM anomalies were directly attributed to visible cultural features and known utilities. A GPR survey was not required. Collectively, the geophysical data <u>did not show any evidence of unknown metallic USTs at Parcel 124</u>.

Pyramid Environmental conducted a geophysical investigation for Solutions, IES (Solutions) at Parcel 124, located at 6261 Raeford Road, Fayetteville, NC. The survey was part of a North Carolina Department of Transportation (NCDOT) Right-of-Way (ROW) investigation (NCDOT Project U-4405). Solutions directed Pyramid as to the geophysical survey boundaries at the project site, which were designed to extend from the existing edge of pavement to the proposed ROW lines and/or easement lines within the property, whichever distance was greater. Conducted from October 12-17, 2016, the geophysical investigation was performed to determine if unknown, metallic underground storage tanks (USTs) were present beneath the survey area.

The site included an active restaurant building surrounded by asphalt parking areas and grass medians. Aerial photographs showing the survey area boundaries and ground-level photographs are shown in **Figure 1**.

FIELD METHODOLOGY

The geophysical investigation consisted of an electromagnetic (EM) induction-metal detection survey. Pyramid collected the EM data using a Geonics EM61 metal detector integrated with a Trimble AG-114 GPS antenna. The integrated GPS system allows the location of the instrument to be recorded in real-time during data collection, resulting in an EM data set that is geo-referenced and can be overlain on aerial photographs and CADD drawings. A boundary grid was established around the perimeter of the site with marks every 10 feet to maintain orientation of the instrument throughout the survey and assure complete coverage of the area.

According to the instrument specifications, the EM61 can detect a metal drum down to a maximum depth of approximately 8 feet. Smaller objects (1-foot or less in size) can be detected to a maximum depth of 4 to 5 feet. The EM61 data were digitally collected at approximately 0.8 foot intervals along north-south trending or east-west trending, generally

parallel survey lines spaced five feet apart. The data were downloaded to a computer and reviewed in the field and office using the Geonics NAV61 and Surfer for Windows Version 11.0 software programs.

GPR data were not required at this property due to all EM anomalies being directly attributed to visible cultural features at the ground surface or known utilities (see Discussion of Results below).

Pyramid's classifications of USTs for the purposes of this report are based directly on the geophysical UST ratings provided by the NCDOT. These ratings are as follows:

	Geophysical Surveys for on NCI	Underground Stora OOT Projects	ge Tanks
High Confidence	Intermediate Confidence	Low Confidence	No Confidence
Known UST Active tank - spatial location, orientation, and approximate depth determined by geophysics.	Probable UST Sufficient geophysical data from both magnetic and radar surveys that is characteristic of a tank. Interpretation may be supported by physical evidence such as fill/vent pipe, metal cover plate, asphalt/concrete patch, etc.	Possible UST Sufficient geophysical data from either magnetic or radar surveys that is characteristic of a tank. Additional data is not sufficient enough to confirm or deny the presence of a UST.	Anomaly noted but not characteristic of a UST. Should be noted in the text and may be called out in the figures at the geophysicist's discretion.

DISCUSSION OF RESULTS

Discussion of EM Results

A contour plot of the EM61 results obtained across the survey area at the property is presented in **Figure 2**. Each EM anomaly is numbered for reference in the figure. The following table presents the list of EM anomalies and the cause of the metallic response, if known:

LIST OF METALLIC ANOMALIES IDENTIFIED BY EM SURVEY

Metallic Anomaly #	Cause of Anomaly	Investigated with GPR
1	Suspected Water Line	
2	Sign/Gas Cover	
3	Phone Booth	
4	Signs/Posts	
5	Storm Drains	

All of the EM anomalies recorded by the survey are directly attributed to visible cultural features such as signs, posts, a phone booth, and storm drains. One east/west oriented anomaly on the north portion of the survey area was associated with a buried water line. For this reason, a GPR survey was not required to verify any unknown anomalies.

Collectively, the geophysical data <u>did not show any evidence of unknown metallic USTs</u> at Parcel 124.

SUMMARY & CONCLUSIONS

Pyramid's evaluation of the EM61 data collected at Parcel 124 in Fayetteville, Cumberland County, North Carolina, provides the following summary and conclusions:

- The EM61 survey provided reliable results for the detection of metallic USTs within the accessible portions of the geophysical survey area.
- All EM anomalies were directly attributed to visible cultural features and known utilities. A GPR survey was not required.
- Collectively, the geophysical data <u>did not show any evidence of unknown metallic</u> USTs at Parcel 124.

LIMITATIONS


Geophysical surveys have been performed and this report was prepared for Solutions, IES in accordance with generally accepted guidelines for EM61 surveys. It is generally recognized that the results of the EM61 surveys are non-unique and may not represent actual subsurface conditions. The EM61 results obtained for this project have not conclusively determined the definitive presence or absence of metallic USTs, but the evidence collected is sufficient to result in the conclusions made in this report. Additionally, it should be understood that areas containing extensive vegetation, reinforced concrete, or other restrictions to the accessibility of the geophysical instruments could not be fully investigated.

ΝÎ

APPROXIMATE BOUNDARIES OF GEOPHYSICAL SURVEY AREA



NC STATE PLANE, EASTING (NAD83, FEET)



View of Survey Area (Facing Approximately East)



View of Survey Area (Facing Approximately North)

TITLE

PARCEL 124 - GEOPHYSICAL SURVEY BOUNDARIES AND SITE PHOTOGRAPHS

PROJECT

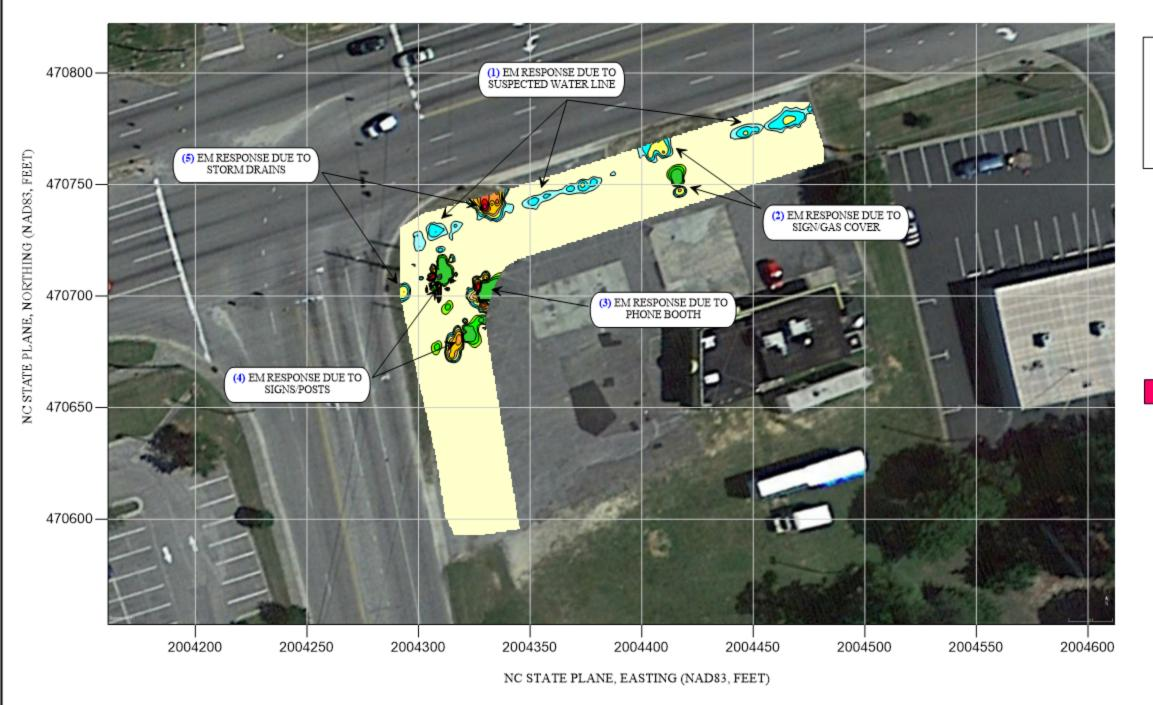
6261 RAEFORD ROAD FAYETTEVILLE, NORTH CAROLINA NCDOT PROJECT U-4405



503 INDUSTRIAL AVENUE GREENSBORO, NC 27460 (336) 335-3174 (p) (336) 691-0648 (f) License # C1251 Eng. / License # C257 Geology

DATE	10/31/16	CLIENT	SOLUTIONS, IES
PYRAMID PROJECT #	2016-265		FIGURE 1

EM61 METAL DETECTION RESULTS



NUMBERS IN BLUE (x) CORRESPOND TO ANOMALY TABLE INCLUDED IN THE REPORT

NO EVIDENCE OF UNKNOWN METALLIC USTS OBSERVED

The contour plot shows the differential results of the EM61 instrument in millivolts (mV). The differential results focus on larger metallic objects such as USTs and drums. The EM61 data were collected on October 12, 2016, using a Geonics EM61 instrument. GPR verification data were not required due to all EM anomalies being directly attributed to visible cultural features.

EM61 Metal Detection Response (millivolts)



TITLE

PARCEL 124 - EM61 RESULTS CONTOUR MAP

PROJECT


PROJECT #:

6261 RAEFORD ROAD FAYETTEVILLE, NORTH CAROLINA NCDOT PROJECT U-4405



503 INDUSTRIAL AVENUE GREENSBORO, NC 27460 (336) 335-3174 (p) (336) 691-0648 (f) License # C1251 Eng. / License # C257 Geology

DATE 10/26/2016		CLIENT	SOLUTIONS, IES
PYRAMID	2016-265		FIGURE 2



ШS	Solu	tio	ns	-IE	S	Log	of Boring 124-SB-1				
Industi	rial & En	viron	menta	I Servic	es :124, Fayetteville, NC	PROJECT NUMBER:					
DRILLIN	IG CONTR	ACTOR	::			2016.0054.NDOT DATE STARTED:	DATE FINISHED:				
DRILLIN	IG EQUIPM	IENT:	0	Geoprobe	5410	NORTHING:	EASTING:				
SAMPLII	NG METHO	D:	Macro	o Core		INITIAL DTW:					
			CHEC	KED BY:							
DEPTH (ft bgs)			(mdd) Olc		DESCRIPTION OF MATERIALS			DEPTH (ft bgs)			
0	a c				Asphalt.			0			
		100%	0.0		Light brown silty fine sand. Dry.			- -1 - -2 -			
3—			0.0					-3			
4-				_	Deal harves situation and Deal			- -4 -			
5-			0.0		Dark brown silty fine sand. Dry.	Balk blown sity line saild. Bry.					
6-		100%						-6			
_		_						+ $ $			
7-			1.2					-7			
8-	0			-	Dark brown clayey sand.			-8			
9—	124-SB-1-8-10	100%	1.6					_ _9			
-	124-S	7						-			
10					24	End of Boring		<u></u> 10			

Notes: 1) NA - Not available, PID reading not collected.

Page 1 of 1

US	Solutions-IES dustrial & Environmental Services					Log	of Boring 124-SE	3-2		
			пепта			PROJECT NUMBER: 2016.0054.NDOT				
DRILLIN	DRILLING CONTRACTOR: Regional Probing Services DRILLING METHOD: Direct Push BOREHOLE DIAMETER: 2.25" DRILLING EQUIPMENT: Geoprobe 5410 SAMPLING METHOD: Macro Core LOGGED BY: CHECKED BY:					DATE STARTED: 10/25/2016	DATE FINISHED: 10/25/2016			
Industrial & Environmental Services BORING LOCATION: Parcel #124, Fayetteville, NC DRILLING CONTRACTOR: Regional Probing Services DRILLING METHOD: Direct Push BOREHOLE DIAMETER: 2.25" DRILLING EQUIPMENT: Geoprobe 5410 SAMPLING METHOD: Macro Core LOGGED BY: CHECKED BY: Samuel McIntyre SAMPLES LOGGED BY: CHECKED BY: DESCRIPTION OF MATERIALS LOGGED BY: DESCRIPTION OF MATERIALS LOGGED BY: DESCRIPTION OF MATERIALS DESCRIPTION OF MATERIALS					BOREHOLE DIAMETER: 2.25"	TOTAL DEPTH (ft bgs): SCREEN INTERVAL (ft bgs): NA				
DRILLIN	IG EQUIPMI	ENT:	(Geoprobe s	5410	NORTHING: NA	EASTING: NA			
SAMPLII	NG METHO	D:	Macr	o Core		INITIAL DTW: NA	FINAL DTW: NA			
			CHEC	CKED BY:						
DEPTH (ft bgs)			(mdd) Olc		DESCRIPTION OF MATERIALS			DEPTH (#bgs)		
0	g &							0		
1-			0.0					_ 1		
2-		100%			Light brown silty fine sand. Dry.			-2		
3-			0.0							
4-								_ 4		
_								_		
5-		9	0.0		Dark brown silty fine sand. Dry.			- 5		
6-		100%		_				_6		
7-			0.3					-7		
8-								-8		
	-2-8-10	%C	0.3		Dark brown clayey sand. Dry.			- 9		
_	124-SB	10	0.5					-		
10-					3	End of Boring		10		
								Page 1 of 1		

Solut Industrial & En	io	ns	S-IES		Log	of Boring 124-SE	3-3	
BORING LOCATION		пепта		s 24, Fayetteville, NC	PROJECT NUMBER: 2016.0054.NDOT			
DRILLING CONTRA	ACTOR	 :		Regional Probing Services	DATE STARTED: 10/25/2016	DATE FINISHED: 10/25/2016		
DRILLING METHOD		irect P	ush	BOREHOLE DIAMETER: 2.25"	TOTAL DEPTH (ft bgs): 10 ft bgs	SCREEN INTERVA	AL (ft bgs):	
DRILLING EQUIPM	ENT:	(Geoprobe 5	410	NORTHING: NA	EASTING: NA		
SAMPLING METHO	D:	Macr	o Core		INITIAL DTW: NA	FINAL DTW: NA		
LOGGED BY: Samuel McIntyre		CHE	CKED BY:					
OEPTH (ft bgs) (ft bgs) Sample ID WE and Interval	Recovery	PID (ppm)		DESCRIPTION OF MATERIALS			DEPTH (ftbgs)	
0 0							0	
1—		0.0					-1	
2-	100%			Light brown silty fine sand. Dry.			-2	
_	10						_	
3-		0.1					3	
4—							-4	
5—		0.0		Dark brown silty fine sand. Dry.				
_	%						<u></u>	
6-	80%		_				- 6	
7—		0.3					-7	
8-							-8	
3-8-10	%			Dark brown clayey sand. Dry.			_	
6 C C C C C C C C C	100%	0.1					- 9	
10-					Ford of Paris		10	
					End of Boring			
							Page 1 of 1	

105	Solutions-IES dustrial & Environmental Services				5	Log	of Boring 124-SB	-4
			пепта		124, Fayetteville, NC	PROJECT NUMBER: 2016.0054.NDOT		
DRILLI	NG CONTRA	ACTOR	 ::		Regional Probing Services	DATE STARTED: 10/25/2016	DATE FINISHED: 10/25/2016	
DRILLIN	NG METHOL): D	irect P	ush	BOREHOLE DIAMETER: 2.25"	TOTAL DEPTH (ft bgs): SCREEN INTERVAL (ft bgs): NA		
DRILLIN	NG EQUIPM	ENT:	(Geoprobe :	5410	NORTHING: NA	EASTING: NA	
SAMPLI	ING METHC	D:	Macr	o Core		INITIAL DTW: NA	FINAL DTW: NA	
LOGGE Samuel	D BY: McIntyre		CHEC	CKED BY:				
DEPTH (ft bgs)	Sample ID WA and Interval	Recovery	PID (ppm)		DESCRIPTION OF MATERIALS			DEPTH (ft bgs)
0	Sa							0
1-			0.2		Light brown silty fine sand. Dry.			_1
2-		100%		_				
						_		
3-			1.0				-3	
4-				_	Dark brown silty fine sand. Dry.			-4
5—			0.3		,			- 5
_		_						-
6-		100%		-				
7-			0.6					- 7
-						-		
8-	-10				Dark brown clayey sand. Dry.		- 8	
9-	124-SB-4-8-10	100%	0.6					
	124-8							_
10-					2	End of Boring		10
								Page 1 of 1

US o	SOIULIOHS-IES					5	Log	of Boring 124-S	B-5				
			nenta				PROJECT NUMBER: 2016.0054.NDOT						
DRILLING C	ONTRA	CTOR	:			Regional Probing Services	DATE STARTED: 10/25/2016	DATE FINISHED: 10/25/2016					
BORING LOCATION: Parcel #124, Fayetteville, NC DRILLING CONTRACTOR: Regional Probing Services DRILLING METHOD: Direct Push BOREHOLE DIAMETER: 2.25" DRILLING EQUIPMENT: Geoprobe 5410 SAMPLING METHOD: Macro Core LOGGED BY: CHECKED BY: Samuel McIntyre SAMPLES Garage Garage							TOTAL DEPTH (ft bgs): 10 ft bgs	SCREEN INTERV	AL (ft bgs):				
DRILLING E	QUIPME	NT:	(Geopro	be t	5410	NORTHING: NA	EASTING: NA					
SAMPLING I	METHO) :	Macro	o Core)		INITIAL DTW: NA	FINAL DTW: NA					
			CHEC	CKED	BY:								
l —			PID (ppm)			DESCRIPTION OF MATERIALS			DEPTH (ft bgs)				
0	g E		_			Asphalt.			0				
		%00	100%	%(0.0			Light brown silty fine sand. Dry.			-1 -2		
	100			0.0						- -3 - -4			
5— 5— 6—	%00		100%							Dark brown silty fine sand. Dry.			 5 6
7— 8—			0.0							-7 - -8			
9-	124-SB-5-8-10	100%	0.2						-9				
						E	End of Boring						
									Page 1 of 1				






PHOTO I - VIEW OF SOIL BORING LOOKING SOUTH PHOTO 2 - VIEW OF SOIL BORING LOOKING WEST







PHOTO 3 - VIEW OF SOIL BORING LOOKING NORTH



PHOTO 4- VIEW OF SOIL BORING LOOKING NORTH



PHOTO 5- VIEW OF SOIL BORING LOOKING EAST









Hydrocarbon Analysis Results

 Client:
 NCDOT
 Samples taken
 10/25/2016

 Address:
 Parcel 124: 6261 Raeford Road
 Samples extracted
 10/25/2016

Fayetteville, NC Samples analysed 10/25/2016

Contact: Operator Candy Elliott

Project: 2016.0054.NDOT

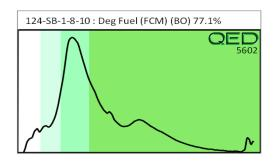
													U04049
Matrix	Sample ID	Dilution used	BTEX (C6 · C9)	GRO (C5 - C10)	DRO (C10 - C35)	TPH (C5 - C35)	Total Aromatics (C10-C35)	16 EPA PAHs	ВаР		Ratios		HC Fingerprint Match
										% light	% mid	% heavy	
S	124-SB-1-8-10	25.4	<0.63	< 0.63	12.7	12.7	4.9	0.24	0.004	0	88.2	11.8	Deg Fuel (FCM) (BO) 77.1%
S	124-SB-2-8-10	5.9	<0.15	<0.15	<0.15	<0.15	< 0.03	<0.005	<0.001	0	54.8	45.2	Residual.PHC
S	124-SB-3-8-10	25.4	<0.63	< 0.63	1.4	1.4	0.82	0.05	<0.003	0	74.9	25.1	Residual.PHC (FCM) 58%
S	124-SB-4-8-10	5.9	<0.15	1	0.15	1.15	<0.05	<0.005	<0.001	96	2	2	V.Deg.Gas (FCM) (P) (BO) 54.8%
S	124-5-8-10	28.1	<0.7	0.7	1.8	2.5	1.3	0.07	<0.003	37.5	46.2	16.3	Deg.PHC (FCM) (BO) 60.7%
	Init	ial Calibrato	or OC check	OK									

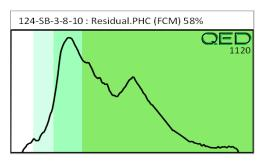
Results generated by a QED HC-1 analyser. Concentration values in mg/kg for soil samples and mg/L for water samples. Soil values are not corrected for moisture or stone content

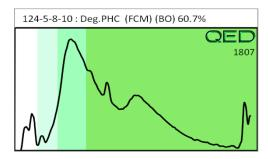
Fingerprints provide a tentative hydrocarbon identification. The abbreviations are:- FCM = Results calculated using Fundamental Calibration Mode: % = confidence for sample fingerprint match to library

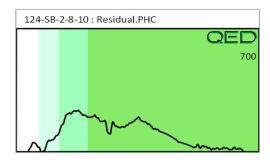
(SBS) or (LBS) = Site Specific or Library Background Subtraction applied to result: (PFM) = Poor Fingerprint Match: (T) = Turbid: (P) = Particulate present

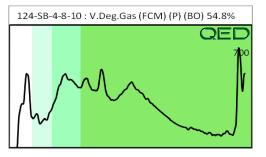
Project: 2016.0054.NDOT 10/25/2016











File Review Reports
Bill and Maria Pappas Property (Parcel #124)
6261 Raeford Road
Fayetteville, Cumberland County, North Carolina
State Project: U-4405
WBS Element 39049.1.1

UNDERGROUND STORAGE TANK CLOSURE REPORT

SCOTCHMAN #38

FAYETTEVILLE, NORTH CAROLINA

WORSLEY COMPANIES, INC.

DELTA PROJECT NO. X0NC-057



UNDERGROUND STORAGE TANK CLOSURE REPORT SCOTCHMAN #38 6261 RAEFORD ROAD FAYETTEVILLE, NORTH CAROLINA NOVEMBER 18, 2002

Facility ID:

0-011379

Property Owner:

Worsley Companies, Inc.

P.O. Box 3227

Wilmington, NC 28406

(910) 395-5300

UST Owner:

Worsley Companies, Inc

P.O. Box 3227

Wilmington, NC 28406

(910) 395-5300

Release Information:

Discovery date: October 24, 2002

Cause of release: UST System

Source: UST System consisting of 1-4,000 gallon kerosene and

3-6,000 gallon gasoline USTs.

Latitude:

35° 04' 27" N

Longitude:

79° 28' 53" W

Prepared for: Worsley Companies, Inc. P.O. Box 3227 Wilmington, NC 28406 (910) 395-5300

Prepared By:

Delta Environmental Consultants, Inc.

3205 Randall Parkway, Suite 104 Wilmington, NC 28406 (910) 772-6492

Bryan K. Lievre, P.E.

North Carolina Professional Engineer

No. 026979

TABLE OF CONTENTS

ایتان	<u> </u>	<u>. 1</u>		<u>PAGE</u>	
LIS	T OF	TABLE	ES, FIGURES, AND APPENDICES		::
1.0	GE.	NEKAL	INFORMATION		
	1.1	021	OWNER	1	
	1.2	021	OPERATOR	1	
	1.3	PAC	ILITY INFORMATION	.,,,,,,,,,,,,,,,,,,,,,,,,,,,,,,,,,,,,,,	
	1.4	CON	TACIS	. 1	
		1.4.	1 Primary Contact	1	
		1.4.	2 Closure Contractor	2	
		1.4.	3 Primary Consultant	2	
		1.4.	4 Laboratory	2	
	1.5	UST	INFORMATION	2	
	1.6	SHE	CHARACTERISTICS	3	
		1.0.	1 act releases	3	
		1.6.	2 Site Status	3	
		1.6.	3 Surrounding Property Use	3	
		1.6.	4 Site Geology/Hydrogeology	3	
		1.6	5 Receptor Survey		
2.0	CLC	SURE 1	PROCEDURES	3	
	2.1	NOH	FICATIONS	2	
	2.2	KESII	DUAL MATERIAL	3	
	2.3	EXC.	AVATION	ر ا	
		2.3.1	Excavation Procedures	۱	
		2.3.2	Depth to USTs	4	
		2.3.3	Volume of Excavated Soil	4	
		2.3.4	Soil Description.	4	
		2.3.5	Backfill.	4	
		2.3.6	Condition of UST System	4	
		2.3.7	Vertical Extent of Excavation		
	2.4	IMPA	CTED SOIL		
		2.4.1	Determination of The Limits of Excavation		
		2.4.2	Method of Storage, Sampling, and Disposal	5	
		<u>_</u>	Disposar	5	
3.0	SITE	ASSES	SMENT	_	
	3.1	FIELD	O SCREENING	5	
	3.2	SOIL	SAMPLING	5	
		3.2.1	Location of Samples	5	
		3.2.2	Location of Samples	5	
		3.2.3	Type of Samples	5	
		3.2.4	Sample Identification/Depth of	6	
	3.3		Sample Identification/Depth of Samples/Sample Analyses	6	
	٠,٠	3.3.1	LITY ASSURANCE/QUALITY CONTROL (QA/QC)	7	
		3.3.2	Sample Handling Procedures	7	
		3.3.3	Decontamination Procedures.	7	
		3.3.4	Sample Times And Dates	7	
		3.3.4	Quality Control Samples	7	

TABLE OF CONTENTS

OF	<u> </u>	<u>11</u>		PAGE
LIS	T OF	TABLI	ES, FIGURES, AND APPENDICES	***
1.0				
1.0	1.	TICT	UNFORMATION	1
	1.2			
	1.3		OPERATOR	1
	1.3	FAC	ILITY INFORMATION	1
	1.4	+ CON	VIACIS	1
		1.4	.1 Primary Contact	1
		1.4.	.2 Closure Contractor	2
		1.4	.3 Primary Consultant	
	1 0	1.4.	.4 Laboratory	2
	1.5	021	INFORMATION	2
	1.6) PILE	CHARACTERISTICS	3
		1.0.	Past Releases	3
		1.6.	2 Site Status	2
		1.6.	3 Surrounding Property Use	3
		1.6.	4 Site Geology/Hydrogeology	2
		1.6.	5 Receptor Survey	3
2.0	CLO	STIDE		
	2.1	NOT	PROCEDURES	3
	2.2	REST	FICATIONS	3
	2.3	EXC	DUAL MATERIAL	3
	2.5	2.3.1	AVATION	4
		2.3.2	Excavation Procedures	4
		2.3.3		4
		2.3.4	Ox Estad both Doll	4
		2.3.5		4
		2.3.6	Backfill Condition of UST Sent-	<i>.</i> 4
		2.3.7	Condition of UST System	5
	2.4	-	Vertical Extent of Excavation	5
		2.4.1		5
		2.4.2	Determination of The Limits of Excavation	5
		۵.٦.٤	Method of Storage, Sampling, and Disposal	5
3.0	SITE	ASSES	SMENT	~
	3.1		SAMPLING.	
	3.2	SOIL	SAMPLING	
		3.2.1	Location of Samples.	······
		3.2.2	Type of Samples.	······
		3.2.3	Sample Collection Method	5
		3.2.4	Sample Identification/Depth of Samples/Sample Analyses	6
	3.3		ITY ASSURANCE/QUALITY CONTROL (QA/QC)	6
		3.3.1	Sample Handling Procedures	·····
		3.3.2	Decontamination Procedures	····· <u>7</u>
		3.3.3	Sample Times And Dates	·····
			Sample Times And Dates Quality Control Samples	
			Common partition	····· 7

	۵.5.5	Interpretation of QA/QC Results	7
	3.4 ANA	ALY HCAL RESULTS	_
	J. 4 . [Methods of Analysis	_
	J. 4 .∠	Aliaiviicai Resilits	_
4.0	COLICTION	IONS AND RECOMMENDATIONS	0
	4.1.	CONCLUSIONS	o
	4.2	RECOMMENDATIONS	0
5.0	REMARKS		ð
			ŏ

LIST OF TABLES

Table 1:

Soil Analytical Results

LIST OF FIGURES

Figure 1:

Site Vicinity Map

Figure 2:

Site Map

LIST OF APPENDICES Appendix A: UST-3 For

UST-3 Form

Appendix B:

UST-2 and 24-Hour Release Forms

Appendix C:

UST Disposal Manifest

Appendix D:

Soil Analytical Results and Chain-of-Custody Forms

UNDERGROUND STORAGE TANK CLOSURE REPORT SCOTCHMAN # 38 6261 RAEFORD ROAD FAYETTEVILLE, NORTH CAROLINA

On behalf of Worsley Companies, Inc. (WCI), Delta Environmental Consultants, Inc. (Delta) has prepared the following Underground Storage Tank Closure Report on closure activities performed at the Scotchman #38 facility in Fayetteville, Cumberland County, North Carolina. This report has been prepared pursuant to applicable sections of Title 15A of the North Carolina Administrative Code (NCAC), Chapter 2, Subchapter 2L and in accordance with the *Guidelines for Tank Closure (the Guidelines)*, provided by the North Carolina Department of Environment and Natural Resources (NCDENR), Division of Waste Management (DWM), Underground Storage Tank (UST) Section, dated December 2000.

1.0 GENERAL INFORMATION

1.1 UST OWNER

Worsley Companies, Inc. 10 Cardinal Drive Wilmington, NC 28406 (910) 395-5300

1.2 UST OPERATOR

Worsley Companies, Inc. 10 Cardinal Drive Wilmington, NC 28406 (910) 395-5300

1.3 FACILTY INFORMATION

Scotchman #38
Facility ID # 0-011379
6261 Raeford Road
Fayetteville, NC

1.4 CONTACTS

1.4.1 Primary Contact

Don Quinn Worsley Companies, Inc. 10 Cardinal Drive Wilmington, NC 28406 (910) 395-5300 Underground Storage Tank Closure Report Scotchman #38 Worsley Companies, Inc. Delta No. X0NC-057 November 18, 2002 Page 2

1.4.2 Closure Contractor

Worsley Companies, Inc. 10 Cardinal Drive Wilmington, NC 28406 (910) 395-5300

1.4.3 Primary Consultant

Delta Environmental Consultants, Inc. 3205 Randall Parkway Suite 104 Wilmington, NC 28403 (910) 772-6492

1.4.4 Laboratory

Paradigm Analytical Laboratories, Inc. 2627 Northchase Parkway SE Wilmington, NC 28405 (910) 350-1903 State Certification No. 481

1.5 UST INFORMATION

Tank# ***	Installation Date*	Size in Gallons	Tank Dimensions (Diameter x Length)	Last Contents	Date Closed
UST-1	04/01/1961	6,000	6' x 30'	Gasoline	10/24/2002
UST-2	04/01/1961	6,000	6' x 30'	Gasoline	10/23/2002
UST-3	04/01/1961	6,000	6' x 30'	Gasoline	10/23/2002
UST-4	03/26/1985	4,000	6' x 24'	Kerosene	10/23/2002
UST-5	04/01/1961	550	Unknown	Waste Oil	03/01/1984

^{*-} Based on data obtained from the NCDENR registered tanks database.

^{**} See Figure 2 for UST locations (The location of UST-5 is unknown and not shown on Figure 2).

Underground Storage Tank Closure Report Scotchman # 38 Worsley Companies, Inc. Delta No. X0NC-057 November 18, 2002

1.6 SITE CHARACTERISTICS

1.6.1 Past Releases

Page 3

There are no known releases at this site.

1.6.2 Site Status

The site is an inactive retail fuel outlet and convenience store.

1.6.3 Surrounding Property Use

The site is situated in a commercial area. The site is located at 6261 Raeford Road in Fayetteville, Cumberland County, North Carolina. Figure 1 provides a map showing the location of the site and the general topography of the surrounding area. Figure 2 provides a general layout of the site including street names, building location, the location of the subject USTs, and the location of soil samples collected during the UST closure.

1.6.4 Site Geology/Hydrogeology

Soils encountered during this assessment consisted primarily of tan to reddish-brown silty fine to medium sand. Groundwater was not encountered in the UST excavations.

1.6.5 Receptor Survey

A complete receptor survey was not performed in the area during UST closure activities, however a windshield survey of the surrounding area was performed. The surrounding area is primarily commercial and the presence of fire hydrants in the area indicates probable municipal water supplies.

2.0. CLOSURE PROCEDURES

2.1 NOTIFICATIONS

A UST-3 form was filed with the Fayetteville Regional Office of the NCDENR, by WCI. A copy of the completed UST-3 form is presented in **Appendix A**. A Copy of the 24-Hour release form was completed and faxed to the Fayetteville Regional office on October 24, 2002 and a copy of the UST-2 Form was completed and is included with this report. Copies of these forms are presented in **Appendix B**.

2.2 RESIDUAL MATERIAL

The contents of all the USTs were pumped out prior to initiation of closure activities. The USTs were transported to Scott Beards Tank Disposal in Elizabethtown, North Carolina for disposal. The disposal manifest for the UST are included in **Appendix C**.

Underground Storage Tank Closure Report Scotchman #38 Worsley Companies, Inc. Delta No. X0NC-057 November 18, 2002

2.3 EXCAVATION

Page 4

2.3.1 Excavation Procedures

In order to remove the UST, the overburden (concrete, asphalt, and soil) was first excavated from above the UST. The thickness of the overburden was approximately one to three feet.

UST-4 was buried in Tank Basin #1 and was excavated on October 23, 2002. Following the excavation of soils in the lateral direction, the UST was removed from the excavation pit. Soils around UST-1 did not exhibit physical signs or olfactory evidence of petroleum staining. A small amount (approximately 0.5 gallon) of kerosene fuel was released from the UST onto the surrounding pavement during removal. The final approximate dimensions of Tank Basin #1 were 28 feet in length, nine feet in width, and nine feet in depth.

UST-1 through UST-3 were buried in Tank Basin #2 and were excavated on October 23 and 24, 2002. Following the excavation of soils in the lateral direction, the USTs were removed from the excavation pit. Soils around UST-2 through UST-4 did exhibit some physical signs (staining around the top of the USTs) and olfactory evidence of petroleum staining. A small amount (approximately one to two gallons) of gasoline fuel was released while disconnecting the product lines from the USTs. The final approximate dimensions of Tank Basin #2 were 25 feet in length, 36 feet in width, and seven feet in depth.

All soils removed from the excavations were taken offsite for disposal. The dispenser for UST-4 existed above the UST and therefore was removed along with the product line during excavation activities. The gasoline dispensers were not removed and the gasoline product lines were drained and reportedly crimped but also not removed. **Figure 2** depicts the approximate lateral limits of the excavation and the location of the tanks within the excavation.

2.3.2 Depth to UST

The USTs were buried approximately one to three feet below ground surface.

2.3.3 Volume of Excavated Soil

An unknown quantity of excavated soil was removed and transported offsite for disposal. Copies of the soil disposal manifests will be forwarded under separate cover upon receipt to Delta.

2.3.4 Soil Description

Please refer to section 1.6.4 for the soil description.

2.3.5 Backfill

Clean fill material was brought in from off site to back fill Tank Basin #1 and #2.

Underground Storage Tank Closure Report Scotchman #38 Worsley Companies, Inc. Delta No. XONC-057 November 18, 2002 Page 5

2.3.6 Condition of UST System

All the USTs appeared to be in fair condition with no pitting, holes or indentations evident. The tanks were taken to Scott Beards Tank Disposal in Elizabethtown for disposal. A copy of the UST disposal manifest is included in **Appendix C**.

2.3.7 Vertical Extent of Excavation

The vertical extent of the excavations, to remove the USTs, was approximately nine feet in depth in Tank Pit #1 and seven feet in Tank Pit #2.

2.4 IMPACTED SOIL

2.4.1 Determination of the Limits of Excavation

The length and width of the UST being removed and the size of excavation equipment determined the lateral limits of the excavation.

2.4.2 Method of Storage, Sampling and Disposal

Excavated soils from the UST basins were temporarily stockpiled on site. All soils removed from the excavations were removed and transported offsite for disposal. The soil disposal manifest will be forwarded under separate cover upon receipt to Delta.

3.0 <u>SITE ASSESSMENT</u>

3.1 FIELD SCREENING

Field screening was not performed on the excavated soils.

3.2 SOIL SAMPLING

3.2.1 Location of Samples

Based on the length of the USTs and product lines and location of dispensers, two soil samples were collected from the dispenser islands, one soil sample was collected from the product piping trenches, and 27 soil samples were collected sides and bottom of the UST basins. The soil samples were collected approximately one and one-half to nine feet below ground surface (See **Table 1**).

3.2.2 Type Of Samples

All soil samples were discreet grab samples collected from the UST basins, product lines or dispenser locations.

Underground Storage Tank Closure Report Scotchman # 38 Worsley Companies, Inc. Delta No. X0NC-057 November 18, 2002 Page 6

3.2.3 Sample Collection Method

Soil samples were grab samples collected from the UST pits using the backhoe bucket. The individual samples were sent to a North Carolina certified laboratory for analysis.

3.2.4 Sample Identification/Depth of Samples/ Sample Analyses

Soil samples were identified as follows: Dispenser Island (D), Product Lines (PL), UST Basin Side Walls (SW) and UST Basin Bottom (B). Samples depths and analysis is given in the following table:

Sample D	Depth of Sample below	Sample Analysis
	ground surface (feet)	Carlos Constant of the constant
D-1	1.5	TPH 3550/5030
D-2	1.5	TPH 3550/5030
PL-1	2	TPH 3550/5030
SW-1	4	TPH 3550/5030
SW-2	4	TPH 3550/5030
SW-3	4	TPH 3550/5030
SW-4	4	TPH 3550/5030
SW-5	4	TPH 3550/5030
SW-6	4	
SW-7	4	TPH 3550/5030
SW-8	3.5	TPH 3550/5030
SW-9	3.5	TPH 3550/5030
SW-10	3.5	TPH 3550/5030
SW-11	4	TPH 3550/5030
SW-12	4	TPH 3550/5030
SW-13	3.5	TPH 3550/5030
SW-14	3.5	TPH 3550/5030
SW-15	3.5	TPH 3550/5030
B-1	9	TPH 3550/5030
B-2	9	TPH 3550/5030
B-3	9	TPH 3550/5030
B-4	7	TPH 3550/5030
B-5	7	TPH 3550/5030
B-6	7	TPH 3550/5030
B-7	7	TPH 3550/5030
B-8		TPH 3550/5030
B-9	7	TPH 3550/5030
B-10	7	TPH 3550/5030
B-11	7	TPH 3550/5030
B-12	7	TPH 3550/5030
10-14	7	TPH 3550/5030

Underground Storage Tank Closure Report Scotchman # 38 Worsley Companies, Inc. Delta No. X0NC-057 November 18, 2002 Page 7

3.3 QUALITY ASSURANCE/QUALITY CONTROL (QA/QC)

All necessary measures were taken in order to ensure the integrity of the soil samples.

3.3.1 Sample Handling Procedures

To prevent the cross contamination of soil samples through their handling in the field, Delta personnel wore a new pair of disposable latex gloves at each sampling location. Soil samples were collected in laboratory provided containers. Once the samples were collected and labeled for identification, they were placed on ice in a cooler and delivered to Paradigm Analytical Laboratories, Inc. for analysis.

3.3.2 Decontamination Procedures

Soil samples, from beneath the USTs were collected using a soil excavator (track hoe). Delta personnel wore a new pair of disposable latex gloves at each sampling location.

3.3.3 Sample Times and Dates

For sample times and dates, please refer to the chain-of-custody available in Appendix D.

3.3.4 Quality Control Samples

The analytical laboratory provided a temperature blank to ensure the samples were maintained at the required temperature. The temperature of the samples is recorded on the chain-of-custody.

3.3.5 Interpretation of QA/QC Results

Based on the QA/QC measures taken, Delta believes the analytical results of the soil samples are representative of site conditions at the time the samples were collected.

3.4 ANALYTICAL RESULTS

3.4.1 Methods of Analysis

For the soil analytical methods used, please refer to section 3.2.4.

3.4.2 Analytical Results

Laboratory analyses of soil samples collected at the site during closure activities indicated petroleum hydrocarbon constituent concentrations were detected at or above the state action limit of 10 milligrams per kilogram (mg/kg) for gasoline and/or diesel range total petroleum hydrocarbons by EPA Methods 5030 and 3550, respectively in samples D-1, D-2, PL-1, SW-11, SW-12 and B-8 through B-12. **Table 1** provides a summary of the soil analytical results. A copy of the laboratory report and chain-of-custody is included in **Appendix D**.

Underground Storage Tank Closure Report Scotchman # 38 Worsley Companies, Inc. Delta No. X0NC-057 November 18, 2002 Page 8

4.0 <u>CONCLUSIONS AND RECOMMENDATIONS</u>

4.1 CONCLUSIONS

Based on the information obtained during this UST Closure, the following conclusions are made:

- One 4,000-gallon kerosene product UST and three 6,000-gallon gasoline product USTs were removed from the site on October 23 and 24, 2002 and taken to Scott Beards Tank Disposal in Elizabethtown, North Carolina for disposal.
- An unknown quantity of petroleum-contaminated soil was removed and taken offsite for disposal from the site during closure activities.
- Analytical results of the soil samples associated with the UST closure detected the presence of petroleum hydrocarbon compounds above state action limits.

4.2 RECOMMENDATIONS

Based on the information obtained during this assessment, the following recommendation is made:

A Limited Site Assessment should be performed.

5.0 REMARKS

The recommendations contained in this report represent our professional opinions. These opinions were arrived at in accordance with currently accepted hydrogeologic and relevant regulatory guidelines at this time and location. Other than this, no warranty is implied or intended.

This report was prepared by:

DELTA ENVIRONMENTAL CONSULTANTS, INC.

Monika H. Satterwhite Staff Scientist

This report was reviewed by:

an Il Lucel

Project Manager

TABLE 1 SOIL ANALYTICAL RESULTS

UST CLOSURE

SCOTCHMAN #38 FAYETTEVILLE, NORTH CAROLINA DELTA PROJECT NO. X0NC-057

Sample ID	Sample Date	Sample Depth	TPH-GRO (EPA 5030)	
D-1	10/23/2002	(ft.bgs)	(mg/kg)	(mg/kg)
D-2	10/23/2002	1.5	1,800	3,010
PL-1	10/23/2002	2	4,000	4,220
SW-1	10/23/2002	4	<6.7 <6.6	26
SW-2	10/23/2002	4	<6.9	<6.8
SW-3	10/23/2002	4	<7.1	<7.2
SW-4	10/23/2002	4	<6.6	<7.4
SW-5	10/23/2002	4	<6.3	<6.5
SW-6	10/24/2002	4	<6.9	<6.2
SW-7	10/24/2002	4	<6.5	<7.2 <6.3
SW-8	10/24/2002	3.5	<6.4	7.0
SW-9	10/24/2002	3.5	<6.6	<6.9
SW-10	10/24/2002	3.5	<6.5	<6.7
SW-11	10/24/2002	4	51	567
SW-12	10/24/2002	4	10	51
SW-13	10/24/2002	3.5	<6.7	<6.9
SW-14	10/24/2002	3.5	<6.7	<7.0
SW-15	10/24/2002	4	<6.7	<7.0
B-1	10/23/2002	9	<6.6	<6.6
B-2	10/23/2002	9	<6.7	<7.3
B-3	10/23/2002	9	<6.7	<6.8
B-4	10/24/2002	7	<7.0	<7.6
B-5	10/24/2002	7	<7.0	<6.5
B-6	10/24/2002	7	<7.0	<7.1
B-7	10/24/2002	7	<6.9	<7.0
B-8	10/24/2002	7	700	2,380
B-9	10/24/2002	7	1,900	1,620
B-10	10/24/2002	7	210	840
B-11	10/24/2002	7	850	1,000
B-12	10/24/2002	7	1,200	1,990
	NC Action Levels		105	10

Notes:

- 1) ft. bgs. denotes feet below ground surface
- 2) mg/kg denotes milligrams per kilogram
- 3) All results in BOLD exceed Action Levels
- 4) TPH-GRO denotes Total Petroleum Hydrocarbons-Gasoline Range Organic
- 5) TPH-DRO denotes Total Petroleum Hydrocarbons-Diesel Range Organics

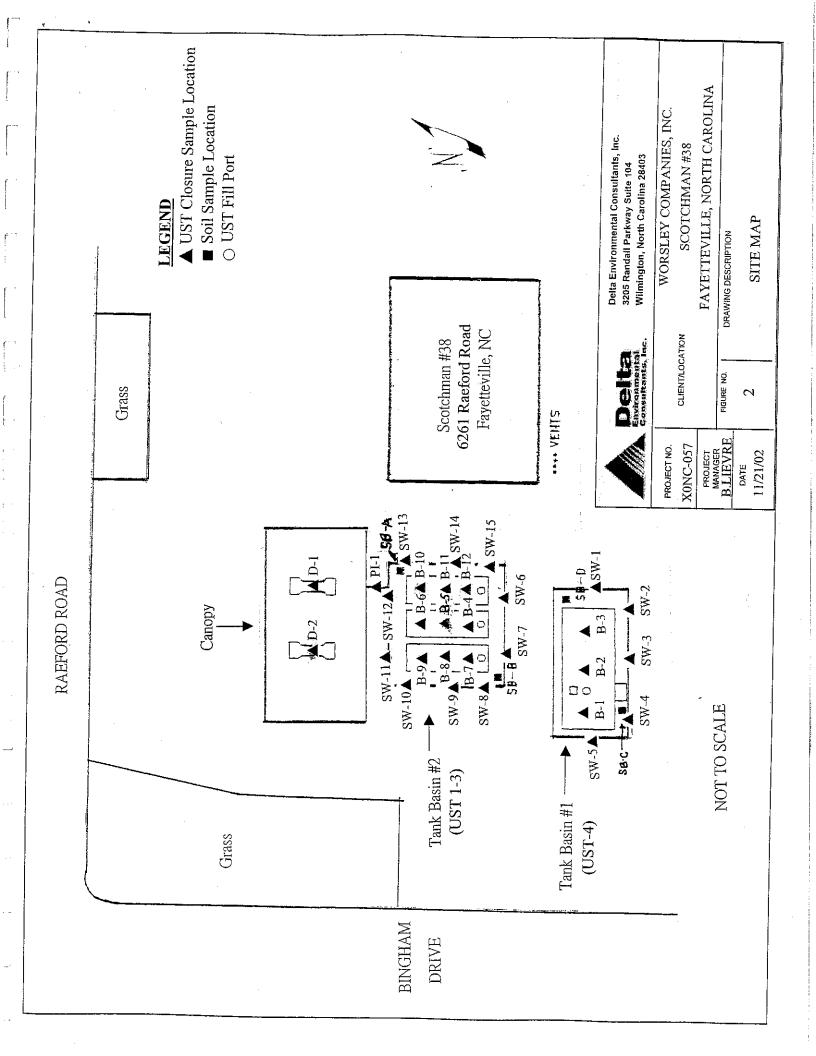


FAYETTEVILLE QUADRANGLE NORTH CAROLINA 7.5 MINUTE TOPOGRAPHIC SERIES



3205 Randall Parkway Suite 104 Wilmington, North Carolina 28403

	onsurants	, inc.
PROJECT NO.	CLIENT/LO	CATION WORSLEY COMPANIES, INC.
X0NC-057 PROJECT		SCOTCHMAN #38
MANAGER	FIGURE NO.	FAYETTEVILLE, NORTH CAROLINA
B. Lievre	FIGURE NO.	DRAWING DESCRIPTION
DATE	1	SITE VICINITY MAP
11/21/02		



US1-3	Notice of	Intent: UST	Permane	nt Closure	of Change-i	n-Service	
FOR TANKS IN NC	TANKS IN Return completed form to:						
Complete and return at	least rive (5) working	ng days prior to closure o in-service site assessm	INSTRUCTIO			Oate Received	
io roduired.	r closure or change		ent activities and	signs and seals all cit	ingineer (P.E.) or a Li osure reports. Otherv	censed Geologist (L.G.) rise, a thirty (30) day notice	
Mars Ry Pome	GARS THE				II. EUCATION		
		ic Agency, or Other Enti	(v) Faci	Scotchman #038			
Street Address /	Strept Address /			$ Q_{0}/379$			
City City	New	Hanover	Fact	ity ID # (IF known)	Rd		
State	County 28	4010	Street	Address //c	Cumbala	1 76741	
Slate 9 to 345 - 5300 Zip Code Area Code Phone Number			City	Street Address Street Address Fave Have Cumberland 28704 City 1/0 567-1847 County Zip Code Arse Code Phone Number Arse Code Phone Number Code Code Phone Number Code Code			
		III: G	Area ONTACT PERS	Code Phone Nu			
Name Dan Quin	.h	Job Title VP	Environnia	tal Migrat	Phone Number 2	0 375-5300	
	IV,	ANK REMOVAL, CL					
1. Contect local fire m	arshal.					·	
2. Plan entire dosure :	event.	soil sampi	ing locations.	ocating piping, tanks and a P.E. or L.G., with all closure site assessment reports bearing the signature			
3. Conduct Site Soil A	ssessment.	6. Submit a	dosure report	n the format of	and again of the Pi	COLG. If a release how	
4. If removing tanks or	clasina ia alaca le	US1-12 (i famir thirty (3)	acidding the for	m UST-2) within wing the site	seel of a P.E. or L	supervision, signature or .G. is not required.	
API Publication 20 Storage Tanks an	15 Sieenina Poty	eleum investigatii	On.	8		rds for three (3) years.	
Disposal of Useri Storage Tanks.	Underground Pein	ileum site assess	e from the tanks i sment portion of anducted under th	nas occurred, the the tank closure a supervision of			
	(0						
Contractor Name Von	stey compan	ips Construction	'n				
Address 10 2 (n.)	dital Unim	<u> </u>	State _	NC	Zin C	ndn 2840/	
Contact Person Arthur Moore Primary Consultant Delta Environmental				CV - 0 703			
Primary Consultant 1/9	Ita Environ	mental	Phone i	vo. 910 772-	2291		
Tank iD# Tan	VI) T/A	NKS SCHEDULED F Last Contents	OR CLOSURE	OR CHANGE IN S			
				Closure	Proposed Activity	Changa-In-Service	
	2007	Gasoline	R	mova: Abandonm	ent in Piace	lew Contents Stored	
	2002	Gusolino	0	13			
. /	<u> </u>	Gasoline		. 0			
$-\frac{q}{2}$ $-\frac{qc}{2}$	<u> </u>	Kenodere		0			
				ū			
understand that I can be sefore signing.	VII. neld responsible for	OWNER OR OWNER environmental damage	R'S AUTHORIZ resulting from the	ED REPRESENTA Improper disposal of	TIVE my USTs, Read note	on the back of this form	
ignature		\$ De	ate Signed	SCHEDULED REM	(O)(A) (3A + 1)		
long	mi		1-17.02	H	H '	y your DWM Regional s 48 hours before this if scheduled removal	
ST-3 Rev 02/2001	White conv. C	April 685	_	10 / 1-1-10	gate	changes	

Yellow Copy - Central Office

Pink Copy - Owner

Site Investigation Report for Permanent Closure or Change-in-Service of UST Return completed form to: The DWM Regional office in the area the facility is located. SEE MAP ON THE BACK OF THIS FORM FOR REGIONAL OFFICE ADDRESSES. Return the yellow copy to the Central Office in STATE USE ONLY Raleigh so that the status of the tank may be changed to "PERMANENTLY CLOSED". Date Received E OWNERSHIP OF TANKS IL LOCATION OF TANKS WORSLEY COMPANIES Owner Name (Corporation, Individual, Public Agency, or Other Entity) Street Address Facility ID # (If known) WILMINGTON Street Address FAVETTEVIUE CUMBERLAND State 910-395-5300 Zip Code Area Code Phone Number Area Code Phone Number IIIL CONTACT PERSONNEL Name DON QUINN, WORSLEY COMP. Job Title ENV. MANAGER _____ Tel. No. 910-395-5300 Closure Contractor WDRSUEY CIMP. Address IDS. CARDIN ALDR. WILM. Tel. No. 910 - 395 - 5300 Primary Consultant DELTA ENY. Address 3205 RANDAUPKWY WILM. Tel. No. 910-772-Ley92 Lab PARADIGM LAB Address 2627 NORTH CHASE WILM. Tel. No. 910-350-1903 W. UST INFORMATION W. EXCAVATION CONDITION VE ADDITIONAL INFORMATION Tank Size in Tank l ast Water in Free Notable odor or visible See reverse side of pink copy (owner's No. Gallons Dimensions excavation Contents product soil contamination copy) for additional information required by No NC DWM in the written report and sketch. מסטש 6×30' GASOUNE ∇ 0000 6' x 30' Gis $\overline{\lambda}$ X NOTE: If a release from the tank(s) has X 60<u>0</u> 6×301 GAS occurred, the site assessment portion of the χ X X 400 W x 24 KEROENE tank closure must be conducted under the × \times supervision of a P.E. or L.G., with all closure site assessment reports bearing the signature and seal of the P.E. or L.G. VII. CHECKLIST (CHECK THE ACTIVITIES COMPLETED) PERMANENT CLOSURE ABANDONMENT IN PLACE (For Removal or Abandonment-in-Place) ☐ Fill tank until material overflows tank opening □ Contact local fire marshal Plug or cap all openings Notify DWM Regional Office before abandonment Drain and flush piping into tank Remove all product and residuals from tank ☐ Disconnect and cap or remove vent line ☐ Solid inert material used --specify Excavate down to tank Clean and inspect tank REMOVAL 🔏 Remove drop tube, fill pipe, gauge pipe, vapor recovery tank connections, submersible pumps, and all other tank fixtures 🙎 Create vent hole 究 Cap or plug all lines except the vent and fill lines Label tank Purge the tank of all product and flammable vapors Cut one or more large holes in the tank Dispose of tank in approved manner. Final tank destination: REARDS TANK DISPOSAL Backfill the area Date tank(s) Permanently Closed: 10 23 · 24 02 Date of Change in-service:

I certify under penalty of law that I have personally examined and am familiar with the information submitted in this and all attached documents and that based on my inquiry of those individuals immediately responsible for obtaining the information. I believe that the submitted information is true

Print name and official title or owner or owners authorized representative

MONIKA SATTERNHITE ISTAFF SCIENTIST

Signature

Date Signed

14/15/102

November 19, 2002

Water Supply Wells Affected? 1. Yes 2. No 3. U Number of Water Supply Wells Affected Unknown Water Supply Wells Contaminated: (Include Users Names, Addresses and 1. Unknown, Did not disc. 2. wells in area Surround 3.	Jnknown	
Number of Water Supply Wells Affected Un Known Water Supply Wells Contaminated: (Include Users Names, Addresses of	nd Dham XI	additional sheet if necessary)
Water Supply Wells Contaminated: (Include Users Names, Addresses of	nd Phone Numbers. Attach OVEV any yla	additional sheet if necessary)
1. Unknown, Did not disc. 2. wells in area surround	nd Phone Numbers. Attach OVEF any yla	additional sheet if necessary)
2. wells in area surround	over any yla	1
3.	ding site,	ter supply
TICTE CYCLE		
UST SYSTEM O		
Point of Contact WOLS VEY COMPANIES IN	V.C.	
NIP On Comment	Address	·
City State	10 S. CARDIN	a Dre
WIUMINGTON State	Zip Code	Telephone Number
	20406	Telephone Number 910-395-5360
UST SYSTEM OPI	ERATOR	
JST Operator/Company		
SAME AS ABOVE	Address	
lty	ip Code	Talanhamay
		Telephone Number
LANDOWNER ATLOCATION		
LANDOWNER AT LOCATION	OF UST INCIDE	NT
- UN CHOCKEN AT THIS TIME	ddress	<u> </u>
- J	p Code	T
	p code	Telephone Number
Draw Sketch of Area (showing two major roa	d intersections) or At	tach Man
\cdot	,	p
MATP ATTACHED		

WORSLEY COMPANIES, INC.

10 S. CARDINAL DR. • P.O. BOX 3227 • WILMINGTON, N.C. 28406 (910) 395-5300 • FAX (910) 395-6691

W. C. Worsley 1892-1960

W. Cecil Worsley, Jr. Chairman of the Board

> W. Cecil Worsley, III President and CEO

William Ambrose Executive Vice President

TANK DISPOSAL MANIFEST

Site Name:

Scotchman #38

Site Location:

Fayetteville, North Carolina

Generator:

Worsley Companies, Inc.

10 Cardinal Drive Wilmington, NC

Contact:

Don Quinn, Vice President, Environmental Affairs

901-395-5300

Removal

Worsley Companies, Inc.

Contractor:

10 Cardinal Drive

Wilmington, NC

Transporter:

Worsley Transport

22 Poole Rd. Wilmington, NC

Disposal

Scott Beard's Tank Disposal

Contractor:

Hwy. 87 East

Elizabethtown, NC

Tanks:

1-4,000 gal. Kerosene

3-6,000 gal. Gasoline Removed 10/23-24/02

Note: Tanks to be disposed of as scrap



PARADIGM ANALYTICAL LABORATORIES, INC.

Results for Total Petroleum Hydrocarbons

by GC 8015B

Client Sample ID:

DI-1

Scotchman #38

Date Collected: 10/23/02

Client Project ID: Lab Sample ID:

55389

Date Received: 10/25/02

e necelveg: 10/25 nalvzed Bu: DM

Lab Project ID:

G129-620

Analyzed By:

BMS

Matrix:

Soil

%Solids:

96.3

Compound	Result (MG/KG)	Quantitation Limit	Method	Dilution Factor	Date Analyzed
Gasoline Range Organics	1800	1200	5030/8015B	200.0	10/31/02
Diesel Range Organics	3010	128	3550/8015B	20.0	10/31/02

Comments:

Quantitation Limits are fully calculated using dilution factors and % sollds. BQL = Undetected or below quantitation limit.

Results for Total Petroleum Hydrocarbons by GC 8015B

Client Sample ID:

Lab Sample ID:

Lab Project ID:

Matrix:

DI-2

Client Project ID:

Scotchman #38

55390

G129-620

Soil

Date Collected: 10/23/02

Date Received: 10/25/02

Analyzed By:

BMS

%Solids: 86.3

Compound	Result (MG/KG)	Quantitation Limit	Method	Dilution Factor	Date Analyzed
Gasoline Range Organics	4000	1700	5030/8015B	250.0	10/31/02
Diesel Range Organics	4220	341	3550/8015B	50.0	10/31/02

Comments:

Quantitation Limits are fully calculated using dilution factors and % solids. BQL = Undetected or below quantitation limit.

Results for Total Petroleum Hydrocarbons

by GC 8015B

Client Sample ID: PL-1

Client Project ID: Scotchman #38

Date Collected: 10/23/02 Date Received: 10/25/02

Lab Sample ID: Lab Project ID:

55388 G129-620 Analyzed By: BMS %Solids: 88.9

Matrix:

Soil

Compound	Result (MG/KG)	Quantitation Limit	Method	Dilution Factor	Date Analyzed
Gasoline Range Organics	BQL	6.7	5030/8015B	1.0	10/28/02
Diesel Range Organics	26	7.0	355 0/80 15B	1.0	10/29/02

Comments:

Quantitation Limits are fully calculated using dilution factors and % solids. BQL = Undetected or below quantitation limit.

Results for Total Petroleum Hydrocarbons

by GC 8015B

Client Sample ID: SW-1 Date Collected: 10/23/02 Client Project ID: Scotchman #38 Date Received: 10/25/02 Lab Sample ID: 55380 Analyzed By: **BMS** Lab Project ID: G129-620 %Solids: 91.3 Matrix: Soil

Compound	Result (MG/KG)	Quantitation Limit	Method	Dilution Factor	Date Analyzed
Gasoline Range Organics	BQL	6.6	5030/8015B	1.0	10/28/02
Diesel Range Organics	BQL	6.8	3550/8015B	1.0	10/29/02

Comments:

Quantitation Limits are fully calculated using dilution factors and % solids. BQL = Undetected or below quantitation limit.

Results for Total Petroleum

Hydrocarbons

by GC 8015B

Client Sample ID: SW-2

Client Project ID:

Scotchman #38

Date Collected: 10/23/02 Date Received: 10/25/02

Lab Sample ID: Lab Project ID:

55381 G129-620 Analyzed By:

BMS

Matrix:

Soil

%Solids:

86.5

Compound	Result (MG/KG)	Quantitation Limit	Method	Dilution Factor	Date Analyzed
Gasoline Range Organics	BQL	6.9	5030/8015B	1.0	10/28/02
Diesel Range Organics	BQL	7.2	3550/8015B	1.0	10/29/02

Comments:

Quantitation Limits are fully calculated using dilution factors and % solids. BQL = Undetected or below quantitation limit.

Results for Total Petroleum Hydrocarbons

by GC 8015B

Client Sample ID: SW-3 Date Collected: 10/23/02 Client Project ID: Scotchman #38 Date Received: 10/25/02 Lab Sample ID: 55382 Analyzed By: **BMS** Lab Project ID: G129-620 %Solids: 84.6 Matrix: Soil

Compound Result Quantitation Method Dilution Date (MG/KG) Limit **Factor** Analyzed Gasoline Range Organics BQL 7.1 5030/8015B 1.0 10/28/02 Diesel Range Organics BQL 7.4 3550/8015B 1.0 10/29/02

Comments:

Quantitation Limits are fully calculated using dilution factors and % solids. BQL = Undetected or below quantitation limit.

Reviewed By: النم

Results for Total Petroleum

Hydrocarbons by GC 8015B

Client Sample ID: Client Project ID:

SW-4

Scotchman #38

Date Collected: 10/23/02 Date Received: 10/25/02

Lab Sample ID:

55383

Analyzed By:

BMS

Lab Project ID: Matrix:

G129-620 Soil

%Solids:

91.0

Compound	

Compound	Result (MG/KG)	Quantitation Limit	Method	Dilution Factor	Date Analyzed
Gasoline Range Organics	BQL	6.6	5030/8015B	1.0	10/28/02
Diesel Range Organics	BQL	6.5	3550/8015B	1.0	10/29/02

Comments:

Quantitation Limits are fully calculated using dilution factors and % solids. BQL = Undetected or below quantitation limit.

Results for Total Petroleum Hydrocarbons

by GC 8015B

Client Sample ID: SW-5 Date Collected: 10/23/02
Client Project ID: Scotchman #38 Date Received: 10/25/02
Lab Sample ID: 55384 Analyzed By: BMS
Lab Project ID: G129-620 %Solids: 95.0

Matrix: Soil

Compound Result Quantitation Method Dilution Date (MG/KG) Limit Factor Analyzed Gasoline Range Organics **BQL** 6.3 5030/8015B 1.0 10/28/02 Diesel Range Organics BQL 6.2 3550/8015B 1.0 10/29/02

Comments:

Quantitation Limits are fully calculated using dilution factors and % solids. BQL = Undetected or below quantitation limit.

Results for Total Petroleum Hydrocarbons by GC 8015B

Client Sample ID: SW-6 Date Collected: 10/24/02 Client Project ID: Scotchman #38 Date Received: 10/25/02 Lab Sample ID: 55391 Analyzed By: Lab Project ID: BMS G129-620 %Solids: 86.4 Matrix: Soil

Compound	Result (MG/KG)	Quantitation Limit	Method	Dilution Factor	Date Analyzed
Gasoline Range Organics	BQL	6.9	5030/8015B	1.0	10/30/02
Diesel Range Organics	BQL	7.2	3550/8015B	1.0	10/29/02

Comments:

Quantitation Limits are fully calculated using dilution factors and % solids. BQL = Undetected or below quantitation limit.

Results for Total Petroleum **Hydrocarbons** by GC 8015B

Client Sample ID: SW-7

Client Project ID: Scotchman #38 Date Collected: 10/24/02 Date Received: 10/25/02

Lab Sample ID: Lab Project ID:

55392 G129-620 Analyzed By: **BMS**

Matrix:

Soil

%Solids: 92.3

Compound	Result (MG/KG)	Quantitation Limit	Method	Dilution Factor	Date Analyzed
Gasoline Range Organics	BQL	6.5	5030/8015B	1.0	10/30/02
Diesel Range Organics	BQL	6.3	3550/8015B	1.0	10/29/02

Comments:

Quantitation Limits are fully calculated using dilution factors and % solids. BQL = Undetected or below quantitation limit.

Results for Total Petroleum Hydrocarbons by GC 8015B

Quantitation

6.6

Client Sample ID:

SW-8

Client Project ID:

Diesel Range Organics

Scotchman #38

Date Collected: 10/24/02

Lab Sample ID:

55393

Date Received: 10/25/02

Lab Project ID:

Analyzed By:

BMS

Matrix:

G129-620 Soil

Compound

Result

%Solids:

Method

93.2

Dilution

(MG/KG) Gasoline Range Organics

Limit BQL 6.4

Factor 5030/8015B 3550/8015B

1.0 10/29/02 1.0 10/29/02

Date

Analyzed

Comments:

Quantitation Limits are fully calculated using dilution factors and % solids. BQL = Undetected or below quantitation limit.

Results for Total Petroleum Hydrocarbons by GC 8015B

Client Sample ID: Client Project ID:

SW-10

Scotchman #38

Date Collected: 10/24/02

Lab Sample ID;

55395

Date Received: 10/25/02

Lab Project ID:

G129-620

Analyzed By:

BMS

Matrix:

Soil

%Solids:

92,2

Compound	Result (MG/KG)	Quantitation Limit	Method	Dilution Factor	Date Analyzed
Gasoline Range Organics	BQL	6.5	5030/8015B	1.0	10/29/02
Diesel Range Organics	BQL	6.7	3550/8015B	1.0	

Comments:

Quantitation Limits are fully calculated using dilution factors and % solids. BQL = Undetected or below quantitation limit.

Results for Total Petroleum Hydrocarbons

by GC 8015B

Client Sample ID: Client Project ID:

SW-11

Scotchman #38

Date Collected: 10/24/02 Date Received: 10/25/02

Lab Sample ID:

55396

Analyzed By:

BMS

Lab Project ID:

G129-620

Matrix:

Soil

%Solids:

82.6

Compound	Result (MG/KG)	Quantitation Llmit	Method	Dilution Factor	Date Analyzed
Gasoline Range Organics	51	7.3	5030/8015B	1.0	10/29/02
Diesel Range Organics	567	39	3550/8015B	5.0	10/31/02

Comments:

Quantitation Limits are fully calculated using dilution factors and % solids. BQL = Undetected or below quantitation limit.

Results for Total Petroleum Hydrocarbons

by GC 8015B

Client Sample ID:

SW-12

Client Project ID:

Scotchman #38

Date Collected: 10/24/02

Lab Sample ID:

55397

Date Received: 10/25/02

Lab Project ID:

G129-620

Analyzed By:

BMS

Dilution

Factor

Matrix:

Soil

%Sollds:

85.5

Compound

Result (MG/KG)

10

Quantitation Limit

7.0

5030/8015B

3550/8015B

Method

Analyzed 1.0 10/29/02 1.0 10/30/02

Date

Gasoline Range Organics Diesel Range Organics

51 7.0

Comments:

Quantitation Limits are fully calculated using dilution factors and % solids. BQL = Undetected or below quantitation limit.

N.C. Certification #481 S.C. Certification #99029

Results for Total Petroleum Hydrocarbons by GC 8015B

Client Sample ID: Client Project ID:

SW-13

Scotchman #38

Date Collected: 10/24/02 Date Received: 10/25/02

Lab Sample ID:

55398

BMS

Lab Project ID:

G129-620

Analyzed By:

Matrix:

Soil

%Solids: 89.0

Compound	Result (MG/KG)	Quantitation Limit	Method	Dilution Factor	Date Analyzed
Gasoline Range Organics	BQL	6.7	5030/8015B	1.0	10/29/02
Diesel Range Organics	BQL	6.9	3550/8015B	1.0	10/30/02

Comments:

Quantitation Limits are fully calculated using dilution factors and % solids. BQL = Undetected or below quantitation limit.

Results for Total Petroleum Hydrocarbons

by GC 8015B

Client Sample ID:

SW-14

Date Collected: 10/24/02

Client Project ID:

Scotchman #38

Date Received: 10/25/02

Lab Sample ID: Lab Project ID:

55399

Analyzed By:

BMS

Matrix:

G129-620

Soil

%Solids:

89.0

Compound	Result (MG/KG)	Quantitation Limit	Method	Dilution Factor	Date Analyzed
Gasoline Range Organics	BQL	6.7	5030/8015B	1.0	10/29/02
Diesel Range Organics	BQL	7.0	3550/8015B	1.0	10/30/02

Comments:

Quantitation Limits are fully calculated using dilution factors and % solids. BQL = Undetected or below quantitation limit.

Results for Total Petroleum Hydrocarbons

by GC 8015B

Client Sample ID: SW-15 Date Collected: 10/24/02 Client Project ID: Scotchman #38 Date Received: 10/25/02 Lab Sample ID: 55400 Analyzed By: BMS. Lab Project ID: G129-620 %Solids: 89.2 Matrix; Soil

Compound	Result (MG/KG)	Quantitation Limit	Method	Dilution Factor	Date Analyzed
Gasoline Range Organics	BQL	6.7	5030/8015B	1.0	10/29/02
Diesel Range Organics	BQL	7.0	3550/8015B	1.0	10/30/02

Comments:

Quantitation Limits are fully calculated using dilution factors and % solids. BQL = Undetected or below quantitation limit.

Results for Total Petroleum Hydrocarbons

by GC 8015B

Client Sample ID: Client Project ID:

Scotchman #38

Date Collected: 10/23/02

Lab Sample ID:

55385

Date Received: 10/25/02

Lab Project ID:

G129-620

Analyzed By:

BMS

Matrix:

Soil

%Solids:

90.5

Compound	Result (MG/KG)	Quantitation Limit	Method	Dilution Factor	Date Analyzed
Gasoline Range Organics	BQL	6.6	5030/8015B	1.0	10/28/02
Diesel Range Organics	BQL	6.6	3550/8015B	1.0	10/29/02

Comments:

Quantitation Limits are fully calculated using dilution factors and % solids. BQL = Undetected or below quantitation limit.

Results for Total Petroleum Hydrocarbons

by GC 8015B

7.3

Client Sample ID: Client Project ID:

Diesel Range Organics

b-2

Scotchman #38

BQL

Date Collected: 10/23/02

Lab Sample ID:

55386

Date Received: 10/25/02

Lab Project ID:

Analyzed By:

3550/8015B

BMS

1.0

10/29/02

Compound

G129-620

%Solids:

89.7

Matrix:

Soil

Result Quantitation Method Dilution Date (MG/KG) Limit Factor Analyzed Gasoline Range Organics **BQL** 6.7 5030/8015B 1.0 10/28/02

Comments:

Quantitation Limits are fully calculated using dilution factors and % solids. BQL = Undetected or below quantitation limit.

Results for Total Petroleum Hydrocarbons by GC 8015B

Client Sample ID: b-3

Client Project ID:

Scotchman #38

Date Collected: 10/23/02

Lab Sample ID: 55387 Date Received: 10/25/02

BMS

Lab Project ID:

G129-620

Analyzed By: %Solids:

89.6

Matrix:

Soil

Compound	Result (MG/KG)	Quantitation Limit	Method	Dilution Factor	Date Analyzed
Gasoline Range Organics	BQL	6.7	5030/8015B	1.0	10/28/02
Diesel Range Organics	BQL	6. 8	3550/8015B	1.0	10/29/02

Comments:

Quantitation Limits are fully calculated using dilution factors and % solids. BQL = Undetected or below quantitation limit.

Reviewed By: ∭∧

Results for Total Petroleum Hydrocarbons

by GC 8015B

Client Sample ID: b-4 Date Collected: 10/24/02 Client Project ID: Scotchman #38 Date Received: 10/25/02 Lab Sample ID: 55401

Analyzed By: **BMS** Lab Project ID: G129-620 %Solids:

85.2 Matrix: Soil

Compound	Result (MG/KG)	Quantitation Limit	Method	Dilution Factor	Date Analyzed
Gasoline Range Organics	BQL	7.0	5030/8015B	1.0	10/29/02
Diesel Range Organics	BQL	7.6	3550/8015B	1.0	10/30/02

Comments:

Quantitation Limits are fully calculated using dilution factors and % solids. BQL = Undetected or below quantitation limit.

Results for Total Petroleum Hydrocarbons

by GC 8015B

85.4

Client Sample ID: b-5 Date Collected: 10/24/02 Client Project ID: Scotchman #38 Date Received: 10/25/02 Lab Sample ID: 55402 Analyzed By: BMS Lab Project ID: G129-620 %Solids:

Matrix: Soil

Compound	Result (MG/KG)	Quantitation Limit	Method	Dilution Factor	Date Anaiyzed
Gasoline Range Organics	BQL	7.0	5030/8015B	1.0	10/29/02
Diesel Range Organics	BQL	6.5	3550/8015B	1.0	10/30/02

Comments:

Quantitation Limits are fully calculated using dilution factors and % solids. BQL = Undetected or below quantitation limit.

Results for Total Petroleum Hydrocarbons

by GC 8015B

Client Sample ID: b-6
Client Project ID: Scotchman #38
Lab Sample ID: 55403
Lab Project ID: G129-620
Matrix: Soil

Date Collected: 10/24/02
Date Received: 10/25/02
Analyzed By: BMS
%Solids: 85.3

Compound	Result (MG/KG)	Quantitation Limit	Method	Dilution Factor	Date Analyzed
Gasoline Range Organics	BQL	7.0	5030/8015B	1.0	10/29/02
Diesel Range Organics	BQL	7.1	3550/8015B	1.0	10/30/02

Comments:

Quantitation Limits are fully calculated using dilution factors and % solids. BQL = Undetected or below quantitation limit.

Results for Total Petroleum Hydrocarbons

by GC 8015B

Client Sample ID: b-7

Date Collected: 10/24/02

Client Project ID:

Scotchman #38 55404

Date Received: 10/25/02

Lab Sample ID:

Lab Project ID:

Analyzed By:

BMS

Matrix:

G129-620

86.8

Soil

%Solids:

Compound	Result (MG/KG)	Quantitation Limit	Method	Dilution Factor	Date Analyzed
Gasoline Range Organics	BQL	6.9	5030/8015B	1.0	10/29/02
Diesel Range Organics	BQL	7.0	3550/8015B	1.0	10/30/02

Comments:

Quantitation Limits are fully calculated using dilution factors and % solids. BQL = Undetected or below quantitation limit.

Results for Total Petroleum Hydrocarbons

by GC 8015B

Client Sample ID: Client Project ID:

b-8

Scotchman #38

Date Collected: 10/24/02 Date Received: 10/25/02

Lab Sample ID:

55405

Analyzed By:

BMS

Lab Project ID: Matrix:

G129-620 Soil

%Solids:

82.8

Compound	Result (MG/KG)	Quantitation Limit	Method	Dilution Factor	Date Analyzed
Gasoline Range Organics	700	360	5030/8015B	50.0	10/31/02
Diesel Range Organics	2380	140	3550/8015B	20.0	

Comments:

Quantitation Limits are fully calculated using dilution factors and % solids. BQL = Undetected or below quantitation limit.

Results for Total Petroleum

Hydrocarbons by GC 8015B

Client Sample ID: b-9

Client Project ID:

Scotchman #38

55406

Lab Sample ID: Lab Project ID:

G129-620

Matrix:

Soil

Date Collected: 10/24/02

Date Received: 10/25/02

Analyzed By: BMS.

%Solids:

84.5

Compound	Result (MG/KG)	Quantitation Limit	Method	Dilution Factor	Date Analyzed
Gasoline Range Organics	1900	710	5030/8015B	100.0	10/31/02
Diesel Range Organics	1620	71	3550/8015B	10.0	10/31/02

Comments:

Quantitation Limits are fully calculated using dilution factors and % solids. BQL = Undetected or below quantitation limit.

Results for Total Petroleum Hydrocarbons

by GC 8015B

Client Sample ID: b-10

Client Project ID:

Scotchman #38

Date Collected: 10/24/02 Date Received: 10/25/02

Lab Sample ID: Lab Project ID:

55407 G129-620 Analyzed By: BMS

Matrix:

Soil

%Solids: 84.6

Compound	Result (MG/KG)	Quantitation Limit	Method	Dilution Factor	Date Analyzed
Gasoline Range Organics	210	140	5030/8015B	20.0	10/31/02
Diesel Range Organics	840	35	3550/8015B	5.0	10/31/02

Comments:

Quantitation Limits are fully calculated using dilution factors and % solids. BQL = Undetected or below quantitation limit.

Results for Total Petroleum Hydrocarbons

by GC 8015B

Client Sample ID: b-11

Client Project ID:

Scotchman #38

Date Collected: 10/24/02

Date Received: 10/25/02

Lab Sample ID: Lab Project ID:

55408 G129-620

Analyzed By:

BMS

Matrix:

Soil

%Solids:

82.6

Compound	Result (MG/KG)	Quantitation Limit	Method	Dilution Factor	Date Analyzed
Gasoline Range Organics	850	360	5030/8015B	50.0	10/31/02
Diesel Range Organics	1000	74	3550/8015B	10.0	10/31/02

Comments:

Quantitation Limits are fully calculated using dilution factors and % solids. BCL = Undetected or below quantitation limit.

Results for Total Petroleum Hydrocarbons by GC 8015B

Client Sample ID: Client Project ID:

b-12

Scotchman #38

Date Collected: 10/24/02

Lab Sample ID:

Date Received: 10/25/02

Analyzed By:

Lab Project ID: Matrix:

55409 G129-620 Soil

BMS

%Solids:

82.0

Compound	Result (MG/KG)	Quantitation Limit	Method	Dilution Factor	Date Analyzed
Gasoline Range Organics	1200	360	5030/8015B	50.0	10/31/02
Diesel Range Organics	1990	148	3550/8015B	20.0	10/31/02

Comments:

Quantitation Limits are fully calculated using dilution factors and % solids. BQL = Undetected or below quantitation limit.

Please specify any special reporting requirements 10 T Lievre 910-772-2291 Report To: Bryan Lievine State Certification Requested SEE REVERSE FOR TERMS AND CONDITIONS 6129-620 Comments: Page _ Other _ Invoice To: Bryan #**303** SC 10-24-02 5.4. Chain-of Custody Record & Analytical Request 2000 Temperature Turnaround: Stundard Analyses Date: P.O. Number: _ 1425/02 11:10 Time Job Number: Date Client: Del la Environmentalla Mathematica ID: Scotchman #38
Address: 3205 Parodall Phuty Mathematical Britan Lievre Fax: 910-254-0246 Address: W/ / Ming 107, NC 28403 Phone: 910-772-2291 0558/0509 Received By Preservatives PARADIGM ANALYTICAL LABORATORIES, INC. 2627 Northchase Parkway SE, Wilmington, NC 28405 Phone: (910)-350-1903 FAX: (910)-350-1557 Time 16.2504 1170 10.2402 1630 Time Matrix Date 进 1159 10-23-021145 153 149 1121 1153 1187 Date cardolate Costan Relinquished By Sample ID 2-MS 5w-4 5W-1 5w-3 5-m5 7-9 b-3 2-0 Quote #:

Please specify any special reporting Page Z_of_ Report To: Bryan Licure Invoice To: Bryan Lieure State Certification Requested SEE REVERSE FOR TERMS AND CONDITIONS G129-621 € [(III)] #**303** requirements Comments: Other_ SC Ž Chain-of Custody Record & Analytical Request Temperature 2/00/2 Standard Analyses Date: 07:11 Turnaround: Job Number: P.O. Number: Time 1925/12 Date Client: Petta Environmental Corsultant Project ID: 5/01/6 horan# 38 Fax: 910-254-0246 Address: 3205 Randall Huy, Stilot Contact: Bryan Lievice Phone: 9/0-772-229/ 0555/0505 Received By Preservatives PARADIGM ANALYTICAL LABORATORIES, INC. 2627 Northchase Parkway SE, Wilmington, NC 28405 Phone: (910)-350-1903 FAX: (910)-350-1557 Time Time Matrix 16-24-02 1630 12-25-4 11:10 Address: Wilming ton, NC 28403 S 1 1 256 Date 1330 1325 10-23-04 1300 447 1024-02 345 953 955 gHd 951 Date W. Onlin Relinquished By SW-12 Sample ID 7-10 5W-10 2-ms 5m-7 1-3S Sev-8 5w-9 1-10 1-12 Quote #:

Please specify any special reporting requirements Report To: Bryan Lievre Page 3 of 1 Invoice To: Bryan Lieure State Certification Requested SEE REVERSE FOR TERMS AND CONDITIONS **coc#** 19982 6129-620 Comments: Other_ SC Z N Chain-of Custody Record & Analytical Request 70-57-01 Temperature M 100 0,2% Turnaround: Standard Analyses Date: P.O. Number: Job Number: Time 01:11 345/01 Date Client: Desta Enviconmental Consultants Project ID: Sothman #38
Address: 3265 Pantal | Ruy Stilly Contact: Bryan Lievre Phone: 910-772-2291 Fax: 910-254-0246 0358/0805 Received By Preservatives 2627 Northchase Parkway SE, Wilmington, NC 28405 Phone: (910)-350-1903 FAX: (910)-350-1557 Time Time Matrix 0591 204501 01:112-05-01 1028 Address: Wilmington, NL 28403 Date ioos 1010 1012 1010 1015 1024-01 959 9201 4201 Date Relinquished By Sample ID SW-13 51-MS 5W-14 91.9 t-9 9-9 H-9 5-5 8-9 6-9 Quote #:

PARADIGM ANALYTICAL LABORATORIES, INC.

Please specify any special reporting requirements Page 4 of 4 Report To: Bryan Lievre 910-772-2291 Invoice To: Bryan Lieure State Certification Requested SEE REVERSE FOR TERMS AND CONDITIONS **coc#** 201150 0128-620 Comments: Other_ SC ž Chain-of Custody Record & Analytical Request Temperature Turnaround: Standard Analyses Date: Job Number: P.O. Number: _ June 1925/10 11:10 Time Date Client: Peth Enviconnental Casultat Sproject ID: 50th man# 38 Contact: Bryan Lietre Phone: 9/6-772-2291 Fax: 910-254-0246 0555/0805 Received By Preservatives PARADIGM ANALYTICAL LABORATORIES, INC. 2627 Northchase Parkway SE, Wilmington, NC 28405 Phone: (910)-350-1903 FAX: (910)-350-1557 0/11/25201 Date | Time ded Chally 102402 1630 Time | Matrix S Address: 305 Rudall Pluy, Stilly Address: Wilming ton, NC 328413 1032 0501 1030 Date Relinquished By Sample ID 11-9 71-9 Quote #: _

PHASE I LIMITED SITE ASSESSMENT

SCOTCHMAN #38

FAYETTEVILLE, NORTH CAROLINA

WORSLEY COMPANIES, INC.

DELTA PROJECT NO. X0NC-057

C1002



PHASE II LIMITED SITE ASSESSMENT SCOTCHMAN #38 6261 RAEFORD ROAD FAYETTEVILLE, NORTH CAROLINA MARCH 2003

Facility ID:

0-011379

Property Owner:

Worsley Companies, Inc.

P.O. Box 3227

10 S. Cardinal Drive

Wilmington, NC 2840

UST Owner (at time of release):

Worsley Companies, Inc.

P.O. Box 3227

10 S. Cardinal Drive Wilmington, NC 28406

(910) 395-5300

Release Information:

Discovery Date: October 24, 2002, estimated quantity

unknown.

Cause of Release: UST system consisting of 1-4,000 gallon

kerosene and 3-6,000 gallon gasoline USTs.

Latitude:

35° 04' 27" N

Longitude:

79° 28' 53" W

Prepared for:

Worsley Companies, Inc.

P.O. Box 3227

Wilmington, NC 28406

Prepared by:

Delta Environmental Consultants, Inc.

3205 Randall Parkway

Suite 104

Wilmington, NC 28403

03/18/03

SEAL 1658

Stephen R. Libbey, L.G.

North Carolina Professional Geologist No. 1658

TABLE OF CONTENTS

	LIST	T OF FIGURES, TABLES, AND APPENDICES				
1.0	SITE HISTORY, SOURCE CHARACTERIZATION, AND TANK OWNERSHIP					
	1.1	SITE HISTORY				
	1.2	SOURCE CHARACTERIZATION	1			
	1.3	UNDERGROUND STORAGE TANK OWNERSHIP	2			
2.0	MET	METHODS OF LIMITED SITE ASSESSMENT ACTIVITIES				
	2.1	REVIEW OF SITE-SPECIFIC, LOCAL, AND REGIONAL DATA	2			
	2.2	MONITORING WELL INSTALLATIONS	3			
	2.3	SOIL SAMPLING	3			
	2.4	GROUNDWATER SAMPLING	3			
3.0		ITED SITE ASSESSMENT RISK CLASSIFICATION				
	AND	LAND USE	4			
4.0		EPTOR PATHWAY INFORMATION				
	4.1	WATER SUPPLY WELLS	7			
	4.2	PUBLIC WATER SUPPLIES				
	4.3	SURFACE WATER BODIES				
	4.4	WELLHEAD PROTECTION AREAS	8			
	4.5	DEEP AQUIFERS IN THE COASTAL PLAIN				
		PHYSIOGRAPHIC REGION				
	4.6	SUBSURFACE STRUCTURES				
	4.7	LAND USE	8			
	4.8	ADJACENT PROPERTY OWNERS AND OCCUPANTS	8			
5.0		GEOLOGY AND HYDROGEOLOGY	9			
	5.1	DESCRIPTION OF SHALLOW SUBSURFACE GEOLOGY				
	5.2	GROUNDWATER OCCURRENCE				
	5.3	GROUNDWATER FLOW DIRECTION				
	5.4	VERTICAL MOVEMENT	9			
6.0	ANA	LYTICAL RESULTS				
	6.1	SOIL ANALYTICAL RESULTS	9			
	6.2	GROUNDWATER ANALYTICAL RESULTS	10			
7.0	CONCLUSIONS AND RECOMMENDATIONS					
	7.1	CONCLUSIONS				
	7.2	RECOMMENDATIONS	11			
8.0	LIM	ITATIONS	11			

TABLES

Table 1:

Historical Soil Analytical Results (UST Closure Report)

Table 2:

Soil Analytical Results

Table 3:

Water Level Data

Table 4:

Groundwater Analytical Results

Table 5:

Adjacent Property Owners and Well Survey Information (500-foot Radius)

Table 6:

Adjacent Property Owners (1,500-foot Radius)

FIGURES

Figure 1:

Site Vicinity Map

Figure 2:

Site Map

Figure 3:

Adjacent Property Map (1,500-foot Radius)

APPENDICES

Appendix A: Monitoring Well Construction Records

Appendix B: Boring Logs

Appendix C: Soil Sampling Laboratory Report

Appendix D: Groundwater Sampling Laboratory Report

PHASE I LIMITED SITE ASSESSMENT SCOTCHMAN #38 6261 RAEFORD ROAD FAYETTEVILLE, NORTH CAROLINA

On behalf of Worsley Companies, Inc. (WCI), Delta Environmental Consultants, Inc. (Delta) has prepared the following Limited Site Assessment (LSA) Report on assessment activities performed at the Scotchman Store #38 in Fayetteville, North Carolina. This report has been prepared pursuant to Title 15A of the North Carolina Administrative Code (NCAC), Chapter 2, Subchapter 2L, Section .0115 and in accordance with the *Guidelines for the Assessment and Corrective Action*, dated April 2001.

1.0 SITE HISTORY, SOURCE CHARACTERIZATION, AND TANK OWNERSHIP

1.1 Site History

The subject facility, Scotchman #38, is located at 6261 Raeford Road, Fayetteville, Cumberland County, North Carolina (Figures 1 and 2). The property, facility, and former underground storage tanks (USTs) relating to this LSA Report were previously owned and operated by WCI. The site was recently sold to Bill and Maria Pappas who are planning to operate a restaurant on the property.

On October 23 and 24, 2002, one-4,000 gallon kerosene and three-6,000 gallon gasoline USTs were removed from the subject facility. Soil samples were collected by Delta during tank removal activities. The soil samples were analyzed by EPA Methods 5030 and 3550 for gasoline and diesel range total petroleum hydrocarbons (TPH), respectively. Analyses of the soil samples confirmed the presence of petroleum hydrocarbon contamination in excess of North Carolina action levels. Historical analytical data for soil samples collected during the UST closure is presented in **Table 1**.

A UST Closure Report was submitted by Delta to the North Carolina Department of Environment and Natural Resources (DENR), Division of Waste Management on November 18, 2002. Based on the findings of the report, a Notice of Regulatory Requirements (NORR) was issued to WCI (responsible party) on November 22, 2002. The notice advised WCI of compliance requirements regarding a suspected release from the petroleum UST system. Pursuant to the NORR, a Limited Site Assessment was performed by Delta during the months of December 2002 and January and February 2003.

1.2 Source Characterization

Soil samples collected during UST removal activities confirmed a release from the UST system at the subject facility. The following table summarizes specific data on the former USTs:

UNDERGROUND STORAGE TANK DATA SCOTCHMAN #38 6261 RAEFORD ROAD FAYETTEVILLE, N.C.

Tank#	Installation Date*	Size in Gallons	Tank Dimensions (Diameter x Length)	Last Contents	Date Closed
UST-1	04/01/1961	6,000	6' x 30'	Gasoline	10/24/2002
UST-2	04/01/1961	6,000	6' x 30'	Gasoline	10/23/2002
UST-3	04/01/1961	6,000	6' x 30'	Gasoline	10/23/2002
UST-4	03/26/1985	4,000	6' x 24'	Kerosene	10/23/2002
UST-5	04/01/1961	550	Unknown	Waste Oil	03/01/1984

^{*-} Based on data obtained from the NCDENR registered tanks database.

1.3 Underground Storage Tank Ownership

Worsley Companies, Inc.
Post Office Box 3227
10 S. Cardinal Drive
Wilmington, North Carolina 28406
(910) 395-5300

2.0 METHODS OF LIMITED SITE ASSESSMENT ACTIVITIES

The activities performed to collect data for this LSA Report included researching site-specific, local and regional data, installing monitoring wells, performing soil sampling, performing groundwater sampling, and submitting soil and groundwater samples for analytical testing. The following sections discuss specific methodologies used in conducting these limited site assessment activities.

2.1 Review of Site-Specific, Local, and Regional Data

A review of available site-specific, local and regional data was performed to include:

- A well survey within a 1,500-foot radius of the subject facility, including a records inquiry, a letter survey, and a visual survey for water meters and pump houses.
- Identification of wellhead protection areas.

^{**} See Figure 2 for UST locations (The location of UST-5 is unknown and not shown on Figure 2).

- □ Researching geology and hydrogeology of the region, including topography, soil types, and surface water drainage patterns.
- ☐ Identification of surface waters within a 1,500-foot radius of the subject facility.
- Land use observations (site reconnaissance) and zoning classifications.
- A visual survey for subsurface structures and potential impacts from the source area.
- □ Gathering information on adjacent property owners and occupants.

2.2 Monitoring Well Installations

On January 9, 2003, Delta personnel attempted to install two shallow Type II monitoring wells in the areas of highest known soil contamination adjacent to the easternmost gasoline dispenser (near UST closure soil sample D-2) and along the northeastern edge of Tank Basin #2. However, during the well installations, it was found that depth to water onsite was deeper than anticipated, and due to lack of well construction materials, the wells could not be completed on January 9, 2003. On February 5, 2003, Delta personal returned to the site and installed two Type II monitoring wells MW-1 and MW-2 in the same locations as previously described. The monitoring well locations are presented in **Figure 2.** The well construction records are presented in **Appendix A.**

2.3 Soil Sampling

Borehole logging was performed during the February 5, 2003 drilling for installation of the monitoring wells. The boring logs are presented in **Appendix B**. Soil sampling was performed during the January 9, 2003 initial drilling activities for monitoring wells MW-1 and MW-2. A total of seven soil samples were collected according to NCDENR guidelines from the monitoring well borehole associated with MW-1 at 2.5-3.0 feet, 8.0-8.5 feet, 13.0-13.5 feet, 17.0-17.5 feet, 25.0-25.5 feet, 35.0-35.5 feet and 43.5-44.0 feet intervals, until the water table was encountered at approximately 46.0 feet below ground surface (bgs). A total of five soil samples were collected according to NCDENR guidelines from the monitoring well borehole associated with MW-2 at 11.5-12.0 feet, 14.5-15.0 feet, 21.0-21.5 feet, 27.0-27.5 feet, and 38.0-38.5 feet intervals, until the water table was encountered at 40.0 feet. The soil samples collected from MW-1 and MW-2 were submitted for laboratory analyses by EPA Method 8260 (volatile organic compounds) and Massachusetts Department of Environmental Protection (MADEP) Methods for volatile petroleum hydrocarbons (VPH).

It is important to note that soil samples were not collected at the MW-2 borehole at less than 11.0 feet due to its close proximity to the backfilled UST Tank Pit #2; any soils collected at less than 11.0 feet would contain clean backfill soil and thus not be representative of onsite soils.

For the sample times and dates, please refer to the chain-of-custody presented in **Appendix C**. The soil sample analytical results are discussed in section 6.1 and are summarized in **Table 2**.

2.4 Groundwater Sampling

On February 10, 2003, Delta collected groundwater samples from monitoring wells MW-1 and MW-2. Before sample collection, depth to water measurements were recorded. Using the depth to groundwater measurements, purge volumes were calculated for monitoring wells MW-1 and MW-2, and a minimum of three well volumes was purged from each monitoring well.

Depth to groundwater measurements are summarized in **Table 3**. Sampling date, time and analytical methods are included on the chain-of-custody in **Appendix D**. Analytical results for the groundwater samples are presented in section 6.2 and are summarized in **Table 4**.

3.0 LIMITED SITE ASSESSMENT RISK CLASSIFICATION AND LAND USE

Part 1 - Groundwater/Surface water/Vapor Impacts

High Risk:

1. Has the discharge or release contaminated any water supply well including any used for non-drinking purposes? NO

Based on data gathered to date, the discharge or release is not known to have contaminated water supply wells, including those used for non-drinking purposes.

2. Is a water supply well used for drinking water located within 1,000 feet of the source area of the discharge or release? NO

Private water supply wells were not identified within 1,000 feet of the source area.

3. Is a water supply well used for any purpose (e.g. irrigation, washing cars, industrial cooling water, filling swimming pools) located within 250 feet of the source area of the release or discharge? NO

No water supply wells were identified within 250 feet of the source area.

4. Does groundwater within 500 feet of the source area of the discharge or release have the potential for future use in that there is no other source of water supply other than the groundwater? YES

Although water supply is provided by both local private and municipal systems, the source of the private system is groundwater. Currently the supply wells for this system are located outside of the 1,500-feet radius from the site; however, future wells could potentially be installed closer to the site.

5. Do vapors from the discharge or release pose a threat of explosion because of accumulation of the vapors in a confined space or pose any other serious threat to public health, public safety, or the environment? NO

At the time of this assessment, there was no readily apparent evidence of impacts from the source area relating to the accumulation of vapors in confined spaces.

6. Are there any other factors that would cause the discharge or release to pose an imminent danger to public health, public safety, or the environment? NO

No factors have been identified that appear to pose an imminent danger to public health, public safety, or the environment.

Intermediate Risk:

7. Is a surface water body located within 500 feet of the source area of the discharge or release? NO

If yes, does the maximum groundwater contaminant concentration exceed the surface water quality standards and criteria found in 15A NCAC 2B .0200 by a factor of 10? NO

8. Is the source area of the discharge or release located within a designated wellhead protection area as defined in 42 USC 300h-7(e)? NO

The source area is not located within a designated wellhead protection area as defined by 42 USC 300h-7(e).

9. Is the discharge or release located in the Coastal Plain Physiographic Region as designated on a map entitled "Geology of North Carolina" published by the Department in 1985? **YES**

If yes, is the source area of the discharge or release located in an area in which there is recharge to an unconfined or semi-confined aquifer that is being used or may be used as a source of drinking water?

Within 1,500 feet of the site, the surficial aquifer lies within 50 feet of ground surface, yielding sufficient water supply for domestic use. Groundwater is also drawn from lower aquifers in certain areas. Although the suspected source area is located where recharge to the surficial aquifer has the potential to occur, water from the surficial aquifer in this area is not likely to be used for potable water supplies.

10. Do the levels of groundwater contamination for any contaminant exceed the gross contamination levels established by the Department? **NO**

Part II - Land Use

Property Containing Source Area of Discharge or Release:

The questions below pertain to the property containing the source area of the release.

1. Does the property contain one or more primary or secondary (permanent or temporary) residences? **NO**

The property does not contain primary or secondary residences.

2. Does the property contain a school, daycare center, hospital, playground, park, recreation area, church, nursing home, or other place of public assembly? NO

The property does not contain places of public assembly. At this time the property contains an inactive convenience market and retail fuel outlet.

3. Does the property contain a commercial (e.g. retail, warehouse, office/business space, etc.) or industrial (e.g., manufacturing, utilities, industrial research and development, chemical/petroleum bulk storage, etc.) enterprise, and inactive commercial or industrial enterprise, or is the land undeveloped? YES

The property contains an inactive convenience market and retail fuel outlet.

- 4. Do children visit the property? **NO**
- 5. Is access to the property reliably restricted consistent with its use (e.g., by fences, security personnel or both)? **NO**

The property is not restricted with fence or security personnel.

6. Do pavement, building, or other structures cap the contaminated soil? NO

The facility is partially covered with asphalt, concrete, gravel and a building. In the immediate vicinity of the former kerosene and gasoline USTs and dispensers, the surface is predominantly clean backfilled soil.

If yes, what mechanisms are in place or can be put into place to ensure that the contaminated soil will remain capped in the foreseeable future? NA

7. What is the zoning status of the property?

According to the City of Fayetteville Planning Office, the facility is zoned local business.

8. Is the use of the property likely to change in the next 20 years? YES

At this time, the facility is an inactive convenience store and retail fuel outlet. The site was recently sold to Bill and Maria Pappas who are planning to operate a restaurant on the property in the near future.

Property Surrounding Source Area of Discharge or Release:

The questions below pertain to the area within 1,500 feet of the source area of the discharge or release (excludes property containing source area of the release):

- 9. What is the distance from the source area of the release to the nearest primary or secondary residence (permanent or temporary)?
 - The nearest primary residence is located approximately 150 feet from the source area.
- 10. What is the distance from the source area of the release to the nearest school, daycare center, hospital, playground, park, recreation area, church, nursing home, or other place of public assembly?

Places of public assembly are outlined under Section 4.7, Land Use.

11. What is the zoning status of properties in the surrounding area?

Based on information obtained from the City of Fayetteville Planning Department, the most of the commercial properties located in the vicinity of the site are zoned local business (C1), professional (P2), or shopping center district (C1P) and office/institutional (O and I), and the residential properties are zoned residential, primarily single family (R-10).

12. Briefly characterize the use and activities of the land in the surrounding area.

Land use in the immediate surrounding area predominantly consists commercial and residential properties.

4.0 RECEPTOR PATHWAY INFORMATION

As defined by NCDENR, a receptor is "any human, plant or animal that is or has the potential to be adversely affected by the release or migration of contaminants." With respect to the subject facility, the following sections present information regarding potential receptor pathways for the migration of contaminants and pathway relationships to the facility.

4.1 Water Supply Wells

In an effort to gather as complete and accurate data as possible, Delta mailed water supply well surveys to the property owners within a 500-foot radius of the subject facility. Property ownership was based on information obtained from the Cumberland County Tax and Mapping Offices. In addition, a windshield survey was performed within a 1,500-foot radius to identify water supply wells and public water usage.

The mail survey resulted in a 59 percent return on responses from the property owners. Based on the responses received, a water supply well location map has been prepared and is presented as **Figure 3.** Information collected during the mail-survey and windshield survey process revealed no private or municipal water supply wells were identified within a 1,500-foot radius of the site. The names and addresses of property owners, having properties located within 500 feet of the source area, along with the responses to the well supply survey have been tabulated and are presented in **Table 5.**

4.2 Public Water Supplies

Brookwood Water Corporation, Inc. (BWCI) and the City of Fayetteville provide public water to the property owners within a 1,500-foot radius of the site, however most of the property owners utilize BWCI. BWCI obtains its water supply from groundwater sources while the City of Fayetteville use surficial sources, specifically Glenville Lake and the Cape Fear River. According to Ms. Lynne Johnson, Area Manager for the BWCI, there are no BWCI operated water supply wells located within a 1,500-foot radius of the site. The water collected from BWCI's supply wells is tested, chlorinated and then redistributed to the area businesses and residences.

According to Ms. Amy Ratliff, Engineer II for the City of Fayetteville Public Works Commission (PWC), public water from the PWC is offered on a limited basis in the subject area at this time.

The surficial water collected from Glenville Lake is treated at the Glenville Lake Water Treatment Plant and the surficial water collected from the Cape Fear River is treated at the Hoffer Water Treatment Plant. After treatment, the water is redistributed to customers.

4.3 Surface Water Bodies

No surface water bodies were identified within a 1,500-foot radius of the site

4.4 Wellhead Protection Areas

At the time of this assessment, a designated wellhead protection area, as defined in 42 USC 300h-7(e), is not reported to exist within 1,500 feet of the source area.

4.5 Deep Aquifers in the Coastal Plain Province

The subject site is located within the Sand Hills subdivision of the Atlantic Coastal Plain Physiographic Province. The surficial aquifer is composed of grayish-brown coarse sand and gravel containing silt and kaolinitic material. Underlying the surficial aquifer is the Black Creek confining unit that is composed of clay, silty clay, and sand clay. The Black Creek confining unit is approximately 6 feet thick in this area of Cumberland County. Underlying the Black Creek confining unit is the Black Creek aquifer. The Black Creek aquifer in composed of thinly laminated gray to black clay interlayered with gray to tan sands. The upper Cape Fear confining unit underlies the Black Creek aquifer and is approximately 36 feet thick. The Upper Cape Fear confining unit in Cumberland County overlies the Upper Caper Fear aquifer. The Upper Cape Fear aquifer is composed of alternating beds of sand and clay that are approximately 88 feet thick.

4.6 Subsurface Structures

There is an onsite underground storm drain system, and underground water and telephone lines that run parallel to Raeford Road. Notwithstanding, there was no readily apparent evidence of potential impacts from the source area relating to the accumulation of vapors in confined spaces.

4.7 Land Use

Within a 1,500-foot radius of the subject facility, most of the land area is commercial and residential. Within the 1,500-foot radius, the distance to the places of public assembly include (with nearest distance in parentheses) are:

- -A primary residence (150 feet)
- -Brentwood Elementary School (1,450 feet South)
- -Arran Lake Baptist Church (1,475 feet South)

4.8 Adjacent Property Owners and Occupants

The names and addresses of property owners, having properties located within 1,500 feet of the source area, have been tabulated and are presented in **Table 6**. Additionally, a cross-reference map depicting the locations of adjacent properties is presented in **Figure 3**.

5.0 SITE GEOLOGY AND HYDROGEOLOGY

5.1 Description of Shallow Subsurface Geology

The following table describes the soils encountered during the installation of monitor well MW-1:

Depth Below Ground Surface (ft)	Soil Description & Classification (USCS)
0.0-2.0	Concrete/Orange Clay Sand Fill (SC)
2.0-10.0	Brown Clayey Sand. (SC)
10.0-18.0	Orange Clayey Sand. Moist (SC).
18.0-35.0	Orange Sand, Medium Grain, Well Sorted. Dry (SW).
35.0-45.0	Orange Clayey Sand. Moist (SC).
45.0-55.0	Orange Sand, Medium Grain, Well Sorted. Moist (SC).

The boring logs are presented in Appendix B.

5.2 Groundwater Occurrence

On February 10, 2003, the water table was encountered at approximately 44.0 feet bgs during well sampling activities.

5.3 Groundwater Flow Direction

The Fayetteville Quadrangle (7.5 minute series topographic maps, U.S. Geological Survey-USGS, 1979) indicates a regional topography sloping eastward. Typically, the surficial groundwater flow direction is a subdued reflection of the topography; therefore, the regional groundwater flow would be expected to move generally eastward. Specific site information on groundwater flow could not be determined since only two monitoring wells were installed onsite.

5.4 Vertical Movement

Due to the fact that a vertical delineation well was not installed onsite, the potential for downward flow or vertical movement was not determined.

6.0 ANALYTICAL RESULTS

All soil and groundwater samples were submitted to Paradigm Analytical Laboratories, Inc. (Paradigm) of Wilmington, North Carolina. The following sections discuss the analytical data provided in the laboratory reports.

6.1 Soil Analytical Results

A total of twelve soil samples were collected (MW-1 (2.5-3.0'), MW-1 (8.0-8.5'), MW-1 (13.0-13.5'), MW-1 (17.0-17.5'), MW-1 (25.0-25.5'), MW-1 (35.0-35.5'), MW-1 (43.5-44.0'), MW-2 (11.5-12.0'), MW-2 (14.5-15.0'), MW-2 (21.0-21.5'), MW-2 (27.0-27.5'), and MW-2 (38.0-38.5')) and submitted for laboratory analyses during the Limited Site Assessment activities on January 9, 2003. The samples were obtained from the monitoring well boreholes for monitoring wells MW-1 and MW-2 during the initial drilling attempt. Laboratory results for soil samples MW-1 (2.5-3.0')

and MW-1 (8.0-8.5') reveal the presence of benzene at levels in excess of its respective soil-to-groundwater Maximum Soil Contaminant Concentration (MSCC). Analytical results indicate that the concentrations for the remaining target compounds are either below MSCCs or below the laboratory method detection limits.

Information on the sample collection protocol is presented in Section 2.2. Soil analytical results are presented in **Table 2**. The soil sample locations correspond to the monitoring well location number, as presented in **Figure 2**. The laboratory analytical report and chain-of-custody are presented in **Appendix C**.

6.2 Groundwater Analytical Results

Two groundwater samples (MW-1 and MW-2) were collected during the Phase I Limited Site Assessment activities. Information regarding the monitoring well installations and groundwater sampling protocol are provided in Sections 2.3 and 2.4, respectively.

During the Phase I LSA, the groundwater samples from MW-1 and MW-2 were submitted to the project laboratory for analyses by EPA Method 601/602 with xylenes, EPA Method 504.1 for ethylene dibromide, EPA Method 3030C for lead and MADEP Method for VPH.

The groundwater analytical results indicate that lead is the only target compound detected above its respective 2L groundwater standard in monitoring wells MW-1 and MW-2. However, the lead concentrations do not exceed ten times its respective 2L groundwater standard. Concentrations for the remaining target compounds are either below their respective 2L groundwater standards or below the laboratory method detection limits.

The analytical summary for groundwater samples is included in **Table 4** while the laboratory analytical report and chain-of-custody are presented in **Appendix D**.

7.0 CONCLUSIONS AND RECOMMENDATIONS

7.1 Conclusions

Based on data collected during the LSA activities, characterization of the source can be described as follows:

- The nearest primary residence exists approximately 150 feet from the source area. Land use observations indicate predominantly commercial and residential properties in proximity to the subject facility. According to the City of Fayetteville Planning Office, the land is zoned local business, professional, shopping center district, office/institutional, and single family residential.
- Businesses and residences are supplied by private or municipal water provided by the Brookwood Water Corporation Inc. or the City of Fayetteville. No private or municipal water supply wells were identified within 1,500 feet of the subject facility.
- No surface water bodies were identified within 1,500 feet of the site.

- There are no other known receptors which are or could be impacted by the release.
- Benzene was detected in excess of its respective soil-to-groundwater MSCC in the soil samples collected from monitoring well MW-1.
- Lead was detected in excess of its respective 2L groundwater standard, but less than 10 times the groundwater standard, in groundwater samples collected from monitoring wells MW-1 and MW-2.

7.2 Recommendations

Based on information obtained during this LSA, it appears the site should be assigned a land use classification of Residential and a priority risk classification of "Low Risk". Accordingly, and in order to expedite a case closure for the site, Delta herein recommends further soil assessment in order to prepare and submit a Soil Assessment Report (SAR) to the NCDENR.

8.0 <u>LIMITATIONS</u>

The recommendations contained in this report represent our professional opinions. These opinions were arrived at in accordance with currently accepted hydrogeologic and engineering practices at this time and location. Other than this, no warranty is implied or intended.

This report was prepared by:

DELTA ENVIRONMENTAL CONSULTANTS, INC.

Monika Satterwhite Staff Scientist

This report was reviewed by:

Stephen R. Libbey, L.G.

Project Manager

TABLE 1 SOIL ANALYTICAL RESULTS UST CLOSURE

SCOTCHMAN #38 FAYETTEVILLE, NORTH CAROLINA DELTA PROJECT NO. X0NC-057

			TPH-GRO	TPH-DRO
Sample ID	Sample Date	Sample Depth	(EPA 5030)	(EPA 3550)
		(ft, bgs)	(mg/kg)	(mg/kg)
D-1	10/23/2002	1.5	1,800	3,010
D-2	10/23/2002	1.5	4,000	4,220
PL-1	10/23/2002	2	<6.7	26
SW-1	10/23/2002	4	<6.6	<6.8
SW-2	10/23/2002	4	<6.9	<7.2
SW-3	10/23/2002	4	<7.1	<7.4
SW-4	10/23/2002	4	<6.6	<6.5
SW-5	10/23/2002	4	<6.3	<6.2
SW-6	10/24/2002	4	<6.9	<7.2
SW-7	10/24/2002	4	<6.5	<6.3
SW-8	10/24/2002	3.5	<6.4	7.0
SW-9	10/24/2002	3.5	<6.6	<6.9
SW-10	10/24/2002	3.5	<6.5	<6.7
SW-11	10/24/2002	4	51	567
SW-12	10/24/2002	4	10	51
SW-13	10/24/2002	3.5	<6.7	<6.9
SW-14	10/24/2002	3.5	<6.7	<7.0
SW-15	10/24/2002	4	<6.7	<7.0
B-1	10/23/2002	9	<6.6	<6.6
B-2	10/23/2002	9	<6.7	<7.3
B-3	10/23/2002	9	<6.7	<6.8
B-4	10/24/2002	7	<7.0	<7.6
B-5	10/24/2002	7	<7.0	<6.5
B-6	10/24/2002	7	<7.0	<7.1
B-7	10/24/2002	7	<6.9	<7.0
B-8	10/24/2002	7	700	2,380
B-9	10/24/2002	7	1,900	1,620
B-10	10/24/2002	7	210	840
B-11	10/24/2002	7	850	1,000
B-12	10/24/2002	7	1,200	1,990
	NC Action Leve	ls	10	10

Notes:

- 1) ft. bgs. denotes feet below ground surface
- 2) mg/kg denotes milligrams per kilogram
- 3) All results in BOLD exceed Action Levels
- 4) TPH-GRO denotes Total Petroleum Hydrocarbons-Gasoline Range Organic
- 5) TPH-DRO denotes Total Petroleum Hydrocarbons-Diesel Range Organics

TABLE 2
SOIL ANALYTICAL RESULTS Scotchman #3

.: •

Fayetteville, North Carolina Delta Project No. X0NC-057

Satuptle ID	MW-1 (2.5-3.0')	MW-1 (8.0-8.5')	MW-1 (13.0-13.5)	MW-1 (17.0-17.5')	MW-1 (25.0-25.5')	MW-1 (35.0-35.5')	
Sample Bate	1/9/2003	1/9/2003	1/9/2003	1/9/2003	1/9/2003	1/9/2003	
Sample Depth (feet)	2.5-3.0	8.0-8.5	13.0-13.5	17.0-17.5	25.0-25.5	35.0-35.5	
PED (ppm)	NA	NA	NA	NA	NA	NA	
	FPA Methods 8266	EPA Methods 8250	EP & Methods 8260	EPA Methods 8266	EPA Methods \$250	EPA Methods 8260	
Analyses	pue FRAN AMUNIN	pres dauvin	and base	area constraint	and and	and	
		The state of the s	The second secon	WISHING ALTH	NAME AND	WADERAFE	Soil to Water MSCC
	Companie	Compound	Compound	Compound	Compound	Compound	#\$/£2
Larget Compounds	Concentrations ug/Kg	Concentrations ug.Kg	Concentrations ug/RR	Concentrations ug Kg	Concentrations ug.Kg	Concentrations useRp	
BENZENE	20	8'5>	<5.5	<5.2	<5.6	9;€	5.6
TOLUENE	12	<5.8	<5.5	<5.2	5.6	<5.6	7.000
BTHYLBENZENE	16	<5.8	<5.5	<5.2	<5.6	<5.6	240
XYLENES	52.5	<17.8	<17.5	<15.2	<16.6	<16.6	5,000
1,2,3-TRICHLOROPROPANE	24	<5.8	<5.5	<5.2	9.5>	9.5>	NG
1,3,5-TRIMETHYLBENZENE	5.7	<5.8	<5.5	<5.2	9.5>	<5.6	7,000
1,2,4-TRIMETHYLBENZENB	15	<5.8	<5.5	<5.2	65.6	<5.6	8,000
DIISOPROPYL ETHER (DIPB)	<i>1.</i> ≎	<5.8	<5.5	<5.2	>5.6	<5.6	370
1.2-DIBROMETHANE (EDB)	<i>C</i> 5.7	<5.8	<5.5	<5.2	9:5>	9.€>	0.00197
METHYL-TERT-BUTYL ETHER (MTBE)	16	<5.8	<5.5	<5.2	9.5>	9.5⊳	920
NAPHTHALENB	5.7	<5.8	<5.5	<5.2	9,€	9.5>	580
C5-C8 ALIPHATICS	<10	<10	<10	<10	<10	<10	72,000
C9-C12 ALIPHATICS	<10	<10	<10	<10	<10	<10	3,255,000
C9-C10 AROMATICS	<10	<10	<10	<10	<10	<10	34,000

Notes: PID -Photo-Ionization Detector PPM - Parts Per Million

ng/Kg- Minograms per Kilogram (or approximatly parts per billion).

Bold Numbers indicate values exceeding the soil-to-groundwater meximum contaminant conventrations

NG- No value given

No other compounds were detected above quantification limits.

SOIL ANALYTICAL RESULTS TABLE 2

Fayetteville, North Carolina Delta Project No. X0NC-057 Scotchman #3

Sample ID	MW-1 (43.5-44.0°)	WW-2 (11.5-12.0)	MW-2 (14.5-15.0')	MW-2 (21.0-21.5')	MW-2 (27.0-27.5')	MW-2 (38.0-38.5')	
Sampte Date	1/9/2003	1/9/2003	1/9/2003	1/9/2003	1/9/2003	1/9/2003	
Sample Depth (feet)	43.5-44.0	11.5-12.0	14.5-15.0	21.0-21.5	27.0-27.5	38.0-38.5	
PED (ppm)	NA	NA.	WA	NA	NA	NA	
	EPA Methods \$260	FPA Methods \$266	BPA Methods 8260	EPA Methods \$266	EPA Methods 8260	EPA Methods \$260	
Anabses	AADEF VPH	and MADEP-VPH	and MADEP VPH	and MADEP VPH	and MADRP-VPH	and Mathre-VPH	College Miles A Corr
	Companie	Compound	Compannd	Companie	Compound	Compound	46/62
Earget Compounds	Consentrations ugikg	Concentrations ugifig	Concentrations ug Kg	Concentrations ug/kg	Concentrations ug. Kg	Concentrations ug.Kg	9
BENZENE	<5.5	L'\$>	<5.3	<5.6	<5.7	<5.5	5.6
TOLUENE	<5.5	<5.7	£.\$>	<5.6	<5.7	<5.5	7,000
ETHYLBENZENE	<5.5	<5.7	<5.3	<5.6	<5.7	<5.5>	240
XYLENES	<16.5	<16.7	<16.3	<16.6	<16.7	<16.5	5,000
1,2,3-TRICHLOROPROPANE	<5.5	€.7	<5.3	<5.6	<5.7	\$. \$	NG
1,3,5-TRIMETHYLBENZENE	<5.5	€.7	<5.3	<5.6	<5.7	<5.5	7,000
1,2,4-TRIMETHYLBENZENE	<5.5	<5.7	<5.3	<5.6	<i>S</i> -5.7	<5.5	8,000
DIISOPROPYL ETHER (DIPE)	<5.5	<5.7	<5.3	<5.6	<5.7	<5.5	370
1.2-DIBROMETHANE (EDB)	<5.5	5.7	<5.3	<5.6	<5.7	<5.5	0.00197
METHYL-TERT-BUTYL ETHER (MTBE)	<5.5	5.7	<5.3	<5.6	<5.7	\$5.5	920
NAPHTHALENE	<5.5	<i>5.7</i>	<5.3	<5.6	<5.7	<5.5	580
C5-C8 ALIPHATICS	<10	<10	<10	<10	<10	<10	72,000
C9-C12 ALIPHATICS	<10	<10	<10	<10	<10	<10	3,255,000
C9-C10 AROMATICS	<10	<10	<10	<10	<10	<10	34,000

Notes: PID .Photo-Ionization Detector PPM - Parts Per Million

ug/Kg-Mitergrams per Kilogram (or approximally parts per billion)
Bold Numbers indicate values exceeding the soil-to-groundwater maximum contaminant concentrations
NG-No value given
No other compounds were detected above quantification limits.

TABLE 3
WATER LEVEL DATA

Scotchman #38 Fayetteville, North Carolina Delta Project No. X0NC-057

44.71	(11)
2/10/2003	
NA	
35-55	
MW-1	

Notes:

ft bgs-feet below ground surface.

Depth to water is measured from top of well casing TOC.

NA - Not Applicable

TABLE 4
GROUNDWATER ANALYTICAL RESULTS
SCOTCHMAN #38
FAYETTEVILLE, NORTH CAROLINA
DELTA PROJECT NO. X0NC-057

f

i L

Sample 1D	MW-I	MW-2	
Sample Date	2/10/2003	2/10/2003	
	EPA Methods 601/602,	EPA Methods 601/602,	
Analyses	504.1, 3030C, & MADEP-VPH.	504.1, 3030C, & MADEP-VPH.	2L Groundwater
			Quality
Tarver Community	Compound	Compound	Standards
	Concentrations (ug/L)	Concentrations (ug/L)	
Benzene	<1	<1	
Toluene	<1	<1	1,000
Ethylbenzene	<1	<1	29
Xylenes	4>	<4	530
Methyl-tert-btyl-ether	3.6	3.7	200
Diisopropyl ether	<1	7	20
Ethylene Dibromide	<0.02	<0.02	0.0004
Lead	44.0	24.1	2
C5-C8 Aliphatics	<100	<100	420
C9-C12 Aliphatics	<100	<100	4,200
C9-C10 Aromatics	<100	<100	210

Notes:

1) Bold Numbers indicate values exceeding 2L groundwater standards.

2) ug/L denotes micrograms per liter (or approximatly parts per billion).

TABLE 5
ADJACENT PROPERTY OWNERS AND WELL SURVEY INFORMATION (500-FOOT RADIUS) (LIMITED SITE ASSESSMENT)

		· · · · · · · · · · · · · · · · · · ·					
N N	OWNER NAME	OWNER AUDRESS	CILY	4 417	USING WALER YIN	TUBLIC WALER VIN SUPER WILL YOU	Well Usage
0407-40-0340	0407-40-0340 Peeples, Johnie Brooks	PO Box 41903	Fayetteville, NC	28309	Ā	Z	NA
0407-40-0572 ZP #15 LLC	ZP #15 LLC	PO Box 2628	Wilmington, NC	28402	Y	Z	NA
0407-40-0739	0407-40-0739 Time Warner Entertainment	PO Box 6659	Englewood, CO	80155	NR	NR.	NA
0407-40-1480	0407-40-1480 Sampson, Craig	910 Bingham Dr	Fayetteville, NC	28304	Υ	Z	NA
0407-40-2143	0407-40-2143 Chabot, Louise W	1002 Bingham Dr	Fayetteville, NC	28304	Y	Z	NA
0407-40-2209	0407-40-2209 Dallas, Fred Pauldee and Wife	916 Bingham Dr	Fayetteville, NC	28304	Y	Z	NA
0407-40-2953	0407-40-2953 Clodfelter, Dwane D	2320 Willoughby Dr	Fayetteville, NC	28301	NR	N.	NA
0407-40-4188	0407-40-4188 Stewart, John and Edna L.	1003 Bingham Dr	Fayetteville, NC	28304	Y	Z	NA
0407-40-4432	0407-40-4432 Pappas, Maria G	304 Owen Dr	Fayetteville, NC	28304	Y	Z	NA
0407-40-4614	0407-40-4614 Worsley Companies, Inc.	PO Box 3227	Wilmington, NC	27712	NR	R	NA
0407-40-5462	0407-40-5462 Anderson, Roger M and Wife	1005 Arberdale Dr	Fayetteville, NC	28304	Ĭ.	Z	NA
0407-40-6232	0407-40-6232 McKee, John Kenneth and Wife	1002 Arberdale Dr	Fayetteville, NC	28304	¥	Z	NA
0407-40-6510	0407-40-6510 Johnson, Mary A	6206 E Darrow Dr	Fayetteville, NC	28304	NR	NR	NA
0407-40-6596	0407-40-6596 Holthe, Ingelore	6204 Darrow Dr	Fayetteville, NC	28304	Å	Z	NA
0407-40-6732	0407-40-6732 Downing, Tildon W and Robert E	PO Box 53387	Fayetteville, NC	28303	Y	Z	NA
0407-40-7796	0407-40-7796 Girdwood, Richard	3301 Jura Dr	Fayetteville, NC	28303	Y	Z	NA
0407-40-8312	0407-40-8312 Floyd, Steve	5416 Raeford Rd	Fayetteville, NC	28304	Y	Z	NA
0407-40-8651	0407-40-8651 Downing, Henry L and Wife	6202 E. Darrow Dr	Fayetteville, NC	28304	NR	NR	NA
0407-40-9328	0407-40-9328 Bascombe, David D	6203 Е Darrow Dr	Fayetteville, NC	28304	NR	NR	NA
0407-40-9544	0407-40-9544 McDaniel, WM E and Wife	6201 Darrow Dr	Fayetteville, NC	28304	NR	NR	NA
0407-41-0490 Gillis, M D	Gillis, M D	49444 River Run Road	Albermarle, NC	28001	NR	N.	NA
0407-41-5748	0407-41-5748 Tollison, Sarah Williams	3018 Lake Forest Dr	Greensboro, NC	27408	NA (Vacant Lot)	Z	NA

MA	OWNER NAME	OWNER ADDRESS		ZIP
0406-39-2665	STEWART, PETER B & WIFE	539 BRAGG BLVD	FAYETTEVILLE, NC	28301
0406-39-6149	THOMAS, RAYMOND CARROL	PO BOX 43036	FAYETTEVILLE, NC	28309
0406-39-9381	CLARK, JOHNNY DALE	PO BOX 918	UNADILLA, GA	31091
0406-39-9602	CARROLL RENTALS LLC	PO BOX 43036	FAYETTEVILLE, NC	28309
0406-49-0175	BELL, HAROLD STEPHEN & WIFE	5800 VALHALLA CT	FAYETTEVILLE, NC	28304
0406-49-0234	MARKET HOUSE HOLDINGS	PO BOX 53329	FAYETTEVILLE, NC	28305
0406-49-1435	MELANSON, LINDA W	1101 THORNWOOD PL	FAYETTEVILLE, NC	28304
0406-49-1725	THOMAS, ALEXANDER H	PO BOX 43036	FAYETTEVILLE, NC	28309
0406-49-1913	THOMAS, ALEXANDER H	PO BOX 43036	FAYETTEVILLE, NC	28309
0406-49-2176	JEFFERSON, LORETTA	1117 THORNWOOD PL	FAYETTEVILLE, NC	28304
0406-49-2254	BUNBURY, NAADIRA A & HUSBAND	1113 THORNWOOD PL	FAYETTEVILLE, NC	28304
0406-49-2332	STAPLES, JOHN & WIFE DONNA	1109 THORNWOOD PL	FAYETTEVILLE, NC	28304
0406-49-2433	PRUITT, FREDERICK D. JR & WIFE	1105 THORNWOOD PL	FAYETTEVILLE, NC	28304
0406-49-2984	DUCK, FORNEY R	1428 PAISLEY AVE	FAYETTEVILLE, NC	28304
0406-49-3484	WIGGINS, PAMELA J & CEDERIC	1030 BINGHAM	FAYETTEVILLE, NC	28304
0406-49-3644	SIMMONS, SHELVA J	1022 BINGHAM DR	FAYETTEVILLE, NC	28304
0406-49-3804	WEBBER, DORIS J	1014 BINGHAM DR	FAYETTEVILLE, NC	28304
0406-49-4145	EDWARDS, JOSEPH R. JR	1104 BINGHAM DR	FAYETTEVILLE, NC	28304
0406-49-4225	LOPER, JOHN M & JEWELL h.	5604 THORNWALL CT	FAYETTEVILLE, NC	28304
0406-49-4305		1034 BINGHAM DR	FAYETTEVILLE, NC	28304
0406-49-5683	ATHERTON, JOE F & LILIAN M	1029 BINGHAM DR	FAYETTEVILLE, NC	28304
0406-49-5759	GIBSON, LILO R	1017 BINGHAM DR	FAYETTEVILLE, NC	28304
0406-49-5839	DONOVAN, JOHN PATRICK	7513 MCFRENCH DR	FAYETTEVILLE, NC	28311
0406-49-5918	WRIGHT, BOBBY R. & MARTHA	1011 BINGHAM DR	FAYETTEVILLE, NC	28304
0406-49-6263	DAVIS, HUGH SMITH	1101 BINGHAM DR	FAYETTEVILLE, NC	28304
0406-49-6431	MEADOWS, CLAUDE M & WIFE	1033 BINGHAM DR	FAYETTEVILLE, NC	28304
0406-49-6992		1008 ARBERDALE DR	FAYETTEVILLE, NC	28304
0406-49-7275		6217 MCDOUGAL DR	FAYETTEVILLE, NC	28304
0406-49-7457	CASTEN, DEBORAH A & HUSBAND	6216 MCDOUGAL DR	FAYETTEVILLE, NC	28304
0406-49-7633	JUMALON, JAMES & WIFE	1015 ARBERDALE DR	FAYETTEVILLE, NC	28304
0406-49-7812		1010 ARBERDALE DR	FAYETTEVILLE, NC	28304
0406-49-8241	BRYANT, EDWEARD LEE & WIFE	6211 MCDOUGAL DR	FAYETTEVILLE, NC	28304
0406-49-8458		6214 MCDOUGALD DR	FAYETTEVILLE, NC	28304
0406-49-8666	HARRIS, CLEVESTER JR & WIFE	1013 ARBERDALE DR	FAYETTEVILLE, NC	28304
0406-49-8995	ROCKWELL, DAVID G	1009 ARBERDALE DR	FAYETTEVILLE, NC	28304
0406-49-9139	SWAN, MORRIS R	6317 KINCROSS AVE	FAYETTEVILLE, NC	28304


PIN	OWNERNAME	OWNER ADDRESS		_ ZIE
0406-49-9376	WILLIAMS, KAREN LYNN	6208 MCDOUGAL DR	FAYETTEVILLE, NC	28304
0406-49-9401	BOKKEAN, PETER B & WIFE	6212 MCDOUGAL DR	FAYETTEVILLE, NC	28304
0406-49-9801	JACKSON, JOHNNIE RAY & WIFE	1011 ARVERDALE DR	FAYETTEVILLE, NC	28304
0406-59-0356	MCKOY, ALVIS & WIFE	6204 MCDOUGAL DR	FAYETTEVILLE, NC	28304
0406-59-0421	DOSSER, EARL L	1102 THORNWOOD PL	FAYETTEVILLE, NC	28304
0406-59-0425	MILLER, KENNETH MELVIN JR	1088 REVERE ST	FAYETTEVILLE, NC	28304
0406-59-0522	DAVIS, DANIEL H	1084 REVERE ST	FAYETTEVILLE, NC	28304
0406-59-0528	DUNNING, KATHLEEN G.	1080 REVERE ST	FAYETTEVILLE, NC	28303
0406-59-0731	GARDNER, HELEN P LIFE ESTATE	1072 REVERE ST	FAYETTEVILLE, NC	28304
0406-59-0758	GARDNER, HELEN P LIFE ESTATE	1072 REVERE ST	FAYETTEVILLE, NC	28304
0406-59-0844	SCHANTZ, EDWARD C. JR. & WIFE	1670 GREENOCK AVE	FAYETTEVILLE, NC	28304
0406-59-0951	JONES, WANDA VICTORIA	1060 REVERE ST	FAYETTEVILLE, NC	28304
0406-59-0957	JONES, BRYAN JEFFREY & WIFE	00105 REVERE ST	FAYETTEVILLE, NC	28304
0406-59-1395	BAIN, TRACY L & WIFE	6114 MCDOUGAL DR	FAYETTEVILLE, NC	28303
0406-59-2364	SHERRILL, ROBERT S. *& WIFE EDNA	6110 MCDOUGAL DR	FAYETTEVILLE, NC	28304
0406-59-2434	ROYAL, SANDRA R	1087 REVERE ST	FAYETTEVILLE, NC	28304
0406-59-2541	HOLLYFIELD, ELIZABETH WILSON	1083 REVERE ST	FAYETTEVILLE, NC	28304
0406-59-2547	SCHANTZ, EDWARD C. JR & WIFE	1670 GREENOCK AVE	FAYETTEVILLE, NC	28304
0406-59-2654	FRANCIS, BILLY L	1075 REVERE ST	FAYETTEVILLE, NC	28304
0406-59-2750	HOFFMAN, TERENCE M. & PAUL	22 S PENDLETON	FREDERICK, MD	21702
0406-59-2757		1067 REVERE ST	FAYETTEVILLE, NC	28304
0406-59-2863	FISHER, DENLEY S	1063 REVERE ST	FAYETTEVILLE, NC	28304
0406-59-2960	DUNNING, KATHLEEN G.	1080 REVERE ST	FAYETTEVILLE, NC	28304
0406-59-2976	MORTON, DANIEL T & WIFE EVA L	1055 REVERE ST	FAYETTEVILLE, NC	28304
0406-59-3493	HAIRE, HUGH R. JR & LULA H	4427 WELLINGTON DR	FAYETTEVILLE, NC	28314
0406-59-3590	BOWER, GREGORY ALAN SR	1084 RULNICK ST	FAYETTEVILLE, NC	28304
0406-59-3596	ENTRUST ADMINISTRATION IRA	101 SIESTA TR	ROSCOMMON, MI	48653
0406-59-3724	FORD, LILLIE WALKER	1018 BINGHAM DR.	FAYETTEVILLE, NC	28304
0406-59-4602	HOFF, PAMELA S	1076 RULNICK ST	FAYETTEVILLE, NC	28303
0406-59-4608	GRANT, JOSHUA R & WIFE	1072 RULNICK ST	FAYETTEVILLE, NC	28304
0406-59-4811	SMITH, DELORES A	1066 RULNICK ST	FAYETTEVILLE, NC	28304
0406-59-4828		1062 RULNICK ST	FAYETTEVILLE, NC	28304
0406-59-4915	COUNCIL, LEE THOMAS & JEANETTE	3310 LAKE BEND DR	FAYETTEVILLE, NC	28311
0406-59-4924	SMITH, JOEL K	1058 RULNICK ST	FAYETTEVILLE, NC	28304
0406-59-6502	ATHERTON, JOE F & LILIAN M	1029 BINGHAM DR	FAYETTEVILLE, NC	28304
0406-59-6724	MANNING INVESTMENT GROUP, LLC	PO BOX 9746	FAYETTEVILLE, NC	28302


PIN	OWNERNAME	OWNER ADDRESS	CITY	
0406-59-6834	CASTEN, DEBORAH A & HUSBAND	1059 RULNICK AVE	FAYETTEVILLE, NC	28304
0407-10-9126	MCMILLAN SHULER OIL CO	PO BOX 590	FAYETTEVILLE, NC	28302
0407-21-9170	BREWER, ELAINE	PO BOX 40141	FAYETTEVILLE, NC	28309
0407-30-0505	ROGERS & BREECE, INC.	PO BOX 135	FAYETTEVILLE, NC	28302
0407-30-0724	POWELL, JOEL T. LIFE ESTATE	1813 SEABROOK RD	FAYETTEVILLE, NC	28301
0407-30-0911	HAWKINS, RUBY MCGREGORY	7304 HYANNIS DR	FAYETTEVILLE, NC	28304
0407-30-1290	STEWART, PETER B & WIFE	539 BRAGG BLVD	FAYETTEVILLE, NC	28301
0407-30-1954	OWENS, RAY	6322 BEAUCHAMP DR	HOPE MILLS, NC	28348
0407-30-2720	ROGERS & BREECE, INC.	500 RAMSEY ST	FAYETTEVILLE, NC	28301
0407-30-3904	OWENS, GERALD RAY	6322 BEAUCHAMP DR	HOPE MILLS, NC	28348
0407-30-4217	SPEARS DEVELOPMENT CORPORATION	6325 RAEFORD DR	FAYETTEVILLE, NC	28314
0407-30-5363	SPEARS DEVELOPMENT CORPORATION	PO BOX 349	FAYETTEVILLE, NC	28302
0407-30-5808	HENDRIX, DAVID A. & WIFE	130 BARCROFT CT	SOUTHERN PINES	28387
0407-30-7064	AGAPION, BILL & SOPHIA	625 ELM ST	GREENSBORO, NC	27401
0407-30-7776	PAGE, ARNOLD & WIFE	2117 CRYSTAL SPRINGS RD	FAYETTEVILLE, NC	28306
0407-30-7952	MENDELSOHN, GARYL LEE	102 LAMB ST	FAYETTEVILLE, NC	28305
0407-30-8432	AGAPION, BILL & SOPHIA	625 ELM ST	GREENSBORO, NC	27401
0407-31-1131	SNYDER, EDWARD, SCOTT & WIFE	6793 SEAFORD DR	FAYETTEVILLE, NC	28314
0407-31-1207	FRAZIER, JEANETTE D.	6337 GINGER CIRCLE	FAYETTEVILLE, NC	28314
0407-31-1444	MILES, JAMES	6405 FREDRICK ST	FAYETTEVILLE, NC	28314
0407-31-3027	TALLY, D.F. III& WIFE	4711 CRISS DR	FAYETTEVILLE, NC	28303
0407-31-3237	INGRAM, RONALD & WIFE PAMELA R.	1184 CENTRE PKY	LEXINGTON, KY	40517
0407-31-3345	ARES, MARIO & WIFE LOIS E.	5349 AMBERHILL CT	FAYETTEVILLE, NC	28311
0407-31-3442	WILLIAMS, LINWOOD M. & WIFE LOL	6340 GINGER CIR	FAYETTEVILLE, NC	28314
0407-31-3540	MCCORMICK, GEORGE R.	3600 STURBRIDGE DR	HOPE MILLS, NC	28348
0407-31-3558	MCCORMICK, GEORGE R.	3600 STURBRIDGE DR	HOPE MILLS, NC	28348
0407-31-3655	BOBBITT., MIKE E.	342 DEVANE ST	FAYETTEVILLE, NC	28305
0407-31-5207	YATES, JAMES L.	PO BOX 53336	FAYETTEVILLE, NC	28305
0407-31-6881	RUDD, JESSE B & WIFE	2804 LITTLE DR	FAYETTEVILLE, NC	28314
0407-31-7066	BASS, GLENN W & WIFE	509 CAPE FEAR AVE	FAYETTEVILLE, NC	28303
0407-31-7166	FIL.IPKOWSKI, REGINA M.	PO BOX 2021	FAYETTEVILLE, NC	28302
0407-31-7166	WEBB, MICHELLE L. & HUSBAND	2835 LITTLE DR	FAYETTEVILLE, NC	28301
0407-31-7371	BESS, ALTON J.	2815 LITTLE DR	FAYETTEVILLE, NC	28304
0407-31-7486	GORDON GROUP, LLC.	2805 LITILE DR	FAYETTEVILLE, NC	28314
0407-40-0078	BURWICK, KYLE L	206 MCPHERSON CHURCH RD	FAYETTEVILLE, NC	28303
0407-40-2064	KODRIGUEZ, ERIKA E	11006 BINGHAM DR	FAYETTEVILLE, NC	28304

: : L, Fayetteville, North Carolina Delta Project # X0NC-057

NId	OWNERNAME	OWNIR ADDRESS		
0407-40-4098	SHIMKO, EDWARD T. SR	1007 BINGHAM DR	FAYETTEVILLE, NC	28304
0407-40-6072	JACKSON, CURTIS W. & WIFE	1006 ARBERDALE RD	FAYETTEVILLE, NC	28304
0407-40-6151	SEVIER, MERLE F	1004 ARBERDALE DR	FAYETTEVILLE, NC	28304
0407-40-8085	PARRISH, JERRY & WIFE LINDA	179 DUCK LANE	SANFORD, NC	27330
0407-40-8184	ANDERSON, ROGER MARTIN	1005 ARBERDALE DR	FAYETTEVILLE, NC	28304
0407-40-8272	MAGWOOD, CARLOS J & WIFE	1003 ABERDALE	FAYETTEVILLE, NC	28304
0407-50-0053	ALBERT, CAROL M	1052 REVERE ST	FAYETTEVILLE, NC	28304
0407-50-0069	HUFF, TRACY N	1048 REVERE ST	FAYETTEVILLE, NC	28302
0407-50-0165	PRICE, IRMGARD R	1042 REVERE ST	FAYETTEVILLE, NC	28304
0407-50-0272	WEICHT, HARRY E	1040 REVERE ST	FAYETTEVILLE, NC	28304
0407-50-0278	COLLIER, MICHAEL W & WIFE	1280 GREENBRIAR DR	VASS, NC	28394
0407-50-0385	WARNER, JAN S	2702 GREENBAY RD	FAYETTEVILLE, NC	28303
0407-50-0481	ALTMAN, FRANK	8202 WELLINGTON PL	JESSUP, MD	20794
0407-50-0497	MIDDLETON, RICHARD L. JR & WIFE	1024 REVERE ST	FAYETTEVILLE, NC	28304
0407-50-0594	MCDONOUGH, BERNARD T.	919 NORWOOD ST	FAYETTEVILLE, NC	28305
0407-50-1601	GREAT SOUTHEASTERN PROPERTIES		FAYETTEVILLE, NC	28305
0407-50-2072	SHERRIN, MATTHEW JAMES		FAYETTEVILLE, NC	28304
0407-50-2079	BILIOURIS, CHRISILIOS & WIFE	7189 EVANSTON ST	FAYETTEVILLE, NC	28314
0407-50-2185	BROWN, GLORIA J	1043 REVERE ST	FAYETTEVILLE, NC	28304
0407-50-2282	TURNER, GLENN & WIFE		FAYETTEVILLE, NC	28304
0407-50-2298	CZOLE, RONALD R	IS	FAYETTEVILLE, NC	28304
0407-50-2395	DANCAROL REAL ESTATE LIMITED	PO BOX 53309	FAYETTEVILLE, NC	28305
0407-50-3403	SCHANTZ, EDWARD JR	1670 GRENNOCK AVE	FAYETTEVILLE, NC	28304
0407-50-3502	HYATT, VICTOR LEE	1019 REVERE	FAYETTEVILLE, NC	28304
0407-50-3610	YODER, ROBERTA R. & HUSBAND	3206 ROUSE DR	FAYETTEVILLE, NC	28306
0407-50-3852	AMERICAN CABLEVISION OF CAROLINA	PO BOX 6659	ENGLEWOOD, CO	80155
0407-50-4020	ADAMS, SUDIE	4311 DELMAR AVE	TEMPLE HILLS, MD	20748
0407-50-4036		D RD	FAYETTEVILLE, NC	28303
0407-50-4132	DICKERMAN, THOMAS EATON		FAYETTEVILLE, NC	28304
0407-50-4149	WARNER, JAN & PHYLLIS A	Y RD	FAYETTEVILLE, NC	28303
0407-50-4245			FAYETTEVILLE, NC	28304
0407-50-4341	HARTNESS, SKIPPER A & WIFE		PARKTON, NC	28371
0407-50-4358	NELSON, BRYCE C. & WIFE	2814 CEDAR TRAIL	WINGATE, NC	28174
0407-50-4454	WASHINGTON, BENJIMEN	3915 DAYTONA	FAYETTEVILLE, NC	28311
0407-50-4561	TEW, PEGGY J.	1022 RULNICK ST	FAYETTEVILLE, NC	28304
040/-50-456/	PITIMAN, MARGARET M.	5333 DAIRY DR	FAYETTEVILLE, NC	28304

PIN	OWNERNAME	OWNER ADDRESS		
0407-50-5810	TIME WARNER ENTERTAINMENT	PO BOX 6659	ENGLEWOOD, CO	80155
0407-50-6153	MANNING INVESTMENT GROUP, LLC	PO BOX 9746	FAYETTEVILLE, NC	28302
0407-50-6574	LILES, CLAUDE E	1021 RULNICK ST	FAYETTEVILLE, NC	28304
0407-50-7591	LILES, TIMOTHY	3311 SYMPHONY CT	FAYETTEVILLE, NC	28301
0407-50-7811		1137 THORNWOOD PL	FAYETTEVILLE, NC	28304
0407-51-2255		PO BOX 6659	ENGEL WOOD, CO	80155
0406-49-3564	SCHANTZ, EDWARD C. JR & WIFE	1670 GREENOCK AVE	FAYETTEVILLE, NC	28403
0406-59-0635	FAYETTEVILLE METROPOLITAN	PO BOX 2349	FAYETTEVILLE, NC	28302
0406-59-6614	MANNING INVESTMENT GROUP, LLC	PO BOX 9746	FAYETTEVILLE, NC	28302
0407-40-0340	PEEPLES, JOHNIE BROOKS	PO BOX 41903	FAYETTEVILLE, NC	28309
0407-40-0572		PO BOX 2628	WILMINGTON, NC	28402
0407-40-0739	TIME WARNER ENTERTAINMENT	PO BOX 6659	ENGLEWOOD, CO	80155
0407-40-1480	SAMPSON, CRAIG	910 BINGHAM DR	FAYETTEVILLE, NC	28304
0407-40-2143	- 1	1002 BINGHAM DR	FAYETTEVILLE, NC	28304
0407-40-2209	DALLAS, FRED PAULDEE AND WIFE	916 BINGHAM DR	FAYETTEVILLE, NC	28304
0407-40-2953	CLODFELTER, SWANE D	2320 WILLOUHGBY DR	FAYETTEVILLE, NC	28301
0407-40-4188	STEWART, JOHN AND EDNA	1003 BINGHAM DR	FAYETTEVILLE, NC	28304
0407-40-4432		304 OWEN DR	FAYETTEVILLE, NC	28304
0407-40-4614	WORSLEY COMPANIES, INC	PO BOX 3227	WILMINGTON, NC	27712
0407-40-5462	ANDERSON, ROGER M. AND WIFT	1005 ARBERDALE DR	FAYETTEVILLE, NC	28304
0407-40-6232	McKEE, JOHN KENNETH AND WIFT	1002 ARBERDALE DR	FAYETTEVILLE, NC	28304
0407-40-6510	JOHNSON, MARY A	6206 E DARROW DR	FAYETTEVILLE, NC	28304
0407-40-6596		6204 DARROW DR	FAYETTEVILLE, NC	28304
0407-40-6732	DOWNING, TILDONW AND ROBERT E	PO BOX 53387	FAYETTEVILLE, NC	28303
0407-40-7796	GIRDWOOD, RICHARD	3301 JURA DR	FAYETTEVILLE, NC	28303
0407-40-8312		5416 RAEFORD ROAD	FAYETTEVILLE, NC	28304
0407-40-8651	DOWNING, HENRY L AND WIFT	6202 E. DARROW DR	FAYETTEVILLE, NC	28304
0407-40-9328	BASCOMBE, DAVID D	6203 E. DARROW DR	FAYETTEVILLE, NC	28304
0407-40-9544	McDANIEL, WM E AND WIFT	6201 DARROW DR	FAYETTEVILLE, NC	28304
0407-41-0490	GILLIS, M D	49444 RIVER RUN ROAD	ALBEMARLE, NC	28001
0407-41-5748	TOLLISON, SARA WILLIAMS	3018 LAKE FOREST DRIVE	GREENSBORO, NC	27408
0407-41-5748	TOLLISON, SARA WILLIAMS	3018 LAKE FOREST DRIVE	GREENSBORO	27408
0407-42-0121	WORTHY, CURTIS & WIFE JANICE	6320 LYNETTE CIR	FAYETTEVILLE, NC	28314
0407-42-1184	VEREEN, DIXIE L.	6104 KIMBROOK DR	FAYETTEVILLE, NC	28314
040/-51-3660	TIME WARNER ENTERTAINMENT	PO BOX 6659	ENGLEWOOD, CO	80155





! ! !

WELL CONSTRUCTION RECORD

WELL CONTRACTOR (INDIVIDUAL) NAME (print) MARK GETTYS		······	CERTIFICATION # 2345
WELL CONTRACTOR COMPANY NAME GEOLOGIC EXPLORATION, INC.			PHONE # (704) 872-7686
	SOCIATED WO		
(if applicable)	(if applica	eble)	
	pal/Public 🔲	Industrial 🗌	Agricultural 🗌
Monitoring 🛛 Recovery 🔲 Heat Pump Water Injection 🗌	Other If	Other, list Use	
. WELL LOCATION:		Topog	raphic/Land setting
Nearest Town: FAYETTEVILLE County CUMBERLAND		Ridge [Slope Valley Flat
6261 RAEFORD RD. (SM #38)			k appropriate box) orgitude of well location
(Street Name, Numbers, Community, Subdivision, Let No., Zip Code)		rationa i	Migrature of wen location
. OWNER: worsley oil co.			ees/mmutes/seconds)
Address P.O. BOX 3227	Latitude		urce: GPS Topographic map (check box)
(Street of Route No.)	DEP	<u>TH</u>	DRILLING LOG
WILMINGTON NC 28406 City or Town State Zip Code	From	To	Formation Description
()	5.0	5.0	BROWN SAND
Area Code - Phone Number DATE DRILLED 2-5-03	5.0	35.0	ORANGE/BROWN CLAYEY
TOTAL DEPTH: 25.0 FEET			SAND
DOES WELL REPLACE EXISTING WELL? YES \(\square\) NO \(\square\)	35.0	55.0	ORANGE/TAN SAND
STATIC WATER LEVEL Below Top of Casing: 46,0 FT. (Use "+" if Above Top of Casing)			
TOP OF CASING IS 0.0 FT. Above Land Surface*			
Top of casing terminated at/or below land surface requires a			
variance in accordance with 15A NCAC 2C .0118.			
YIELD (gpm): N/A METHOD OF TEST N/A 0. WATER ZONES (depth): N/A			
	Share disami		ATION SKETCH
I. DISINFECTION: Type N/A Amount			nce in miles from at least ty Roads, inculed the road
2. CASING: Wall Thickness Depth Dismeter or Weight/Ft, Material	numbers and		
From 0.0 To 35.0 Ft 2 INCH SCH 40 PVC			
From To Ft.			
From To Ft. From To Ft.			
From To Ft. From To Fi. Grout: Depth Material Method			
From To Ft. From To Ft.	RaeSo	ા ક	
From To Ft. From To Ft. 3. Grout: Depth Material Method From 0.0 To 31.0 Ft. Porland Bentonite Shurry From To Ft.	Raelo	<u>ન્ય શ્વે.</u>	
From To Ft. From To Ft. 3. Grout: Depth Material Method From 0.0 To 31.0 Ft. Portland Bemonite Shurry From To Ft. Diameter Slot Size Material From 35.0 To 55.0 Ft. 2.0 in. 010 in PVC	Racco	<u> 8</u> 8.	Isite)
From	Raelo	<u>થ શ્વે.</u>	Site
From	Racco	<u> </u>	Site
From	Racco	<u> </u>	Isite)
From To Ft.	Raelo	<u>થ શ્વે.</u>	Site
From		<u>4 83.</u>	Birdan
From	o feet		Birdam
From	0 FEET RDANCE WITI	H ISA NCAC	Birdan
From	0 FEET RDANCE WITI	H ISA NCAC	Birdan
From	0 FEET RDANCE WITI S BEEN PROV	H ISA NCAC	Birdan

27699-1636 Phone No. (919) 733-3221, within 30 days.

GW-1 REV. 07/2001


WELL CONSTRUCTION RECORD

				CERTIFICATION # 2345
	ME GEOLOGIC EXPLORATION, INC.			PHONE # (704) 872-1686
STATE WELL CONSTRUCTION PERM	fit#A	SSOCIATED WO (if applica		
(if applicable)			2016)	
 WELL USE (Check Applicable Bo 	ox): Residential 🔲 Munic	ripal/Public 🔲	Industrial 🗌	Agricultural 🗌
Monitoring 🛛 Recovery 🗌 He	eat Pump Water Injection 🔲	Other∏ If	Other, list Use	
2. WELL LOCATION:			Tonget	aphic/Land setting
Newest Town: FAYETTEVILLE	County CUMBERLAND		Ridge 🗍	Slope D Valley X Flat
6261 RAEFORD RD. (SM #38)				k appropriate box)
(Street Name, Numbers, Community, Subdis	vision, Lot No., Zip Code)		Latinge/10	ngitude of well location
OUDIED.				xs/minutes/seconds)
3. OWNER: WORSLEY OIL CO. Address P.O. BOX 3227		- Latitude		rce; GPS Topographic map check box)
	greet of Rome No.)	DEP		DRILLING LOG
WILMINGTON NC	28406	From	To	Formation Description
City or Town State	Zín Code	0.0	10,0	RED CLAY
Area Code – Phone Number		10.0	35.0	RED/ORANGE SANDY CLAY
4. DATE DRILLED 2-5-03		35.0	55.0	RED/BROWN/ORANGE
5. TOTAL DEPTH: 55.0 FEET	vá mosti o spoc CI vo EZ			CLAYEY SAND
6. DOES WELL REPLACE EXISTI 7. STATIC WATER LEVEL Below T				<u> </u>
SIAIR WAIER LEVEL BROW!	(Use "+" if Above Top of Casing)		- ·	
8. TOP OF CASING IS 0.0	PT. Above Land Surface*			
"Top of casing terminated at/or below lan- variance in secondance with 15A NCAC 1	<u>र्थ आफ्रि</u> ट स्थ्यमंद्ध ३ २८ ०११६			
	OD OF TEST N/A			
9. THELD (gpin): NA METT 10. WATER ZONES (depth): NA		_	- 	TOOL OFFICE
		- - Show direct		ATION SKETCH uce in miles from at least
			TANK AND AND SECTION	GERLAND ALVELS MAN ANNON
11. DISINFECTION: Type N/A	Алючин	- two State Re	oads or Count	y Roads, inculed the road
12. CASING:	Wall Thickness	- two State Re	oads or Count i common ros	y Roads, inculed the road
12. CASING: Depth Di		- two State Re		y Roads, inculed the road
12. CASING: Depth Di	Wall Thickness ameter or Weight/Ft Material	- two State Re		y Roads, inculed the road
12. CASING:	Wall Thickness iameter or Weight/Ft. Material 2 INCH SCH 40 PVC	two State Re numbers and	d common roa	y Roads, inculed the road
Depth Dip Di	Wall Thickness iameter or Weight/Ft. Material 2 INCH SCH 40 PVC Material Method	- two State Re	d common roa	y Roads, inculed the road
12. CASING: Depth Di	Wall Thickness iameter or Weight/Ft. Material 2 INCH SCH 40 PVC	two State Re numbers and	d common roa	y Roads, inculed the road
12. CASING: Depth Di	Wall Thickness nameter or Weight/Ft. Material 2 INCH SCH 40 PVC Material Method Portland Bentonite Storry	two State Re numbers and	d common roa	y Roads, inculed the road
Depth Di	Wall Thickness iameter or Weight/Ft. Material 2 INCH SCH 40 PVC Material Method Portland Bentonite Starry ameter Slot Size Material	two State Re numbers and	d common roa	y Roads, inculed the road
12. CASING: Depth Di	Wall Thickness iameter or Weight/Ft. Material 2 INCH SCH 40 PVC Material Method Pertland Bentonite Stury ameter Slot Size Material 2.0 in .010 in PVC	two State Re numbers and	d common roa	y Roads, inculed the road
12. CASING: Depth Di	Wall Thickness iameter or Weight/Ft. Material 2 INCH SCH 40 PVC Material Method Pertland Bentonite Stury ameter Slot Size Material 2.0 in .010 in PVC	two State Re numbers and	d common roa	y Roads, inculed the road
Depth Di	Wall Thickness iameter or Weight/Ft. Material 2 INCH SCH 40 PVC Material Method Pertland Bentonite Slury ameter Slot Size Material 2.0 in .010 in PVC in in Size Material	two State Re numbers and	d common roa	y Roads, inculed the road
12. CASING:	Wall Thickness iameter or Weight/Ft. Material 2 INCH SCH 40 PVC Material Method Pertland Bentonite Slury ameter Slot Size Material 2.0 in .010 in PVC in in in	two State Re numbers and	d common roa	y Roads, inculed the road
Depth Di	Wall Thickness iameter or Weight/Ft. Material 2 INCH SCH 40 PVC Material Method Pertland Bentonite Slury ameter Slot Size Material 2.0 in .010 in PVC in in Size Material	two State Re numbers and	d common roa	y Roads, inculed the road
Depth Di	Wall Thickness iameter or Weight/Ft. Material 2 INCH SCH 40 PVC Material Method Pertland Bentonite Slury ameter Slot Size Material 2.0 in .010 in PVC in in Size Material	Rac C	d common roa	y Roads, inculed the road
12. CASING: Depth Di	Wall Thickness iameter or Weight/Ft. Material 2 INCH SCH 40 PVC Material Method Portland Bentonite Stury ameter Slot Size Material 2.0 in .010 in PVC in. in Size Material 20-40 FINE SILICA SAND BENTONITE SEAL FROM 31.0 TO	Rock	d common ros	y Roads, inculed the road ad names.
Depth Di	Wall Thickness iameter or Weight/Ft. Material 2 INCH SCH 40 PVC Material Method Portland Bentonite Slorry ameter Slot Size Material 2.0 in010 in PVC in. in Size Material 20-40 FINE SILICA SAND BENTONITE SEAL FROM 31.0 TO VELL WAS CONSTRUCTED IN ACC	Rac State Ro numbers and Rac State Ro	d common roa	y Roads, inculed the road ad names. Singles. 2C, WELL
12. CASING: Depth Di	Wall Thickness iameter or Weight/Ft. Material 2 INCH SCH 40 PVC Material Method Portland Bentonite Slorry ameter Slot Size Material 2.0 in010 in PVC in. in Size Material 20-40 FINE SILICA SAND BENTONITE SEAL FROM 31.0 TO VELL WAS CONSTRUCTED IN ACC	Rac State Ro numbers and Rac State Ro	d common roa	y Roads, inculed the road ad names. Singles. 2C, WELL

Submit the original to the Division of Water Quality, Groundwater Section, 1636 Mail Service Center - Raleigh, NO 27699-1636 Phone No. (919) 733-3221, within 30 days.

GW-1 REV. 07/2001

								Borin	g Log	""", 	
	Site Name:							_	Soil Boring ID:	MW-1	_ }
1	Location:	6261 Rae						_	Construction Date:	02/05/03	_
1		Fayettevi			and C	ounty		_	Drilling Contractor;	Geologic Exploration	_
		North Ca						_	Drill Rig Type:	Diedrich D-120	_
1	Project No.:				<u> </u>				Drilling Method:	Hollow-stem auger (0.0' - 12.0')	_ [
	Client:	Worsley 0	Sowb	anies,	inc.			_	Loggod Dr.	NH.	- 1
		Wilmingto			rolino			_	Logged By:	NH	- I
1		withingto	אר, ועכ	onn Cai	olina	_		_	Top-of-Casing Elev.:	NA	-
	Commen	nts	Depth bgs (ft.)	Groundwater Level @ Time-of-Boring	Screened Interval (ft.)	Organic Vapor Reading (ppm)	Blow.Count n value	Sample Interval/Type	Soil Descripti	on & Classification (USCS)	
				16.71	1	<u> </u>	•	****			\dashv
L				1						- Clay Sand Fill (CO)	
]	İ				-0.0-2.0': Concrete/Orange	e Clay Sand Fill (SC)	
\vdash			2.0								
L				1	1						
\vdash	Sample collec	ted @ 2.5-		1				 	_		
⊢	3.0 feet bgs o		<u> </u>	ļ				##			- 4
1			4.0								_
1			\vdash	1	l	l l					4
1			┝	1	l				_		\dashv
F			<u> </u>	1							\dashv
r			6.0	1					2.0'-10.0'; Brown Clayey	Sand. (SC)	\dashv
Γ				1				\mathbf{Y}			\dashv
				1				34			\dashv
			8.0	Ī				3.4			્⊢ ન
	Sample collec	ns @ bet	3.0						_	A	\neg
\vdash	8.5 feet bgs or			1		ŀ		÷Ν	_		
F	5- 61		igsquare					sid_			
			10.0					- P			
1								3.1			\dashv
\vdash						1		13. H	_		\dashv
⊢								3: I-			\dashv
1			12.0			- 1		-	- .		\dashv
F						1		\cdot \perp			\dashv
	01 "							爲十	<u></u>		\dashv
Γ	Sample collec		44.0					2.1	40.01.40.01.6		⊢
	13.5 feet bgs o	on 1/9/03	14,0					烂上	10.0'-18.0'; Orange Claye	y Sand. Moist (SC).	\dashv
						- 1		<u> </u>	-		\dashv
<u></u>			16.0					WΣ	_		\exists
L						- 1		ΚL			
\vdash								1221 <u> </u>	=		\Box
H	Sample collect							%4 _			4
\vdash	-17.5 feet bgs o		18.0		$\vdash \vdash$	\rightarrow		* }}-			
H]	-					学牛			\dashv
H			-					沙十			\dashv
r								***			\dashv
E			20.0					w.t			⊢
Е						1		333			╛
								etel.			٦
L			22.0					ώE			
L		ļ	~		l]		: L			J
⊢		ļ				1					
⊢		ļ									4
F			24.0			1		334			4
H		ļ									\dashv
1			-			-					\dashv
1	Sample collect					.		(## <u>-</u>			\dashv
l	25.5 feet bgs o	on 1/9/03	26.0		- 1			要士	18.0'-35.0': Orange Sand.	Medium Grain, Well Sorted. Dry	
1		ŀ	\neg		1				(SW).	,,, ,, ,, , oontoo, bij	ᅱ
l		ľ						被干	. ,		Ⅎ
1		ļ	28.0					\$\$\fr			╛
ı		į	20.0					W.E			
		[₩Ľ			
1								ee_			\Box
1		1	30.0	}				75 L			\perp
1		1						(k.L.			_
1		ļ						<i>\$</i> \$\$}-			4
1		}						::::-			4
1			32.0	i	- 1			:::_			4
l		}						- 1			\dashv
1		ŀ			- 1		i				႕
l		ŀ			J			\mathbb{R}^{+}			\dashv
1			34,0		- 1			77			\dashv
l		ŀ		Į	J			-			\dashv
	Sample collect	od @ 35.0			\equiv	$\neg \uparrow$		ツー			- 1
I	35.5 feet bgs o		36.0	È	\equiv	İ		₩E	35.0'-45.0': Orange Clayey	/ Sand, Moist (SC).	
			55.0					::::E_			



Г							F	torina	g Log		
	Site Name: S	cotobers	#30				_	, o , ii 1	Soil Boring ID:	MW-2	
1		cotonman 261 Raefo		nad				-	Construction Date:	02/05/03	ł
1					54 A	auch.		-	Drilling Contractor:	Geologic Exploration	
1		ayetteville,		:IDA(I9	nu C	ounty		-			
		orth Carol	пла					-	Drill Rig Type:	Diedrich D-120	
1	Project No.: X			plac !	20			_	Drilling Method:	Hollow-stern auger (0.0' - 12.0')	
1		orsley Co			IC.			-	Logged Die	NH	
		O Cardinal			ol)			_	Logged By:	NH NA	
1	<u>_vv</u>	/ilmington	, INOI	ııı∪ar	onna			-	Top-of-Casing Elev.:	NA	ł
-		-	- ∓ 1		Ι	2 21		T. T			\dashv
		1	Depth bgs (ft.)	Groundwater Level @ Time-of-Boring	₽€	Organic Vapor Reading (ppm)	Blow Count n value	Sample interval/Type			
	Comments		ğ	e ¥a Ā	va en	[2 E	싱물	풀딂	Soll Descript	ion & Classification (USCS)	
ł			듍	5 ie 6	je Sci	gan	Ş î	တို၍	· ·	, ,	
			ă	<u> </u>		ÖÆ	ш	.=			
	•								-0,0-1,0": Asphalt/Fill		4
<u> </u>								₩.			
L-		⊢	-1					-		•	-
		2	2.0								
⊦		-	-					 			-
\vdash		⊢							-		\dashv
-		- ⊢	\dashv								-
I		4	4.0					3.5			-
1		⊢	\dashv								4
1		⊢	=					/// 	-		\dashv
Г		-				; l		i i i			3
r		6	6,0					() ()			
Г		┝	\neg								⊣
\Box		⊢	\neg						-		\neg
_		Γ.						:T	_		\exists
		[5	8.0					///E	-		\Box
						I		:E	_		
								ľΞ		ıлd, Tight. Slight Hydrocarbon Odor	
		1	0.0						(SC)		
		<u> </u>	0.0					14.4			
		<u> </u>						-			_
L	Sample collecte		_								4
	11.5-12.0 feet by 1/9/03	gson 1:	2.0					₩ <u>—</u>	_		
-	178700	-	-							· ·	-
		-	-					i: ::⊢	-		-
F								5-VI-			
\vdash		1.	4.0					l: :∤—	-		\dashv
F	Sample collecte	,, L						5-3 -			- 1
\vdash	14.5-15.0 feet b		\dashv						-		-
F	1/9/03										-
\vdash		10	6.0						=		\neg
											٦
г									•		
			8.0					ME.			_]
L		Ľ	0.0								_
L		L						133L			
L		-	_								4
L		20	20.0					M4_			4
F		Ľ		-							4
H	Camela			j				-			\dashv
H	Sample collecte 21.0-21.5 feet by	os on 🗀						"H			\dashv
\vdash	1/9/03	22	2.0			j					\dashv
H		⊢	-								⊣
r		⊢	\dashv								┪
r		<u> </u>				J					┨
Γ		24	4.0								7
Γ						J					J
								100			J
1			6.0					WŒ			
I		ا_ا	.0.0					<i>}}</i>			
I			_]					W.L	18.0'-40.0': Tan/Orange 5	Sand, Medium Grain, Well Sorted. Dry	
1	Sample collecte):L	(SW).	,	4
I	27.0-27.5 feet by	gs on 2	8.0					iL	r		4
1	1/9/03	<u> </u>				i		% 1			4
I		L	_								4
1		L									ᆛ
I		30	0.0			j		(; :) _			4
		Ĺ	_								4
		<u> </u>						: 'I			3
I		-	\dashv					[4
		3:	2.0					- -			4
I		⊢	\dashv								
		-	-[l J		** !			\dashv
		\vdash						(\dashv
		3.	4.0					- W-			4
		-	\dashv	;				W.			-
•		'	i	1		1		200			•

Boring Log							
North Ca Project No.: X0NC-05 Client: Worsley 10 Cardin	eford A lle, Cui rolina 7 Compa nal Driv	load mberland Co anies, Inc.	ounty		Soil Boring ID: Construction Date: Drilling Contractor: Drill Rig Type: Drilling Method: Logged By: Top-of-Casing Elev.:	MW-2 02/05/03 Geologic Exploration Diedrich D-120 Hollow-stem auger (0.0' - 12.0') NH NA	
Comments	Depth bgs (ft.)	Groundwater Level @ Time-of-Boring Screened Interval (ft.)	Organic Vapor Reading (ppm) Blow Count n value	Sample Interval/Type	Soil Desc	cription & Classification (USCS)	
	36.0				-		
Sample collected @ 38.0-38.5 feet bgs on 1/9/03	38.0	•			- - - 18,0'-40,0': Tan/Oran - (SW). -	ige Sand, Medium Grain, Well Sorted. Dry - - -	
	42.0 44.0 46.0 48.0				40.0'-50.0': Orange C	tayey Sand, Moist (SC).	
EOB @ 55.0 feet bgs.	52.0				50.0-55.0*, Orange Sa	and (SP).	
- Groundwater Level @	56.0	-Borina	Symb		- Hand Auger		
- Soreened Interval Notes: Organic Vapor Readings by			tion detector		- Std. Penetration Test (SPT) - Submitted for laborator	- Cuttings	
bgs - below ground surface ppm - parls per million EOB - end of boring		,			;	Delta Environmental Consultants, Inc. 3205 Randall Parkway Suite 104 Wilmington, North Carolina 28403	

Results for Volatiles by GCMS 8260B/5035

Client Sample ID: MW-1 (2.5-3.0)

Client Project ID: Scotchman #38 (SM #38)

Lab Sample ID: 60504 Lab Project ID: G129-672

Matrix: Soil

%Solids: 88.0

Date Analyzed: 1/21/03 Analyzed By: RNP Date Collected: 1/9/03

Date Received: 1/10/03
Dilution: 1

Compound	Quantitation	Result
	Llmit (ug/KG)	(ug/KG)
Acetone	57	BQL
Acroleln	110	BQL
Acrylonitrile	110	BQL
Benzene	5.7	20
Bromobenzene	5.7	BQL
Bromochloromethane	5.7	BQL
Bromodichloromethane	5.7	BQL
Bromoform	5.7	BQL
Bromomethane	5.7	BQL
2-Butanone	28	BQL
n-Butylbenzene	5.7	BQL
sec-Butylbenzene	5.7	BQL '
tert-Butylbenzone	5.7	BQL
Carbon disulfide	5.7	BQL
Carbon tetrachloride	5.7	BQL
Chlorobenzene	5.7	BQL
Chloroethane	5.7	BQL
Chloroform	5.7	BQL
Chloromethane	5.7	BQL
2-Chlorotoluene	5.7	BQL
4-Chlorotoluene	5.7	BQL
Dibromochloromethane	5.7	BQL
1,2-Dibromo-3-chloropropane	5.7	BQL
Dibromomethane	5.7	BQL
1,2-Dibromoethane (EDB)	5.7	BQL
1,2-Dichlorobenzene	5.7	BQL
1,3-Dichlorobenzene	5.7	BQL
1,4-Dichlorobenzene	5.7	BQL
trans-1,4-Dichloro-2-butene	5.7	BQL .
1,1-Dichloroethane	5.7	BQL
1,1-Dichloroethene	5.7	BQL
1,2-Dichloroethane	5.7	BQL.
cls-1,2-Dichloroethene	5.7	BQL
trans-1,2-dichloroethene	5.7	BQL
1,2-Dichloropropane	5.7	BQL
1,3-Dichloropropane	5.7	BQL
2,2-Dichloropropane	5.7	BQL.
1,1-Dichloropropene	5.7	BQL
cis-1,3-Dichloropropene	5.7	BQL
trans-1,3-Dichloropropene	5.7	BQL
Dichlorodifluoromethane	5.7	BQL
Disopropyl ether (DIPE)	5.7	BQL
Ethylbenzene	5.7	16
Hexachlorobutadiene	5.7	BQL
2-Hexanone	5.7	BQL

Flags: BQL = Below Quantitation Limit

Reviewed by: MALC

Results for Volatiles by GCMS 8260B/5035

Client Sample ID: MW-1 (2.5-3.0)

Client Project ID: Scotchman #38 (SM #38)

Lab Sample ID: 60504 Lab Project ID: G129-672

Matrix: Soil

%Solids: 88.0

Date Analyzed: 1/21/03 Analyzed By: RNP

Date Collected: 1/9/03 Date Received: 1/10/03

Dilution: 1

Compound	Quantitation	Result
	Limit (ug/KG)	(ug/KG)
lodomethane	5.7	BQL
Isopropylbenzene	5.7	BQL
4-Isopropyltoluene	5.7	BQL
Methylene chloride	23	BQL
4-Methyl-2-pentanone	5.7	BQL.
Methyl-tert-butyl ether (MTBE)	5.7	16
Naphthalene	5.7	BQL
n-Propyl benzeпe	5.7	BQL
Styrene	5.7	BQL
1,1,1,2-Tetrachloroethane	5.7	BQL
1,1,2,2-Tetrachloroethane	5.7	BQL
Tetrachloroethene	5.7	BQL
Toluene	5.7	12
1,2,3-Trichlorobenzene	5.7	BQI.
1,2,4-Trichlorobenzene	5.7	BQL
Trichloroethene	5.7	BQL
1,1,1-Trichloroethane	5.7	BQL
1,1,2-Trichloroethane	5.7	BQL
Trichlorofluoromethane	5.7	BQL
1,2,3-Trichloropropane	5.7	BQL
1,2,4-Trimethylbenzene	5.7	24
1,3,5-Trimethylbenzene	5.7	15
Vinyl chloride	5.7	BQL
m-,p-Xylene	11	44
o-Xylene	5.7	8.5

Surrogate Spike Recoveries	Spike Added	Surrogate Result	%Rec
Compound	(ug/KG)	(ug/KG)	741.00
Bromofluorobenzene	50	49.9	100
1,2-Dichloroethane-d4	50	49,4	99
Tolueno-d8	50	49.9	100

Comments:

All results are corrected for dilution.

Reviewed by: _ MAC

Results for Volatiles by GCMS 8260B/5035

Client Sample ID: MW-1 (8.0-8.5)

Client Project ID: Scotchman #38 (SM #38)

Lab Sample ID: 60505 Lab Project ID: G129-672

Matrix: Soll

%Solids: 85.5

Date Analyzed: 1/21/03 Analyzed By: RNP Date Collected: 1/9/03 Date Received: 1/10/03

Dilution: 1

Compound	Quantitation	Result
	Limit (ug/KG)	(ug/KG)
Acetone	58	BQL
Acrolein	120	BQL
Acrylonitrile	120	BQL
Benzene	5.8	BQL
Bromobenzene	5.8	BQL
Bromochloromethane	5.8	BQL
Bromodichloromethane	5.8	BQL
Bromoform	5.8	BQL
Bromomethane	5.8	BQL
2-Butanone	29	BQL
n-Butylbenzene	5.8	BQL
sec-Butylbenzene	5,8	BQL
tert-Butylbenzene	5.8	BQL
Carbon disulfide	5.8	BQL
Carbon tetrachloride	5.8	BQL
Chlorobenzene	5.8	BQL
Chloroethane	5.8	BQL
Chloroform	5.8	BQL
Chloromethane	5.8	BQL
2-Chlorotoluene	5.8	BQL
4-Chlorotoluene	5,8	BQL
Dibromochloromethane	5.8	BQL
1,2-Dibromo-3-chloropropane	5.8	BQL
Dibromomethane	5.8	BQL
1,2-Dibromoethane (EDB)	5.8	BQL
1,2-Dichlorobenzene	5.8	BOL
1,3-Dichlorobenzene	5.8	BQL
1,4-Dichlorobenzene	5.8	BQL
trans-1,4-Dichloro-2-butene 1,1-Dichloroethane	5.8	BQL
1,1-Dichloroethene	5.8	BQL
1,2-Dichloroethane	5.8	BQL
cis-1,2-Dichloroethene	5.8	BQL
trans-1,2-dichloroethene	5.8	BQL
1,2-Dichloropropane	5.8	BQL
1,3-Dichloropropane	5.8	BQL
2,2-Dichloropropane	5.8	BQL
1,1-Dichloropropene	5.8	BQL
cls-1,3-Dichloropropene	5.8	BQL
trans-1,3-Dichloropropene	5.8	BQL
Dichlorodifluoromethane	5.8	BQL
Diisopropyl ether (DIPE)	5.8	BQL
Ethylbenzene	5.8	BQL
Hexachiorobutadiene	5.8 5.8	BQL
2-Hexanone	5.8 5.9	BQL
	5.8	BQL

Flags: BQL = Below Quantitation Limit

Reviewed by: MLL

Results for Volatiles by GCMS 8260B/5035

Client Sample ID: MW-1 (8.0-8.5)

Client Project ID: Scotchman #38 (SM #38)

Lab Sample ID: 60505 Lab Project ID: G129-672

Matrix: Soll

%Solids: 85.5

Date Analyzed: 1/21/03 Analyzed By: RNP Date Collected: 1/9/03 Date Received: 1/10/03

Dilution: 1

Compound	Quantitation	Result
	Limit (ug/KG)	(ug/KG)
todomethane	5.8	BQL
Isopropylbenzene	5.8	BQL
4-Isopropyitoluene	5.8	BQL
Methylene chloride	23	BQŁ
4-Methyl-2-pentanone	5,8	BQL
Methyl-tert-butyl ether (MTBE)	5.8	BQL
Naphthalene	5.8	BQL
n-Propyl benzene	5.8	BQL
Styrene	5.8	BQL
1,1,1,2-Tetrachloroethane	5.8	BQL
1,1,2,2-Tetrachloroethane	5.8	BOL
Tetrachloroethene	5.8	BQL
Toluene	5. 8	BQL
1,2,3-Trichlorobenzene	5.8	BQL
1,2,4-Trichlorobenzene	5.8	BQL
Trichloroethene	5.8	BQL
1,1,1-Trichloroethane	5.8	BQL
1,1,2-Trichloroethane	5.8	BQL
Trichlorofluoromethane	5. 8	BQL
1,2,3-Trichloropropane	5.8	BQL
1,2,4-Trimethylbenzene	5.8	BQL
1,3,5-Trimethylbenzene	5.8	BQL
Vinyl chloride	5.8	BQL
m-,p-Xylene	12	BQL
o-Xylene	5.8	BQL

Surrogate Spike Recoveries	Spike Added	Surrogate Result	%Rec
Compound	(ug/KG)	(ug/KG)	
Bromofluorobenzene	50	48.7	97
1,2-Dichloroethane-d4	50	50.1	100
Toluene-d8	50	50.2	100

Comments:

All results are corrected for dilution.

Flags: BQL = Below Quantitation Limit

Reviewed by: MC

N.C. Certification #481 S.C. Certification #99029

Page 2 of 2

Results for Volatiles by GCMS 8260B/5035

Client Sample ID: MW-1 (13-13.5)

Client Project ID: Scotchman #38 (SM #38)

Lab Sample ID: 60506 Lab Project ID: G129-672

Matrix: Soil

%Solids: 90.7

Date Analyzed: 1/21/03 Analyzed By: RNP Date Collected: 1/9/03 Date Received: 1/10/03

Dilution: 1

Compound	Quantitation	Result	
Asatana	Limit (ug/KG)	(ug/KG)	
Acetone Acrolein	55	BQL	
	110	BQL	
Acrylonitrile Benzene	110	BQL	
Bromobenzene	5.5	BQL	
Bromochtoromethane	5.5	BQL	
Bronodichloromethane	5.5	BQL.	
Bromotorm	5,5	BQL	
Bromomethane	5.5	BQL	
2-Butanone	5.5	BQL.	
n-Butylbenzene	28	BQL	
sec-Butylbenzene	5,5	BQL	
tert-Butylbenzene	5.5	BQL	
Carbon disulfide	5.5 5.5	BQL	
Carbon tetrachloride	•	BQL	
Chlorobenzene	5.5	BQL	
Chloroethane	5.5 5.5	BQL	
Chloroform	5.5	BQL	
Chloromethane	5.5 5.5	BQL	
2-Chlorotaluene	5.5 5.5	BQL	
4-Chlorotoluene	5.5	BQL BQL	
Dibromochloromethane	5.5	BQL BQL	
1,2-Dibromo-3-chloropropane	5.5	BQL BQL	
Dibromomethane	5.5	BQL	
1,2-Dibromoethane (EDB)	5.5	BQL	
1,2-Dichlarobenzene	5.5	BQL	
1,3-Dichlorobenzene	5,5	BQL	
1,4-Dichlorobenzone	5.5	BQL	
trans-1,4-Dichloro-2-butene	5,5	BQL	
1,1-Dichloroethane	5.5	BOL	
1,1-Dichloroethene	5.5	BQL	
1,2-Dichloroethane	5.5	BQL	
cis-1,2-Dichloroethene	5.5	BQL	
trans-1,2-dichloroethene	5.5	BQL	
1,2-Dichloropropane	5.5	BQL	
1,3-Dichloropropane	5.5	BQL	
2,2-Dichloropropane	5.5	BQL	
1,1-Dichloropropene	5.5	BQL	
cls-1,3-Dichloropropene	5.5	BQL	
trans-1,3-Dichloropropene	5.5	BQL	
Dichlorodifluoromethane	5.5	BQL	
Diisopropyl ether (DIPE)	5.5	BQL	
Ethylbenzene	5.5	BQL	
Hexachlorobutadiene	5.5	BQL	
2-Hexanone	5 . 5	-	

Flags: BQL = Below Quantitation Limit

Reviewed by: MLC

Results for Volatiles by GCMS 8260B/5035

Client Sample ID: MW-1 (13-13.5)

Client Project ID: Scotchman #38 (SM #38)

Lab Sample ID: 60506 Lab Project ID: G129-672

Matrix: Soil

%Solids: 90.7

Date Analyzed: 1/21/03 Analyzed By: RNP

Date Collected: 1/9/03 Date Received: 1/10/03

Dilution: 1

Compound	Quantitation Limit (ug/KG)	Result (ug/KG)	
lodomethane	5.5	BQL	
Isopropylbenzene	5.5	BQL	
4-isopropyltoluene	5.5	BQL	
Methylene chloride	22	BQL	
4-Methyl-2-pentanone	5.5	BQL	
Methyl-tert-butyl ether (MTBE)	5.5	BQL	
Naphthalene	5.5	BQL	
n-Propyl benzene	5.5	BQL	
Styrene	5.5	BQL.	
1,1,1,2-Tetrachloroethane	5.5	BQL.	
1,1,2,2-Tetrachloroethane	5.5	BQL	
Tetrachloroethene	5.5	BQL	
Toluene	5 .5	BQL	
1,2,3-Trichlorobenzene	5.5	BQL	
1,2,4-Trichlorobenzene	5.5	BQL	
Trichloroethene	5.5	BQL	
1,1,1-Trichloroethane	5.5	BQL	
1,1,2-Trichloroethane	5.5	BQL	
Trichlorofluoromethane	5.5	BQL	
1,2,3-Trichloropropane	5.5	BQL	
1,2,4-Trimethylbenzene	5,5	BQL	
1,3,5-Trimethylbenzene	5.5	BQL	
Vinyl chloride	5.5	BQL.	
m-,p-Xylene	11	BQL	
o-Xylene	5,5	BQL	

Surrogate Spike Recoveries	Spike Added	Surrogate Result	%Rec
Compound	(ug/KG)	(ug/KG)	
Bromofluorobenzene	50	48.9	98
1,2-Dichloroethane-d4	50	51.2	102
Toluene-d8	50	49.7	99

Comments:

All results are corrected for dilution.

Reviewed by: ARC

Results for Volatiles by GCMS 8260B/5035

Client Sample ID: MW-1 (17-17.5)

Client Project ID: Scotchman #38 (SM #38)

Lab Sample ID: 60507 Lab Project ID: G129-672

Matrix: Soil

%Solids: 95.5

Date Analyzed: 1/21/03 Analyzed By: RNP Date Collected: 1/9/03 Date Received: 1/10/03

Dilution: 1

Compound	Quantitation	Result
·	Limit (ug/KG)	(ug/KG)
Acetone	52	BQL
Acrolein	100	BQL
Acrylonitrile	100	BQL
Benzene	5.2	BQL
Bromobenzene	5.2	BQL
Bromochloromethane	5.2	BQL
Bromodichloromethane	5,2	BQL
Bromoform	5.2	BQL.
Bromomethane	5.2	BQL
2-Butanone	26	BQL
n-Butylbenzene	5.2	BOL
sec-Butylbenzene	5.2	BQL
tert-Butylbenzene	5.2	BQL
Carbon disulfide	5.2	BQL
Carbon tetrachloride	5.2	BQL
Chlorobenzene	5.2	BQL
Chloroethane	5.2	BQL
Chloroform	5.2	BQL
Chloromethane	5.2	BQL
2-Chlorotoluene	5.2	BQL
4-Chloratoluene	5.2	BQL
Dibromochloromethane	5. 2	BQL
1,2-Dibromo-3-chloropropane	5. 2	BQL
Dibromomethane	5.2	BQL
1,2-Dibromoethane (EDB)	5.2	BQL
1,2-Dichlorobenzene	5.2	BQL
1,3-Dichlorobenzene	5.2	BQL
1,4-Dichlorobenzene	5.2	BQL
trans-1,4-Dichloro-2-butene	5.2	BQL
1,1-Dichloroethane	5.2	BQL
1,1-Dichloroethene	5.2	BQL
1,2-Dichloroethane	5.2	BQL
cis-1,2-Dichloroethene	5.2	BQL
trans-1,2-dichloroethene	5.2	BQL
1,2-Dichloropropane	5.2	BQL
1,3-Dichloropropane 2,2-Dichloropropane	5.2	BQL
1,1-Dichloropropene	5.2	BQL
cis-1,3-Dichloropropene	5.2	BQL
trans-1,3-Dichloropropene	5.2	BOL
Dichlorodifluoromethane	5.2	BQL
Disopropyl ether (DIPE)	5.2	BQL
Ethylbenzene	5.2	BQL
Hexachlorobutadiene	5.2 5.2	BQL
2-Hexanone	5,2 5.2	BQL
	0.2	BQL

Reviewed by: MC

Results for Volatiles by GCMS 8260B/5035

Client Sample ID: MW-1 (17-17.5)

Client Project ID: Scotchman #38 (SM #38)

Lab Sample ID: 60507 Lab Project ID: G129-672

Matrix: Soil

%Solids: 95.5

Date Analyzed: 1/21/03 Analyzed By: RNP Date Collected: 1/9/03 Date Received: 1/10/03

Dilution: 1

Compound	Quantitation Limit (ug/KG)	Result (ug/KG)
lodomethane	5.2	BQL
Isopropylbenzene	5.2	BQL
4-Isopropyltoluene	5.2	BQL
Methylene chloride	21	BQL
4-Methyl-2-pentanone	5.2	BQL
Methyl-tert-butyl ether (MTBE)	5.2	BQL
Naphthalene	5,2	BQL
n-Propyl benzene	5,2	BQL
Styrene	5.2	BQL
1,1,1,2-Tetrachloroethane	5.2	BQL
1,1,2,2-Tetrachloroethane	5.2	BQL
Tetrachloroethene	5.2	BQL
Toluene	5.2	BQL
1,2,3-Trichlorobenzene	5.2	BQL
1,2,4-Trichlorobenzene	5.2	BQL
Trichloroethene	5,2	BQL
1,1,1-Trichloroethane	5.2	BQL
1,1,2-Trichloroethane	5.2	BQL
Trichlorofluoromethane	5.2	BQL
1,2,3-Trichloropropane	5.2	BQL
1,2,4-Trimethylbenzene	5.2	BQL
1,3,5-Trimethylbenzene	5.2	BQL
Vinyt chloride	5.2	BQL
m-,p-Xylene	10	BQL
o-Xylene	5.2	BQL

Surrogate Spike Recoveries	Spike Added	Surrogate Result	%Rec
Compound	(ug/KG)	(ug/KG)	
Bromofluorobenzene	50	49.1	98
1,2-Dichloroethane-d4	50	49.8	100
Toluene-d8	50	49.5	99

Comments:

All results are corrected for dilution.

Reviewed by: MC

Flags: BQL = Below Quantitation Limit

Results for Volatiles by GCMS 8260B/5035

%Solids: 88.8

Client Sample ID: MW-1 (25-25.5)

Client Project ID: Scotchman #38 (SM #38)

Lab Sample ID: 60508 Lab Project ID: G129-672

Matrix: Soil

Date Analyzed: 1/21/03 Analyzed By: RNP Date Collected: 1/9/03 Date Received: 1/10/03

Dilution: 1

Compound	Quantitation Limit (ug/KG)	Result (ug/KG)
Acetone	56	BQL
Acrolein	110	BQL
Acrylonitrile	110	BQL
Benzene	5.6	BQL
Bromobenzene	5.6	BQL
Bromochloromethane	5.6	BQL
Bromodichloromethane	5.6	BQL
Bromoform	5.6	BQL
Bromomethane	5.6	BQL
2-Butanone	28	BQL
n-Butylbenzene	5.6	BQL
sec-Butylbenzene	5.6	BQL
tert-Butylbenzene	5.6	BQL
Carbon disulfide	5.6	BQL
Carbon tetrachloride	5.6	BQL
Chlorobenzene	5,6	BQL
Chloroethane	5.6	BQL
Chloroform	5.6	BQL
Chloromethane	5.6	BQL
2-Chlorotoluene	5.6	BQL
4-Chlorotoluene	5,6	BQL
Dibromochloromethane	5.6	BQL
1,2-Dibromo-3-chloropropane	5.6	BQL
Dibromomethane	5.6	BQL
1,2-Dibromoethane (EDB)	5.6	BQL
1,2-Dichlorobenzene 1,3-Dichlorobenzene	5.6	BQL
	5.6	BQL
1,4-Dichlorobenzene trans-1,4-Dichloro-2-butene	5.6	BQL
1,1-Dichloroethane	5.6	BQL
1,1-Dichloroethene	5.6 5.6	BQL
1,2-Dichloroethane	5.6	BQL
cis-1,2-Dichloroethene	5.6	BQL BQL
trans-1,2-dichloroethene	5.6	BQL
1,2-Dichloropropane	5.6	BQL
1,3-Dichloropropane	5.6	BQL
2,2-Dichloropropane	5.6	BQL
1,1-Dichloropropene	5.6	BQL
cis-1,3-Dichloropropene	5.6	BQL
trans-1,3-Dichloropropene	5.6	BQL
Dichlorodifluoromethane	5.6	BQL,
Diisopropyl ether (DIPE)	5.6	BQL
Ethylbenzene	5.6	BQL
Hexachlorobutadiene	5.6	BQL
2-Hexanone	5.6	BQL

Reviewed by: MILC

Results for Volatiles by GCMS 8260B/5035

Client Sample ID: MW-1 (25-25.5)

Client Project ID: Scotchman #38 (SM #38)

Lab Sample ID: 60508 Lab Project ID: G129-672

Matrix: Soil %Solids: 88.8

Date Analyzed: 1/21/03 Analyzed By: RNP Date Collected: 1/9/03 Date Received: 1/10/03

Dilution: 1

Compound	Quantitation Limit (ug/KG)	Result (ug/KG)
Iodomethane	5.6	BQL
Isopropylbenzene	5.6	BQL
4-Isopropyltoluene	5.6	BQL
Methylene chloride	23	BQL
4-Methyl-2-pentanone	5.6	BQL
Methyl-tert-butyl ether (MTBE).	5.6	BQL
Naphthalene	5.6	BQL
n-Propyl benzene	5.6	BQL
Styrene	5.6	BQL
1,1,1,2-Tetrachloroethane	5.6	BQL
1,1,2,2-Tetrachloroethane	5.6	BQL
Tetrachloroethene	5.6	BQL
Toluene	5.6	BQL
1,2,3-Trichlorobenzene	5.6	BQL
1,2,4-Trichlorobenzene	5.6	BQL
Trichloroethene	5.6	BQL
1,1,1-Trichloroethane	5.6	BQL
1,1,2-Trichloroethane	5.6	BQL
Trichlorofluoromethane	5.6	BQL
1,2,3-Trichloropropane	5.6	BQL
1,2,4-Trimethylbenzene	5.6	BQL
1,3,5-Trimethylbenzene	5.6	BQL
Vinyl chloride	5.6	BQL
m-,p-Xylene	11	BQL
o-Xylene	5.6	BQL

Surrogate Spike Recoveries	Spike Added	Surrogate Result	%R	ec
Compound	(ug/KG)	(ug/KG)	7014	-
Bromofluorobenzene	50	49.7	99	
1,2-Dichloroethane-d4	50	49.2	98	
Toluene-d8	50	49.6	99	

Comments:

All results are corrected for dilution.

Flags: BQL = Below Quantitation Limit

Reviewed by: _W.C__

Results for Volatiles by GCMS 8260B/5035

Client Sample ID: MW-1 (35-35.5)

Client Project ID: Scotchman #38 (SM #38)

Lab Sample ID: 60509 Lab Project ID: G129-672

Matrix: Soil

%Solids: 89.4

Date Analyzed: 1/21/03 Analyzed By: RNP Date Collected: 1/9/03 Date Received: 1/10/03

Dilution: 1

Compound	Quantitation	Result
Anatona	Limit (ug/KG)	(ug/KG)
Acetone Acrolein	56	BQL
	110	BQL
Acrylonitrile Benzene	110	BQL
Bromobenzene	5.6	BQL
Bromochloromethane	5.6	BQL
Bromodichloromethane	5.6	BQL
Bromoform	5.6	BQL
Bromomethane	5.6 5.6	BQL
2-Butanone	28	BQL
n-Butylbenzene	20 5.6	BQL
sec-Bulylbenzene	5.6	BQL
tert-Bulylbenzene	5.6	BQL
Carbon disulfide	5.6	BQL
Carbon tetrachloride	5.6	BQL
Chlorobenzene	5.6 5.6	BQL
Chloroethane	5.6 5.6	BQL
Chloroform	5.6	BQL
Chloromethane	5.6	BQL BQL
2-Chlorotoluene	5.6	•
4-Chtorotoluene	5.6	BQL BQL
Dibromochloromethane	5.6	BQL
1,2-Dibromo-3-chloropropane	5.6	BQL
Dibromomethane	5.6	BQL
1,2-Dibromoethane (EDB)	5.6	BQL
1,2-Dichlorobenzene	5.6	BQL
1,3-Dichlorobenzene	5.6	BQL
1,4-Dichlorobenzene	5.6	BQL
Irans-1,4-Dichloro-2-butene	5.6	BQL
1,1-Dichloroethane	5.6	BQL
1,1-Dichloroethene	5.6	BQL
1,2-Dichloroethane	5.6	BQL
cis-1,2-Dichloroethene	5.6	BQL
trans-1,2-dichloroethene	5,6	BQL
1,2-Dichloropropane	5.6	BQL
1,3-Dichloropropane	5.6	BOL
2,2-Dichloropropane	5.6	BOL
1,1-Dichloropropene	5.6	BQL
cis-1,3-Dichloropropene	5,6	BQL
frans-1,3-Dichloropropene	5.6	BQL
Dichlorodifluoromethane	5.6	BQL
Diisopropyl ether (DIPE)	5.6	BQL
Ethylbenzene	5.6	BQL
Hexachlorobutadiene	5.6	BQL
2-Hexanone	5.6	BQL
	0.0	DGL

Flags: BQL = Below Quantitation Limit

Reviewed by: MLC

Results for Volatiles by GCMS 8260B/5035

Client Sample ID: MW-1 (35-35.5)

Client Project ID: Scotchman #38 (SM #38)

Lab Sample ID: 60509 Lab Project ID: G129-672

Matrix: Soil

%Solids: 89.4

Date Analyzed: 1/21/03 Analyzed By: RNP Date Collected: 1/9/03

Date Collected: 1/9/03 Date Received: 1/10/03 Dilution: 1

Compound	Quantitation	Result
·	Limit (ug/KG)	(ug/KG)
lodomethane	5.6	BQL
Isopropyłbenzene	5.6	BQL
4-Isopropyltoluene	5.6	BQL
Methylene chloride	22	BQL
4-Methyl-2-pentanone	5.6	BQL
Methyl-tert-butyl ether (MTBE)	5.6	BQL
Naphthalene	5.6	BQL
n-Propyl benzene	5.6	BQL
Styrene	5.6	BQL
1,1,1,2-Tetrachloroethane	5.6	BQL
1,1,2,2-Tetrachloroethane	5.6	BQL
Tetrachloroethene	5.6	BQL
Toluene	5.6	BQL
1,2,3-Trichlorobenzene	5.6	BQL
1,2,4-Trichlorobenzene	5.6	BQL
Trichloroethene	5.6	BQL
1,1,1-Trichloroethane	5.6	BQL
1,1,2-Trichloroethane	5.6	BQL
Trichlorofluoromethane	5.6	BQL
1,2,3-Trichloropropane	5.6	BQL
1,2,4-Trimethylbenzene	5.6	BQL
1,3,5-Trimethylbenzene	5,6	BQL
Vinyl chloride	5.6	BQL
m-,p-Xylene	11	BQL
o-Xylene	5.6	BQL

Surrogate Spike Recoveries	Spike Added	Surrogate Result	%Rec
Compound	(ug/KG)	(ug/KG)	
Bromofluorobenzene	50	49.4	99
1,2-Dichloroethane-d4	50	50.4	101
Toluene-d8	50	50.4	101

Comments:

All results are corrected for dilution.

Reviewed by: MAC

Results for Volatiles by GCMS 8260B/5035

Client Sample ID: MW-1 (43.5-44)

Client Project ID: Scotchman #38 (SM #38)

Lab Sample ID: 60510 Lab Project ID: G129-672

Matrix: Soil

%Solids: 91.4

Date Analyzed: 1/21/03 Analyzed By: RNP Date Collected: 1/9/03 Date Received: 1/10/03

Dilution: 1

Compound	Quantitation	Result
A anhana	Limit (ug/KG)	(ug/KG)
Acetone	55	BQL
Acrolein Acrylonitrile	110	BQL
Benzene	110	BQL.
Bromobenzene	5.5 5.5	BQL
Bromochloromethane	5.5 5.5	BQL BQL
Bromodichloromethane	5.5 5.5	BQL
Bromoform	5.5	BQL
Bromomethane	5.5	BQL
2-Butanone	27	BQL
n-Butylbenzene	5.5	BQL
sec-Butylbenzene	5.5	BQL
tert-Butylbenzene	5.5	BQL
Carbon disulfide	5. 5	BQL
Carbon tetrachloride	5.5	BOL
Chlorobenzene	5.5	BQL
Chloroethane	5.5	BQL
Chloroform	5.5	BQL
Chloromethane	5.5	BQL
2-Chlorotoluene	5.5	BQL
4-Chlorotoluene	5.5	BQL
Dibromochloromethane	5.5	BQL
1,2-Dibromo-3-chloropropane	5.5	BQL
Dibromomethane	5. 5	BQL
1,2-Dibromoethane (EDB)	5, 5	BQL .
1,2-Dichlorobenzene	5.5	BQL
1,3-Dichlorobenzene	5. 5	BQL
1,4-Dichlorobenzene	5.5	BQL
trans-1,4-Dichloro-2-butene	5.5	BQL
1,1-Dichloroethane	5.5	BQL
1,1-Dichloroethene	5.5	BQL
1,2-Dichloroethane	5.5	BQL
cis-1,2-Dichloroethene	5.5	BQL
trans-1,2-dichloroethene	5.5	BOL
1,2-Dichloropropane	5,5	BQL
1,3-Dichloropropane	5,5	BQL
2,2-Dichloropropane	5.5	BQL
1,1-Dichloropropene	5.5	BOL
cis-1,3-Dichloropropene	5.5	BQL
trans-1,3-Dichloropropene	5.5	BQL
Dichlorodifluoromethane	5.5	BQL.
Dilsopropyl ether (DIPE)	5.5	BQL
Ethylbenzene Hexachlorobutadiene	5.5	BQL
2-Hexanone	5.5	BQL
4-1 IGYGHOHG	5.5	BQL

Flags: BQL = Below Quantitation Limit

Reviewed by: MRC

Results for Volatiles by GCMS 8260B/5035

Client Sample ID: MW-1 (43.5-44)

Client Project ID: Scotchman #38 (SM #38)

Lab Sample ID: 60510 Lab Project ID: G129-672

Matrix: Soil %Solids: 91,4

Date Analyzed: 1/21/03 Analyzed By: RNP Date Collected: 1/9/03 Date Received: 1/10/03

Dilution: 1

Compound	Quantitation Limit (ug/KG)	Result (ug/KG)
lodomethane	5.5	BQL
Isopropylbenzene	5.5	BQL
4-Isopropyltoluene	5.5	BOL
Methylene chloride	22	BQL
4-Methyl-2-pentanone	5.5	BQL
Methyl-tert-butyl ether (MTBE)	5.5	BQL
Naphthalene	5.5	BQL
n-Propyl benzene	5.5	BQL
Styrene	5.5	BQL
1,1,1,2-Tetrachloroethane	5.5	BQL
1,1,2,2-Tetrachloroethane	5.5	BQL.
Tetrachloroethene	5.5	BQL
Toluene	5,5	BQL
1,2,3-Trichlorobenzene	5.5	BQL
1,2,4-Trichlorobenzene	5.5	BQL
Trichloroethene	5.5	BQL
1,1,1-Trichloroethane	5.5	BQL
1,1,2-Trìchloroethane	5.5	BQL
Trichlorofluoromethane	5.5	BQL
1,2,3-Trichloropropane	5.5	BQL
1,2,4-Trimethylbenzene	5.5	BQL
1,3,5-Trimethylbenzene	5.5	BQL
Vinyl chloride	5.5	BQL
m-,p-Xylene	11	BQL
o-Xylene	5.5	BQL

Surrogate Spike Recoveries	Spike Added	Surrogate Result	%Rec
Compound	(ug/KG)	(ug/KG)	
Bromofluorobenzene	50	47.8	96
1,2-Dichloroethane-d4	50	51.5	103
Toluene-d8	50	50.4	101

Comments:

All results are corrected for dilution.

Reviewed by: __wr.e__

Results for Volatiles by GCMS 8260B/5035

Client Sample ID: MW-2 (11.5-12.0)

Client Project ID: Scotchman #38 (SM #38)

Lab Sample ID: 60511 Lab Project ID: G129-672

Matrix: Soil

%Solids: 88.5

Date Analyzed: 1/21/03 Analyzed By: RNP Date Collected: 1/9/03 Date Received: 1/10/03

Dilution: 1

Compound	Quantitation	Result
	Limit (ug/KG)	(ug/KG)
Acetone	57	BQL
Acrolein	110	BQL
Acrylonitrile	110	BQL.
Benzene	5.7	BQL
Bromobenzene	5.7	BQL.
Bromochloromethane	5.7	BQL
Bromodichloromethane	5.7	BQL
Bromoform	5.7	BQL
Bromomethane	5.7	BQL
2-Butanone	28	BQL
n-Butylbenzene	5.7	BQL
sec-Butylbenzene	5.7	BQL
tert-Butylbenzone	5.7	BQL
Carbon disulfide	5.7	BQL
Carbon tetrachloride	5.7	BQL
Chlorobenzene	5.7	B QL
Chloroethane	5.7	BQL
Chloroform	5.7	BQL
Chloromethane	5.7	BQL
2-Chlorotoluene	5.7	BQL
4-Chlorotoluene	5.7	BQL
Dibromochloromethane	5.7	BQL
1,2-Dibromo-3-chloropropane	5.7	BQL
Dibromomethane	5.7	BQL
1,2-Dibromoethane (EDB)	5.7	BQL
1,2-Dichlorobenzene	5.7	BQL
1,3-Dichlorobenzene	5.7	BQL
1,4-Dichlorobenzene	5.7	BQL
trans-1,4-Dichloro-2-butene	5.7	BQL
1,1-Dichloroethane	5.7	BQL
1,1-Dichloroethene	5.7	BQL
1,2-Dichloroethane	5.7	BQL
cis-1,2-Dichloroethene	5.7	BQL
trans-1,2-dichloroethene	5.7	BQL
1,2-Dichloropropane	5.7	BQL
1,3-Dichloropropane	5.7	BQL
2,2-Dichloropropane	5.7	BQL
1,1-Dichloropropene	5.7	BQL
cis-1,3-Dichloropropene	5.7	BQL
trans-1,3-Dichloropropene	5.7	BQL
Dichlorodifluoromethane	5.7	BQL
Diisopropyl ether (DIPE)	5.7	BQL.
Ethylbenzene	5.7	BQL
Hexachlorobutadiene	5.7	BQL
2-Hexanone	5.7	BQL

Reviewed by: MIC

Page 1 of 2

Results for Volatiles by GCMS 8260B/5035

Client Sample ID: MW-2 (11.5-12.0)

Client Project ID: Scotchman #38 (SM #38)

Lab Sample ID: 60511 Lab Project ID: G129-672

Matrix: Soil

%Sollds: 88.5

Date Analyzed: 1/21/03 Analyzed By: RNP Date Collected: 1/9/03

Date Received: 1/10/03 Dilution: 1

Compound	Quantitation	Result
	Limit (ug/KG)	(ug/KG)
lodomethane	5.7	BQL
Isopropylbenzene	5.7	BQL
4-Isopropyitoluene	5.7	BQL
Methylene chloride	23	BQL
4-Methyl-2-pentanone	5.7	BQL
Methyl-tert-butyl ether (MTBE)	5.7	BQL
Naphthalene	5.7	BQL.
n-Propyl benzene	5,7	BQL
Styrene	5.7	BQL
1,1,1,2-Tetrachloroethane	5.7	BQL
1,1,2,2-Tetrachloroethane	5.7	BQL
Tetrachloroethene	5.7	BQL
Toluene	5.7	BQL
1,2,3-Trichlorobenzene	5.7	BQL
1,2,4-Trichlorobenzene	5.7	BQL
Trichloroethene	5,7	BQL
1,1,1-Trichloroethane	5.7	BQL
1,1,2-Trichtoroethane	5.7	BQL
Trichlorofluoromethane	5.7	BQL
1,2,3-Trichloropropane	5.7	BQL
1,2,4-Trimethylbenzene	5.7	BQL
1,3,5-Trimethylbenzene	5.7	BQL
Vinyl chloride	5.7	BQL
m-,p-Xylene	11	BQL
o-Xylene	5.7	BQL

Surrogate Spike Recoveries	Spike Added	Surrogate Result	%Rec
Compound	(ug/KG)	(ug/KG)	76Rec
Bromofluorobenzene	50	49.1	- 98
1,2-Dichloroethane-d4	50	49.3	99
Toluene-d8	50	49.6	99

Comments:

All results are corrected for dilution.

Reviewed by: ML(___

Results for Volatiles by GCMS 8260B/5035

Client Sample ID: MW-2 (14.5-15.0)

Client Project ID: Scotchman #38 (SM #38)

Lab Sample ID: 60512 Lab Project ID: G129-672

Matrix: Soil

%Solids: 94,4

Date Analyzed: 1/22/03 Analyzed By: RNP Date Collected: 1/9/03 Date Received: 1/10/03

Dilution: 1

Compound	Quantitation Limit (ug/KG)	Result (ug/KG)
Acetone	53	BQL
Acrolein	110	BQL
Acrylonitrile	110	BQL
Benzene	5.3	BQL
Bromobenzene	5.3	BQL
Bromochloromethane	5.3	BQL
Bromodichloromethane	5.3	BQL
Bromoform	5.3	BQL
Bromomethane	5.3	BQL
2-Butanone	26	BQL
n-Butylbenzene	5.3	BQL
sec-Butylbenzene	5.3	BQL
tert-Butylbenzene	5.3	BQL
Carbon disulfide	5,3	BQL
Carbon tetrachloride	5.3	BQL
Chlorobenzene	5.3	BQL
Chloroethane	5.3	BQL
Chloroform	5.3	BQL
Chloromethane	5.3	BQL
2-Chlorotoluene	5.3	BQL
4-Chiorotoluene	5.3	BQL
Dibromochloromethane	5.3	BQL
1,2-Dibromo-3-chloropropane	5,3	BQL
Dibromomethane	5.3	BQL
1,2-Dibromoethane (EDB)	5.3	BQL
1,2-Dichlorobenzene	5.3	BQL
1,3-Dichlorobenzene	5.3	BQL
1,4-Dichlorobenzene	5.3	BQL
trans-1,4-Dichloro-2-butene	5.3	BQL
1,1-Dichloroethane 1,1-Dichloroethene	5.3	BQL
1,2-Dichloroethane	5.3 5.3	BQL
cis-1,2-Dichloroethene		BQL
trans-1,2-dichloroethene	5.3 5.3	BQL BQL
1,2-Dichloropropane	5.3	BQL
1,3-Dichloropropane	5.3	BQL
2,2-Dichloropropane	5.3	BQL
1,1-Dichloropropene	5.3	BQL
cis-1,3-Dichloropropene	5.3	BQL
trans-1,3-Dichloropropene	5.3	BQL BQL
Dichlorodifluoromethane	5.3	BQL
Diisopropyl ether (DIPE)	5,3	BQL
Ethylbenzene	5.3	BQL
Hexachlorobutadlene	5.3	BQL BQL
2-Hexanone	5.3	BQL
- i saminaria	J.J	DUL

Reviewed by: M/C

Results for Volatiles by GCMS 8260B/5035

Client Sample ID: MW-2 (14.5-15.0) Client Project ID: Scotchman #38 (SM #38)

Lab Sample ID: 60512 Lab Project ID: G129-672

Matrix: Soil

%Sollds: 94,4

Date Analyzed: 1/22/03 Analyzed By: RNP Date Collected: 1/9/03

Date Collected: 1/9/03 Date Received: 1/10/03

Dilution: 1

Compound	Quantitation	Result
4)	Limit (ug/KG)	(ug/KG)
lodomethane	5.3	BQL
Isopropylbenzene	5.3	BQL
4-Isopropyltoluene	5.3	BQL
Methylene chloride	21	BQL
4-Methyl-2-pentanone	5.3	BQL
Methyl-tert-butyl ether (MTBE)	5.3	BQL
Naphthalene	5.3	BQL.
n-Propyl benzene	5.3	BQL
Styrene	5.3	BQL.
1,1,1,2-Tetrachloroethane	5.3	BQL
1,1,2,2-Tetrachloroethane	5.3	BQL
Tetrachloroethene	5.3	BQL
Toluene	5.3	BQL
1,2,3-Trichiorobenzene	5.3	BQL
1,2,4-Trichlorobenzene	5.3	BQL
Trichloroethene	5,3	BQL
1,1,1-Trichloroethane	5.3	BQL
1,1,2-Trichloroethane	5.3	BQL
Trichlorofluoromethane	5.3	BQL
1,2,3-Trichloropropane	5.3	BQL
1,2,4-Trimethylbenzene	5.3	BQL
1,3,5-Trimethylbenzene	5.3	BQL
Vinyl chloride	5.3	BQL
m-,p-Xylene	11	BQL
o-Xylene	5.3	BQL

Surrogate Spike Recoveries	Spike	Surrogate	
	Added	Result	%Rec
Compound	(ug/KG)	(ug/KG)	
Bromofluorobenzene	50	50,4	101
1,2-Dichloroethane-d4	50	51.4	103
Toluene-d8	50	50.2	100

Comments:

All results are corrected for dilution.

Reviewed by: MIC

Results for Volatiles by GCMS 8260B/5035

Client Sample ID: MW-2 (21.0-21.5) Client Project ID: Scotchman #38 (SM #38)

Lab Sample ID: 60513 Lab Project ID: G129-672

Matrix: Soil %Solids: 88.8

Date Analyzed: 1/21/03 Analyzed By: RNP Date Collected: 1/9/03 Date Received: 1/10/03

Dilution: 1

Compound	Quantitation	Result
Acetone	Limit (ug/KG) 56	(ug/KG)
Acrolein	110	BQL
Acrylonitrile	110	BQL BQL
Benzene	5.6	BQL BQL
Bromobenzene	5.6	BQL
Bromochloromethane	5.6	BQL
Bromodichloromethane	5.6	BQL
Bromoform	5.6	BQL
Bromomethane	5.6	BQL
2-Butanone	28	BQL
n-Butylbenzene	5.6	BQL
sec-Butylbenzene	5.6	BQL.
tert-Butylbenzene	5.6	BQL
Carbon disulfide	5.6	BQL
Carbon tetrachloride	5.6	BQL
Chlorobenzene	5.6	BQL
Chloroethane	5.6	BQL
Chloroform	5.6	BQL
Chloromethane	5.6	BQL
2-Chlorotoluene	5.6	BQL
4-Chlorotoluene	5.6	BQL
Dibromochloromethane	5.6	BQL
1,2-Dibromo-3-chloropropane	5.6	BQL
Dibromomethane	5.6	BQL
1,2-Dibromoethane (EDB)	5.6	BQL
1.2-Dichlorobenzene	5. 6	BQL
1,3-Dichlorobenzene	5.6	BQL
1,4-Dichlorobenzene	5.6	BQL
trans-1,4-Dichloro-2-butene	5.6	BQL
1,1-Dichloroethane	5.6	BQL
1,1-Dichloroethene	5.6	BQL
1,2-Dichloroethane	5.6	BQL
cis-1,2-Dichloroethene	5.6	BQL
trans-1,2-dichloroethene	5,6	BQL
1,2-Dichloropropane	5,6	BQL
1,3-Dichloropropane	5.6	BQL
2,2-Dichloropropane	5.6	BQL
1,1-Dichloropropene	5.6	BQL
cis-1,3-Dichloropropene	5,6	BQL
trans-1,3-Dichloropropene	5.6	BQL
Dichlorodifluoromethane	5.6	BQL
Dilsopropyl ether (DIPE)	5.6	BQL
Ethylbenzene	5.6	BQL
Hexachlorobutadiene	5.6	BQL
2-Hexanone	5.6	BQL

Reviewed by: MILC

Results for Volatiles by GCMS 8260B/5035

Client Sample ID: MW-2 (21.0-21.5)

Client Project ID: Scotchman #38 (SM #38)

Lab Sample ID: 60513 Lab Project ID: G129-672

Matrix: Soil

%Solids: 88.8

Date Analyzed: 1/21/03 Analyzed By: RNP

Date Collected: 1/9/03
Date Received: 1/10/03

Dilution: 1

Compound	Quantitation	Result
	Limit (ug/KG)	(ug/KG)
Iodomethane	5.6	BQL
Isopropylbenzene	5.6	BQL
4-Isopropyltoluene	5.6	BQL
Methylene chloride	23	BQL
4-Methyl-2-pentanone	5.6	BQL
Methyl-tert-butyl ether (MTBE)	5.6	BQL
Naphthalene	5.6	BQL
n-Propyl benzene	5. 6	BQL
Styrene	5.6	BQL
1,1,1,2-Tetrachloroethane	5.6	BQL
1,1,2,2-Tetrachloroethane	5.6	BQL
Tetrachloroethene	5,6	BQL
Toluene	5.6	BQL
1,2,3-Trichlorobenzene	5.6	BQL
1,2,4-Trichlorobenzene	5.6	BQL
Trichloroethene	5.6	BQL
1,1,1-Trichloroethane	5.6	BQL
1,1,2-Trichloroethane	5.6	BQL
Trichlorofluoromethane	5.6	BQL
1,2,3-Trichloropropane	5.6	BQL
1,2,4-Trimethylbenzene	5. 6	BQL
1,3,5-Trimethylbenzene	5. 6	BQL
Vinyl chloride	5.6	BQL
m-,p-Xylene	11	BQL.
o-Xylene	5.6	BQL

Surrogate Spike Recoveries	Spike	Surrogate	
	Added	Result	%Rec
Compound	(ug/KG)	(ug/KG)	
Bromofluorobenzene	50	49.7	99
1,2-Dichloroethane-d4	50	50.9	102
Toluene-d8	50	49.9	100

Comments:

All results are corrected for dilution.

Reviewed by: MCC

Page 2 of 2

Results for Volatiles by GCMS 8260B/5035

Client Sample ID: MW-2 (27-27.5)

Client Project ID: Scotchman #38 (SM #38)

Lab Sample ID: 60514 Lab Project ID: G129-672

Matrix: Soil %Solids: 88.4

Date Analyzed: 1/21/03 Analyzed By: RNP Date Collected: 1/9/03 Date Received: 1/10/03

Dilution: 1

Compound	Quantitation	Result
	Limit (ug/KG)	(ug/KG)
Acetone	57	BQL
Acrolein	110	BQL
Acrylonitrile	110	BQL
Benzene	5.7	BQL
Bromobenzene	5.7	BQL
Bromochloromethane	5.7	BQL
Bromodichloromethane	5.7	BQL
Bromoform	5.7	BQL
Bromomethane	5.7	BQL
2-Butanone	28	BQL
n-Butylbenzene	5.7	BQL
sec-Butylbenzene	5.7	BQL
tert-Butylbenzene	5.7	BQL
Carbon disulfide	5.7	BQL
Carbon tetrachloride	5.7	BQL
Chlorobenzene	5.7	BQL
Chloroethane	5.7	BQL
Chloroform	5.7	BQL
Chloromethane	5.7	BQL
2-Chlorotoluene	5.7	BQL
4-Chlorotoluene	5.7	BQL
Dibromochloromethane	5.7	BQL
1,2-Dibromo-3-chloropropane	5.7	BQL
Dibromomethane	5.7	BQL
1,2-Dibromoethane (EDB)	5.7	BQL
1,2-Dichlorobenzene	5.7	BQL
1,3-Dichlorobenzene	5.7	BQL
1,4-Dichlorobenzene	5.7	BQL
trans-1,4-Dichloro-2-butene	5.7	BQL
1,1-Dichloroethane	5.7	BQL
1,1-Dichloroethene	5.7	BQL
1,2-Dichloroethane	5.7	BQL
cis-1,2-Dichloroethene	5.7	BQL
trans-1,2-dichloroethene	5.7	BQL
1,2-Dichloropropane	5.7	BQL
1,3-Dichloropropane	5.7	BQL
2,2-Dichloropropane	5.7	BQL
1,1-Dichloropropene	5.7	BQL
cis-1,3-Dichloropropene	5.7	BQL
trans-1,3-Dichloropropene	5.7	BQL
Dichlorodifluoromethane	5.7	BQL
Diisopropyl ether (DIPE) Ethylbenzene	5.7	BQL
Hexachlorobutadiene	5.7	BQL
2-Hexanone	5.7	BQL
4-1 IEXANUNE	5.7	BQL

Reviewed by: Mr e

Results for Volatiles by GCMS 8260B/5035

Client Sample ID: MW-2 (27-27.5)

Client Project ID: Scotchman #38 (SM #38)

Lab Sample ID: 60514 Lab Project ID: G129-672

Matrix: Soll

%Solids: 88.4

Date Analyzed: 1/21/03 Analyzed By: RNP Date Collected: 1/9/03

Date Collected: 1/9/03 Date Received: 1/10/03

Dilution: 1

Compound	Quantitation	Result
	Llmit (ug/KG)	(ug/KG)
lodomethane	5.7	BQL
lsopropy i benzene	5.7	BQL
4-Isopropyltoluene	5.7	BQL
Methylene chloride	23	BQL
4-Methyl-2-pentanone	5.7	BQL
Methyl-tert-butyl ether (MTBE)	5,7	BQL
Naphthalene	5.7	BQL
n-Propyl benzene	5.7	BQL.
Styrene	5.7	BQL
1,1,1,2-Tetrachloroethane	5.7	BQL
1,1,2,2-Tetrachloroethane	5.7	BQL
Tetrachloroethene	5.7	BQL
Toluene	5.7	BQL
1,2,3-Trichlorobenzene	5.7	BQL
1,2,4-Trichlorobenzene	5.7	BQL
Trichloroethene	5.7	BQL
1,1,1-Trichloroethane	5.7	BQL
1,1,2-Trichloroethane	5.7	BQL
Trichlorofluoromethane	5.7	BQL
1,2,3-Trichloropropane	5.7	BQL
1,2,4-Trimethylbenzene	5.7	BQL
1,3,5-Trimethylbenzene	5.7	BQL
Vinyl chloride	5.7	BQL
m-,p-Xylene	1 1	BQL
o-Xylene	5.7	BQL.

Surrogate Spike Recoveries	Spike Added	Surrogate Result	%Rec
Compound	(ug/KG)	(ug/KG)	741100
Bromofluorobenzene	50	49.9	100
1,2-Dichloroethane-d4	50	50.0	100
Toluene-d8	50	49.9	100

Comments:

All results are corrected for dilution.

Reviewed by: MLC

Results for Volatiles by GCMS 8260B/5035

Client Sample ID: MW-2 (38-38.5)

Client Project ID: Scotchman #38 (SM #38)

Lab Sample ID: 60515 Lab Project ID: G129-672

Matrix: Soll %Solids: 90.6

Date Analyzed: 1/22/03 Analyzed By: RNP Date Collected: 1/9/03 Date Received: 1/10/03

Dilution: 1

Compound	Quantitation	Result
	Limit (ug/KG)	(ug/KG)
Acelone	55	BQL
Acrolein	110	BQL
Acrylonitrile	110	BQL
Benzene	5.5	BQL
Bromobenzene	5.5	BQL
Bromochloromethane	5.5	BQL
Bromodichloromethane	5.5	BQL.
Bromoform	5.5	BQL
Bromomethane	5.5	BQL.
2-Butanone	28	BQL
n-Butylbenzene	5.5	BQL
sec-Butylbenzene	5.5	BQL
tert-Butylbenzene	5.5	BQL
Carbon disulfide	5.5	BQL
Carbon tetrachloride	5.5	BQL
Chlorobenzene	5.5	BQL
Chloroethane	5.5	BQL
Chloroform	5.5	BQL
Chloromethane	5.5	BQL
2-Chlorotoluene	5.5	BQL
4-Chlorotoluene	5.5	BQL
Dibromochloromethane	5.5	BQL
1,2-Dibromo-3-chloropropane	5.5	BQL
Dibromomethane	5.5	BQL
1,2-Dibromoethane (EDB)	5.5	BQL
1,2-Dichlorobenzene	5.5	BQL
1,3-Dichlorobenzene	5.5	BQL
1,4-Dichlorobenzene	5.5	BQL
trans-1,4-Dichloro-2-butene	5.5	BQL
1,1-Dichloroethane	5.5	BQL
1,1-Dichloroethene	5.5	BQL
1,2-Dichloroethane	5.5	BQL
cis-1,2-Dichloroethene	5.5	BQL
trans-1,2-dichloroethene	5.5	BQL
1,2-Dichloropropane	5,5	BQL
1,3-Dichloropropane	5,5	BQL
2,2-Dichloropropane	5.5	BQL
1,1-Dichloropropene	5.5	BQL
cis-1,3-Dichloropropene	5.5	BQL
trans-1,3-Dichloropropene	5.5	BQL
Dichlorodifluoromethane	5.5	BQL
Diisopropyl ether (DIPE) Ethylbenzene	5.5	BQL
Emyloenzene Hexachlorobutadiene	5.5	BQL
2-Hexanone	5.5	BQL
AT IONATIONE	5.5	BQL

Flags: BQL = Below Quantitation Limit

Reviewed by: hac

Page 1 of 2

Results for Volatiles by GCMS 8260B/5035

Client Sample ID: MW-2 (38-38.5)

Client Project ID: Scotchman #38 (SM #38)

Lab Sample ID: 60515 Lab Project ID: G129-672

Matrix: Soll %Solids: 90.6

Date Analyzed: 1/22/03 Analyzed By: RNP Date Collected: 1/9/03 Date Received: 1/10/03

Dilution: 1

Compound	Quantitation	Result
	Limit (ug/KG)	(ug/KG)
lodomethane	5.5	BQL
Isopropylbenzene	5.5	BQL
4-Isopropyltoluene	5.5	BQL
Methylene chloride	22	BQL
4-Methyl-2-pentanone	5.5	BQL,
Methyl-tert-butyl ether (MTBE)	5.5	BQL
Naphthalene	5.5	BQL
n-Propyl benzene	5,5	BQL
Styrene	5,5	BQL
1,1,1,2-Tetrachloroethane	5.5	BQL
1,1,2,2-Tetrachloroethane	5.5	BQL
Tetrachloroethene	5.5	BQL
Toluene	5.5	BQL
1,2,3-Trichlorobenzene	5.5	BQL
1,2,4-Trichlorobenzene	5.5	BQL
Trichloroethene	5,5	BQL
1,1,1-Trichloroethane	5.5	BQL
1,1,2-Trichloroethane	5.5	BQL
Trichlorofluoromothane	5.5	BQL
1,2,3-Trichloropropane	5.5	BQL
1,2,4-Trimethylbenzene	5.5	BQL
1,3,5-Trimethylbenzene	5.5	BQL
Vinyl chloride	5.5	BQL
m-,p-Xylene	11	BQL
o-Xylene	5.5	BQL

Surrogate Spike Recoveries	Spike Added	Surrogate Rosult	%Rec
Compound	(ug/KG)	(ug/KG)	Artec
Bromofluorobenzene	50	48.9	98
1,2-Dichloroethane-d4	50	49.2	98
Toluene-d8	50	49.8	100

Comments:

All results are corrected for dilution.

Reviewed by: MAC

VPH (Aliphatics/Aromatics) Laboratory Reporting Form

Client Name: Delta Environmental Consultants

Project Name: Scotchman #38 (SM #38)

Sample Information and Analytical Results	
Sample Identification	MW-1 (2.5-3.0)
Sample Matrix	Soil
Collection Option (for Soil)*	3
Date Collected	01/09/03
Date Received	01/10/03
Date Extracted	01/09/03
Date Analyzed	01/15/03
Dry Weight	88
Dilution Factor	1
C ₅ -C ₈ Aliphatics**	< 10 (mg/Kg)
C ₉ -C ₁₂ Aliphatics**	< 10 (mg/Kg)
C ₉ -C ₁₀ Aromatics**	< 10 (mg/Kg)
Surrogate % Recovery - PID	79
Surrogate % Recovery - FID	98

^{* =} Option 1 = Established fill line on vial, Option 2 = Sampling Device/Brand, or Option 3 = Field weight of soil.

Lab Info: G129-672-60504

Reviewed By: __mR -

^{** =} Excludes any surrogates or internal standards.

VPH (Aliphatics/Aromatics) Laboratory Reporting Form

Client Name: Delta Environmental Consultants
Project Name: Scotchman #38 (SM #38)

Sample Information and	Analytical Results
Sample Identification	MVV-1 (8.0-8.5)
Sample Matrix	Soil
Collection Option (for Soil)*	3
Date Collected	01/09/03
Date Received	01/10/03
Date Extracted	01/09/03
Date Analyzed	01/15/03
Dry Weight	86
Dilution Factor	1
C ₅ -C ₈ Aliphatics**	< 10 (mg/Kg)
C ₉ -C ₁₂ Aliphatics**	< 10 (mg/Kg)
C ₉ -C ₁₀ Aromatics**	< 10 (mg/Kg)
Surrogate % Recovery - PID	80
Surrogate % Recovery - FID	88

^{* =} Option 1 = Established fill line on vial, Option 2 = Sampling Device/Brand, or Option 3 = Field weight of soil.

Lab Info: G129-672-60505

Reviewed By: mr.(

^{** =} Excludes any surrogates or internal standards.

VPH (Aliphatics/Aromatics) Laboratory Reporting Form

Client Name: Delta Environmental Consultants
Project Name: Scotchman #38 (SM #38)

Sample Information and Analytical Results	
Sample Identification	MW-1 (13-13.5)
Sample Matrix	Soil
Collection Option (for Soil)*	3
Date Collected	01/09/03
Date Received	01/10/03
Date Extracted	01/09/03
Date Analyzed	01/15/03
Dry Weight	91
Dilution Factor	1
C ₅ -C ₈ Aliphatics**	< 10 (mg/Kg)
C ₉ -C ₁₂ Aliphatics**	< 10 (mg/Kg)
C ₉ -C ₁₀ Aromatics**	< 10 (mg/Kg)
Surrogate % Recovery - PID	87
Surrogate % Recovery - FID	96

^{* =} Option 1 = Established fill line on vial, Option 2 = Sampling Device/Brand, or Option 3 = Field weight of soil.

Lab Info: G129-672-60506

Reviewed By: _MKC__

^{** =} Excludes any surrogates or internal standards.

VPH (Aliphatics/Aromatics) Laboratory Reporting Form

Client Name: Delta Environmental Consultants
Project Name: Scotchman #38 (SM #38)

Sample Information and Analytical Results	
Sample Identification	MW-1 (17-17.5)
Sample Matrix	Soil
Collection Option (for Soil)*	3
Date Collected	01/09/03
Date Received	01/10/03
Date Extracted	01/09/03
Date Analyzed	01/15/03
Dry Weight	96
Dilution Factor	1
C ₅ -C ₈ Aliphatics**	< 10 (mg/Kg)
C ₉ -C ₁₂ Aliphatics**	< 10 (mg/Kg)
C ₉ -C ₁₀ Aromatics**	< 10 (mg/Kg)
Surrogate % Recovery - PID	85
Surrogate % Recovery - FID	96

^{* =} Option 1 = Established fill line on vial, Option 2 = Sampling Device/Brand, or Option 3 = Field weight of soil.

Lab Info: G129-672-60507

Reviewed By: MAC

^{** =} Excludes any surrogates or internal standards.

VPH (Aliphatics/Aromatics) Laboratory Reporting Form

Client Name: Delta Environmental Consultants
Project Name: Scotchman #38 (SM #38)

Sample Information and Analytical Results	
Sample Identification	MW-1 (25-25.5)
Sample Matrix	Soil
Collection Option (for Soil)*	3
Date Collected	01/09/03
Date Received	01/10/03
Date Extracted	01/09/03
Date Analyzed	01/15/03
Dry Weight	89
Dilution Factor	1
C ₅ -C ₈ Aliphatics**	< 10 (mg/Kg)
C ₉ -C ₁₂ Aliphatics**	< 10 (mg/Kg)
C ₉ -C ₁₀ Aromatics**	< 10 (mg/Kg)
Surrogate % Recovery - PID	87
Surrogate % Recovery - FID	94

^{* =} Option 1 = Established fill line on vial. Option 2 = Sampling Device/Brand, or Option 3 = Field weight of soil.

Lab Info: G129-672-60508

Reviewed By: _MAC

^{** =} Excludes any surrogates or internal standards.

VPH (Aliphatics/Aromatics) Laboratory Reporting Form

Client Name: Delta Environmental Consultants
Project Name: Scotchman #38 (SM #38)

Sample Information and	Analytical Results
Sample Identification	MW-1 (35-35.5)
Sample Matrix	Soil
Collection Option (for Soil)*	3
Date Collected	01/09/03
Date Received	01/10/03
Date Extracted	01/09/03
Date Analyzed	01/15/03
Dry Weight	89
Dilution Factor	1
C ₅ -C ₈ Aliphatics**	< 10 (mg/Kg)
C ₉ -C ₁₂ Aliphatics**	< 10 (mg/Kg)
C ₉ -C ₁₀ Aromatics**	< 10 (mg/Kg)
Surrogate % Recovery - PID	87
Surrogate % Recovery - FID	94

^{* =} Option 1 = Established fill line on vial, Option 2 = Sampling Device/Brand, or Option 3 = Field weight of soil.

Lab Info: G129-672-60509

Reviewed By: MAC

^{** =} Excludes any surrogates or internal standards.

VPH (Aliphatics/Aromatics) Laboratory Reporting Form

Client Name: Delta Environmental Consultants
Project Name: Scotchman #38 (SM #38)

Sample Information and Analytical Results	
Sample Identification	MW-1 (43.5-44)
Sample Matrix	Soil
Collection Option (for Soil)*	3
Date Collected	01/09/03
Date Received	01/10/03
Date Extracted	01/09/03
Date Analyzed	01/15/03
Dry Weight	91
Dilution Factor	1
C ₅ -C ₈ Aliphatics**	< 10 (mg/Kg)
C ₉ -C ₁₂ Aliphatics**	< 10 (mg/Kg)
C ₉ -C ₁₀ Aromatics**	< 10 (mg/Kg)
Surrogate % Recovery - PID	85
Surrogate % Recovery - FID	93

^{* =} Option 1 = Established fill line on vial, Option 2 = Sampling Device/Brand, or Option 3 = Field weight of soil.

Lab Info: G129-672-60510

Reviewed By: MRC

^{** =} Excludes any surrogates or internal standards.

VPH (Aliphatics/Aromatics) Laboratory Reporting Form

Client Name: Delta Environmental Consultants
Project Name: Scotchman #38 (SM #38)

Sample Information an	d Analytical Results
Sample Identification	MW-2 (11.5-12.0)
Sample Matrix	Soil
Collection Option (for Soil)*	3
Date Collected	01/09/03
Date Received	01/10/03
Date Extracted	01/09/03
Date Analyzed	01/15/03
Dry Weight	88
Dilution Factor	1
C ₅ -C ₈ Aliphatics**	< 10 (mg/Kg)
C ₉ -C ₁₂ Aliphatics**	< 10 (mg/Kg)
C ₉ -C ₁₀ Aromatics**	< 10 (mg/Kg)
Surrogate % Recovery - PID	85
Surrogate % Recovery - FID	92

^{* =} Option 1 = Established fill line on vial, Option 2 = Sampling Device/Brand, or Option 3 = Field weight of soil.

Lab Info: G129-672-60511

Reviewed By: __w/_C_

^{** =} Excludes any surrogates or Internal standards.

VPH (Aliphatics/Aromatics) Laboratory Reporting Form

Client Name: Delta Environmental Consultants

Project Name: Scotchman #38 (SM #38)

Sample Information and Analytical Results	
Sample Identification	MW-2 (14.5-15.0)
Sample Matrix	Soil
Collection Option (for Soil)*	3
Date Collected	01/09/03
Date Received	01/10/03
Date Extracted	01/09/03
Date Analyzed	01/15/03
Dry Weight	94
Dilution Factor	1
C ₅ -C ₈ Aliphatics**	< 10 (mg/Kg)
C ₉ -C ₁₂ Aliphatics**	< 10 (mg/Kg)
C ₉ -C ₁₀ Aromatics**	< 10 (mg/Kg)
Surrogate % Recovery - PID	84
Surrogate % Recovery - FID	91

^{* =} Option 1 = Established fill line on vial, Option 2 = Sampling Device/Brand, or Option 3 = Field weight of soil.

Lab Info: G129-672-60512

Reviewed By: MLC

^{** =} Excludes any surrogates or internal standards.

VPH (Aliphatics/Aromatics) Laboratory Reporting Form

Client Name: Delta Environmental Consultants
Project Name: Scotchman #38 (SM #38)

Sample Information and	Analytical Results
Sample Identification	MW-2 (21.0-21.5)
Sample Matrix	Soil
Collection Option (for Soil)*	3
Date Collected	01/09/03
Date Received	01/10/03
Date Extracted	01/09/03
Date Analyzed	01/15/03
Dry Weight	89
Dilution Factor	1
C ₅ -C ₈ Aliphatics**	< 10 (mg/Kg)
C ₉ -C ₁₂ Aliphatics**	< 10 (mg/Kg)
C ₉ -C ₁₀ Aromatics**	< 10 (mg/Kg)
Surrogate % Recovery - PID	84
Surrogate % Recovery - FID	90

^{* =} Option 1 = Established fill line on vial, Option 2 = Sampling Device/Brand, or Option 3 = Field weight of soil.

Lab Info: G129-672-60513

Reviewed By: www.

^{** =} Excludes any surrogates or Internal standards.

VPH (Aliphatics/Aromatics) Laboratory Reporting Form

Client Name: Delta Environmental Consultants
Project Name: Scotchman #38 (SM #38)

Sample Information and	l Analytical Results
Sample Identification	MW-2 (27-27.5)
Sample Matrix	Soil
Collection Option (for Soil)*	3
Date Collected	01/09/03
Date Received	01/10/03
Date Extracted	01/09/03
Date Analyzed	01/15/03
Dry Weight	88
Dilution Factor	1
C ₅ -C ₈ Aliphatics**	< 10 (mg/Kg)
C ₉ -C ₁₂ Aliphatics**	< 10 (mg/Kg)
C ₉ -C ₁₀ Aromatics**	< 10 (mg/Kg)
Surrogate % Recovery - PID	87
Surrogate % Recovery - FID	93

^{* =} Option 1 = Established fill line on vial, Option 2 = Sampling Device/Brand, or Option 3 = Field weight of soil.

Lab Info: G129-672-60514

Reviewed By: __w+C__

^{** =} Excludes any surrogates or internal standards.

VPH (Aliphatics/Aromatics) Laboratory Reporting Form

Client Name: Delta Environmental Consultants
Project Name: Scotchman #38 (SM #38)

Sample Information and	Analytical Results
Sample Identification	MW-2 (38-38.5)
Sample Matrix	Soil
Collection Option (for Soil)*	3
Date Collected	01/09/03
Date Received	01/10/03
Date Extracted	01/09/03
Date Analyzed	01/15/03
Dry Weight	91
Dilution Factor	1
C ₅ -C ₈ Aliphatics**	< 10 (mg/Kg)
C ₉ -C ₁₂ Aliphatics**	< 10 (mg/Kg)
C ₉ -C ₁₀ Aromatics**	< 10 (mg/Kg)
Surrogate % Recovery - PID	87
Surrogate % Recovery - FID	93

^{* =} Option 1 = Established fill line on vial, Option 2 = Sampling Device/Brand, or Option 3 = Field weight of soil.

Lab Info: G129-672-60515

Reviewed By: mLC

^{** =} Excludes any surrogates or internal standards.

Attachment 2

VPH Laboratory Reporting Form

Callbration and QA/QC Information

FID Initial Calibration Date:

12/26/02

PID Initial Calibration Date:

12/26/02

Calibration Ranges and Limits

Range		1DL		VIL.		RL
Range	(µg/L)	(mg/Kg)	(µg/L)	(mg/Kg)	(µg/L)	(mg/Kg)
C ₅ -C ₈ Aliphatics	9.3	0.41	29,4	1.3	100	10
C ₉ -C ₁₂ Aliphatics	7.9	0.3	25.2	0.97	100	10
C ₀ -C ₁₀ Aromatics	0.5	0.04	1.5	0.14	100	10

Calibration Concentration Levels

Range	L ε (μg/L)	vels (mg/Kg)	%RSD or CCC	Method of Quantitation
C ₅ ∼C ₈ Aliphatics	20 80 200 800 2000	2 8 20 80 200	4.0	Calibration Factor
C₀-C₁₂ Aliphatics	15 60 150 600 1500	1.5 6 15 60 150	12.3	Calibration Factor
C ₀ -C ₁₀ Aromatics	32.5 130 325 1300 3250	3.25 13 32.5 130 325	11.3	Calibration Factor

Calibration Check Date:

01/14/03

Calibration Check

Range	Lε (μg/L.)	evels (mg/Kg)	RPD
C ₅ -C ₈ Aliphatics	200	20	23,5
C ₆ -C ₁₂ Aliphatics	150	15	16.1
C ₉ -C ₁₀ Aromatics	325	32.5	8.9

MDL = Method Detection Limit

RPD = Relative Percent Difference

ML = Minimum Limit

%RSD = Percent Relative Standard Deviation

RL = Reportable Limit

CCC = Correlation Coefficient of Curve

Reviewed By: MRC

Attachment 2 VPH Laboratory Reporting Form

Calibration and QA/QC Information

FID Initial Calibration Date:

12/26/02

PID Initial Calibration Date:

12/26/02

Calibration Ranges and Limits

Range	N	IDL T	1	ML		RL
	(µg/L)	(mg/Kg)	(µg/L)	(mg/Kg)	(µg/L)	(mg/Kg)
C ₅ -C ₈ Aliphatics	9.3	0.41	29.4	1.3	100	10
C ₉ -C ₁₂ Aliphatics	7.9	0.3	25.2	0.97	100	10
C ₉ -C ₁₀ Aromatics	0.5	0.04	1.5	0.14	100	10

Calibration Concentration Levels

Range	Le (µg/L)	evels (mg/Kg)	%RSD or CCC	Method of Quantitation
	20	2		
C ₅ -C ₈	80	8		
Aliphatics	200	20	4.0	Calibration Factor
	800	80		
	2000	200		
	15	1.5		
C ₉ -C ₁₂	60	6		
Aliphatics	150	15	12.3	Calibration Factor
	600	60		
	1500	150		
_	32.5	3.25		
C ₉ -C ₁₀	130	13	,	
Aromatics	325	32.5	11.3	Calibration Factor
,	1300	130		
	3250	325		

Calibration Check Date:

01/15/03

Calibration Check

Range	Le (µg/L)	evels (mg/Kg)	RPD
C ₅ -C ₈ Aliphatics	200	20	9.3
C ₀ -C ₁₂ Aliphatics	150	15	16.1
C ₉ -C ₁₀ Aromatics	325	32.5	2.3

MDL = Method Detection Limit

ML ≈ Minimum Limit

RL = Reportable Limit

RPD = Relative Percent Difference

%RSD = Percent Relative Standard Deviation

CCC = Correlation Coefficient of Curve

Reviewed By: WCC

PARADIGM ANALYTICAL LAROPATOPIES INC	TCAL LARORAT	OPTEC INC			
2627 Northchase Parkway SE, Wilmington, NC 28405	ay SE, Wilmington,	Ş	Chain-of Custody Record & Analytical Request	Analytical Request	97898 #303
1 100-530-1303 FAA: (910)-530-1357	FAA: (910)-330-13	25/			Page of 2
Client: Delta	Pr	Project ID: Scotch wan #38	(SM #38) Date:	-9-03	
Address:		Contact: B. Licure	ιΛ	Stendorel]
Address:		Phone:	X	1200-200	
Quote #:		Fax:	P.O. Number:		Invoice To-
		Preservatives	Analyses		Commenter
Sample ID Da	Date Time Matrix				Please specify any special reporting requirements
		978	795 % Hd.N		6124-672
MW-[(2,5-3,0) [-9	1-9-63 6416 501	7			
Mu-1 (8.0-8.15)	6423				
MW-1 (13-13.5)	0330	7			
(2.51-F) -wM	OHEO	J	1 7		
MW- (25-255)	03.60	3			
MW-1 (35.355)	1033	3			
Min-1 (43,544)	1107	<u>1</u>			
Mw-2 (115-124)	1200	h			
MW-2 (145-15.0)	1210				
MW-2 (210-215)					
Kelinquished By	Date Time	e Received By	Date Time	Temperature	State Certification Requested
Wen My taken	1-10-03-08-17 Fa	7 Cabook 16Cm	1/10/03 8:20	1.6, 3.6 NC	1 ~ 1
		2		2(26)	
					TERMS AND CONDITIONS
	ĺ		ODICINAL		

The second second

PARADIGM ANALYTICAL LABORATORIES, INC. 2627 Northchase Parkway SE, Wilmington, NC 28405 Phone: (910)-350-1903 FAX: (910)-350-1557	AL LABORATC SE, Wilmington, I AX: (910)-350-15.	ORIES, INC. NC 28405 57	Chain-of Custody Reco	Chain-of Custody Record & Analytical Request	C 0.5 (2) #200
Client: Della	Pro	Project ID: 50 tchman #38		1-9-02	Page 7 of 2
Address:)	Contact:	ITHAR	ound: Standard	Report To: Use 1 rd
Onote #:		Phone:	Job Number	Job Number: XOLUC 057	
		Fax:	P.O. Number:	•	Invoice To:
10000000000000000000000000000000000000		Preservatives	Ar	Analyses	П
Sample ID Date	Time Matrix		5P7576 HAN 0928		Please specify any special reporting requirements
MW-262718 1-9,03 1725 501	3 1725 501		, -		7/0 1-10
MW-2(3825,5)[-9-03	1 1245 SOIL		,		
			-		
Relinquished By	Date Time 1-10-63 08/7	Received By	Date Mules	Temperature 4	\$ \
:				 -	7
					SEE REVERSE FOR TERMS AND CONDITIONS

la company de la

.....

Results for Volatiles

by GC 601

Client Sample ID: MW-1

Client Project ID: Scotchman #38

Analyzed By: JTF
Date Collected: 2/10/03

Lab Sample ID: 63066

Date Collected, 2/10/

Lab Sample ID. 03000

Date Received: 2/11/03

Lab Project ID: G129-688

Matrix: Water

Analyte	Result ug/L	Report Limit ug/L	Dilution Factor	Date Analyzed
Bromodichloromethane	BQL	1.0	1	2/13/03
Bromoform	BQL	2.0	1	2/13/03
Bromomethane	BQL	1.0	1	2/13/03
Carbon tetrachloride	BQL	1.0	1	2/13/03
Chlorobenzene	BQL	1.0	1	2/13/03
Chloroethane	BQL	1.0	1	2/13/03
Chloroform	BQL	1.0	1	2/13/03
Chloromethane	BQL	1.0	1	2/13/03
Dibromochloromethane	BQL	1.0	1	2/13/03
1,2-Dibromoethane (EDB)	BQL	1.0	1	2/13/03
1,2-Dichlorobenzene	BQL	1.0	1	2/13/03
1,3-Dichlorobenzene	BQL	1.0	1	2/13/03
1,4-Dichlorobenzene	BQL	1.0	1	2/13/03
1,1-Dichloroethane	BQL	1.0	1	2/13/03
1,2-Dichloroethane	BQL	1.0	1	2/13/03
1,1-Dichloroethene	BQL	1.0	1	2/13/03
cis-1,2-Dichloroethene	BQL	1.0	1	2/13/03
trans-1,2-Dichloroethene	BQL	1.0	1	2/13/03
1,2-Dichloropropane	BQL	1.0	1	2/13/03
cis-1,3-Dichloropropene	BQL	1.0	1	2/13/03
trans-1,3-Dichloropropene	BQL	1.0	1	2/13/03
Methylene Chloride	BQL	5.0	1	2/13/03
1,1,2,2-Tetrachloroethane	BQL	1.0	1	2/13/03
Tetrachloroethene	BQL	1.0	1	2/13/03
1,1,1-Trichloroethane	BQL	1.0	1	2/13/03
1,1,2-Trichloroethane	BQL	1.0	1	2/13/03
Trichloroethene	BQL	1.0	1	2/13/03
Trichlorofluoromethane	BQL	1.0	1	2/13/03
Vinyl Chloride	BQL	1.0	1	2/13/03
Surrogate Spike Recoveries		Spike	Spike	Percent
		Added	Result	Recovery
1,4-Dichlorobutane		40	40.2	100

Comments:

All values corrected for dilution. BQL = Below quantitation limit.

Reviewed By:

Results for Volatiles

by GC 601

Client Sample ID: MW-2 Client Project ID: Scotchman #38

Lab Sample ID: 63067

Lab Project ID: G129-688

Analyzed By: JTF

Date Collected: 2/10/03

Date Received: 2/11/03

Matrix: Water

Analyte	Result ug/L	Report Limit ug/L	Dilution Factor	Date Analyzed
Bromodichloromethane	BQL	1.0	1	2/12/03
Bromoform	BQL	2.0	1	2/12/03
Bromomethane	BQL	1.0	1	2/12/03
Carbon tetrachloride	BQL	1.0	1	2/12/03
Chlorobenzene	BQL	1.0	1	2/12/03
Chloroethane	BQL	1.0	1	2/12/03
Chloroform	BQL.	1.0	1	2/12/03
Chloromethane	BQL	1.0	1	2/12/03
Dibromochloromethane	BQL	1.0	1	2/12/03
1,2-Dibromoethane (EDB)	BQL	1.0	1	2/12/03
1,2-Dichlorobenzene	BQL	1.0	1	2/12/03
1,3-Dichlorobenzene	BQL	1.0	1	2/12/03
1,4-Dichlorobenzene	BQL	1.0	1	2/12/03
1,1-Dichloroethane	BQL	1.0	1	2/12/03
1,2-Dichloroethane	BQL	1.0	1	2/12/03
1,1-Dichloroethene	BQL	1.0	1	2/12/03
cis-1,2-Dichloroethene	BQL	1.0	1	2/12/03
trans-1,2-Dichloroethene	BQL	1.0	1	2/12/03
1,2-Dichloropropane	BQL	1.0	1	2/12/03
cis-1,3-Dichloropropene	BQL	1.0	1	2/12/03
trans-1,3-Dichloropropene	BQL	1.0	1	2/12/03
Methylene Chloride	BQL	5.0	1	2/12/03
1,1,2,2-Tetrachloroethane	BQL	1.0	1	2/12/03
Tetrachloroethene	BQL	1.0	1	2/12/03
1,1,1-Trichloroethane	BQL	1.0	1	2/12/03
1,1,2-Trichloroethane	BQL	1.0	1	2/12/03
Trichloroethene	BQL	1.0	1	2/12/03
Trichlorofluoromethane	BQL	1.0	1	2/12/03
Vinyl Chloride	BQL	1.0	1	2/12/03
Surrogate Spike Recoveries		Spike Added	Spike Result	Percent Recovery
1,4-Dichlorobutane		40	40.4	101

Comments:

All values corrected for dilution. BQL = Below quantitation limit.

Reviewed By: \(\subseteq \)

Results for Volatiles

by GC 602

Client Sample ID: MW-1

Client Project ID: Scotchman #38

Analyzed By: JTF Date Collected: 2/10/03

Lab Sample ID: 63066

Date Received: 2/11/03

Lab Project ID: G129-688

Matrix: Water

Analyte	Result ug/L	Report Limit ug/L	Dilution Factor	Date Analyzed
Benzene	BQL	1.0	1	2/13/03
Diisopropyl ether (DIPE)	BQL.	1.0	1	2/13/03
Ethylbenzene	BQL	1.0	1	2/13/03
Methyl-tert butyl ether (MTBE)	3.6	2.0	1	2/13/03
Toluene	BQL	1.0	1	2/13/03
m/p-Xylene	BQL	2.0	1	2/13/03
o-Xylene	BQL	2.0	1	2/13/03
Surrogate Spike Recoveries		Spike Added	Spike Result	Percent Récovery
Trifluorotoluene		40	40.1	100

Comments:

All values corrected for dilution. BQL = Below quantitation limit.

Results for Volatiles

by GC 602

Client Sample ID: MW-2

Client Project ID: Scotchman #38

Lab Sample ID: 63067

Lab Project ID: G129-688

Analyzed By: JTF

Date Collected: 2/10/03

Date Received: 2/11/03

Matrix: Water

Analyte	Result ug/L	Report Limit ug/L	Dilution Factor	Date Analyzed
Benzene	BQL	1.0	1	2/12/03
Diisopropyl ether (DIPE)	BQL	1.0	1	2/12/03
Ethylbenzene	BQL	1.0	1	2/12/03
Methyl-tert butyl ether (MTBE)	3.7	2.0	1	2/12/03
Toluene	BQL	1.0	1	2/12/03
m/p-Xylene	BQL	2.0	1	2/12/03
o-Xylene	BQL	2.0	1	2/12/03
Surrogate Spike Recoveries		Spike Added	Spike Result	Percent Recovery
Trifluorotoluene		40	40.1	100

Comments:

All values corrected for dilution. BQL = Below quantitation limit.

Results for Ethylene Dibromide by GC 504.1

Client Sample ID: MW-1

Client Project ID: Scotchman #38

Lab Sample ID: 63066 Lab Project ID: G129-688 Date Collected: 2/10/03

Date Received: 2/11/03

Date Analyzed: 2/18/03 Analyzed By: CLP

Compound	Result (ug/L)	Quantitation Limit	Method	Dilution Factor
Ethylene Dibromide	BQL	0.02	504.1	1.0

Comments:

BQL = Undetected or below quantitation limit.

Results for Ethylene Dibromide by GC 504.1

Client Sample ID: MW-2

Client Project ID: Scotchman #38

Lab Sample ID: 63067 Lab Project ID: G129-688 Date Collected: 2/10/03

Date Received: 2/11/03 Date Analyzed: 2/18/03

Analyzed By: CLP

Compound	Result (ug/L)	Quantitation Limit	Method	Dilution Factor
Ethylene Dibromide	BQL	0.02	504.1	1.0

Comments:

BQL = Undetected or below quantitation limit.

Reviewed By:

N.C. Certification #481 S.C. Certification #99029

Results for Metals

Client Sample ID: MW-1

Client Project ID: Scotchman #38

Lab Sample ID:

63066

Lab Project ID:

G129-688

Batch ID:

2590

Analyzed By:

RML

Date Collected:

2/10/03

Date Received:

2/11/03

Matrix:

Water

Metals	Result	Quantitation Limit	DF	Units	Method	Date Analyzed
Lead,Extractable	44.0	5.00	25	UG/L	6020	2/20/03

Comments

BQL = Below Quantitation Limits

DF = Dilution Factor

J = Between MDL and RL

Results for Metals

Client Sample ID: MW-2

Client Project ID: Scotchman #38

Lab Sample ID:

63067

Lab Project ID:

G129-688

Batch ID:

Metals

2590

Analyzed By:

RML

Date Collected:

2/10/03

Date Received:

2/11/03

Matrix:

Water

DF Units Method Date Analyzed

Lead,Extractable

24.1

Result Quantitation

5.00

Limit

25 UG/L

6020

2/20/03

Comments

BQL = Below Quantitation Limits

DF = Dilution Factor

J = Between MDL and RL

VPH (Aliphatics/Aromatics) Laboratory Reporting Form

Client Name: Delta Environmental Consultants

Project Name: Scotchman #38

Sample Information and Analytical Results				
Sample Identification	MW-1			
Sample Matrix	Water			
Collection Option (for Soil)*				
Date Collected	02/10/03			
Date Received	02/11/03			
Date Extracted	02/11/03			
Date Analyzed	02/11/03			
Dry Weight				
Dilution Factor	1			
C ₅ -C ₈ Aliphatics**	< 100 (µg/L)			
C ₉ -C ₁₂ Aliphatics**	< 100 (µg/L)			
C ₉ -C ₁₀ Aromatics**	< 100 (µg/L)			
Surrogate % Recovery - PID	91			
Surrogate % Recovery - FID	100			

^{* =} Option 1 = Established fill line on vial, Option 2 = Sampling Device/Brand, or Option 3 = Field weight of soil

** = Excludes any surrogates or internal standards.

Lab Info: G129-688-63066

VPH (Aliphatics/Aromatics) Laboratory Reporting Form

Client Name: Delta Environmental Consultants

Project Name: Scotchman #38

Sample Information and Analytical Results					
Sample Identification	MW-2				
Sample Matrix	Water				
Collection Option (for Soil)*					
Date Collected	02/10/03				
Date Received	02/11/03				
Date Extracted	02/11/03				
Date Analyzed	02/11/03				
Dry Weight					
Dilution Factor	1				
C ₅ -C ₈ Aliphatics**	< 100 (µg/L)				
, C ₉ -C ₁₂ Aliphatics**	< 100 (µg/L)				
C _g -C ₁₀ Aromatics**	< 100 (µg/L)				
Surrogate % Recovery - PID	91				
Surrogate % Recovery - FID	100				

^{* =} Option 1 = Established fill line on vial, Option 2 = Sampling Device/Brand, or Option 3 = Field weight of soil

Lab Info: G129-688-63067

^{** =} Excludes any surrogates or internal standards

Attachment 2 VPH Laboratory Reporting Form

Calibration and QA/QC Information

FID Initial Calibration Date:

12/26/02

PID Initial Calibration Date:

12/26/02

Calibration Ranges and Limits

	M	IDL	ML ML		RL	
Range	(µg/L)	(mg/Kg)	(µg/L)	(mg/Kg)	(µg/L)	(mg/Kg)
C ₅ -C ₈ Aliphatics	9.3	0.41	29.4	1.3	100	10
C ₉ -C ₁₂ Aliphatics	7,9	0.3	25.2	0.97	100	10
C ₉ -C ₁₀ Aromatics	0.5	0.04	1.5	0.14	100	10

Calibration Concentration Levels

Range	Lε (μg/L)	evels (mg/Kg)	%RSD or CCC	Method of Quantitation
,	20	2		
. C ₅ -C ₈	80	8		
Aliphatics	200	20	4.0	Calibration Factor
	800	80	1	
	2000	200		
	15	1.5		
C ₉ -C ₁₂	60	6		
Aliphatics	150	15	12.3	Calibration Factor
	600	60		
	1500	150		
	32.5	3.25		
C ₉ -C ₁₀	130	13	1	
Aromatics	325	32.5	11.3	Calibration Factor
	1300	130		
	3250	325		

Calibration Check Date:

02/11/03

Calibration Check

Bonge	Levels		
Range	(µg/L)	(mg/Kg)	RPD
C ₅ -C ₈ Aliphatics	200	20	-11.4
C ₉ -C ₁₂ Aliphatics	150	15	3.1
C ₀ -C ₁₀ Aromatics	325	32.5	3.0

MDL = Method Detection Limit

RPD = Relative Percent Difference

ML = Minimum Limit

%RSD = Percent Relative Standard Deviation

RL = Reportable Limit

CCC = Correlation Coefficient of Curve

Please specify any special reporting State Certification Requested SEE REVERSE FOR TERMS AND CONDITIONS Invoice To: Bryan Lievel Report To: Bryan Lieure 910-777-019 0129-688 requirements Comments: _ Other _ Page_ **歩00** Turbid Turbid SC Z Job Number: X2NC-057-C(4090) Chain-of Custody Record & Analytical Request Temperature or his Turnaround: Standard Analyses 2/1/03 CALIC-Date | Time P.O. Number: Date: (2477366 l'action a (BO27) 1 15 CS 4 4 4 67 Fax: 910-254-0246 Client: Peta Environmental Censulants Project ID: See thron #38 209/109 Contact: Bryan Liewe Phone: 110-777-1241 3 " Received By Preservatives PARADIGM ANALYTICAL LABORATORIES, INC. Sory 2627 Northchase Parkway SE, Wilmington, NC 28405 4 4 Time Phone: (910)-350-1903 FAX: (910)-350-1557 Time Matrix 218 818 3 3 Address: 3205 Randall Phuy Still Date Address: W. Imington, Ni 28403 2/10/63 1100 2/10/03 1200 Date Edward Settlemen Relinquished By Sample ID 7-MM 13 S Quote #:

North Carolina
Department of Environment and Natural Resources
Division of Waste Management
Underground Storage Tank Section
Fayetteville Regional Office



Michael F. Easley, Governor William G. Ross Jr, Secretary Dexter R. Matthews, Director

May 28, 2003

Mr. Don Quinn Worsley Companies, Inc. P.O. Box 3227 Wilmington, NC 28406

Re: Notice of Regulatory Requirements

5A NCAC 2L .0115(d)

Risk-based Assessment and Corrective Action for Petroleum Underground Storage Tanks

Scotchman #38
6261 Raeford Road
Fayetteville, Cumberland County
Incident # 29017
Low Risk Classification / Residentia

Low Risk Classification / Residential Land Use

Dear Mr. Quinn:

Information received by this office on March 24, 2003 confirmed a release or discharge from a petroleum underground storage tank (UST) system at the above-referenced site. Records indicate that Worsley Companies, Inc., is the responsible party for this release or discharge. This letter is a standard notice explaining the actions you must take as a result of the release or discharge in accordance with North Carolina statutes and rules. The UST Section of the Division of Waste Management administers the state's rules for USTs and the required response for petroleum releases. Those rules are located in Title 15A, Subchapter 2L and Title 15A, Subchapter 2N of the North Carolina Administrative Code (NCAC).

The risk-based rule for petroleum USTs, 15A NCAC 2L .0115(d), states that the Department shall classify the risk of each known discharge or release from the UST system. A review of the Limited Site Assessment prepared for the referenced incident and received on March 24, 2003, indicates that:

- (1) The risk posed does not fall within the high or intermediate risk categories; and
- (2) After review of site-specific information, limited assessment, or interim corrective action, the discharge or release poses no significant risk to human health or the environment.

225 Green Street, Suite 714, Fayetteville, North Carolina 28301-5043

Phone: 910-486-1541 / FAX: 910-486-0707 / Internet: http://wastenot.enr.state.nc.us

AN EQUAL OPPORTUNITY / AFFIRMATIVE ACTION EMPLOYER / 30% POST CONSUMER PAPER

If you have any questions regarding the actions that must be taken or the rules mentioned in this letter, please contact me at the letterhead address or at (910) 486-1541. If you have any questions regarding trust fund eligibility or reimbursement, please contact the UST Section Trust Fund Branch at (919) 733-8486.

Sincerely,

Kenneth E. Currie

UST Section

FRO Incident Management Files

c: