# This electronic collection of documents is provided for the convenience of the user and is Not a Certified Document –

The documents contained herein were originally issued and sealed by the individuals whose names and license numbers appear on each page, on the dates appearing with their signature on that page.

This file or an individual page shall not be considered a certified document.

# 0 0 2

# STATE OF NORTH CAROLINA DEPARTMENT OF TRANSPORTATION

# PAVEMENT MARKING PLAN TYRRELL /DARE COUNTIES

LOCATION: BRIDGE PRESERVATION PROJECT #7

TIP NO. SHEET NO. B-5936 PMP - 1 APPROVED: Ayman Alqudwah

DATE: 9/15/2016

**DOCUMENT NOT CONSIDERED FINAL UNLESS ALL SIGNATURES COMPLETED** 

## ROADWAY STANDARD DRAWING

THE FOLLOWING ROADWAY STANDARDS AS APPEAR IN "ROADWAY STANDARD DRAWINGS" -PROJECT SERVICES UNIT - N.C. DEPARTMENT OF TRANSPORTATION - RALEIGH, N.C., DATED JANUARY 2012 ARE APPLICABLE TO THIS PROJECT AND BY REFERENCE HEREBY ARE CONSIDERED A PART OF THESE PLANS:

STD. NO.

1205.02

TITLE

PAVEMENT MARKINGS - LINE TYPES AND OFFSETS 1205.01

PAVEMENT MARKINGS - TWO-LANE AND MULTILANE ROADWAYS

PAVEMENT MARKINGS - BRIDGES 1205.12

# GENERAL NOTES

THE FOLLOWING GENERAL NOTES APPLY AT ALL TIMES FOR THE DURATION OF THE CONSTRUCTION PROJECT, EXCEPT WHEN OTHERWISE NOTED IN THE PLAN, OR DIRECTED BY THE ENGINEER.

A) INSTALL PAVEMENT MARKINGS AND PAVEMENT MARKERS ON THE FINAL SURFACE AS FOLLOWS:

ROAD NAME

MARKER

RASIED

POLYUREA/THERMO

MARKING

C) PASSING ZONES WILL BE DETERMINED IN THE FIELD AND MUST BE APPROVED BY THE ENGINEER.

B) TIE PROPOSED PAVEMENT MARKING LINES TO EXISTING PAVEMENT MARKING LINES.

D) REMOVE ALL RESIDUE AND SURFACE LAITANCE BY ACCEPTABLE METHODS ON CONCRETE BRIDGE DECKS PRIOR TO PLACING POLYUREA PAVEMENT MARKING MATERIAL.

### **INDEX**

SHEET NO.

DESCRIPTION

PMP - 1

PAVEMENT MARKING PLAN TITLE AND

PMP-2


PAVEMENT MARKING DETAIL AND SCHEDULE SHEET

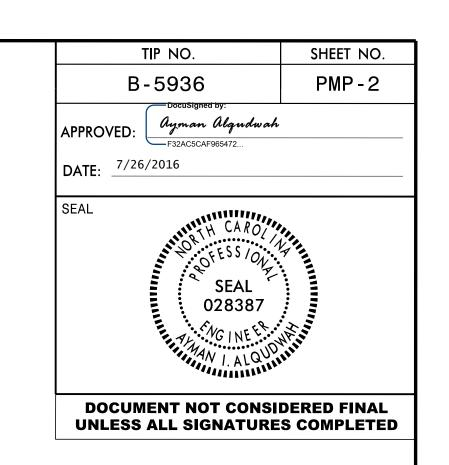
PLAN PREPARED BY: N.C.D.O.T. SIGNING AND DELINEATION UNIT

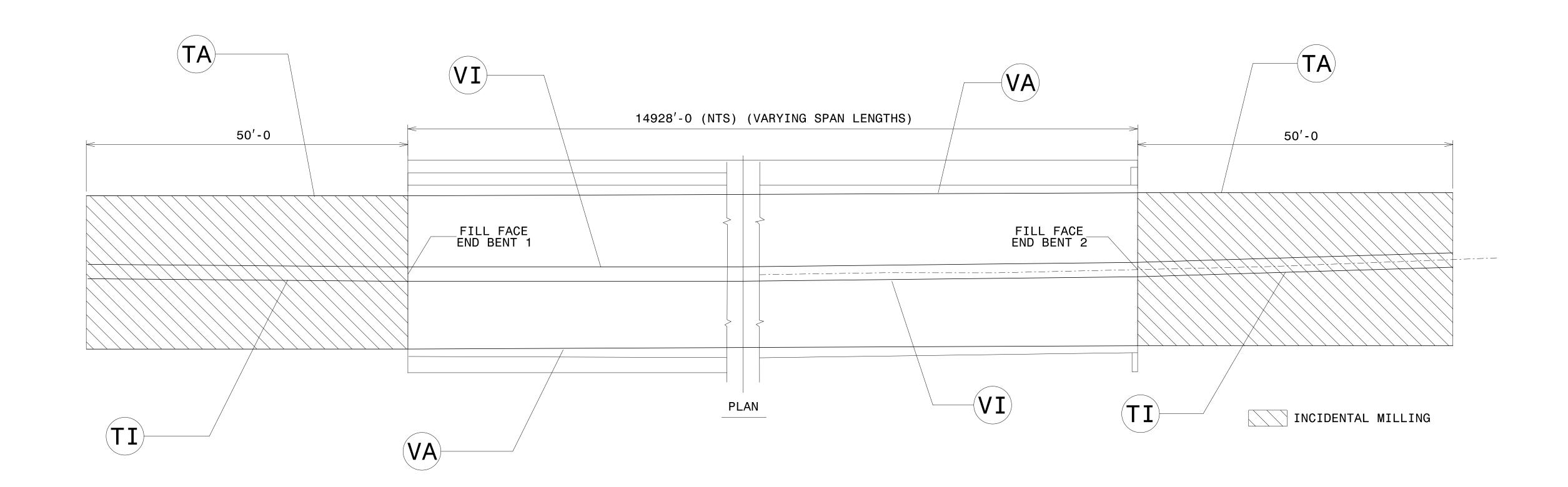
AYMAN ALQUDWAH P.E. SIGNING & DELINEATION REGIONAL ENGINEER

BARRY NOWLIN

SIGNING & DELINEATION PROJECT DESIGN ENGINEER/TECHNICIAN







# PAVEMENT MARKING SCHEDULE

DESCRIPTION
WHITE EDGELINE (4",90 MIL)
YELLOW DOUBLE CENTER (4",120 MIL)
WHITE EDGELINE (4")
YELLOW DOUBLE CENTER (4")