## This electronic collection of documents is provided for the convenience of the user and is Not a Certified Document –

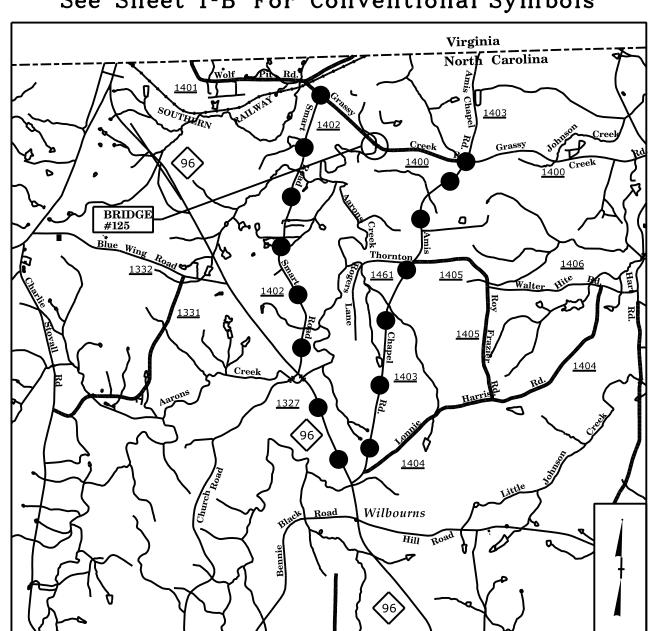
The documents contained herein were originally issued and sealed by the individuals whose names and license numbers appear on each page, on the dates appearing with their signature on that page.

This file or an individual page shall not be considered a certified document.

IP PROJECT: B-5171

RACT: C203727

\$\$\$\$\$\$\$YSTIME\$\$\$\$\$ \$\$\$\$\$\$\$\$\$\$\$\$\$\$\$\$ \$\$\$\$USERNAME\$\$\$ See Sheet 1-A For Index of Sheets See Sheet 1-B For Conventional Symbols



VICINITY MAP

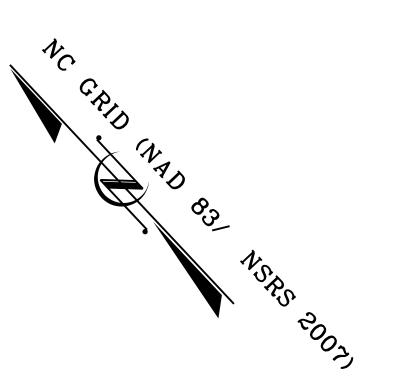
## STATE OF NORTH CAROLINA DIVISION OF HIGHWAYS

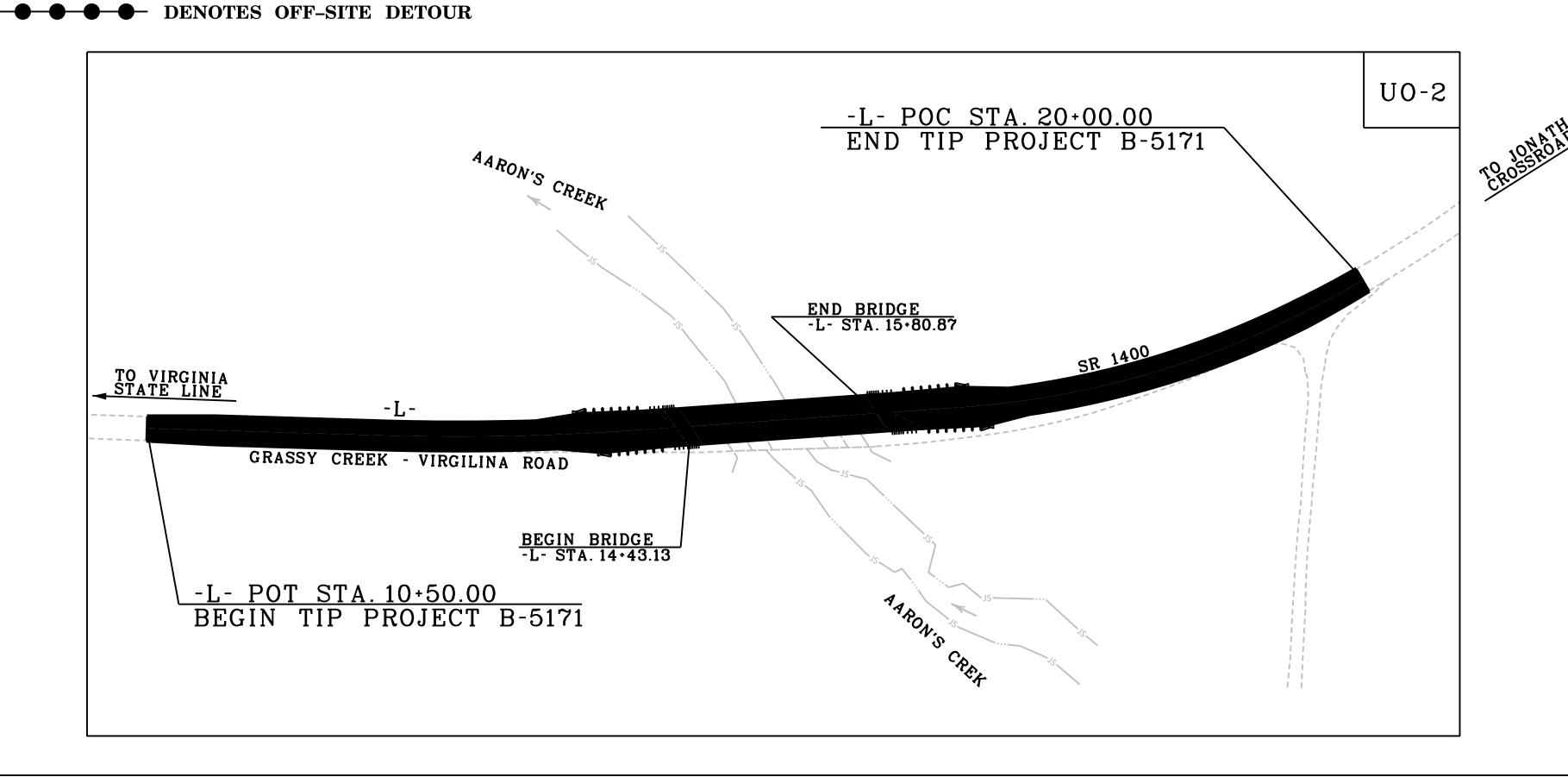
## GRANVILLE COUNTY


LOCATION: BRIDGE NO. 125 OVER AARON'S CREEK ON SR 1400 (GRASSY CREEK - VIRGILINA ROAD)

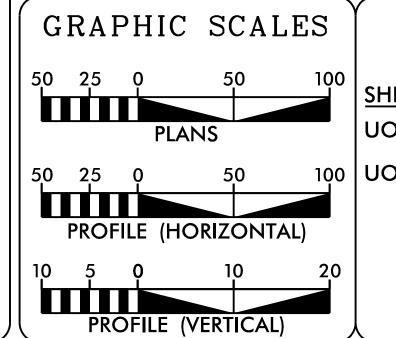
## UTILITIES BY OTHERS

STATE	B-5171		SHEET NO.	SHEETS
N.C.			UO-1	
STATE PROJ.NO.		F. A. PROJ. NO.	DESCRIPTION	
42329.1.1		BRSTP-1400(6)	P.E.	









INDEX OF SHEETS

SHEET NO.
UO-1
UO-2

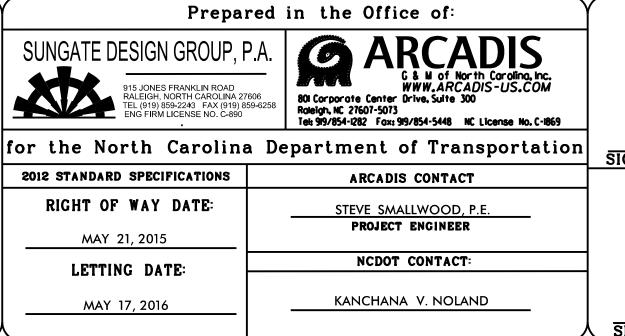
DESCRIPTION

TITLE SHEET

UBO PLAN SHEETS

UTILITY OWNERS ON PROJECT

(A) CENTURYLINK - TELECOMMUNICATIONS



HYDRAULICS ENGINEER

P.E. SIGNATURE:

ROADWAY DESIGN ENGINEER

P.E SIGNATURE:

