roject: B-4811

LAKE LURE

BEGIN PROJECT

1375

1374

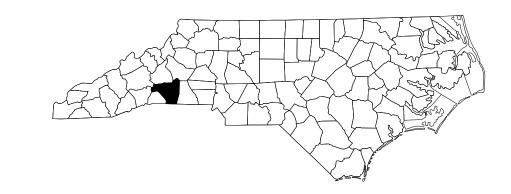
13185

END PROJECT

9

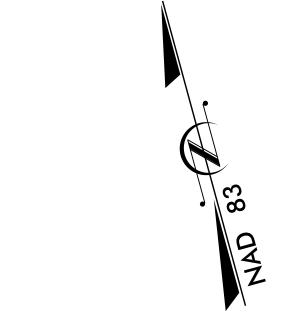
VICINITY MAP

STATE OF NORTH CAROLINA
DIVISION OF HIGHWAYS



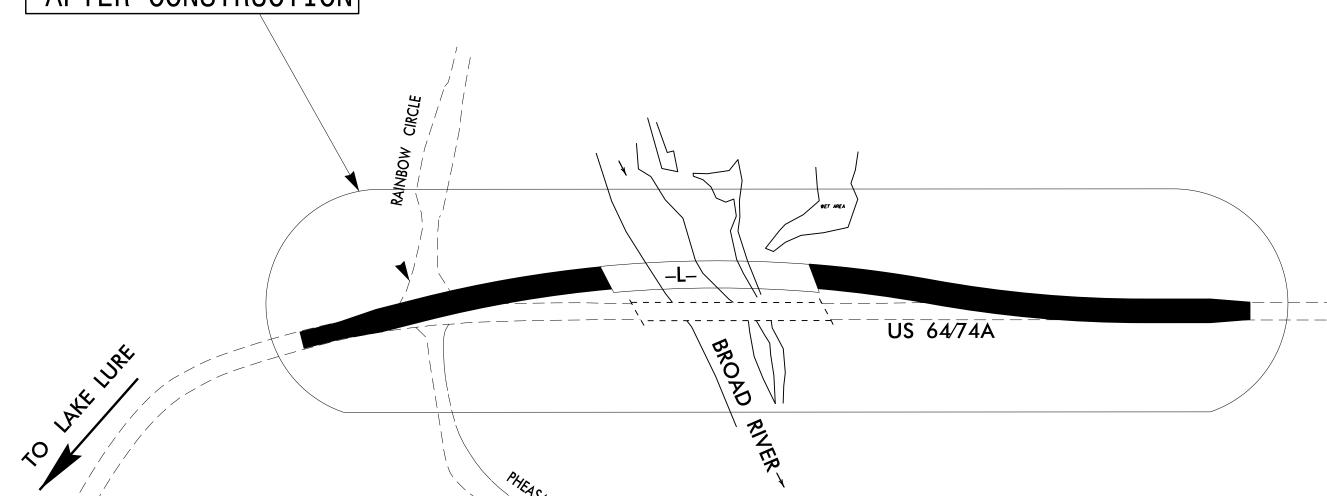
RUTHERFORD COUNTY

LOCATION: BRIDGE 87 OVER THE BROAD RIVER ON US 64
TYPE OF WORK: TRAFFIC SIGNAL INSTALLATION



13-1285

TEMPORARY SIGNAL
TO BE REMOVED
AFTER CONSTRUCTION



TO RUTHERFORDTON

Project No.

B-4811

Sheet No.

Sig. 1.0

Refer to "Roadway Standard Drawings NCDOT" dated January 2012 and "Standard Specifications for Roads and Structures" dated January 2012.

Sheet #

Sig. 1.0 Sig. 2.0-2.1 Reference #

13-1285 T

Location/Description

Title Sheet

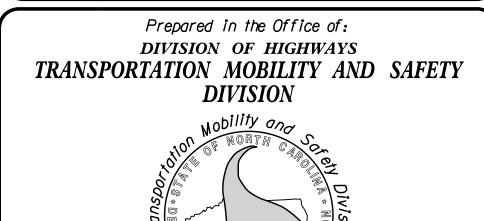
Index of Plans

US 64 /74A at Pheasant Street /Rainbow Circle

INTELLIGENT TRANSPORTATION AND SIGNALS UNIT

Contacts:

Zachary M. Little, PE - Signals Project Engineer George C. Brown, PE - Signal Equipment Design Engineer



and Signals

750 N. Greenfield Parkway, Garner, NC 27529