# X

# STATE OF NORTH CAROLINA OF HIGHWAYS

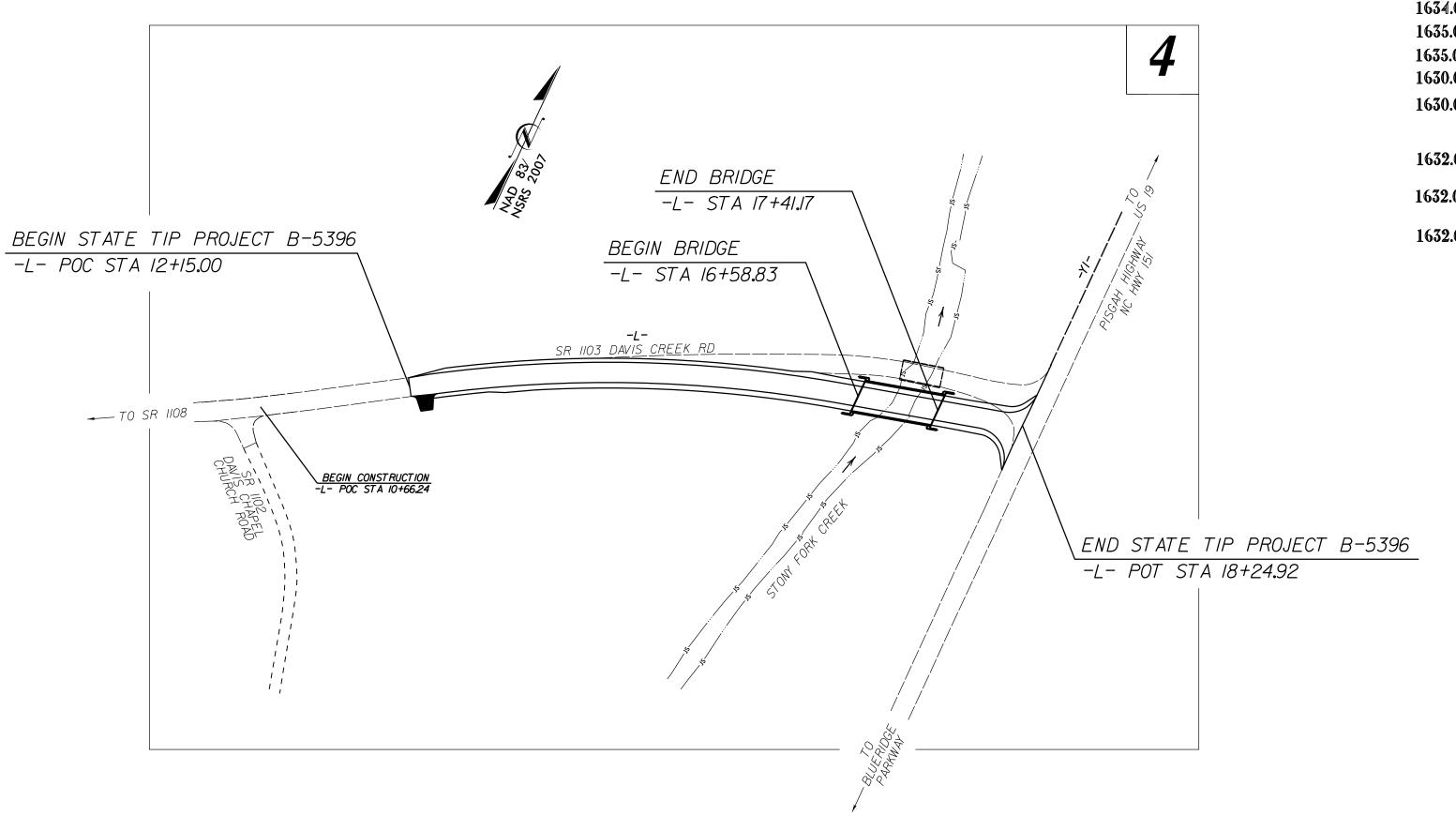
# PLAN FOR PROPOSED HIGHWAY EROSION CONTROL

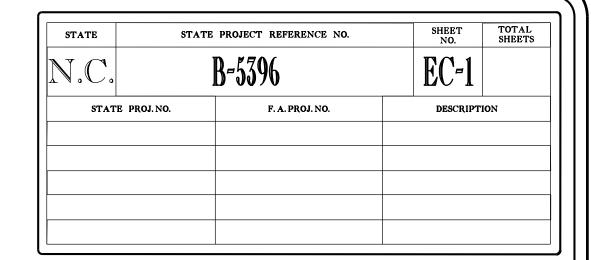
## BUNCOMBE COUNTY

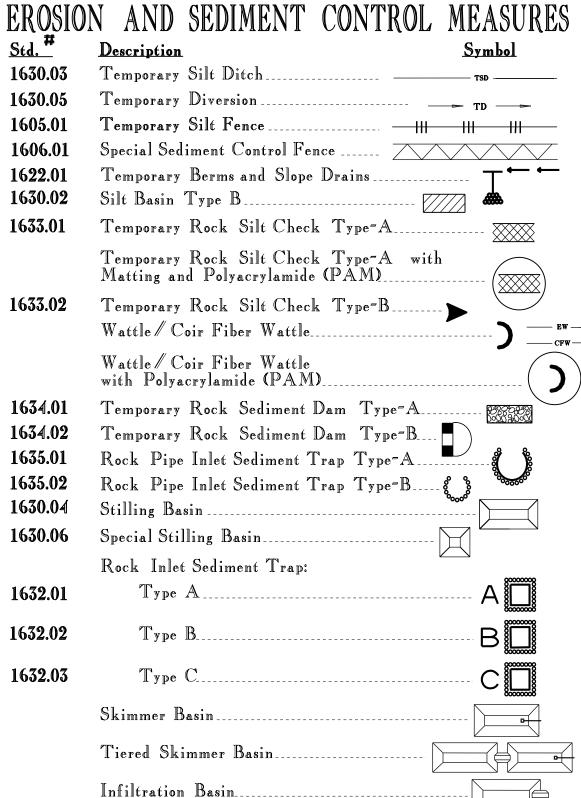
LOCATION: BRIDGE NO. 416 OVER STONY FORK CREEK

ON SR 1103

TYPE OF WORK: GRADING, DRAINAGE, PAVING, AND STRUCTURE







THIS PROJECT CONTAINS EROSION CONTROL PLANS FOR CLEARING AND GRUBBING PHASE OF CONSTRUCTION.

THIS PROJECT HAS BEEN DESIGNED TO SENSITIVE WATERSHED STANDARDS.

**ENVIRONMENTALLY** SENSITIVE AREA(S) EXIST ON THIS PROJECT

Refer To E. C. Special Provisions for Special Considerations.

### GRAPHIC SCALE

\*\*\* **PLANS** 

\*\*\*

PROFILE (HORIZONTAL)

\*\*\* PROFILE (VERTICAL) ROADSIDE ENVIRONMENTAL UNIT **DIVISION OF HIGHWAYS** STATE OF NORTH CAROLINA

> THESE EROSION AND SEDIMENT CONTROL PLANS COMPLY WITH THE REGULATIONS SET FORTH BY THE NCG-010000 GENERAL CONSTRUCTION PERMIT EFFECTIVE AUGUST 3, 2011 ISSUED BY THE NORTH CAROLINA DEPARTMENT OF ENVIRONMENT AND NATURAL RESOURCES DIVISION OF WATER QUALITY.

Prepared in the Office of:

### ROADSIDE ENVIRONMENTAL UNIT

1 South Wilmington St. Raleigh, NC 27611

### 2012 STANDARD SPECIFICATIONS

*3374* 

Designed by:

Wes Chandler LEVEL III CERTIFICATION NO.

### Roadway Standard Drawings

The following roadway english standards as appear in "Roadway Standard Drawings"- Roadway Design Unit - N. C. Department of Transportation - Raleigh, N. C., dated January 2012 and the latest revison thereto are applicable to this project and by reference hereby are considered a part of

1604.01 Railroad Erosion Control Detail 1605.01 Temporary Silt Fence 1606.01 Special Sediment Control Fence 1607.01 Gravel Construction Entrance

1622.01 Temporary Berms and Slope Drains 1630.01 Riser Basin 1630.02 Silt Basin Type B

1630.03 Temporary Silt Ditch 1630.04 Stilling Basin 1630.05 Temporary Diversion 1630.06 Special Stilling Basin 1631.01 Matting Installation

1632.01 Rock Inlet Sediment Trap Type A 1632.02 Rock Inlet Sediment Trap Type B 1632.03 Rock Inlet Sediment Trap Type C 1633.01 Temporary Rock Silt Check Type A 1633.02 Temporary Rock Silt Check Type B 1634.01 Temporary Rock Sediment Dam Type A

1634.02 Temporary Rock Sediment Dam Type B 1635.01 Rock Pipe Inlet Sediment Trap Type A
1635.02 Rock Pipe Inlet Sediment Trap Type B
1640.01 Coir Fiber Baffle

1645.01 Temporary Stream Crossing