This electronic collection of documents is provided for the convenience of the user and is Not a Certified Document -

The documents contained herein were originally issued and sealed by the individuals whose names and license numbers appear on each page, on the dates appearing with their signature on that page. This file or an individual page shall not be considered a certified document.

ROA	DWAY ST	TAN
PROJECT SERVICE DATED JANUARY	ROADWAY STANDARDS ES UNIT - N.C. DEF 2012 ARE APPLICABL ART OF THESE PLANS	ARTMEN E TO
STD. NO. 1205.01 1205.02 1205.04 1205.05 1205.07 1205.08 1205.09 1205.10 1250.01 1251.01 1261.01	PAVEMENT MA PAVEMENT MA PAVEMENT MA PAVEMENT MA PAVEMENT MA PAVEMENT MA PAVEMENT MA RAISED PAVE RAISED PAVE GUARDRAIL A	RKING RKING RKING RKING RKING RKING MENT MENT
1261.02	GUARDRAIL A	

(
SHEET NO.	DESCRIPTION
PMP - 1	PAVEMENT MARKING PLAN
PMP-2	PAVEMENT MARKING SCHE
PMP-3	CROSSWALK PAVEMENT MA GUIDANCE DETAIL
PMP - 4	SYMBOLS AND MESSAGES
PMP-5-6	PAVEMENT MARKING DETA

PLAN PREPARED BY: N.C.D.O.T. SIGNING AND DELINEATIO

Kelvin Jordan SIGNING & DELINEATION REGIONAL ENGINEER J.Navarrete _____ SIGNING & DELINEATION PROJECT DESIGN ENGI

••

 $\widehat{}$

4

\mathbf{m}

 \mathbf{m}

•

STATE OF NORTH CAROLINA **DEPARTMENT OF TRANSPORTATION**

PAVEMENT MARKING PLAN UNION COUNTY

LOCATION: BRIDGE ON SR 1008 OVER SOUTH FORK CROOKED CREEK AND IMPROVEMENT OF THE INTERSECTION OF SR 1009 AND SR 1371

DARD DRAWING

PEAR IN "ROADWAY STANDARD DRAWINGS" NT OF TRANSPORTATION - RALEIGH, N.C., THIS PROJECT AND BY REFERENCE HEREBY ARE

TITLE

- GS LINE TYPES AND OFFSETS
- S TWO-LANE AND MULTILANE ROADWAYS
- S INTERSECTIONS
- AS TURN LANES S - PEDESTRIAN CROSSWALKS
- S SYMBOLS AND WORD MESSAGES
- S PAINTED ISLANDS
- S SCHOOL AREAS

MARKERS - INSTALLATION SPACING MARKERS - PERMANENT AND TEMPORARY RRIER DELINEATORS - INSTALLATION SPACING ARRIER DELINEATORS - TYPES AND MOUNTING ELINEATION

N TITLE


EDULE

ARKING

GUIDANCE DETAIL

AIL

	ON UNIT	CRAPE OF NORTH CRAPE
NEER	NEER	REAL REAL REAL REAL REAL REAL REAL REAL



- THE ENGINEER.
- DIRECTED BY THE ENGINEER.
- THE EXTRUDED THERMOPLASTIC PAY ITEM.
- PAVEMENT MARKING DETAIL SHEETS.

PROJECT REFERENCE NO.	SHEET NO.
B-5243	PMP - 1
APPROVED:	
DATE:	
SEAL	
SEAL 022959	

GENERAL NOTES

THE FOLLOWING GENERAL NOTES APPLY AT ALL TIMES FOR THE DURATION OF THE CONSTRUCTION PROJECT, EXCEPT WHEN OTHERWISE NOTED IN THE PLAN. A) INSTALL PAVEMENT MARKINGS AND PAVEMENT MARKERS ON THE FINAL SURFACE THERMOPLASTIC RAISED B) TIE PROPOSED PAVEMENT MARKING LINES TO EXISTING PAVEMENT MARKING LINES. C) REMOVE/REPLACE ANY CONFLICTING/DAMAGED PAVEMENT MARKINGS AND MARKERS. D) PASSING ZONES WILL BE DETERMINED IN THE FIELD AND MUST BE APPROVED BY E) STOP BAR LOCATION AT NON-SIGNALIZED INTERSECTIONS MAY BE ADJUSTED AS F) UNLESS OTHERWISE SPECIFIED, HEATED-IN-PLACE THERMOPLASTIC MAY BE USED IN LIEU OF EXTRUDED THERMOPLASTIC FOR STOP BARS, SYMBOLS, CHARACTERS AND DIAGONALS. IF HEATED-IN-PLACE IS USED, IT SHALL BE PAID FOR USING

G) SEE ROADWAY PLANS FOR ALTERNATE CURB RAMP DESIGNS WHEN INDICATED ON

PAVEMENT PAVEMENT MARKINGS FINAL THEF T2 Т3 THEF T8 TD 3 FT. - 9 FT./SP WHITE MINISKIP UA UE TE WHITE SOLID LANE LINE TF 10 FT. YELLOW SKIP TH YELLOW SINGLE CENTER TI YELLOW DOUBLE CENTER UI THERMOPLASTIC(4", 90 MILS) TA WHITE EDGELINE ТΒ YELLOW EDGELINE MARKERS ME YELLOW & YELLOW

MARKING SCHEDULE

RMOPLASTIC(24", 120 MILS)	THERMOPLASTIC(8", 90 MILS)
WHITE STOPBAR	TO WHITE DIAGONAL
WHITE CROSSWALK LINES	TP YELLOW DIAGONAL
RMOPLASTIC(4", 120 MILS)	THERMOPLASTIC
	PAVEMENT MARKING SYMBOLS (90 MILS)
2 FT 6 FT./SP WHITE MINISKIP	
3 FT - 9 FT /SP WHITE MINISKIP	ΙΙΔ Ι ΕΕΤ ΤΙΙΒΝΙ ΔΒΒΟΙΜ

- LEFT TURN ARROW
- COMBO STRAIGHT/RIGHT ARROW

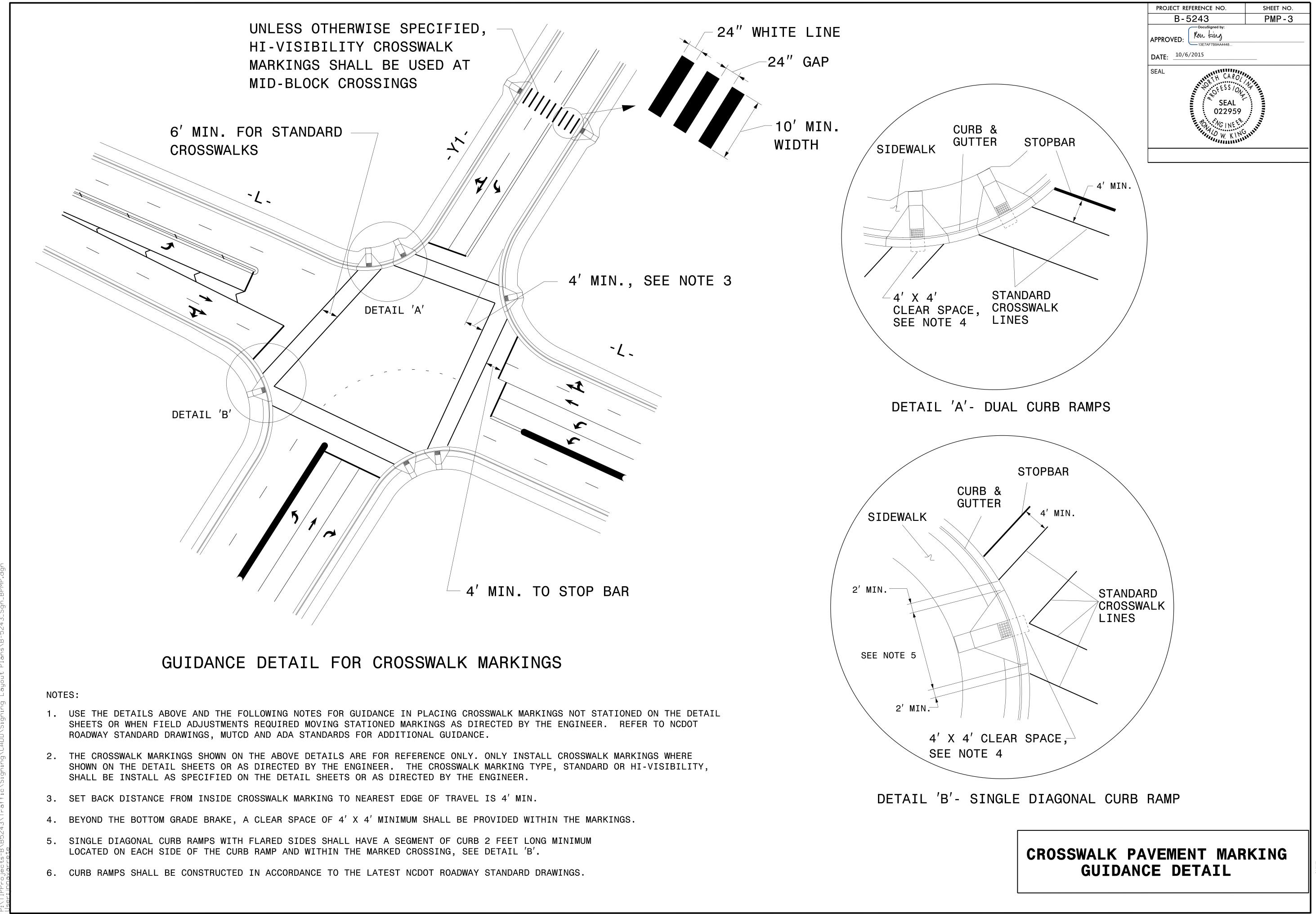
PAVEMENT MARKING SYMBOLS (120 MILS)

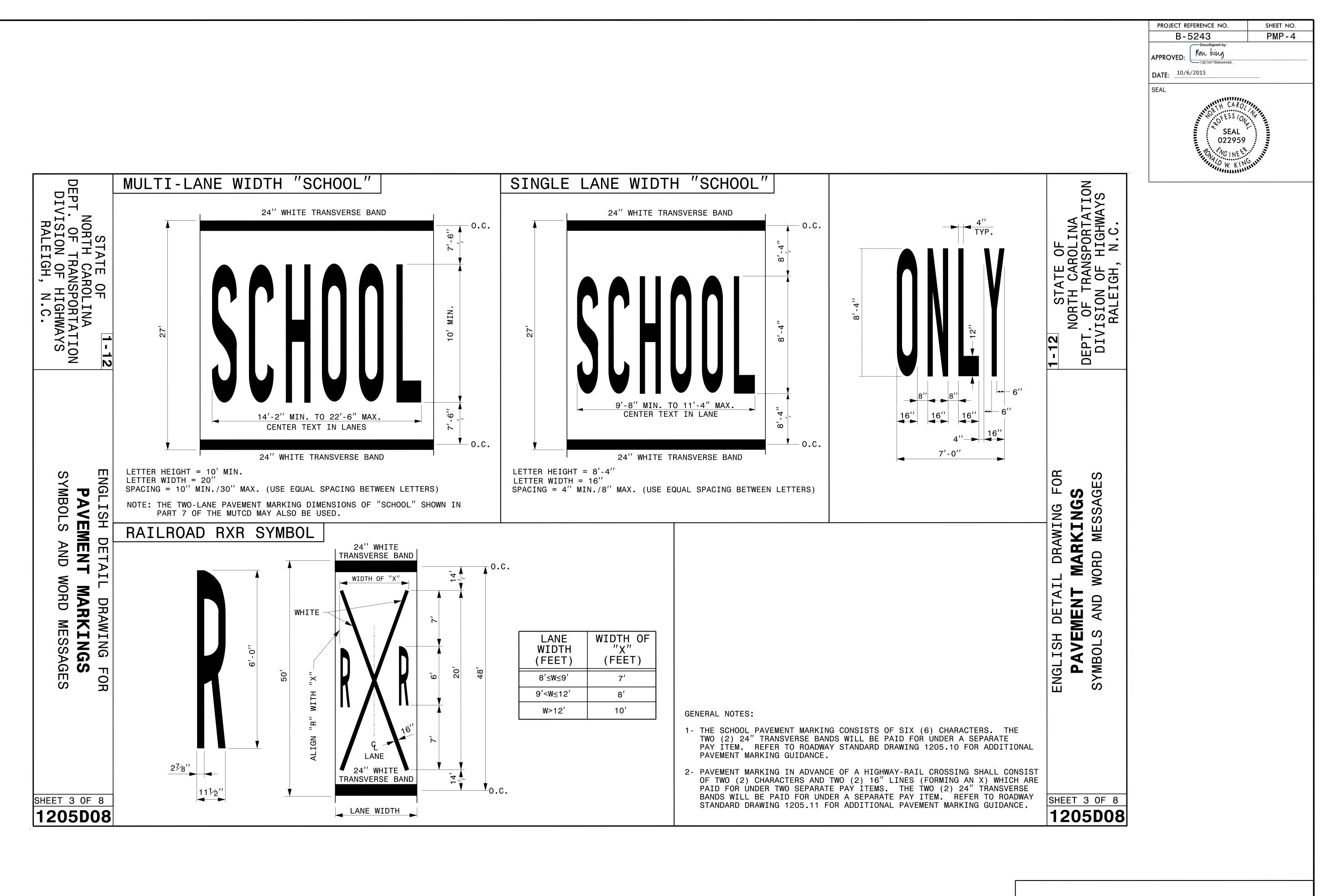
ALPHANUMERIC CHARACTERS

PERMANENT RAISED PAVEMENT MARKERS

	CT REFERENCE NO.	SHEET NO.
	B-5243	PMP-2
APPROV	ED: Kon king 13E7AF7B9AA4448	
DATE:	10/6/2015	
SEAL		
	SEAL 022959	

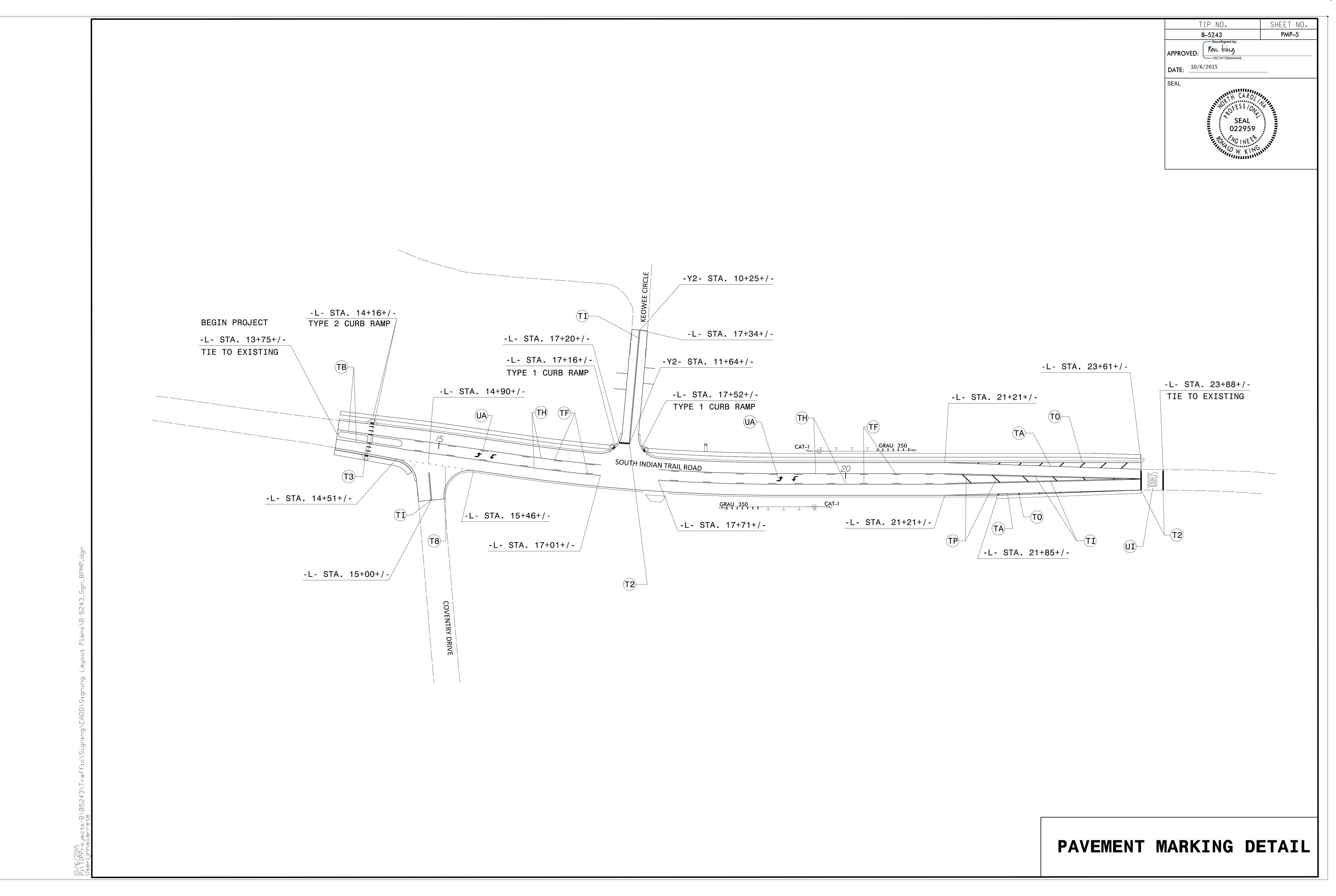
PAVEMENT MARKING SCHEDULE

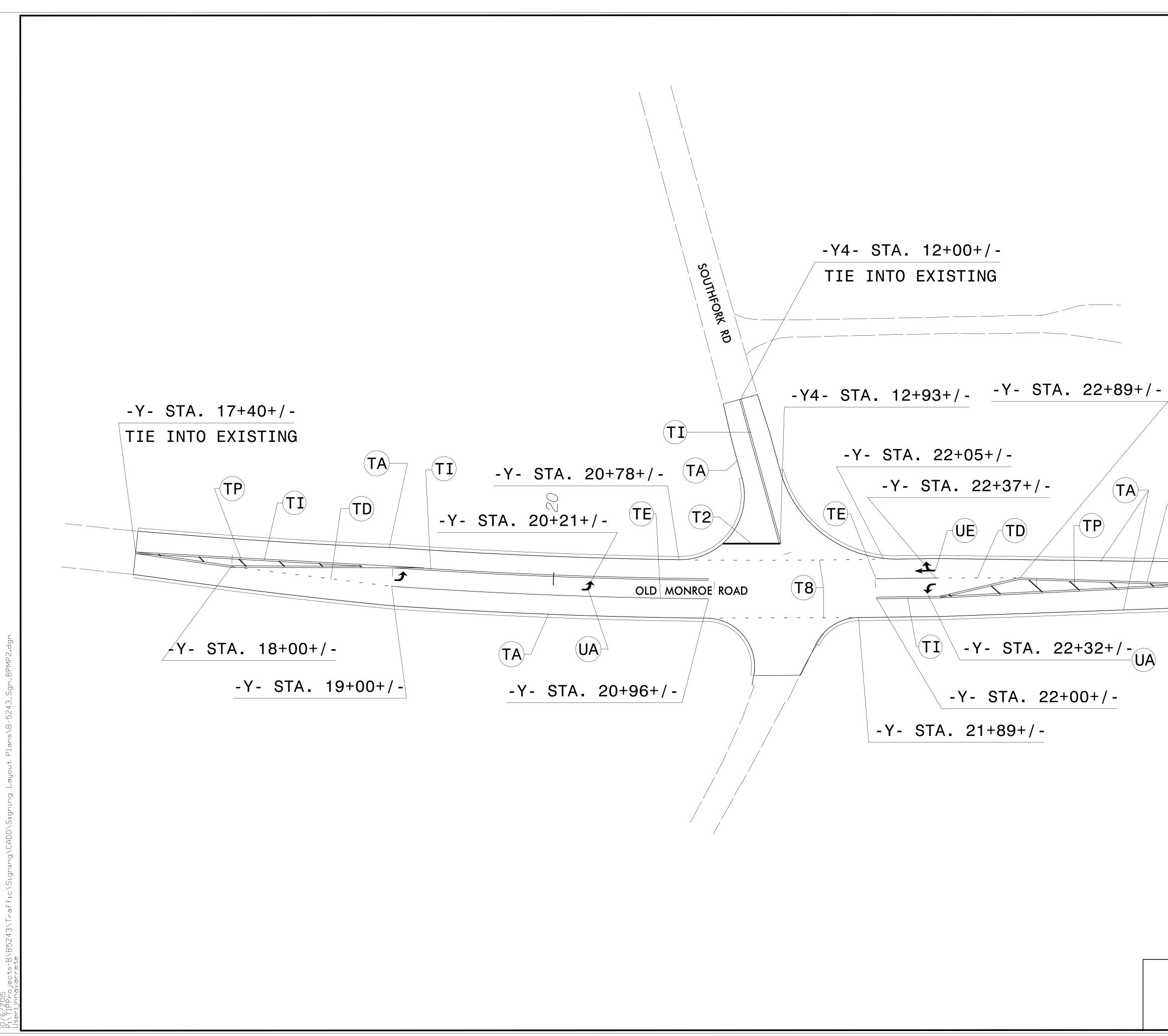




Projects-B\B5243\Traffic\Signing\CADD\Signing Layout Plans\B-5243_Sgn_BPMP.do innavarrete

REVISED PAVEMENT MARKING ROADWAY STANDARD DRAWING





SHEET NO. TIP NO. B-5243 APPROVED: PMP-6 DATE: _____ SEAL ີ SEAL ໌ 022959 -Y- STA. 22+89+/--Y- STA. 24+00+/-TIE INTO EXISTING PAVEMENT MARKING DETAIL