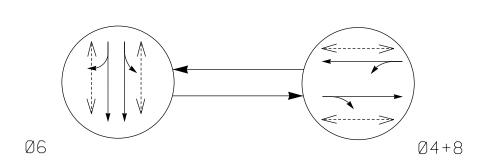
PROJECT REFERENCE NO. C-5558 Sig. 203.0

#### PHASING DIAGRAM



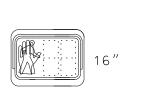
#### PHASING DIAGRAM DETECTION LEGEND

DETECTED MOVEMENT UNDETECTED MOVEMENT (OVERLAP) UNSIGNALIZED MOVEMENT PEDESTRIAN MOVEMENT

### TABLE OF OPERATION PHASE SIGNAL FACE 41,42 61,62 81, 82 P41, P42 P61,P62,P63,P64|W|DW|DF P81, P82

W - Walk	
DW - Don't	Walk
DRK – Dark	

### SIGNAL FACE I.D. All Heads L.E.D.



35 mph 0.7% grade

======== curb

41, 42 P41, P42

61, 62 P61, P62, P63, P64 P81, P82

# NOTES

2 Phase

Pre-Timed

(High Point Signal System)

- 1. Refer to "Roadway Standard Drawings NCDOT" dated January 2012 and "Standard Specifications for Roads and Structures" dated January 2012.
- 2. Do not program signal for late night flashing operation unless otherwise directed by the Engineer.
- 3. Locate new cabinet so as not to obstruct sight distance of vehicles turning right on
- 4. Pavement markings are existing.
- 5. Program pedestrian heads to countdown the flashing "Don't Walk" time only.
- 6. Maximum times shown in timing chart are for free-run operation only. Coordinated signal system timing values supersede these values.

	Sidewalk			Sidewalk	
_	x-x-x-x-x-x-x-x-x-x-x-x-x-x-x-x-x-x-x-	P42	P41		Richardson Avenue
		×	== Street		
		*xx-x- Sidewalk			
		X			
		*    			
		×	/alk		
		c c c c c c c c c c c c c c c c c c c	curb ==		

|Richardson Avenue

Sidewalk

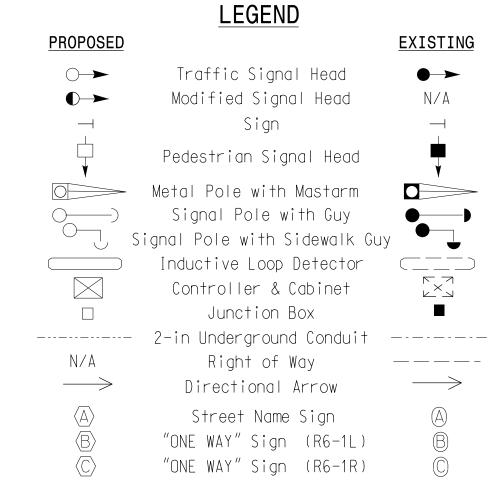
Sidewalk

OASIS 2070 TIMING CHART							
	PHASE						
FEATURE	4	6	8				
Min Green 1 *	7	10	7				
Extension 1 *	0.0	0.0	0.0				
Max Green 1 *	20	40	20				
Yellow Clearance	3.9	3.8	3.8				
Red Clearance	1.3	1.0	1.3				
Red Revert	2.0	2.0	2.0				
Walk 1 *	4	4	4				
Don't Walk 1	5	4	7				
Seconds Per Actuation *	_	_	_				
Max Variable Initial *	_	_	_				
Time Before Reduction *	_	_	_				
Time To Reduce *	_	_	_				
Minimum Gap	_	_	_				
Recall Mode	MAX PED	MAX PED	MAX PED				
Vehicle Call Memory	-	-	_				
Dual Entry	_	_	_				


\* These values may be field adjusted. Do not adjust Min Green and Extension times for phases 2 and 6 lower than what is shown. Min Green for all other phases should not

ON

TKINS 1616 EAST MILLBROOK ROAD, SUITE 310 RALEIGH, NORTH CAROLINA 27609 (919) 876-6888 NCBEES #F-0326



Signal Upgrade



## Wrenn Street Richardson Avenue

Division 07 Guilford County High Point April 2014 REVIEWED BY: MB Toth IW Berdeau REVIEWED BY: LM Moon REVISIONS INIT. DATE

025892

Melissa B. Toth

SIGNATURE

DOBOGE OF THE PROPERTY OF THE PROP SIG. INVENTORY NO. HP0602

Sidewalk