

October 9, 2012

Mr. Richard Garrett, LG Catlin Engineers and Scientists, Inc. P.O. Box 10279 Wilmington, NC 28404-0279

RE: State Project: U-3338B

WBS Element: 33932.1.1 County: New Hanover

Description: SR 1175 (Kerr Ave.) from Randall Parkway to SR 2649 (MLK, Jr.

Parkway)

Subject: Project 11821014.20, Report on Geophysical Surveys

Parcel 51: RI CS5, LLC Property, Wilmington, North Carolina

Dear Mr. Garrett:

SCHNABEL ENGINEERING SOUTH, PC (Schnabel) is pleased to present this report on the geophysical surveys we performed on the subject properties. The report includes two 11x17 color figures and three 8.5x11 color figures.

INTRODUCTION

The work described in this report was performed on September 10, 19, and 20, 2012, by Schnabel under our 2011 contract with the NCDOT. The surveys were performed over the accessible areas of the property as indicated by the NCDOT to support their environmental assessment of the subject property. Photographs of the property are included on Figure 1. The property is located in the southwest quadrant of Kerr Avenue and US 17 (Market Street) in Wilmington, NC. The purpose of the geophysical surveys was to investigate the presence of metal underground storage tanks (USTs) in the accessible areas of the parcel.

The geophysical surveys consisted of an electromagnetic (EM) induction survey and a ground penetrating radar (GPR) survey. The EM survey was performed using a Geonics EM61-MK2 instrument. The EM61 is a time domain metal detector that is used to locate metal objects buried up to about eight feet below ground surface. When collecting EM61 data, three or four time gates are recorded of the response decay rate. The GPR survey was performed over selected EM61 anomalies, including areas of reinforced

NCDOT, Geotechnical Engineering Unit State Project U-3338B, New Hanover County

concrete, using a Geophysical Survey Systems SIR-3000 system equipped with a 400 MHz antenna. Photographs of the equipment used are shown on Figure 2.

FIELD METHODOLOGY

Locations of geophysical data points were obtained using a sub-meter Trimble Pro-XRS DGPS system. References to direction and location in this report are based on the US State Plane 1983 System, North Carolina 3200 Zone, using the NAD 83 datum, with units in US survey feet. We recorded the locations of existing site features (monitoring wells, signs, etc.) with the Trimble system for later correlation with the geophysical data and locations provided by the NCDOT.

The EM61 data were collected along parallel survey lines spaced approximately 2.5 feet apart. The EM61 and DGPS data were recorded digitally using a field computer and later transferred to a desktop computer for data processing. The GPR data were collected along survey lines spaced one to two feet apart in orthogonal directions over areas of reinforced concrete. The GPR data were reviewed in the field to evaluate the possible presence of USTs. The GPR data also were recorded digitally and later transferred to a desktop computer for further review.

DISCUSSION OF RESULTS

The contoured EM61 data collected over Parcel 51 is shown on Figures 3 and 4. The EM61 early time gate data are plotted on Figure 3. The early time gate data provide a more sensitive detection of metal objects than the later time gate data. Figure 4 shows the differential response between the top and bottom coils of the EM61 instrument. The differential response data filters out the effect of surface and very shallowly buried metallic objects. Typically, the differential response emphasizes anomalies from deeper and larger objects such as USTs.

The early time gate and differential results show anomalies of unknown cause, in addition to those apparently caused by buried utilities or known site features (Figures 3 and 4). The GPR data indicate that the EM anomalies of unknown cause are probably caused by reinforced concrete and surface metal. The GPR data collected over the tank pit area located near the northwest canopy corner indicate the presence of two known USTs, as shown on Figures 3 and 4. Example GPR images showing the reflections from the known USTs are shown on Figures 3 and 4. The GPR data indicate that known UST No. 1 is buried approximately 2.5 to 3.5 feet below ground surface, and is about 10.5 feet in diameter and about 31 feet long, equivalent to a capacity of about 20,000 gallons. The GPR data indicate that known UST No. 2 is buried approximately 2.5 to 3.5 feet below ground surface, and is about 8 feet in diameter and about 27 feet long, equivalent to a capacity of about 10,000 gallons. Photographs of the approximate locations of the known USTs that were marked in the field are included on Figure 5.

The RFP suggested there are three known USTs at Parcel 51, but two of the USTs are listed as 1A and 1B in the NCDENR database. USTs 1A and 1B are likely part of a partitioned 20,000 gallon tank (Known UST No. 1). The GPR data, vent pipes, and the UST certificate posted at the site indicate that there are only two known tanks on Parcel 51.

NCDOT, Geotechnical Engineering Unit State Project U-3338B, New Hanover County

CONCLUSIONS

Our evaluation of the geophysical data collected on the subject property on Project U-3338B in Wilmington, NC indicates the following:

The geophysical data indicate the presence of two known USTs on Parcel 51. Known UST No. 1 is about 20,000-gallon capacity and is buried about 2.5 to 3.5 feet below ground surface. Known UST No. 2 is about 10,000-gallon capacity and is buried about 2.5 to 3.5 feet below ground surface.

Please note that the UST locations that were marked in the field with paint, as shown on Figure 5, are approximate, since the locations, lengths, and widths are subject to revision after review in the office. For this reason, we have recommended that exploratory borings or excavations be located at least three feet away from the painted outline of the suspect USTs. Known UST No. 1 was marked as 8 feet by 32 feet but our office review and information gathered from the NCDENR database indicate Known UST No. 1 is about 10.5 feet diameter by 31 feet long. Known UST No. 2 was marked as 5 feet by 28 feet but our office review and information gathered from the NCDENR database indicate Known UST No. 2 is about 8 feet diameter by 27 feet long.

LIMITATIONS

These services have been performed and this report prepared for Catlin Engineers and Scientists, Inc. and the North Carolina Department of Transportation in accordance with generally accepted guidelines for conducting geophysical surveys. It is generally recognized that the results of geophysical surveys are non-unique and may not represent actual subsurface conditions.

We appreciate the opportunity to have provided these services. Please call if you need additional information or have any questions.

Sincerely,

SCHNABEL ENGINEERING SOUTH, PC

James W. Whitt, LG

Senior Staff Geophysicist

Jeremy S. Strohmeyer, LG

Project Manager

JW:JS

Attachments: Figures (5) CC: Terry Fox, NCDOT

FILE: G\2011-SDE-JOBS\11821014_00_NCDOT_2011_GEOTECHNICAL_UNIT_SERVICES\11821014_20_U-3338B_NEW_HANOVER_COUNTY/REPORT\PARCEL 51\SCHNABEL GEOPHYSICAL REPORT ON PARCEL 51 (U-3338B).DOCX



Parcel 51 (RI CS5, LLC Property), looking south



Parcel 51 (RI CS5, LLC Property), looking east



NC DEPT. OF TRANSPORTATION STATE PROJECT U-3338B NEW HANOVER COUNTY, NC PROJECT NO. 11821014.20

PARCEL 51 SITE PHOTOS

FIGURE 1



Geonics EM61-MK2 Metal Detector with Trimble DGPS Unit



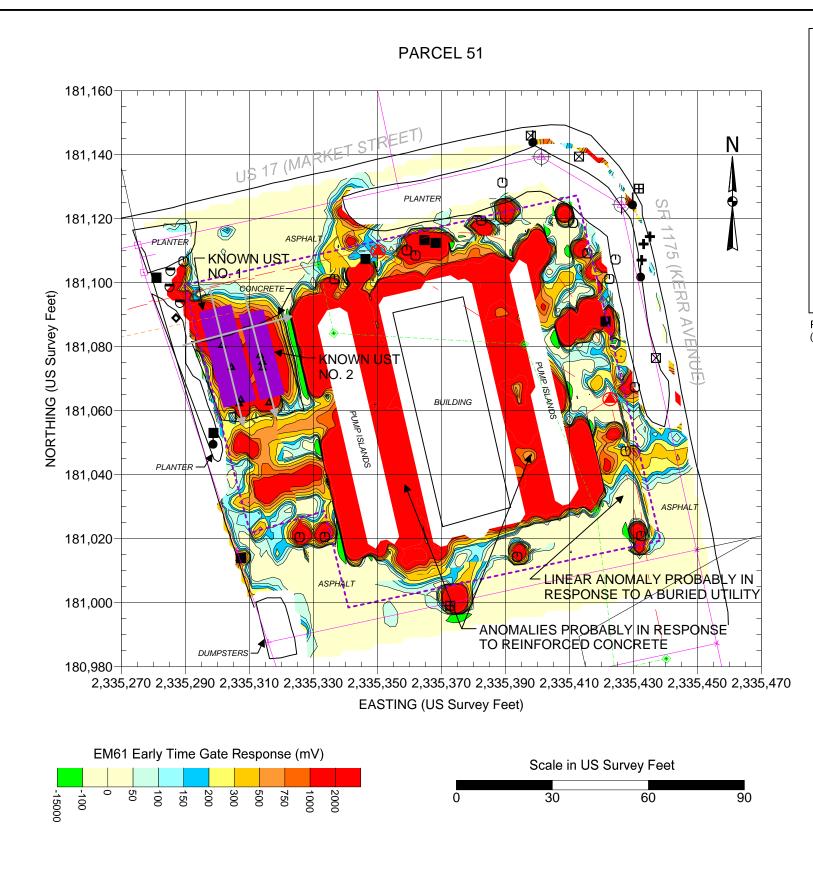
GSSI SIR-3000 Ground-Penetrating Radar with 400 MHz Antenna

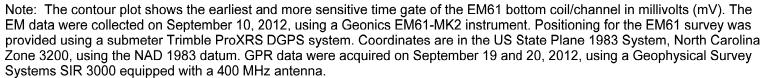
Note: Stock photographs – not taken on site.

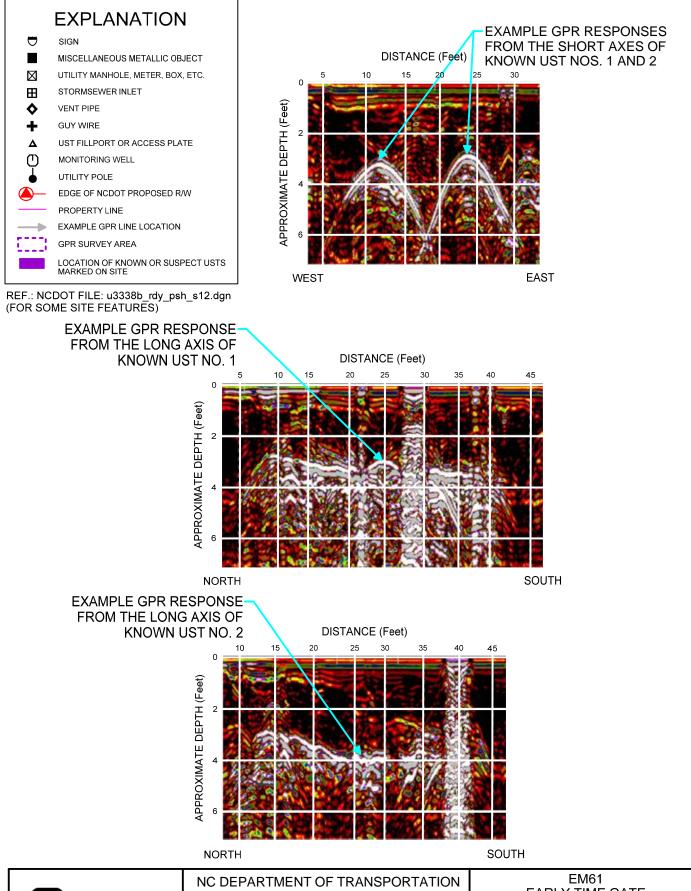


NC DEPT. OF TRANSPORTATION STATE PROJECT U-3338B NEW HANOVER COUNTY, NC PROJECT NO. 11821014.20 PHOTOS OF GEOPHYSICAL EQUIPMENT USED

FIGURE 2

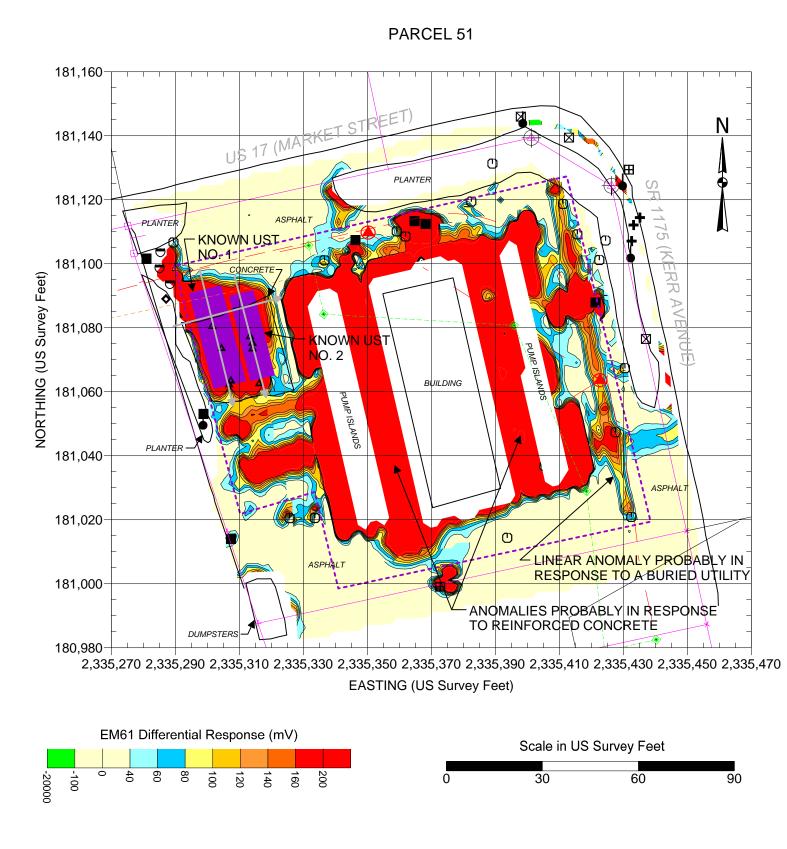


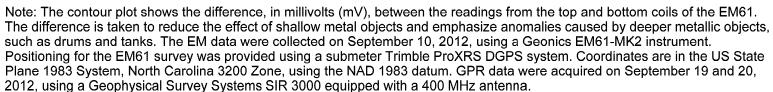


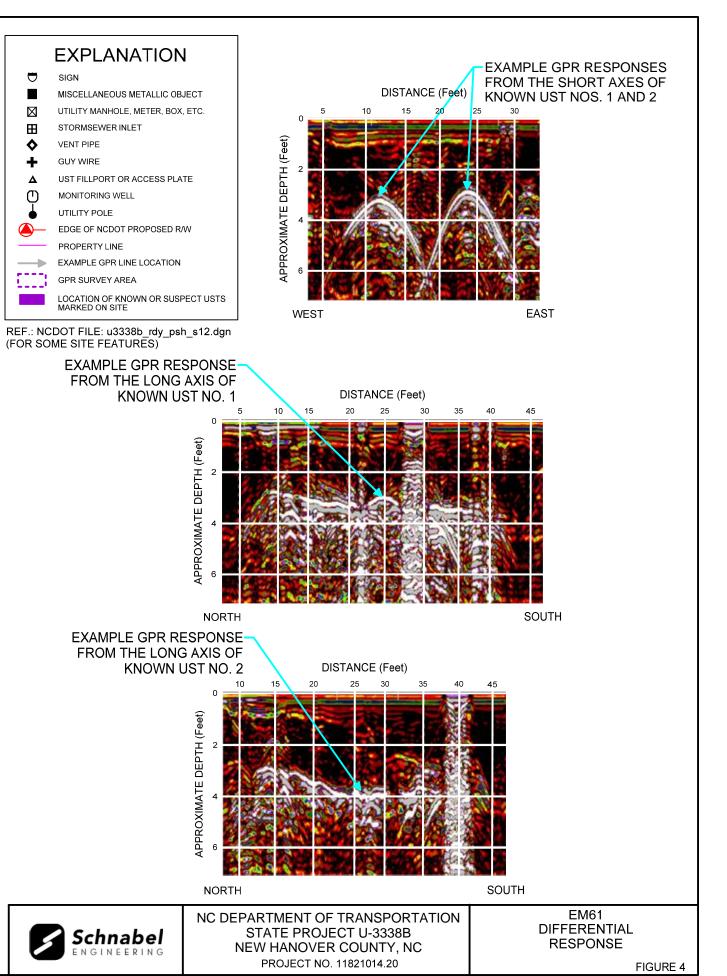


STATE PROJECT U-3338B NEW HANOVER COUNTY, NC PROJECT NO. 11821014.20

EARLY TIME GATE RESPONSE









Parcel 51 (RI CS5, LLC Property), looking south. Photo shows approximate marked location of known UST Nos. 1 and 2 near the northwest corner of the parcel.



Parcel 51 (RI CS5, LLC Property), looking south. Photo shows approximate marked location of known UST Nos. 1 and 2 near the northwest corner of the parcel.



NC DEPT. OF TRANSPORTATION STATE PROJECT U-3338B NEW HANOVER COUNTY, NC PROJECT NO. 11821014.20

PHOTOS OF UST LOCATIONS

FIGURE 5