# This electronic collection of documents is provided for the convenience of the user and is Not a Certified Document –

The documents contained herein were originally issued and sealed by the individuals whose names and license numbers appear on each page, on the dates appearing with their signature on that page.

This file or an individual page shall not be considered a certified document.

# 9

# STATE OF NORTH CAROLINA DEPARTMENT OF TRANSPORTATION

# PAVEMENT MARKING PLAN JACKSON COUNTY

LOCATION: IMPROVEMENT TO COPE CREEK ROAD FROM EAST COPE CREEK ROAD (SR 1710) TO US 74.

SHEET NO. TIP NO. PMP - 1 R-5206 APPROVED: Steve Miller



# ROADWAY STANDARD DRAWING

THE FOLLOWING ROADWAY STANDARDS AS APPEAR IN "ROADWAY STANDARD DRAWINGS" PROJECT SERVICES UNIT - N.C. DEPARTMENT OF TRANSPORTATION - RALEIGH, N.C., DATED JANUARY 2012 ARE APPLICABLE TO THIS PROJECT AND BY REFERENCE HEREBY ARE CONSIDERED A PART OF THESE PLANS:

STD. NO.	<u>TITLE</u>
1205.01	PAVEMENT MARKINGS - LINE TYPES AND OFFSETS
1205.02	PAVEMENT MARKINGS - TWO-LANE AND MULTILANE ROADWAYS
1250.01	RAISED PAVEMENT MARKERS - INSTALLATION SPACING
1251.01	RAISED PAVEMENT MARKERS - PERMANENT AND TEMPORARY
1253.01	RAISED PAVEMENT MARKERS - SNOWPLOWABLE
1261.01	GUARDRAIL AND BARRIER DELINEATORS - INSTALLATION SPACING
1261.02	GUARDRAIL AND BARRIER DELINEATORS - TYPES AND MOUNTING
1262.01	GUARDRAIL END DELINEATION

# **PAVEMENT** MARKING SCHEDULE

SYMBOL	DESCRIPTION	
T2	WHITE STOPBAR	THERMOPLASTIC(24", 120 MILS)
TI T8	YELLOW DOUBLE CENTER 2 FT 6 FT./SP WHITE MINISKIP	THERMOPLASTIC(4", 120 MILS)
		THERMOPLASTIC(4", 90 MILS)
TA	WHITE EDGELINE	

PLAN REVIEWED BY: N.C.D.O.T. SIGNING AND DELINEATION UNIT

KELVIN JORDAN SIGNING & DELINEATION REGIONAL ENGINEER MATTEW TRACEY, EI SIGNING & DELINEATION PROJECT DESIGN ENGINEER/TECHNICIAN



# GENERAL NOTES

THE FOLLOWING GENERAL NOTES APPLY AT ALL TIMES FOR THE DURATION OF THE CONSTRUCTION PROJECT, EXCEPT WHEN OTHERWISE NOTED IN THE PLAN, OR DIRECTED BY THE ENGINEER.

A) INSTALL PAVEMENT MARKINGS AND PAVEMENT MARKERS ON THE FINAL SURFACE AS FOLLOWS:

MARKER ROAD NAME MARKING RAISED COPE CREEK RD (SR 1710) THERMOPLASTIC

- B) TIE PROPOSED PAVEMENT MARKING LINES TO EXISTING PAVEMENT MARKING LINES.
- C) REMOVE/REPLACE ANY CONFLICTING/DAMAGED PAVEMENT MARKINGS AND MARKERS.
- D) PASSING ZONES WILL BE DETERMINED IN THE FIELD AND MUST BE APPROVED BY THE ENGINEER.
- E) STOP BAR LOCATION AT NON-SIGNALIZED INTERSECTIONS MAY BE ADJUSTED AS DIRECTED BY THE ENGINEER

# **INDEX**

SHEET NO.

DESCRIPTION

PAVEMENT MARKING PLAN TITLE AND

SCHEDULE SHEET

PMP-2 thru PMP-6 PAVEMENT MARKING DETAIL

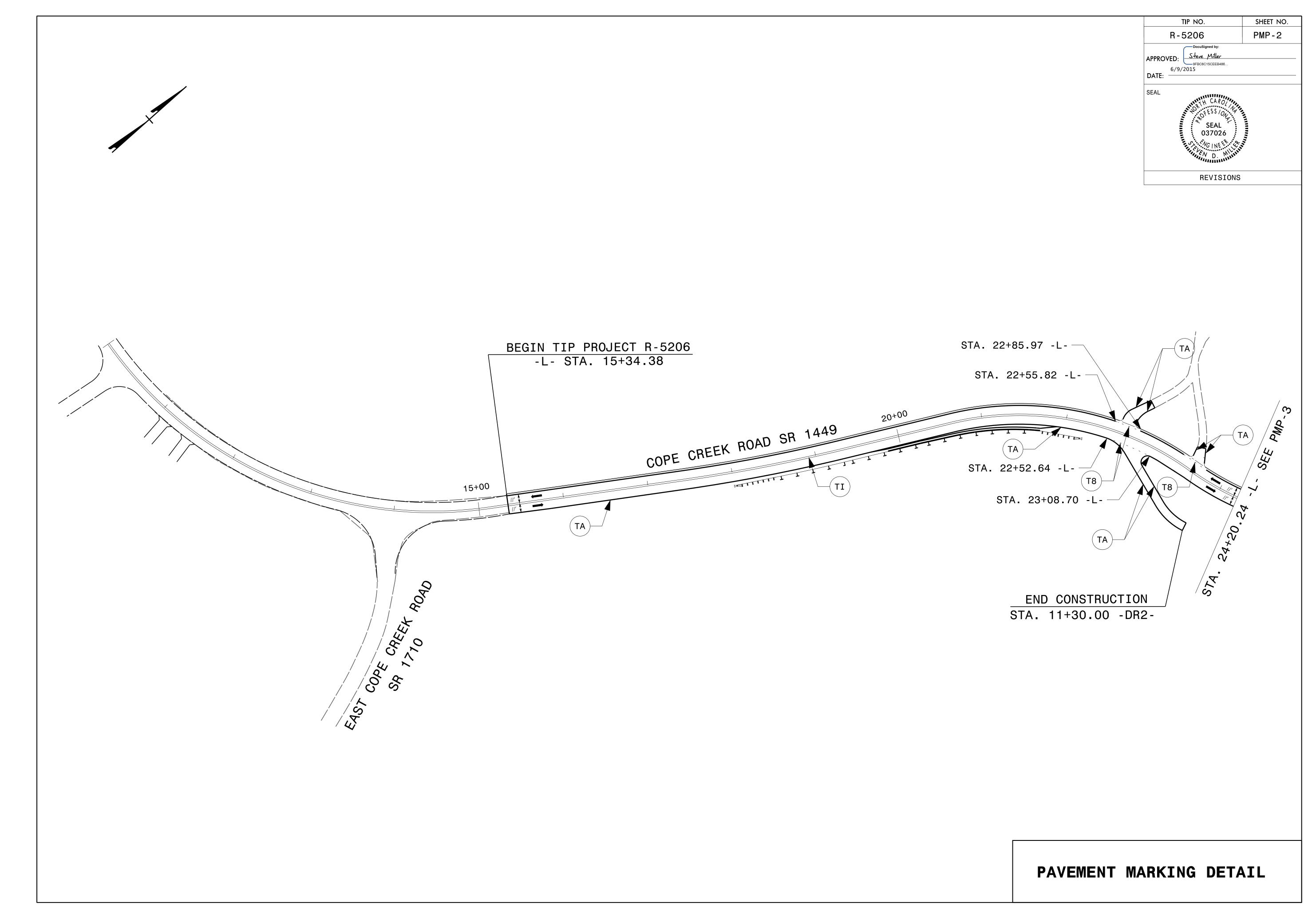
PLAN PREPARED BY: SEPI ENGINEERING & CONSTRUCTION

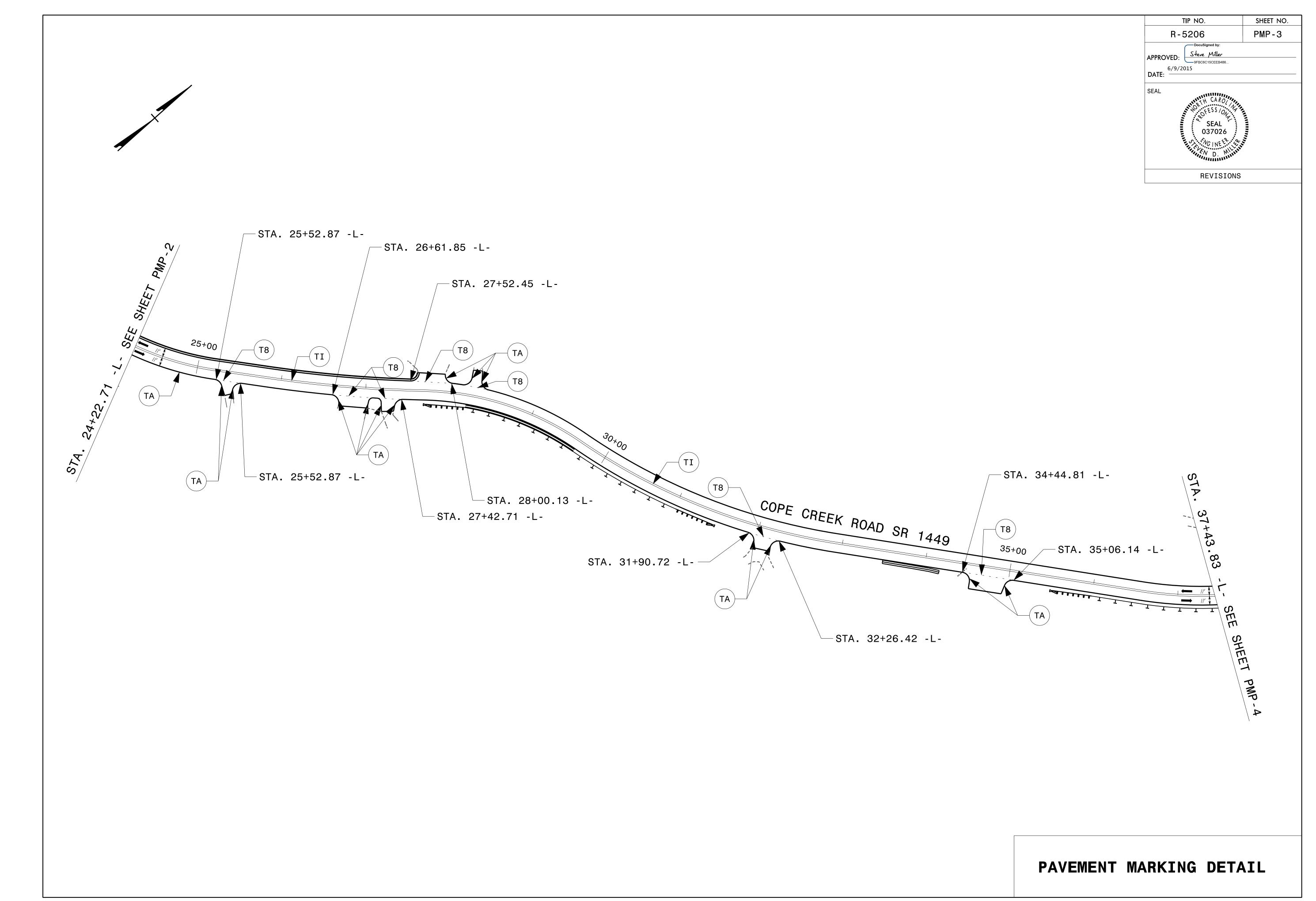
TRANSPORTATION ENGINEER

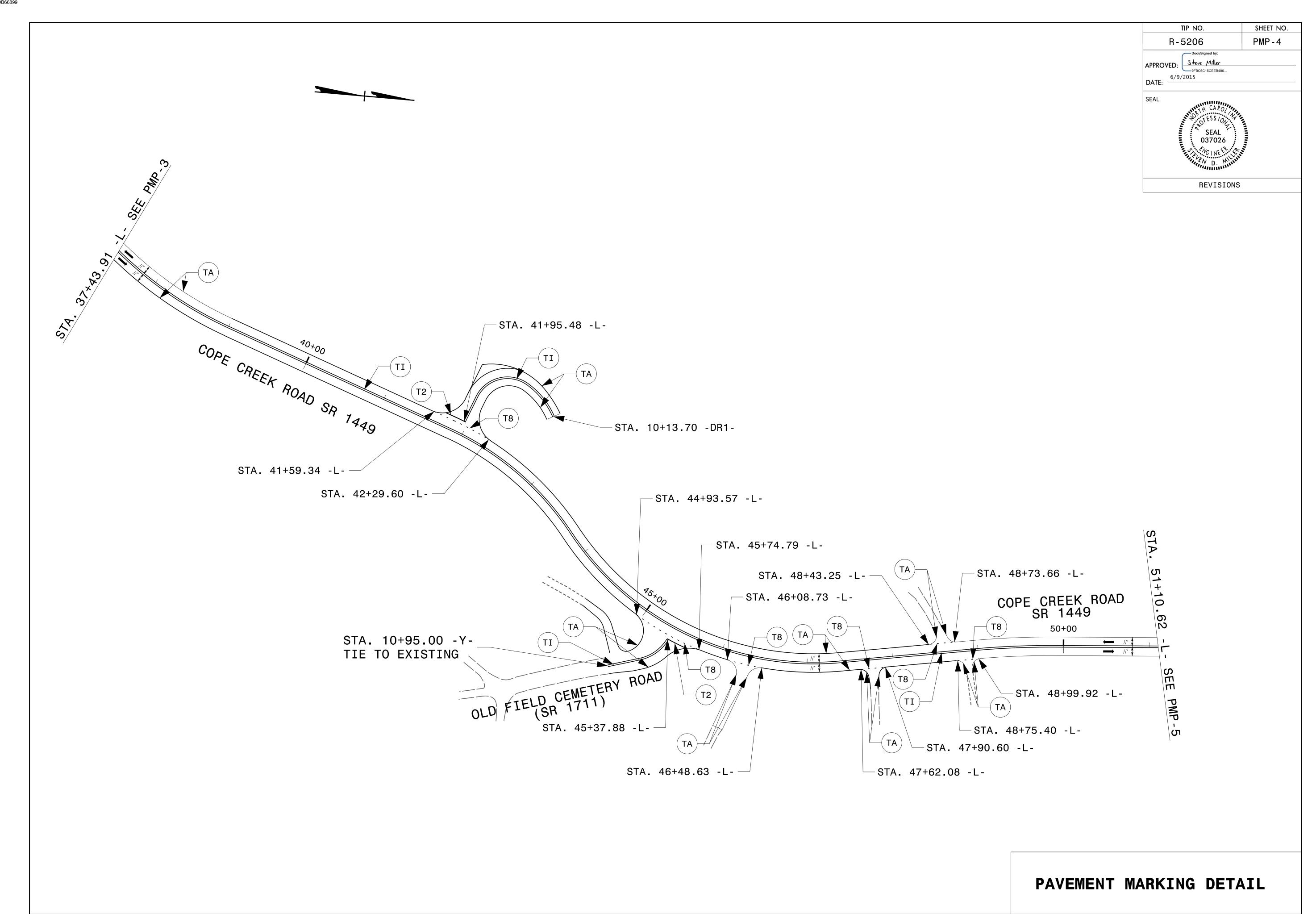
RICHARD DRAYTON TRANSPORTATION DESIGNIER

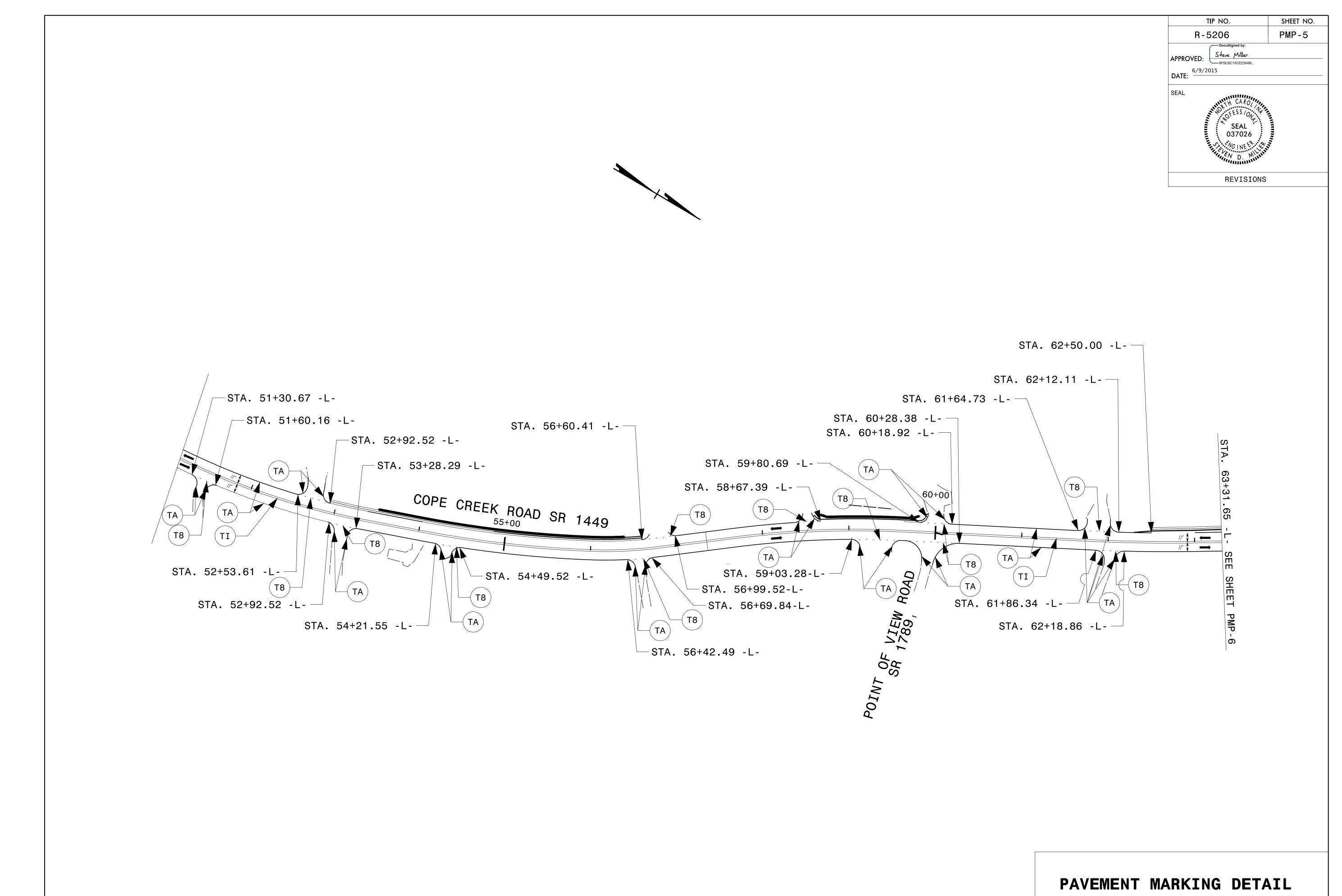
STEVE MILLER, PE

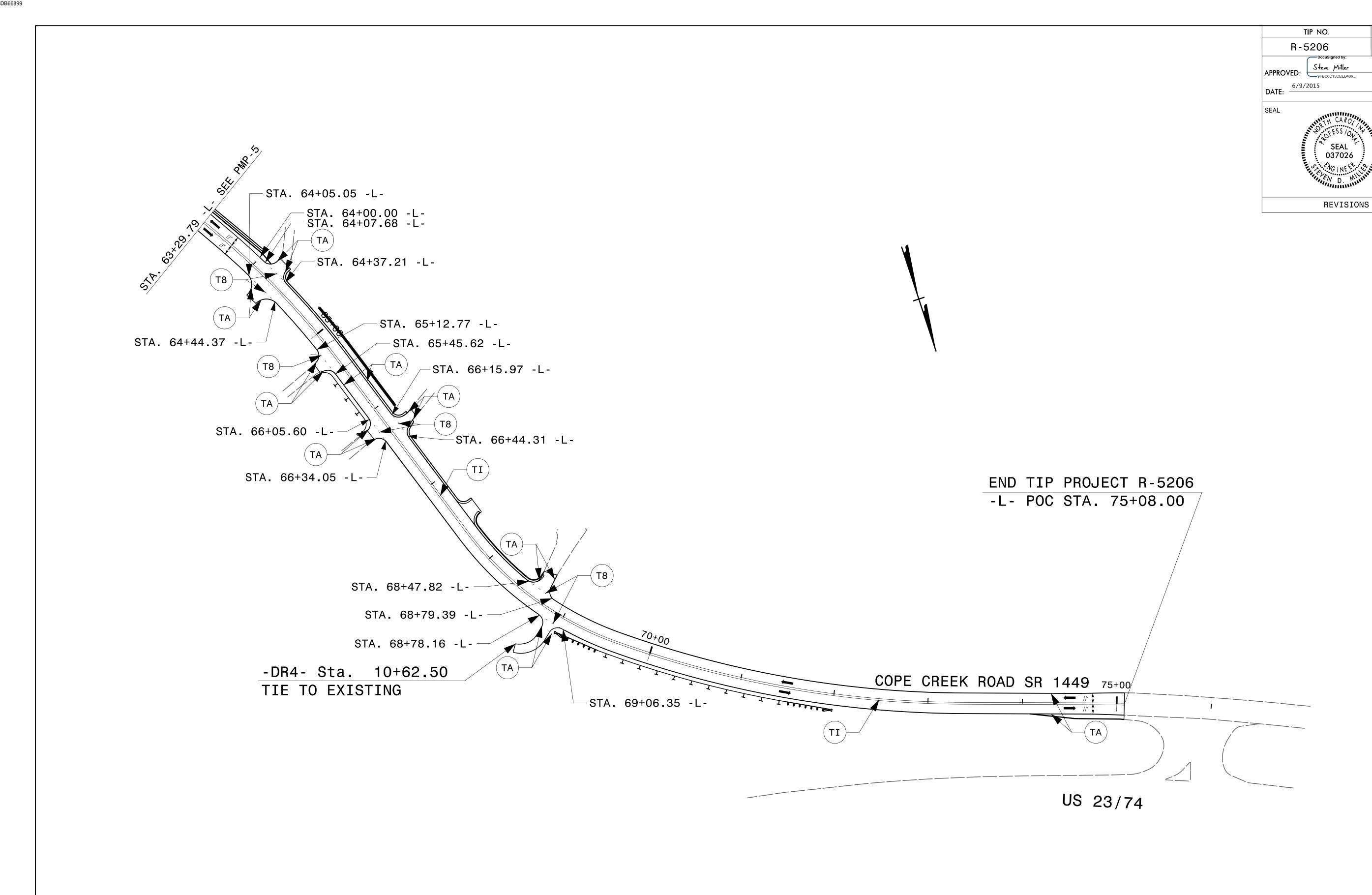












SHEET NO.

PMP-6